

ROCKWALL CITY COUNCIL REGULAR MEETING Monday, September 18, 2023 - 5:00 PM City Hall Council Chambers - 385 Goliad St., Rockwall, TX 75087

I. Call Public Meeting to Order

II. Executive Session

The City of Rockwall City Council will recess into executive session to discuss the following matter as authorized by chapter 551 of the Texas government code:

- **1.** Discussion regarding (re)appointments to city regulatory boards and commissions, pursuant to §551.074 (Personnel Matters)
- **2.** Discussion regarding Municipal Court operations, pursuant to Section 551.071 (Consultation with Attorney).
- **3.** Discussion regarding candidates and associated election for the Rockwall Central Appraisal District (CAD) Board of Directors, pursuant to Section 551.074 (personnel matters)

III. Adjourn Executive Session

- IV. Reconvene Public Meeting (6:00 P.M.)
- V. Invocation and Pledge of Allegiance Councilmember McCallum

VI. Proclamations / Awards / Recognitions

- **1.** Constitution Week
- 2. Swearing in of newly appointed Youth Advisory Council (YAC) members

VII. Appointment Items

1. Appointment with Planning & Zoning Commission representative to discuss and answer any questions regarding planning-related cases on the agenda.

VIII. Open Forum

This is a time for anyone to address the Council and public on any topic not already listed on the agenda or set for a public hearing. To speak during this time, please turn in a (yellow) "Request to Address City Council" form to the City Secretary either before the meeting or as you approach the podium. Per Council policy, public comments should be limited to three (3) minutes out of respect for others' time. On topics raised during Open Forum, please know Council is not permitted to respond to your comments during the meeting since the topic has not been specifically listed on the agenda (the Texas Open Meetings Act requires that topics of discussion/deliberation be posted on an agenda not less than 72 hours in advance of the Council meeting). This, in part, is so that other citizens who may have the same concern may also be involved in the discussion.

IX. Take Any Action as a Result of Executive Session

X. Consent Agenda

These agenda items are routine/administrative in nature, have previously been discussed at a prior City Council meeting, and/or they do not warrant Council deliberation. If you would like to discuss one of these items, please do so during "Open Forum."

- **1.** Consider approval of the minutes from the September 5, 2023, city council meeting, and take any action necessary.
- 2. Consider authorizing the City Manager to execute an interlocal agreement between the City of Rockwall and the City of Fate for emergency dispatch and radio system support services for fiscal year 2024, and take any action necessary.
- **3.** Consider authorizing the City Manager to execute an interlocal agreement between the City of Rockwall and the City of Heath for emergency dispatch and radio system support services for fiscal year 2024, and take any action necessary.
- **4.** Consider authorizing the City Manager to execute an Interlocal Agreement with Rockwall Independent School District for School Resource Officer services for school calendar year 2023-2024, and take any action necessary.
- **5.** Consider authorizing the City Manager and Fire Chief to execute an interlocal agreement with Rockwall County for Fire Protection Services for fiscal year 2024, and take any action necessary.
- **6.** Consider approval of a resolution affirming the city's investment policy, and take an action necessary

XI. Public Hearing Items

If you would like to speak regarding an item listed below, please turn in a (yellow) "Request to Address City Council" form to the City Secretary either before the meeting or as you approach the podium. The Mayor or Mayor Pro Tem will call upon you to come forth at the proper time. Please limit your comments to no more than three minutes.

 Z2023-038 - Hold a public hearing to discuss and consider a request by the City of Rockwall for the approval of an ordinance for a *Zoning Change* amending Planned Development District 3 (PD-3) [Ordinance No.'s 72-02, 77-19A, 80-33, 84-59, 86-23, 86-39, 89-04, 96-35 & 96-23] for the purpose of consolidating the regulating ordinances for a 639.264-acre tract of land situated within the T. Dean Survey, Abstract No. 69; S. King Survey, Abstract No. 131; N. Butler Survey, Abstract No. 21; and, A. Hanna Survey, Abstract No. 98, City of Rockwall, Rockwall County, Texas, zoned Planned Development District 3 (PD-3), generally located south of Dalton Road, west of SH-205 [S. Goliad Streef], and north of Lake Forest Drive, and take any action necessary (1st Reading).

- 2. Z2023-039 Hold a public hearing to discuss and consider approval of an ordinance for a <u>Text Amendment</u> to Subsection 06.16, Lake Ray Hubbard Takeline Overlay (TL OV) District, of Article 05, District Development Standards, of the Unified Development Code (UDC) [Ordinance No. 20-02] for the purpose of creating a process to allow Homeowner's Associations (HOA's) the ability to lease certain portions of the takeline, and take any action necessary (1st Reading).
- 3. Z2023-040 Hold a public hearing to discuss and consider a request by Kaylee and Taylor Henson for the approval of an ordinance for a <u>Specific Use Permit (SUP)</u> for Residential Infill Adjacent to an Established Subdivision on a ten (10) acre parcel of land identified as Lot 1, Block A, Breezy Hill Lane Addition, City of Rockwall, Rockwall County, Texas, zoned Agricultural (AG) District, addressed as 1325 Breezy Hill Lane, and take any action necessary (1st Reading).
- 4. Z2023-041 Hold a public hearing to discuss and consider a request by Anthony Loeffel of Kimley-Horn on behalf of James Melino of Rockwall 549/I-30 Partners, LP and Conveyor I30 Partners, LP for the approval of an ordinance for a Zoning <u>Change</u> from a Agricultural (AG) District and Light Industrial (LI) District to a Commercial (C) District for a 66.057-acre tract of land identified as Lot 1, Block B; Lot 1R, Block C; and Lot 1, Block D, Rockwall Commercial Addition, City of Rockwall, Rockwall County, Texas, zoned Agricultural (AG) District and Light Industrial (LI) District, situated within the IH-30 Overlay (IH-30 OV) District, generally located at the northwest corner of Stodghill Road and the IH-30 Frontage Road, and take any action necessary (1st Reading).
- 5. Z2023-042 Hold a public hearing to discuss and consider a request by Juan J. Vasquez of Vasquez Engineering, LLC on behalf of Shane Shoulders of Kennor Rockwall Retail, LLC for the approval of an ordinance for a <u>Specific Use Permit</u> (<u>SUP</u>) for a Restaurant, with 2,000 SF or More, with Drive-Through or Drive-In on a 1.93-acre parcel of land identified as Lots 8 & 9, Block A, Dalton-Goliad Addition, City of Rockwall, Rockwall County, Texas, zoned General Retail (GR) District, situated within the North SH-205 Overlay (N. SH-205 OV) District, addressed as 3611 & 3775 N. Goliad Street [SH-205], and take any action necessary (1st Reading).
- 6. Z2023-043 Hold a public hearing to discuss and consider a request by Angelina Nguyen for the approval of an ordinance for a <u>Specific Use Permit (SUP)</u> for Residential Infill In an Established Subdivision on a 0.16-acre parcel of land identified as Lot 18, Block B, Harbor Landing, Phase 2 Addition, City of Rockwall, Rockwall County, Texas, zoned Planned Development District 8 (PD-8), addressed as 303 Harborview Drive, and take any action necessary (1st Reading).

XII. Action Items

If your comments are regarding an agenda item below, you are asked to speak during Open Forum.

1. Discuss and consider approval of an **ordinance** establishing the Rockwall Municipal Court as a Court of Record, and take any action necessary (1st reading).

- 2. Discuss and consider approval of the Rockwall Economic Development Corporation (REDC) budget for fiscal year 2024 and amended budget for fiscal year 2023, as well as the 'Annual Work Plan' for FY2024, and take any action necessary
- **3.** Discuss and consider approval of the Rockwall Technology Park Association budget for fiscal year 2024 and amended budget for fiscal year 2023, and take any action necessary.
- **4.** Discuss and consider approval of an **ordinance** amending the budget for fiscal year 2023, and take any action necessary.
- **5.** Discuss and consider approval of an **ordinance** adopting the proposed budget for fiscal year 2024, and take any action necessary.
- **6.** Discuss and consider approval of an ordinance levying ad valorem taxes for the tax year 2023, and take any action necessary.
- **7.** Discuss and consider the Hotel Tax Subcommittee recommendations for funding allocations in fiscal year 2024, including authorizing the City Manager to execute associated funding arrangements, and take any action necessary.

XIII. Adjournment

This facility is wheelchair accessible and accessible parking spaces are available. Request for accommodations or interpretive services must be made 48 hours prior to this meeting. Please contact the City Secretary's Office at (972) 771-7700 or FAX (972) 771-7727 for further information.

The City of Rockwall City Council reserves the right to adjourn into executive session at any time to discuss any of the matters listed on the agenda above, as authorized by Texas Government Code ¶ 551.071 (Consultation with Attorney) ¶ 551.072 (Deliberations about Real Property) ¶ 551.074 (Personnel Matters) and ¶ 551.087 (Economic Development)

I, Kristy Teague, City Secretary for the City of Rockwall, Texas, do hereby certify that this Agenda was posted at City Hall, in a place readily accessible to the general public at all times, on the 15th day of Sept. at 4:30 PM and remained so posted for at least 72 continuous hours preceding the scheduled time of said meeting.

Kristy Teague, City Secretary or Margaret Delaney, Asst. to the City Sect. Date Removed



Mhereas, on September 17, 1787 members of the Constitutional Convention signed the final draft of the U.S. Constitution, and this year marks the two hundred and thirty-sixth anniversary; and

Mhereas, this sacred document established our nation's government and fundamental laws and has served to protect and guarantee certain basic rights to citizens of the United States; and

Mhereas, the U.S. Constitution has been the guardian of our liberties, embodying the principal of limited government in a Republic dedicated to rule by laws; and

Othereas, it is fitting and proper to officially recognize this magnificent document and to support the various patriotic celebrations which commemorate the annual occasion; and

Whereas, Public Law 915 guarantees the issuing of a proclamation each year by the President of the United States of America, annually designating one week in September as "Constitution Week."

Now, Therefore, I, Trace Johannesen, Mayor of the City of Rockwall, Texas, by virtue of the authority vested in me, do hereby proclaim September 17 -23, 2023 as

CONSTITUTION WEEK

in the City of Rockwall, and urge all citizens to reaffirm the ideals that the framers of the Constitution had in 1787 by vigilantly protecting the freedoms guaranteed to us through this invaluable document, the guardian of our liberties.

In Witness Whereof, I hereunto set my hand and official seal this 18th day of September, 2023.



Trace Johannesen, Mayor



MEMORANDUM

TO:	Mayor and City Council Members
FROM:	Kristy Teague, City Secretary / Asst. to the City Manager
DATE:	September 12, 2023
SUBJECT:	Swearing-in of Newly Appointed Youth Advisory Council (YAC) students

The Rockwall City Council took action at the last meeting to appoint the slate of students who will serve on city's YAC this school year. At the meeting on Monday, September 18, I will administer to them (all at once, not individually) the "Oath of Office." Thereafter, the students will be paired with each of the council members and some staff members to sit and observe a portion of the meeting

As far as timing is concerned, since, unfortunately, some of the students cannot arrive to join the meeting until approximately 6:15 p.m., it will be appreciated if Mayor Johannesen will please reorder the agenda to allow time for the 'swearing ins' to occur sometime after all 11 students have arrived. Thereafter, if the mayor will please dismiss the students by no later than 7:00 p.m., I know they will appreciate it.

The following describes which city representative will be paired with the various YAC members that evening in order to observe a portion of the council meeting.

CITY REPRESENTATIVE	YAC MEMBER
Trace Johannesen - Mayor	Miriam Gamez (Sr., RHS)
Anna Campbell - Mayor Pro Tem	Evan Haack (Jr., RHS)
Sedric Thomas - Councilmember	Emily Nielsen (Sr., RHS)
Mark Moeller - Councilmember	Allison Nielsen (Soph., RHS)
Clarence Jorif - Councilmember	Ellie McReynolds (Soph., RHS)
Dennis Lewis - Councilmember	James Martinez (Sr., RHS)
Tim McCallum - Councilmember	Vincent Vento (Soph., RHS)
Joey Boyd - Assistant City Manager	Contessa Barron (Jr., RHS) (won't arrive until 6:00)
Ryan Miller – Planning Director	Ryker Hayes (Sr., RHHS) (won't arrive until 6:15 (ish))
Kristy Teague – City Sect./Asst. to the City Manager	Kaylen Pruitt (Jr., RHS) (won't arrive until 6:15 (ish))
David Sweet - Director of Administrative Services	Keaton Steen (Jr., RHHS) (won't arrive until 6:15 (ish))
n/a	Maddoc Johnson (Sr., RHS) - will be absent / can't attend



ROCKWALL CITY COUNCIL REGULAR MEETING Tuesday, September 5, 2023 - 5:00 PM

City Hall Council Chambers - 385 S. Goliad St., Rockwall, TX 75087

I. Call Public Meeting to Order

Mayor Pro Tem Campbell called the public meeting to order at 5:00 p.m. with the following council members being present: Mayor Pro Tem Anna Campbell and Councilmembers Sedric Thomas, Clarence Jorif, Dennis Lewis, Mark Moeller, and Tim McCallum. Also present were City Manager Mary Smith and Assistant City Manager Joey Boyd. Mayor Trace Johannesen joined the meeting in Executive Session at 5:20 p.m. City Attorney Frank Garza participated in Executive Session via video teleconference ("ZOOM").

Mayor Pro Tem Campbell read the below-listed discussion items into the record before recessing the public meeting to go into Executive Session.

II. Executive Session

The City of Rockwall City Council will recess into executive session to discuss the following matter as authorized by chapter 551 of the Texas government code:

- **1.** Discussion regarding (re)appointments to city regulatory boards and commissions, pursuant to §551.074 (Personnel Matters)
- 2. Discussion regarding legal advice associated with The Shores on Lake Ray Hubbard homeowners association (HOA) regulations, pursuant to Section 551.071 (Consultation with Attorney).
- **3.** Discussion regarding legal advice associated with the N. TX Municipal Water District (NTMWD) v. City of Heath, pursuant to Section 551.071 (Consultation with Attorney)

III. Adjourn Executive Session

Council adjourned from Ex. Session at 5:35 p.m.

IV. Reconvene Public Meeting (6:00 P.M.)

Mayor Johannesen reconvened the public meeting at 6:00 p.m.

V. Invocation and Pledge of Allegiance - Councilmember Lewis

Councilmember Lewis delivered the invocation and led the Pledge of Allegiance.

VI. Proclamations / Awards / Recognitions

1. American Legion Day

Mayor Johannesen read the proclamation into the record, and a member from the local American Legion chapter briefly shared a few words.

Page 1 of 7

VII. Appointment Items

1. Appointment with Planning & Zoning Commission representative to discuss and answer any questions regarding planning-related cases on the agenda.

This item was not addressed, as there was no need to do so.

VIII. Open Forum

Mayor Johannesen explained how Open Forum is conducted, asking if anyone would like to come forth and speak at this time. There being no one indicating such, he then closed Open Forum.

IX. Take Any Action as a Result of Executive Session

Councilmember Thomas moved to appoint Wes Dalton and Taslow Roberts to the city's Architectural Review Board (to fill vacant seats and finish out (partial) terms through August of 2024). Councilmember Lewis seconded the motion, which passed by a vote of 7 ayes to 0 nays.

X. Consent Agenda

- **1.** Consider approval of the minutes from the August 21, 2023 regular city council meeting, and take any action necessary.
- **2.** Consider approval of the minutes from the August 23, 2023 budget work session meeting, and take any action necessary.
- 3. Z2023-032 Consider a request by Drew Donosky of Claymoore Engineering on behalf of Clay Cooley of 1540 East IH-30 Rockwall, LLC for the approval of an ordinance for a Specific Use Permit (SUP) superseding Ordinance No. 22-02 [S-266] and allowing the expansion of an existing Motor Vehicle Dealership (i.e. Clay Cooley Hyundai) being a 7.17-acre tract of land identified as Lot 2, Block 1, Rockwall Recreation Addition, City of Rockwall, Rockwall County, Texas, zoned Light Industrial (LI) District, situated within the IH-30 Overlay (IH-30 OV) District, addressed as 1540 E. IH-30, and take any action necessary (2nd Reading).
- 4. Z2023-033 Consider a request by Dennis and Melissa Cain for the approval of an ordinance for a <u>Specific Use Permit (SUP)</u> for Residential Infill Adjacent to an Established Subdivision for the purpose of allowing the construction of a single-family home on a 12.00-acre tract of land identified as Tracts 8-01 & 8-02 of the W. T. DeWeese Survey, Abstract No. 71, City of Rockwall, Rockwall County, Texas, zoned Agricultural (AG) District, addressed as 803 Dalton Road, and take any action necessary (2nd Reading).
- 5. Z2023-034 Consider a request by Dakota, Claire, Austen, and Sara Brewer for the approval of an ordinance for a Zoning Change from a Single-Family Estate 4.0 (SFE-4.0) District to a Single-Family 1.5 (SFE-1.5) District for a 5.24-acre tract of land identified as a Tract 4-2 of the W. W. Ford Survey, Abstract No. 80 and a 2.41-acre portion of Tract 4-06 of the W.W. Ford Survey, Abstract 80, City of Rockwall, Rockwall County, Texas, zoned Single-Family Estate 4.0 (SFE-4.0) District, addressed as 626 Cullins Road, and take any action necessary (2nd Reading).
- 6. Z2023-035 Consider a request by Renee Ward, PE of Weir & Associates, Inc. on behalf of Conor Keilty, AIA of Structured REA-Rockwall Land, LLC for the approval of an ordinance for a <u>Specific Use Permit (SUP)</u> amending Ordinance No. 22-52 [S-287] for a Golf Driving Range on an 7.955-acre tract of land being portions of a larger 18.131-acre

tract of land and a 12.868-acre tract of land identified as Tract 22 & 22-2 of the R. Irvine Survey, Abstract No. 120, City of Rockwall, Rockwall County, Texas, zoned Commercial (C) District, situated within the IH-30 Overlay (IH-30 OV) District, generally located near the terminus of Fit Sport Life Boulevard, and take any action necessary (**2nd Reading**).

- Z2023-036 Consider a request by Richard Expo on behalf of Ryszard Waszczuk for the approval of an ordinance for a <u>Specific Use Permit (SUP)</u> for a Carport that does not meet the minimum requirements on an 0.3492-acre parcel of land identified as Lot 7, Block A, Solar Village Addition, City of Rockwall, Rockwall County, Texas, zoned Single-Family 7 (SF-7) District, addressed as 820 E. Heath Street, and take any action necessary (2nd Reading).
- Z2023-037 Consider a request by James and Mary Blocker for the approval of an ordinance for a <u>Specific Use Permit (SUP)</u> for an Accessory Building on a 0.1199-acre parcel of land identified as Lot 8, Block A, Newport Place Addition, City of Rockwall, Rockwall County, Texas, zoned Planned Development District 19 (PD-19), addressed as 1796 Mystic Street, and take any action necessary (2nd Reading).
- 9. P2023-023 Consider a request by Rachel Reynolds for the approval of a <u>Final Plat</u> for Lot 1, Block A, Right at Home Healthcare Addition being a 0.23-acre tract of land identified as Lot 30, Block 22 Amick Addition, City of Rockwall, Rockwall County, Texas, zoned Planned Development District 50 (PD-50) for Residential Office (RO) District, situated within the North Goliad Corridor Overlay (NGC OV) District, addressed as 703 N. Goliad Street, and take any action necessary.
- 10. P2023-024 Consider a request by Dub Douphrate of Douphrate and Associates on behalf of Howard Barrett for the approval of a <u>Final Plat</u> for Lots 1 & 2, Block A, Barrett Heights Addition being a 1.60-acre tract of land identified as Lots 1 & 2 of the Green Valley Addition and Tract 32 of the H. B. Jones Survey, Abstract No. 124, City of Rockwall, Rockwall County, Texas, zoned Planned Development District 69 (PD-69) for Residential-Office (RO) District, situated within the North SH-205 Overlay (N. SH-205 OV) District, addressed as 1203 & 1205 S. Goliad Street [SH-205].
- 11. P2023-025 Consider a request by Dewayne Zinn of Cross Engineering Consultants, Inc. on behalf of Brad Helmer of Heritage Christian Academy for the approval of a <u>Replat</u> for Lot 2, Block A, Heritage Christian Academy Addition being a 6.64-acre parcel of land identified as Lot 1, Block A, Heritage Christian Academy Addition, City of Rockwall, Rockwall County, Texas, zoned Multi-Family 14 (MF-14) District, situated within the SH-205 Overlay (SH-205 OV) District, addressed as 1408 S. Goliad Street, and take any action necessary.
- 12. P2023-026 Consider a request by Robert Howman of Glenn Engineering on behalf of Brad Helmer of Heritage Christian Academy for the approval of a <u>Replat</u> for Lot 3, Block A, Heritage Christian Academy, Phase 2 Addition being a 6.626-acre parcel of land identified as Lot 2, Block A, Heritage Christian Academy, Phase 2 Addition, City of Rockwall, Rockwall County, Texas, zoned Planned Development District 27 (PD-27) for Multi-Family 15 (MF-15) District land uses, located west of the intersection of Damascus Road and S. Goliad Street [SH-205], and take any action necessary.
- 13. P2023-027 Consider a request by Ariana Kistner of Meals on Wheels Senior Services of Rockwall and Christopher Touoboun for the approval of a <u>Final Plat</u> for Lots 1 & 2, Block A, Airport South Addition being a 6.21-acre tract of land identified as a portion of Tract 4 and all of Tract 2 of the D Harr. Survey, Abstract No. 102, City of Rockwall, Rockwall

County, Texas, zoned Light Industrial (LI) District, situated within the Airport Overlay (AP OV) District, addressed as 1780 Airport Road, and take any action necessary.

14. P2023-028 - Consider a request by Arlyn Samuelson of Westwood Professional Services on behalf of Carolina Molina of Avaplast US, Inc. for the approval of a <u>Replat</u> for Lot 3, Block 1, Indalloy Addition being a 42.991-acre tract of land identified as Lot 2, Block 1, Indalloy Addition, City of Rockwall, Rockwall County, Texas, zoned Light Industrial (LI) District, addressed as 11480 Justin Road, and take any action necessary.

Item #13 was pulled to allow Councilmember Lewis to recuse himself. (He filed an affidavit of recusal with the City Secretary). Councilmember Lewis then moved to approve the remaining Consent Agenda items (#s 1, 2, 3, 4, 5, 6, 7, 8, 9, 10, 11, 12 and 14). Councilmember Thomas seconded the motion. The ordinance captions were read as follows:

CITY OF ROCKWALL ORDINANCE NO. 23-44 SPECIFIC USE PERMIT NO. S-310

AN ORDINANCE OF THE CITY COUNCIL OF THE CITY OF ROCKWALL, TEXAS, AMENDING ORDINANCE NO. 22-02 [S-266] AND THE UNIFIED DEVELOPMENT CODE (UDC) [ORDINANCE NO. 20-02] OF THE CITY OF ROCKWALL, ROCKWALL COUNTY, TEXAS, AS PREVIOUSLY AMENDED, SO AS TO GRANT A SPECIFIC USE PERMIT (SUP) TO ALLOW A NEW MOTOR VEHICLE DEALERSHIP FOR CARS AND LIGHT TRUCKS, A MAJOR AUTO REPAIR GARAGE, AND OUTSIDE STORAGE ON A 7.17-ACRE PARCEL OF LAND IDENTIFIED AS LOT 2, BLOCK 1, ROCKWALL RECREATIONAL ADDITION, CITY OF ROCKWALL, ROCKWALL COUNTY, TEXAS; AND MORE SPECIFICALLY DEPICTED AND DESCRIBED IN EXHIBIT 'A' OF THIS ORDINANCE; PROVIDING FOR SPECIAL CONDITIONS; PROVIDING FOR A PENALTY OF FINE NOT TO EXCEED THE SUM OF TWO THOUSAND DOLLARS (\$2,000.00) FOR EACH OFFENSE; PROVIDING FOR A SEVERABILITY CLAUSE; PROVIDING FOR A REPEALER CLAUSE; PROVIDING FOR AN EFFECTIVE DATE.

CITY OF ROCKWALL ORDINANCE NO. 23-45 SPECIFIC USE PERMIT NO. S-311

AN ORDINANCE OF THE CITY COUNCIL OF THE CITY OF ROCKWALL, TEXAS, AMENDING THE UNIFIED DEVELOPMENT CODE (UDC) [ORDINANCE NO. 20-02] OF THE CITY OF ROCKWALL, ROCKWALL COUNTY, TEXAS, AS PREVIOUSLY AMENDED, SO AS TO GRANT A SPECIFIC USE PERMIT (SUP) FOR *RESIDENTIAL INFILL ADJACENT TO AN ESTABLISHED SUBDIVISION* TO ALLOW THE CONSTRUCTION OF A SINGLE-FAMILY HOME AND GUEST QUARTERS/SECONDARY LIVING UNIT ON A 12.00-ACRE TRACT OF LAND, IDENTIFIED AS TRACTS 8-01 & 8-02 OF THE W.T. DEWEESE SURVEY, ABSTRACT NO. 71, CITY OF ROCKWALL, ROCKWALL COUNTY, TEXAS; AND MORE SPECIFICALLY DESCRIBED AND DEPICTED IN *EXHIBIT 'A'* OF THIS ORDINANCE; PROVIDING FOR SPECIAL CONDITIONS; PROVIDING FOR A PENALTY OF FINE NOT TO EXCEED THE SUM OF TWO THOUSAND DOLLARS (\$2,000.00) FOR EACH OFFENSE; PROVIDING FOR A SEVERABILITY CLAUSE; PROVIDING FOR A REPEALER CLAUSE; PROVIDING FOR AN EFFECTIVE DATE.

CITY OF ROCKWALL ORDINANCE NO. 23-46

AN ORDINANCE OF THE CITY COUNCIL OF THE CITY OF ROCKWALL, TEXAS, AMENDING THE UNIFIED DEVELOPMENT CODE [ORDINANCE NO. 20-02] OF THE CITY OF ROCKWALL, AS HERETOFORE AMENDED, SO AS TO APPROVE A CHANGE IN ZONING FROM A SINGLE-FAMILY ESTATE 4.0 (SFE-4.0) DISTRICT TO A SINGLE-FAMILY ESTATE 1.5 (SFE-1.5) DISTRICT FOR A 5.24-ACRE TRACT OF LAND IDENTIFIED AS A TRACT 4-2 OF THE W. W. FORD SURVEY, ABSTRACT NO. 80, AND A PORTION OF TRACT 4-06 OF THE W.W. FORD SURVEY, ABSTRACT 80, CITY OF ROCKWALL, ROCKWALL COUNTY, TEXAS, AND BEING MORE SPECIFICALLY DESCRIBED AND DEPICTED IN *EXHIBIT 'A'* AND *EXHIBIT 'B'* OF THIS ORDINANCE; PROVIDING FOR SPECIAL CONDITIONS; PROVIDING FOR A PENALTY OF FINE NOT TO EXCEED THE SUM OF TWO THOUSAND DOLLARS (\$2,000.00) FOR EACH OFFENSE; PROVIDING FOR A SEVERABILITY CLAUSE; PROVIDING FOR A REPEALER CLAUSE; PROVIDING FOR AN EFFECTIVE DATE.

CITY OF ROCKWALL ORDINANCE NO. 23-47 SPECIFIC USE PERMIT NO. S-312

AN ORDINANCE OF THE CITY COUNCIL OF THE CITY OF ROCKWALL, TEXAS, AMENDING ORDINANCE NO. 22-52 AND THE UNIFIED DEVELOPMENT CODE [ORDINANCE NO. 20-02] OF THE CITY OF ROCKWALL, TEXAS, AS PREVIOUSLY AMENDED, SO AS TO GRANT A SPECIFIC USE PERMIT (SUP) TO ALLOW FOR A GOLF DRIVING RANGE AND OUTDOOR COMMERCIAL AMUSEMENT/RECREATION ON A 9.942-ACRE TRACT OF LAND BEING A PORTION OF A LARGER 18.13-ACRE TRACT OF LAND AND A 12.868-ACRE TRACT OF LAND IDENTIFIED AS TRACT 22 & 22-2 OF THE R. IRVINE SURVEY, ABSTRACT NO 120, CITY OF ROCKWALL, ROCKWALL COUNTY, TEXAS; PROVIDING FOR SPECIAL CONDITIONS; PROVIDING FOR A PENALTY OR FINE NOT TO EXCEED THE SUM OF TWO THOUSAND DOLLARS (\$2,000.00) FOR EACH OFFENSE; PROVIDING FOR A SEVERABILITY CLAUSE; PROVIDING FOR A REPEALER CLAUSE; PROVIDING FOR AN EFFECTIVE DATE.

CITY OF ROCKWALL ORDINANCE NO. 23-48 SPECIFIC USE PERMIT NO. S-313

AN ORDINANCE OF THE CITY COUNCIL OF THE CITY OF ROCKWALL, TEXAS, AMENDING THE UNIFIED DEVELOPMENT CODE [ORDINANCE NO. 20-02] OF THE CITY OF ROCKWALL, AS HERETOFORE AMENDED, SO AS TO GRANT A SPECIFIC USE PERMIT (SUP) FOR A CARPORT THAT DOES NOT MEET THE MINIMUM REQUIREMENTS ON AN 0.3492-ACRE PARCEL OF LAND IDENTIFIED AS LOT 7, BLOCK A, SOLAR VILLAGE ADDITION, CITY OF ROCKWALL, ROCKWALL COUNTY, TEXAS, AND BEING MORE SPECIFICALLY DESCRIBED AND DEPICTED IN EXHIBIT 'A' AND EXHIBIT 'B' OF THIS ORDINANCE; PROVIDING FOR SPECIAL CONDITIONS; PROVIDING FOR A PENALTY OF FINE NOT TO EXCEED THE SUM OF TWO THOUSAND DOLLARS (\$2,000.00) FOR EACH OFFENSE; PROVIDING FOR A SEVERABILITY CLAUSE; PROVIDING FOR A REPEALER CLAUSE; PROVIDING FOR AN EFFECTIVE DATE.

CITY OF ROCKWALL ORDINANCE NO. <u>23-49</u> SPECIFIC USE PERMIT NO. <u>S-314</u>

AN ORDINANCE OF THE CITY COUNCIL OF THE CITY OF ROCKWALL, TEXAS, AMENDING PLANNED DEVELOPMENT DISTRICT 19 (PD-19) AND THE UNIFIED DEVELOPMENT CODE (UDC) [ORDINANCE NO. 20-02] OF THE CITY OF ROCKWALL, ROCKWALL COUNTY, TEXAS, AS PREVIOUSLY AMENDED, SO AS TO GRANT A SPECIFIC USE PERMIT (SUP) FOR AN ACCESSORY STRUCTURE ON A 0.1199-ACRE PARCEL OF LAND IDENTIFIED AS LOT 8, BLOCK A, NEWPORT PLACE ADDITION, CITY OF ROCKWALL, ROCKWALL COUNTY, TEXAS, AND MORE SPECIFICALLY DESCRIBED AND DEPICTED IN EXHIBIT 'A' OF THIS ORDINANCE;

Page 5 of 7

PROVIDING FOR SPECIAL CONDITIONS; PROVIDING FOR A PENALTY OF FINE NOT TO EXCEED THE SUM OF TWO THOUSAND DOLLARS (\$2,000.00) FOR EACH OFFENSE; PROVIDING FOR A SEVERABILITY CLAUSE; PROVIDING FOR A REPEALER CLAUSE; PROVIDING FOR AN EFFECTIVE DATE.

The motion passed by a vote of 7 ayes to 0 nays.

Regarding Consent Agenda item #13, Councilmember McCallum moved to approve this item. Councilmember Thomas seconded the motion, which passed by a vote of 6 ayes with 1 abstention (Lewis).

XI. Public Hearing Items

1. Hold a public hearing to receive comments regarding the Proposed FY2024 City of Rockwall Budget and tax rate, and take any action necessary.

Mayor Johannesen opened up the public hearing, asking if anyone would like to speak at this time. There being no one indicating such, he then closed the public hearing. He called upon the city manager to provide brief comments.

Mrs. Smith, City Manager, provided brief comments, indicating that the budget being presented proposes a tax rate of 27.0245. In addition, staff is working on a couple of outstanding items that Council has requested before finalizing the budget. Those items will be brought forth at the next, regular meeting. Also, the Main Street Advisory Board has a project that just recently came to her attention related to speakers for music to be played downtown. So, more details about that will be forthcoming too.

Following brief additional comments, Councilmember Jorif moved to publish the new tax rate of 27.0245. Councilmember McCallum seconded the motion, which passed by a vote of 7 ayes to 0 nays.

XII. Action Items

1. Discuss and consider (re)appointments to the city's Youth Advisory Council (YAC) for the 2023-2024 school year, and take any action necessary.

On behalf of Mayor Pro Tem Campbell and himself, Councilmember Jorif briefed the Council on this agenda item. He expressed that each year, the applicants who present themselves are very impressive. He shared that interviews were held last Thursday with eleven applicants in order to fill four vacant seats. He went on to recommend eight reappointments to the YAC and four new appointments, as follows:

	Youth Advisory Council (Grade / School)	First Name	Last Name	City of Residence
1	Senior (RHS)	Miriam	Gamez	Fate
2	Senior (RHS)	Maddoc	Johnson	Rockwall
3	Junior (RHHS)	Keaton	Steen	Heath
4	Senior (RHS)	Emily	Nielsen	Heath
5	Junior (RHS)	Contessa	Barron	Rockwall
6	Senior (RHHS)	James	Martinez	Rockwall
7	Junior (RHS)	Kaylen	Pruitt	Rockwall
8	Sophomore (RHS)	Bethellen "Ellie"	McReynolds	Rockwall

9	Sophomore (RHS)	Vincent	Vento	Rockwall
10	Junior (RHS)	Evan	Haack	Fate
11	Senior (RHHS)	Ryker	Hayes	Fate
12	Sophomore (RHS)	Allison	Nielsen	Heath
	Gray = New 2023-2024 Students			

Councilmember Jorif moved to make these (re)appointments to the city's YAC for the 2023-2024 school year. Mayor Pro Tem Campbell seconded the motion, which passed by a vote of 7 ayes to 0 nays.

- XIII. City Manager's Report, Departmental Reports and Related Discussions Pertaining To Current City Activities, Upcoming Meetings, Future Legislative Activities, and Other Related Matters.
 - 1. Building Inspections Department Monthly Report July 2023
 - **2.** Fire Department Monthly Report July 2023
 - 3. Parks & Recreation Department Monthly Report July 2023
 - 4. Police Department Monthly Report July 2023
 - **5.** Sales Tax Historical Comparison
 - **6.** Water Consumption Historical Statistics

Regarding the City Manager's report, Mrs. Smith indicated that invitations will go out soon to board and commission members and other city volunteers for the annual appreciation event, which is slated for the evening of Wednesday, October 18 on the San Jacinto Plaza. In addition, Rib Rub is coming up on October 7, with the car show downtown and the barbeque at Harry Myers Park. Also, there will be three concerts by the lake at The Harbor in October, doing a fall (mini) music series of jazz, blues and symphony.

XIV. Adjournment

Mayor Johannesen adjourned the meeting at 6:19 p.m.

PASSED AND APPROVED BY THE CITY COUNCIL OF THE CITY OF ROCKWALL, TEXAS ON THIS <u>18th</u> DAY OF <u>SEPTEMBER</u>, <u>2023</u>.

TRACE JOHANNESEN, MAYOR

ATTEST:

KRISTY TEAGUE, CITY SECRETARY



MEMORANDUM

TO: Rockwal	l City	Council
-------------	--------	---------

FROM: Joey Boyd, Assistant City Manager

DATE: September 11, 2023

SUBJECT: Dispatch and Radio Services Agreement with the City of Fate

The City of Rockwall provides the City of Fate Public Safety Department emergency 911 dispatch services, radio system support, and IT services for its public safety equipment. All cities within Rockwall County are on the same Rockwall County Interoperability Radio Network and the City of Rockwall provides 911 dispatch services for the cities of Rockwall, Fate and Heath. Rockwall County Sheriff's Department provides dispatch service for Rockwall County and the cities of Royse City and McClendon Chisolm.

The current five-year agreement that was approved in fiscal year 2018 expires on September 30, 2023. Attached is an Interlocal Agreement for City Council consideration that renews the agreement with Fate for FY 2024 and can extend for up to five years.

The City of Fate has indicated that it may investigate other sources to provide this service during the term of this agreement, so the contract is for one year initially but may be renewed for four (4) successive one-year terms with a sixty-day notice prior to the end of the term (original or subsequent term).

Compensation: the formula to determine pro-rata share of costs are: call volume of police, fire, rescue, and EMS calls in Fate from the previous calendar year as the pro-rata share of total call volume to the Rockwall Dispatch Center. The costs to be shared include the previous fiscal year Police Department Communications Division operating budget, including mobile and portable radio equipment support and IT support services. Fate's FY 24 pro-rata share is 21.72%, equaling \$350,415.

The City Council is asked to consider approval of the agreement and to authorize the City Manager to execute the interlocal agreement on behalf of the City of Rockwall.

STATE OF TEXAS § § COUNTY OF ROCKWALL §

INTERLOCAL AGREEMENT FOR EMERGENCY DISPATCH SERVICES

This Interlocal Agreement (the "Agreement") is entered on the _____ day of September, 2023 under the authority of Government Code Chapter 791 by and between the **City of Fate**, **Texas** ("Fate") and the **City of Rockwall**, **Texas** ("Rockwall"), both Texas municipal corporations, acting herein through their duly authorized agents, officers and employees.

WITNESSETH

WHEREAS, the Interlocal Cooperation Act, Chapter 791 of the Texas Government Code authorizes units of local government to contract with one or more units of local government to perform governmental functions and services; and

WHEREAS, this Agreement is entered into pursuant to the authority, under the provisions of, and in accordance with, Chapter 791 of the Texas Government Code, for the performance of governmental functions and services; specifically, emergency dispatch and radio support services associated with police, fire, rescue, and EMS first responder and all related general police and fire services; and

WHEREAS, Rockwall provides these services to the citizens of Rockwall and has the capacity to service other municipalities; and

WHEREAS, Rockwall acknowledges that Fate may investigate other sources to provide this service during the term of this agreement; and

WHEREAS, Fate has investigated and determined that it would be advantageous and beneficial to the City and its inhabitants to provide emergency dispatch services to the Fate Department of Public Safety; and

WHEREAS, Fate desires to engage Rockwall and Rockwall desires to be engaged by Fate, to provide emergency dispatching and radio system support services as set forth herein; and

WHEREAS, the governing bodies of Rockwall and Fate desire to foster good-will and cooperation between the two entities; and

WHEREAS, Fate and Rockwall find that the compensation to be paid herein is in an amount that fairly compensates the performing party for the services or functions provided herein; and

WHEREAS, Rockwall and Fate deem it to be in the best interest of both entities to enter into this Agreement relative to emergency dispatch services.

NOW, THEREFORE, IN CONSIDERATION OF THE MUTUAL COVENANTS CONTAINED HEREIN, ROCKWALL AND FATE AGREE AS FOLLOWS:

The purpose of this Agreement is to establish the terms under which Rockwall will provide police, fire and EMS dispatch services to Fate and the compensation that Fate will pay Rockwall for said services.

I. Services to be Performed

1. Rockwall shall provide to Fate emergency dispatching services and radio system services consisting of receiving emergency police, fire, rescue, and EMS calls and forwarding them to the Fate Department of Public Safety personnel via alpha pager and radio and Active 9-1-1. In order to facilitate such services, Fate shall provide to Rockwall's Communication personnel, on a continuing basis to stay current, all necessary street, vehicle, apparatus and response information, as well as all necessary dispatching information unique to Fate Department of Public Safety. Furthermore, Rockwall will provide radio system support for all mobile and portable radios used by the Fate Department of Public Safety

2. The City of Rockwall Information Technology Department will install and support software relating to Tyler Technologies on City of Fate procured mobile data terminals (MDT's). The City of Fate is responsible for the reimbursement of costs relating to software and licensing provided by the City of Rockwall. The City of Fate will not install any software on any MDT's without first notifying the City of Rockwall to determine compatibility with the software relating to Tyler Technologies. The City of Fate will also be responsible for any hardware maintenance related to their MDT's. The City of Rockwall Information Technology department will be available for support Monday through Friday, 8:00am until 5:00pm and will exclude city holidays/weekends with the exception of system-wide outages.

II. Duration of Agreement

This Agreement shall become effective upon execution by both parties (the effective date) and end on the 30th day of September 2024 (the "Primary Term"), unless terminated in the manner described in Section III below and/or renewed as provided herein.

The Agreement may be renewed for four (4) successive one-year terms if agreed to in writing by the parties at least sixty (60) days prior to the end of the Primary Term. This Agreement supersedes and otherwise terminates all prior agreements, written or oral, between the parties concerning the same services.

III. Termination

This Agreement may be terminated prior to the expiration date noted in Section II above with the occurrence of either of the following:

- 1. Either party may terminate the Agreement upon providing the other party written notice of termination at least one hundred twenty (120) days prior to the anticipated date of termination; or
- 2. Mutual agreement of termination of the Agreement, executed in writing by both parties, without the requisite one hundred twenty (120) days prior written notice; or
- 3. Either Party may terminate this Agreement for cause by giving the other Party written notice of its intent to terminate the Agreement at least thirty (30) days prior to the effective date of termination; however, prior to written notice of termination, a Party must allow the other Party fifteen (15) days to cure the error.

IV. Compensation

The formula to determine pro-rata share of costs shall be: call volume of police, fire, rescue, and EMS calls in Fate from the previous calendar year as the pro-rata share of total call volume to the Rockwall Dispatch Center. The costs to be shared include the previous fiscal year Police Department Communications Division operating budget, including mobile and portable radio equipment support and IT support services.

Compensation for any period shall be prorated in any period termination occurs prior to the expiration date.

V. <u>Relationship of Parties</u>

The parties intend that Rockwall, in performing services specified in this Agreement, shall act as an independent contractor and shall have control of the work and the manner in which it is performed. Neither Rockwall, its agents, employees, volunteer help or any other person operating under this Agreement shall be considered an agent or employee of Fate and shall not be entitled to participate in any pension or other benefits that Fate provides its employees.

VI. Acceptance of Responsibility

- 1. Rockwall agrees to and accepts full responsibility for the acts, negligence and/or omissions of all Rockwall employees and agents.
- 2. Fate agrees to and accepts full responsibility for the acts, negligence and/or omissions of all Fate employees and agents.
- 3. Pursuant to Government Code §791.006, Fate is responsible for any civil liability that arises from the services provided by Rockwall.
- 4. It is expressly understood and agreed that in the execution of this contract, neither Party waives, nor shall be deemed to have waived, any immunity or defense otherwise available to it against any claims arising out of the exercise of

governmental powers and functions,. The Parties acknowledge that they are both political subdivisions of the State of Texas and are subject to and will comply with applicable provisions of the Texas Tort Claims Act, as set out in Civil Practices and Remedies Code, Section 101.001 et seq. and the remedies authorized therein regarding claims or causes of action that may be asserted by third parties for accident, injury or death.

- 5. Fate will provide Rockwall's designated radio system administrator, to the extent reasonable and necessary, access upon apparatus and into Fate's facilities for the purpose of installing, inspecting, testing, operating, maintaining, repairing, upgrading, and servicing radio system equipment.
- 6. If Fate fails to pay any sum of money provided for in this Agreement within a thirty (30) day grace period of terms enumerated within Article IV above, or fails in the performance of any other of its obligations or the observance of any other covenants under this contract, the City may, at its option, terminate this contract per Section III.

VII. Miscellaneous Provisions

1. <u>Notice</u>. Any notice provided or required to be given under the terms of this Agreement, must be in writing and may be served by depositing same in the United States Mail, properly addressed, postage pre-paid, registered or return receipt requested or by hand-delivery. All notices and communications concerning this Agreement to be mailed or delivered to Rockwall shall be sent to the address of Rockwall as follows, unless and until Fate is otherwise notified:

Rockwall City Hall Attn: City Manager 385 S. Goliad Street Rockwall, Texas 75087

All notices and communications under this Agreement to be mailed or delivered to Fate shall be sent to the address of Fate as follows, unless and until Rockwall is otherwise notified:

Fate City Hall Attn: City Manager 1900 CD Boren Parkway Fate, Texas 75087

Any notices and communications required to be given in writing by one party or the other shall be considered as having been given to the addressee on the date the notice or communication is placed in the United States Mail or hand-delivered by other means.

2. <u>Entire Agreement</u>. This Agreement represents the entire and integrated agreement between the parties hereto and supersedes all prior negotiations, representations

and/or agreements, either written or oral. This Agreement may be amended only by a written instrument signed by both parties.

3. <u>Governing Law and Venue</u>. This Agreement and any of its terms, conditions or provisions, as well as the rights and duties of the parties hereto, shall be governed by the laws of the State of Texas. Venue for this Agreement shall lie in Rockwall County, Texas.

4. <u>Legal Construction</u>. In the event that any one or more of the provisions contained in this Agreement shall be held to be invalid, illegal, or unenforceable in any respect, such invalidity, illegality, or unenforceability shall not affect any other provision thereof, and this Agreement shall be construed as if such invalid, illegal or unenforceable provision had never been contained herein.

5. <u>Severability</u>. In the event that any portion of this Agreement shall be found to be contrary to law, it is the intent of the parties hereto that the remaining portions shall remain valid and in full force and effect to the extent possible.

6. <u>Authorization</u>. The undersigned officer and/or agents of the parties hereto are the properly authorized officials of the party represented and have the necessary authority to execute this Agreement on behalf of the parties hereto and each party hereby certifies to the other that any necessary resolutions extending said authority have been duly passed and approved and are now in full force and effect.

7. <u>Amendments</u>. Rockwall and Fate may amend this Agreement only by an instrument in writing and as approved by both parties.

8. <u>Counterparts</u>. The Agreement may be signed in counterparts, each of which shall be deemed to be an original.

9. <u>Waiver</u>. Notwithstanding any provision to the contrary, Rockwall and Fate do not waive any rights or obligations it may have, either at common law or by statute, through this Agreement or any other agreement between these same parties.

10. <u>Assignment</u>. This Agreement is not assignable.

11. <u>Sovereign Immunity</u>. The parties agree that neither has waived its sovereign immunity by entering into and performing its obligations under this Agreement.

12. <u>Representations</u>. Each signatory represents this Agreement has been read by the party for which this Agreement is executed, that each party has had an opportunity to confer with counsel, on the matters contained herein.

13. <u>Drafting Provisions</u>. This Agreement shall be deemed to have been drafted equally by all parties hereto. The language of all parts of this Agreement shall be constructed as a whole according to its fair and common meaning, and any presumption or principle that the language herein is to be construed against any party shall not apply. Headings in this Agreement

are for the convenience of the parties and are not intended to be used in construing this Agreement.

14. No Agency; Ownership of records. Nothing herein shall ever be interpreted as the creation of an agency, partnership, joint venture or any type of relationship except one of interlocal cooperation in the express manner provided by Tex. Gov't Code Ann. § 791.001 et seq. No right of access to the records of another party is created by this Agreement except as expressly stated herein. Fate shall have sole ownership of any data which is resident on equipment in the possession, custody, and control of Fate, whether or not it is transmitted to or otherwise accessible to Rockwall, and Rockwall shall make no claim of ownership to Fate's hosted data. Rockwall shall have sole ownership of all records created by which may embody, incorporate, manipulate, or reproduce information provided by Fate in association with this Agreement.

15. The Parties shall comply with all federal, state, and local laws and ordinances in connection with the work and services performed under this Agreement.

16. A Party to this Agreement shall not be responsible for delays or lack of performance by the Party or its officials, agents, or employees which result from acts beyond that Party's reasonable control, including acts of God, strikes, or other labor disturbances, or delays by federal or state officials in issuing necessary regulatory approvals and/or licenses or acts or failures to act by the other Parties. In the event of any delay or failure excused by this section, the time of delivery or of performance shall be extended for a reasonable time period to compensate for delay.

EXECUTED by the parties hereto, each respective entity acting by and through its duly authorized official as required by law, on the date specified on the multiple counterparts executed by such entity.

CITY OF FATE, TEXAS

CITY OF ROCKWALL, TEXAS

Michael Kovacs, City Manager

ATTEST:

Mary Smith, City Manager

ATTEST:

Vickey Raduechel TRMC, City Secretary

Kristy Teague, City Secretary



MEMORANDUM

TO:	Rockwall	City	Council

FROM: Joey Boyd, Assistant City Manager

DATE: September 11, 2023

SUBJECT: Dispatch and Radio Services Agreement with the City of Heath

The City of Rockwall provides the City of Heath Public Safety Department emergency 911 dispatch services, radio system support, and IT services for its public safety equipment. All cities within Rockwall County are on the same Rockwall County Interoperability Radio Network and the City of Rockwall provides 911 dispatch services for the cities of Rockwall, Fate and Heath. Rockwall County Sheriff's Department provides dispatch service for Rockwall County and the cities of Royse City and McClendon Chisolm.

The current five-year agreement that was approved in fiscal year 2018 expires on September 30, 2023. Attached is an Interlocal Agreement for City Council consideration that renews the agreement with Heath for fiscal year 2024. The Agreement will automatically renew for five (5) successive one-year terms unless either party notifies the other party that it will not renew this agreement sixty days prior to the end of the one-year term (original or subsequent term).

Compensation: the formula to determine pro-rata share of costs are: call volume of police, fire, rescue, and EMS calls in Heath from the previous calendar year as the pro-rata share of total call volume to the Rockwall Dispatch Center. The costs to be shared include the previous fiscal year Police Department Communications Division operating budget, including mobile and portable radio equipment support and IT support services. Heath's FY 24 pro-rata share is 16.97%, equaling \$275,091.

The City Council is asked to consider approval of the agreement and to authorize the City Manager to execute the interlocal agreement on behalf of the City of Rockwall.

INTERLOCAL AGREEMENT FOR EMERGENCY DISPATCH SERVICES

This Interlocal Agreement (the "Agreement") is entered on the _____ day of September, 2023 under the authority of Government Code Chapter 791 by and between the **City of Heath**, **Texas** (Heath) and the **City of Rockwall, Texas** (Rockwall), both Texas municipal corporations, acting herein through their duly authorized agents, officers and employees ("Agreement").

WITNESSETH

WHEREAS, the Interlocal Cooperation Act, Chapter 791 of the Texas Government Code authorizes units of local government to contract with one or more units of local government to perform governmental functions and services; and

WHEREAS, this Agreement is entered into pursuant to the authority, under the provisions of, and in accordance with, Chapter 791 of the Texas Government Code, for the performance of governmental functions and services; specifically, emergency dispatch and radio support services associated with police, fire, rescue, and EMS first responder and all related general police and fire services; and

WHEREAS, Rockwall provides these services to the citizens of Rockwall and has the capacity to service other municipalities; and

WHEREAS, Heath has investigated and determined that it would be advantageous and beneficial to the City and its inhabitants to provide emergency dispatch services to the Heath Department of Public Safety; and

WHEREAS, Heath desires to engage Rockwall and Rockwall desires to be engaged by Heath, to provide emergency dispatching and radio system support services as set forth herein; and

WHEREAS, the governing bodies of Rockwall and Heath desire to foster good-will and cooperation between the two entities; and

WHEREAS, Heath and Rockwall find that the compensation to be paid herein is in an amount that fairly compensates the performing party for the services or functions provided herein; and

WHEREAS, Rockwall and Heath deem it to be in the best interest of both entities to enter into this Agreement relative to emergency dispatch services.

NOW, THEREFORE, IN CONSIDERATION OF THE MUTUAL COVENANTS CONTAINED HEREIN, ROCKWALL AND HEATH AGREE AS FOLLOWS:

The purpose of this Agreement is to establish the terms under which Rockwall will provide police, fire and EMS dispatch services to Heath and the compensation that Heath will pay Rockwall for said services.

I. Services to be Performed

1. Rockwall shall provide to Heath emergency dispatching services and radio system services consisting of receiving emergency police, fire, rescue, and EMS calls and forwarding them to the Heath Department of Public Safety personnel via alpha pager and radio and Active 9-1-1. In order to facilitate such services, Heath shall provide to Rockwall's Communication personnel, on a continuing basis to stay current, all necessary street, vehicle, apparatus and response information, as well as all necessary dispatching information unique to Heath Department of Public Safety. Furthermore, Rockwall will provide radio system support for all mobile and portable radios used by the Heath Department of Public Safety

2. The City of Rockwall Information Technology Department will install and support software relating to Tyler Technologies on City of Heath procured mobile data terminals(MDT's). The City of Heath is responsible for the reimbursement of costs relating to software and licensing provided by the City of Rockwall. The City of Heath not install any software on any MDT's without first notifying the City of Rockwall to determine compatibility with the software relating to Tyler Technologies. The City of Heath will also be responsible for any hardware maintenance related to their MDT's. The City of Rockwall Information Technology department will be available for support Monday through Friday, 8:00am until 5:00pm and will exclude city holidays/weekends with the exception of system-wide outages.

II. Duration of Agreement

This Agreement shall become effective upon execution by both parties (the effective date) and end on the 30th day of September 2028 (the "Primary Term"), unless terminated in the manner described in Section III below and/or renewed as provided herein.

The Agreement will automatically renew for five (5) successive one-year terms, subject to termination provisions, unless a Party notifies the other Party that it will not renew this Agreement sixty (60) days prior to the end of the one-year term (original or subsequent term).

This Agreement supersedes and otherwise terminates all prior agreements, written or oral, between the parties concerning the same services.

III. Termination

This Agreement may be terminated prior to the expiration date noted in Section II above with the occurrence of either of the following:

- 1. Either party may terminate the Agreement upon providing the other party written notice of termination at least one hundred twenty (120) days prior to the anticipated date of termination; or
- 2. Mutual agreement of termination of the Agreement, executed in writing by both parties, without the requisite one hundred twenty (120) days prior written notice; or
- 3. Either Party may terminate this Agreement for cause by giving the other Party written notice of its intent to terminate the Agreement at least thirty (30) days prior to the effective date of termination; however, prior to written notice of termination, a Party must allow the other Party fifteen (15) days to cure the error.

IV. Compensation

The formula to determine pro-rata share of costs shall be: call volume of police, fire, rescue, and EMS calls in Heath from the previous calendar year as the pro-rata share of total call volume to the Rockwall Dispatch Center. The costs to be shared include the previous fiscal year Police Department Communications Division operating budget, including mobile and portable radio equipment support and IT support services.

Compensation for any period shall be prorated in any period termination occurs prior to the expiration date.

V. <u>Relationship of Parties</u>

The parties intend that Rockwall, in performing services specified in this Agreement, shall act as an independent contractor and shall have control of the work and the manner in which it is performed. Neither Rockwall, its agents, employees, volunteer help or any other person operating under this Agreement shall be considered an agent or employee of Heath and shall not be entitled to participate in any pension or other benefits that Heath provides its employees.

VI. Acceptance of Responsibility

- 1. Rockwall agrees to and accepts full responsibility for the acts, negligence and/or omissions of all Rockwall employees and agents.
- 2. Heath agrees to and accepts full responsibility for the acts, negligence and/or omissions of all Heath employees and agents.
- 3. Pursuant to Government Code §791.006, Heath is responsible for any civil liability that arises from the services provided by Rockwall.
- 4. It is expressly understood and agreed that in the execution of this contract, neither Party waives, nor shall be deemed to have waived, any immunity or defense otherwise available to it against any claims arising out of the exercise of governmental powers and functions,. The Parties acknowledge that they are both political subdivisions of the State of Texas and are subject to and will comply with applicable provisions of the Texas Tort Claims Act, as set out in Civil Practices and

Remedies Code, Section 101.001 et seq. and the remedies authorized therein regarding claims or causes of action that may be asserted by third parties for accident, injury or death.

- 5. Heath will provide Rockwall's designated radio system administrator, to the extent reasonable and necessary, access upon apparatus and into Heath's facilities for the purpose of installing, inspecting, testing, operating, maintaining, repairing, upgrading, and servicing radio system equipment.
- 6. If Heath fails to pay any sum of money provided for in this Agreement within a thirty (30) day grace period of terms enumerated within Article IV above, or fails in the performance of any other of its obligations or the observance of any other covenants under this contract, the City may, at its option, terminate this contract per Section III.

VII. Miscellaneous Provisions

1. <u>Notice</u>. Any notice provided or required to be given under the terms of this Agreement, must be in writing and may be served by depositing same in the United States Mail, properly addressed, postage pre-paid, registered or return receipt requested or by hand-delivery. All notices and communications concerning this Agreement to be mailed or delivered to Rockwall shall be sent to the address of Rockwall as follows, unless and until Heath is otherwise notified:

Rockwall City Hall Attn: City Manager 385 S. Goliad Street Rockwall, Texas 75087

All notices and communications under this Agreement to be mailed or delivered to Heath shall be sent to the address of Heath as follows, unless and until Rockwall is otherwise notified:

City of Heath – City Hall Attn: City Manager 200 Laurence Drive Heath, Texas 75032

Any notices and communications required to be given in writing by one party or the other shall be considered as having been given to the addressee on the date the notice or communication is placed in the United States Mail or hand-delivered by other means.

2. <u>Entire Agreement</u>. This Agreement represents the entire and integrated agreement between the parties hereto and supersedes all prior negotiations, representations and/or agreements, either written or oral. This Agreement may be amended only by a written instrument signed by both parties.

3. <u>Governing Law and Venue</u>. This Agreement and any of its terms, conditions or provisions, as well as the rights and duties of the parties hereto, shall be governed by the laws of the State of Texas. Venue for this Agreement shall lie in Rockwall County, Texas.

4. <u>Legal Construction</u>. In the event that any one or more of the provisions contained in this Agreement shall be held to be invalid, illegal, or unenforceable in any respect, such invalidity, illegality, or unenforceability shall not affect any other provision thereof, and this Agreement shall be construed as if such invalid, illegal or unenforceable provision had never been contained herein.

5. <u>Severability</u>. In the event that any portion of this Agreement shall be found to be contrary to law, it is the intent of the parties hereto that the remaining portions shall remain valid and in full force and effect to the extent possible.

6. <u>Authorization</u>. The undersigned officer and/or agents of the parties hereto are the properly authorized officials of the party represented and have the necessary authority to execute this Agreement on behalf of the parties hereto and each party hereby certifies to the other that any necessary resolutions extending said authority have been duly passed and approved and are now in full force and effect.

7. <u>Amendments</u>. Rockwall and Heath may amend this Agreement only by an instrument in writing and as approved by both parties.

8. <u>Counterparts</u>. The Agreement may be signed in counterparts, each of which shall be deemed to be an original.

9. <u>Waiver</u>. Notwithstanding any provision to the contrary, Rockwall and Heath do not waive any rights or obligations it may have, either at common law or by statute, through this Agreement or any other agreement between these same parties.

10. Assignment. This Agreement is not assignable.

11. <u>Sovereign Immunity</u>. The parties agree that neither has waived its sovereign immunity by entering into and performing its obligations under this Agreement.

12. <u>Representations</u>. Each signatory represents this Agreement has been read by the party for which this Agreement is executed, that each party has had an opportunity to confer with counsel, on the matters contained herein.

13. <u>Drafting Provisions</u>. This Agreement shall be deemed to have been drafted equally by all parties hereto. The language of all parts of this Agreement shall be constructed as a whole according to its fair and common meaning, and any presumption or principle that the language herein is to be construed against any party shall not apply. Headings in this Agreement are for the convenience of the parties and are not intended to be used in construing this Agreement.

14. No Agency; Ownership of records. Nothing herein shall ever be interpreted as the creation of an agency, partnership, joint venture or any type of relationship except one of interlocal cooperation in the express manner provided by Tex. Gov't Code Ann. § 791.001 et seq. No right of access to the records of another party is created by this Agreement except as expressly stated herein. Heath shall have sole ownership of any data which is resident on equipment in the possession, custody, and control of Heath, whether or not it is transmitted to or otherwise accessible to Rockwall, and Rockwall shall make no claim of ownership to Heath's hosted data. Rockwall shall have sole ownership of all records created by which may embody, incorporate, manipulate, or reproduce information provided by Heath in association with this Agreement.

15. The Parties shall comply with all federal, state, and local laws and ordinances in connection with the work and services performed under this Agreement.

16. A Party to this Agreement shall not be responsible for delays or lack of performance by the Party or its officials, agents, or employees which result from acts beyond that Party's reasonable control, including acts of God, strikes, or other labor disturbances, or delays by federal or state officials in issuing necessary regulatory approvals and/or licenses or acts or failures to act by the other Parties. In the event of any delay or failure excused by this section, the time of delivery or of performance shall be extended for a reasonable time period to compensate for delay.

EXECUTED by the parties hereto, each respective entity acting by and through its duly authorized official as required by law, on the date specified on the multiple counterpart executed by such entity.

CITY OF HEATH, TEXAS

CITY OF ROCKWALL, TEXAS

Aretha Adams, City Manager

ATTEST:

Mary Smith, City Manager

ATTEST:

Norma Duncan, City Secretary

Kristy Teague, City Secretary



FROM:

MEMORANDUM

TO: Mary Smith, City Manager

DATE: September 15, 2023

SUBJECT: ILA with RISD for SROs for 2023-2024 School Year

Edward Fowler, Chief of Police

The attached Interlocal Cooperation Agreement (ILA) between the City of Rockwall and the Rockwall Independent School District (RISD) is being submitted to Council for review and approval. The agreement outlines the agreed upon funding and services that will be provided by officers of the Rockwall Police Department acting in the capacity as School Resource Officers (SROs). This is a standard agreement that is entered into annually and the City agrees to provided eleven (11) SROs for the school year (September 2023-May 2024) with a costing of \$941,581.29 to be paid by RISD.

Attachment: 2023-2024 Rockwall ISD Internal Local Agreement

INTERLOCAL COOPERATION AGREEMENT FOR GOVERNMENTAL SERVICES RELATING TO A SCHOOL RESOURCE OFFICER PROGRAMBETWEEN THE CITY OF ROCKWALL AND THE ROCKWALL INDEPENDENT SCHOOL DISTRICT

THE STATE OF TEXAS

KNOW ALL MEN BY THESE PRESENTS:

COUNTY OF ROCKWALL

THIS AGREEMENT (the "Agreement"), entered into this ____day of August, 2023, by and between the CITY OF ROCKWALL (hereinafter called "CITY") and the ROCKWALL INDEPENDENT SCHOOL DISTRICT (hereinafter called "RISD").

5000

WITNESSETH:

WHEREAS, the CITY desires to enter into an agreement relating to providing certain professional police services to RISD in accordance with the program description and details as provided herein; and

WHEREAS, this Agreement is made pursuant to the authority granted to the parties pursuant to the Interlocal Cooperation Act, V.T.C.A. Government Code, Chapter 791 (the "Act").

WHEREAS, the primary purpose of the School Resource Officer (SRO) Program is the reduction and prevention of crime committed by juveniles and young adults and to promote the safety of children. This is accomplished by assigning <u>eleven (11)</u> fully outfitted and equipped police officers to school facilities on a semi-permanent basis while school is in session. The SRO Program accomplishes this purpose by achieving the established goals and objectives. Goals and objectives are designed to develop and enhance rapport between youth, police officers and school administrators. Officers who are chosen for this program are responsible for establishing the communication links and creating a free flow of information between all parties involved.

WHEREAS, the goals of the SRO Program are as follows:

- 1. Reduction of criminal offenses committed by juveniles and young adults.
- 2. Establish rapport with the students.
- 3. Establish rapport with the parents, faculty, staff, administrators and other adults.

Interlocal Cooperation Agreement for Governmental Services Relating to a School Resource Officer Program Between the City of Rockwall and the Rockwall ISD Page 1

- 4. Create and expand programs with vision and creativity to increase student participation, which will benefit the students, the school district, the police department, and the community.
- 5. Present a positive role image for students and adults.
- 6. Provide safety for students, faculty, staff and all persons involved with the school district.

NOW, THEREFORE, the parties hereby do mutually agree as follows:

1.

<u>Scope of Agreement: Duties and Responsibilities</u>: CITY shall provide eleven (11) licensed police officers for the RISD School Resource Officer Program ("SRO") for the 2023-2024 school year. The effective date of this Agreement shall be the first day of instruction for the current school year, beginning with the first day of instruction for the 2023-2024 school year ("Effective Date"). The duties of the SROs and each party are described herein.

П.

<u>Term of Agreement</u>: The term of this Agreement shall be for a period beginning upon the Effective Date and ending on the last day of instruction for the current school year. This Agreement may be renewed for one (1) year periods beginning on the Effective Date, upon written consent of the parties, for five (5) years.

111.

Payment for Services: The RISD agrees to reimburse the CITY for certain costs associated with the City's placement of Police Officers on the School Grounds from the Effective Date of this Agreement. The parties have heretofore agreed that RISD shall remit payment to the CITY in the amount of <u>941,581.29</u> (<u>104,620.14</u> per month) for the months of September 2023 through May 2024 ("Payment"). This amount reflects the SROs salary, benefits and any equipment or materials and supplies requiredby the SROS in the performance of their duties. These Payments shall satisfy the RISD's obligation for payment of SRO services for the entire school year to the CITY. The first monthly Payment shall be made by RISD to CITY on the15th day of the first month Payment is due.

RISD shall not be relieved of its obligation to pay the entire amount described in this Agreement in the event that CITY exercises its right to temporarily reassign the resource officer for a period not to exceed fifteen (15) business days when, in the sole judgment of CITY, their service is required in response to a CITY wide or major emergency, or in the event that the resource officer is absent due to sickness, injury, training or court

Page 2

appearances. However, CITY is required to furnish replacement officers on days when regular SROs are absent for any period exceeding thirty (30) business days. Replacement Officers must meet the selection requirements of SRO Applicants as statedherein. RISD shall be relieved of its obligation to pay if an absence exceeds fifteen (15) business days.

From time to time the RISD has need of police officers to perform security services at extracurricular activities. It is understood and agreed that the District will engage Police Officers to perform such security services on a contract labor basis and this agreement does not address the District's arrangements for these independent security services in any manner whatsoever.

IV.

OrganizationalStructure:

- Eleven (11) uniformed police officers designated as School Resource Officers will be assigned to RISD campuses, and will directly report to the Chief of Police, or his designee. All requests from RISD personnel regarding new SRO assignments or temporary reassignments with exception of requests pertaining to emergencies, shall be made through the RISD Superintendent or his designee. The SROs shall have properly equipped police vehicles and other necessary equipment available for their use in performing their duties and responsibilities.
- 2. The SRO Program shall utilize the SRO Triad concept as set forth by NASRO (National Association of School Resource Officers). The SRO concept reflects the philosophy of the School Resource Officer Program and adheres to the roles of Law Enforcement Officer, Counselor, and Teacher. The SROs are first and foremost Law Enforcement Officers for the CITY Police Department and shall be responsible for carrying out all duties and responsibilities of a police officer and shall remain at all times under the control, through the chain of command, of the CITY Police Department. All acts of commission or omission shall conform to the guidelines of the CITY Police Department Policies and Procedures Manual
- 3. The SROs report directly to the Chief of Police, or his designee, regarding all matters pertinent to their position and function. The SROs are enforcement officers in regards to criminal matters only. Presence of an SRO is expected on his/her assigned campus on most school days before classes start in the morning, between most class changes, during most lunch periods, on most school days immediately after school and during most any other time during the school day when students assemble in large groups. The purpose of that presence is to deter criminal behavior and not perform school duty.
- 4. RISD campus principals shall have operational oversight to coordinate efforts for the needs of their respective campuses.
- 5. In the case of any unresolved conflict, the Chief of Police and the RISD Superintendent shall consult on the best course of action. The Chief of Police

shall have final authority and final responsibility for operational control of the SRO Program.

- 6. Local, State and Federal law will prevail over RISD policies and procedures.
- 7. Conflicts involving violence or other dangerous situations should be reported immediately to the Chief of Police and RISD Superintendent.

V.

Independent Contractor Relationship: CITY is and at all times shall be deemed to be an independent contractor and shall be wholly responsible for the manner in which the SROs are assigned to the SRO Program and the way CITY performs the services required by the terms of this Agreement. Nothing herein shall be construed as creating the relationship of employer and employee, or principal and agent, between RISD and CITY or any of CITY's agents or employees. CITY assumes responsibility for the acts ofits employees as they relate to the services provided during the course and scope of their employment. CITY, its agents and employees, shall not be entitled to any rights or privileges of RISD employees and shall not be considered in any manner to be RISD employees. RISD may or may not desire to evaluate the services provided to RISD by the SRO Program. Any such evaluation should be presented to the CITY on a prescribed form.

VI.

<u>Selection of SRO:</u> CITY affirms that it has complied or will comply prior to the performance of any work for RISD, with the requirements regarding criminal background checks as provided under Texas Education Code, Chapter 22. This law requires the independent contractor to obtain all criminal history record information on all persons to whom the law applies through the Texas Department of Public Safety (DPS) clearinghouse. This process includes fingerprinting in order to submit the individuals to a national check. CITY must certify to RISD that the CITY has received all criminal history record information on all SROs, and that there were no positive hits. The cost of this requirement is to be paid by the CITY.

VII.

<u>SRO Duties and Responsibilities</u>: Basic responsibilities of the SROs will include but will not be limited to:

General duties and responsibilities set forth by the Chief of Police through standard operating procedures ("S.O.P.").

Planning and presentation of programs requested by the RISD or CITY Police personnel.

Any additional duties agreed upon the Chief of Police and the Superintendent of the Schools.

VIII.

Student Consultation:

The SROs are not formal counselors, and will not conduct or offer any formal or clinical psychological counseling, however they are to be used as a resource to assist students, faculty, staff and all persons involved with the RISD.

The SROs will advise students on responsibilities and procedures concerning criminal matters.

The SROs will give advice to help resolve issues between students that involve matters that may result in criminal violations, disturbances or disruptions.

Student confidentiality must be maintained in compliance with the Family Education Rights and Privacy Act ("FERPA").

IX.

Transporting Students:

The SROs shall not transport students in their vehicles except:

- 1. When the students are victims of a crime, under arrest, or some other emergency circumstance exists;
- 2. When the students are participants in a CITY Police Department program with parental consent;
- 3. When the students are suspended from school pursuant to school disciplinary action and the student's parents or guardian has refused or is unable to pick-up the student within a reasonable time period and the student is disruptive/disorderly and his/her continued presence on campus is a threat to the safety and welfare of other students and school personnel, as determined by the SRO or the SRO supervisor.

If the student to be transported off campus is not under arrest, a victim of a crime or violent/disruptive, the RISD shall provide transportation for the student and an SRO may accompany the school official in transporting the student.

SROs shall not transport students, excluding students who are participants in a CITY Police Department program including but not limited to the Police Explorer Program and the Campus Crime Stoppers Program, to any location other than the CITY Police Building, County Juvenile Detention Center, and or hospital unless it is determined that the student's parent, guardian or other responsible adult is at the

Page 5

I

location to which the student is being transported.

SROs shall not transport students, excluding students who are participants in a CITY Police Department program including but not limited to the Police Explorer Program and the Campus Crime Stoppers Program, in their personal vehicles.

SROs shall notify the school principal before removing a student from campus.

Χ.

Enforcement:

Although the SROs have has been placed in a formal education environment, they are not relieved of their official duties as enforcement officers. Decisions to intervene normally will be made when it is necessary to prevent violence, a breach of the peace, personal injury or loss of property. Citations should be issued and arrests made when appropriate and in accordance with CITY Police Department policies and procedures. When immediate action is needed and an SRO is not available, another officer may be dispatched to the school.

The SROs, when on duty, should investigate and prepare reports on all criminal offenses committed at the schools. Other CITY Police Department personnel may be summoned by the SROs as they deem necessary and or by RISD during the SROs absence.

XI.

Scheduling:

<u>Hours</u> - The SROs will work a forty (40) hour work week, and will coordinate their hours with school hours Monday through Friday. However, there may be occasions when this schedule is altered because of court appearances, sickness, injury, training and special assignments. The SROs are still considered non-exempt employees under the Fair Labor Standards Act and are subject to its provisions as well as CITY Police Department and CITY policy relating to overtime. All overtime requests from the District will be reviewed and approved by the Chief of Police or his designee.

<u>Holidavs and vacation</u> - The SROs will accrue holidays and vacation at the rate allowed by CITY policy. However, holidays and vacations may be scheduled to coincide with school holidays or when schools are closed. The SROS should accomplish as much of the required training as possible during these periods or during the summer when school is not in session, if reasonably practical. The Chief of Police in his sole discretion, shall have the power and authority to schedule all leave and training for the SROs as he deems necessary. <u>Substitution</u> - Substitution for the SROs by other officers will only be considered through a request to the Chief of Police and only on the joint written approval of the Chief of Police and RISD. Typically, this will only be considered for an extended leave as discussed in Section III.

XII.

Availability of Funds: Each party shall make payments required hereunder from current revenues, as required by the Agreement.

XIII.

Insurance: CITY is insured, and upon request by RISD, shall provide RISD documentation of its coverage, said coverage to meet the reasonable approval of RISD. CITY shall also provide, during the term of this Agreement, worker's compensation insurance, including liability coverage, in the amounts required by Texas state law, for any employee engaged in work under this Agreement. As to all insurance provided by CITY, it shall provide RISD with documentation, upon request, indicating such coverage prior to the beginning of any activities under this Agreement.

XIV.

<u>Termination:</u> This Agreement may be terminated by either party at its sole option and without prejudice by giving thirty (30) days written notice of termination to the other party. Upon termination of this Agreement, the CITY will assume any and all fiscal responsibilities for the officer from and after the effective date of termination.

<u>Replacement</u>: RISD may, for cause, request a replacement of the SRO. Such a request shall be made through the CITY Chief of Police, shall be in writing and shall set forth the basis for the request. A replacement SRO shall be provided as soon as possible giving due consideration for the CITY's staffing level and time required to complete the outside hiring process as necessary.

XV.

<u>Assignment of Agreement</u>: Neither party shall assign, transfer, or sub-contract any of its rights, burdens, duties or obligations under this Agreement without the prior written permission of the other party to this Agreement.

XVI.

<u>Waiver:</u> No waiver of a breach or any provision of this Agreement by either party shall constitute a waiver of any subsequent breach of such provision. Failure of either party to enforce at any time, or from time to time, any provisions of this Agreement shall not be construed as a waiver thereof.

Interlocal Cooperation Agreement for Governmental Services Relating to a School Resource Officer Program Between the City of Rockwall and the Rockwall ISD

Page 7

<u>Place of Performance: Venue:</u> Venue shall be in Rockwall County, Texas. The laws of the State of Texas shall govern the interpretation, validity, performance, and enforcement of this Agreement and the exclusive venue for any legal proceedings involving this Agreement shall be Rockwall County, Texas.

XVIII.

<u>Notices:</u> Notices to RISD shall be deemed given when delivered in person to the Superintendent of Schools of RISD, or on the next business day after the mailing of said notice addressed to said RISD by United States mail certified or registered mail, return receipt requested, and postage paid at 1050 Williams Street, Rockwall, Texas 75087.

Notices to CITY shall be deemed given when delivered in person to the CITY Manager or on the next business day after the mailing of said notice addressed to said CITY by United States mail, certified or registered mail, return receipt requested, and postage paid at 385 South Goliad, Rockwall, Texas 75087.

XIX.

Severability Provisions: If any provisions of this Agreement are held to be illegal, invalid or unenforceable under present or future laws, (1) such provision shall be fully severable; (2) this Agreement shall be construed and enforced as if such illegal, invalid or unenforceable provisions had never been a part of this Agreement; and (3) the remaining provisions of this Agreement shall remain in full force and effect and shall not be affected by the illegal, invalid or unenforceable provision or by its severance from this Agreement.

XX.

<u>Entire Agreement of Parties</u>: This Agreement and all exhibits shall be binding upon the parties hereto, their successors and assigns, and constitutes the entire agreement between the parties. No other agreements, oral or written, pertaining to the performance of the Agreement exists between the parties. This Agreement can be modified only by an agreement in writing, signed by both parties.

XXI.

Immunity: CITY and RISD agree that neither party has waived its respective sovereign immunity by entering into and performing the obligations under this Agreement.

Interlocal Cooperation Agreement for Governmental Services Relating to a School Resource Officer Program Between the City of Rockwall and the Rockwall ISD Page 8

XX:II.

Liability:

Any claims by third parties arising as a result of the enforcement of Local, State or Federal law, including employment claims, shall be handled by, and be the responsibility of, the CITY. Any claims by third parties arising as a result of the enforcement of RISD policy or procedure shall be handled by, and be the responsibility of RISD.

IN WITNESS WHEREOF, the parties have executed this Agreement in the year and day first above written.

By

Bv:

Attest:

Attest:

Dr. John Villarreal, Superintendent Rockwall Independent School District

Mary Smith, City Manager

City of Rockwall

Rockwall Independent School District

City of Rockwall

Interlocal Cooperation Agreement for Governmental Services Relating to a School Resource Officer Program Between the City of Rockwall and the Rockwall ISD

Page 9



MEMORANDUM

TO:	Mayor and City Council Members
FROM:	Kristy Teague, City Secretary
DATE:	September 18, 2023
SUBJECT:	Annual ILA for Fire Protection Services

This is a standard interlocal agreement that the city and county enter into annually. Council is being asked to consider authorizing the Clty Manger and Fire Chief to execute the agreement on behalf of the city at this time.

ATTACHMENTS:

1. Rck County_City Fire Protection agreement_09-18-23

INTERLOCAL AGREEMENT FOR FIRE PROTECTION SERVICES

THIS AGREEMENT is made and entered into by and between the County of Rockwall, Texas, hereinafter referred to as "County" and the City of Rockwall, Texas, hereinafter referred to as "City" or "Rockwall".

WITNESSETH:

WHEREAS, pursuant to §352.001(b)(3) of the Texas Local Government Code, a county is authorized to execute interlocal agreements with any city, town or village within such county to provide fire protection services to the citizens of any such county residing outside the corporate limits of any city, town or village; and

WHEREAS, pursuant to Chapter 791 of the Texas Government Code, the City is authorized to execute interlocal agreements with a county to provide governmental services and functions such as fire protection; and

WHEREAS, the City is the owner of certain trucks and other equipment designed for and capable of being used in the protection of persons and property from and in the suppression and fighting of fires; and

WHEREAS, the County desires to obtain such services for its citizens residing in unincorporated areas of the County, and the City is willing to provide such services as hereinafter set forth and provided.

NOW, THEREFORE, it is mutually agreed by and between the parties hereto as follows:

Section 1. That the recitals set forth above are true and correct and incorporated herein.

Section 2. Definitions. The following words shall have the following meanings when used in this Agreement:

a) "Call" means each response by the City of Rockwall Fire Department to rescues, auto accidents, actual fire, false alarms, fires to be found extinguished on arrival of the City's fire unit or units, potential fire situations or emergencies.

- b) "Chief Administrative Officer" means the Mayor or City Manager of the City.
- c) "District" means the area within the boundaries of Rockwall County, Texas, for which the City of Rockwall Fire Department has permanent responsibility for first alarm response to fires in such district. This includes Public Protected Classification, outside protected areas, and Fire Districts defined by the Texas Department of Insurance.
- d) "Employed" means a fire fighter who is paid a salary by the City, or volunteer fire fighter.
- e) "Fire Chief" means the Fire Chief of the City or his duly authorized designees.
- f) "Fire Fighter" means a fire fighter of the City.
- g) "Requesting Party" means the entity requesting fire protection assistance from the City for fire services for residents of the County, but not living within any city's incorporated limit.

Section 3. The parties hereto hereby agree that the City will provide fire equipment and services to points in the County which are outside the corporate limits of any city in the County, but inside the boundary limits known as First Alarm County District for the City. Areas outside such boundary shall be known as the Second Alarm County District for the City, and a closer fire department shall be notified for first response.

Section 4. In consideration of such service, the County will pay to the City the sum of Sixty-Five Thousand Six Hundred and Thirty-Three (65,633.00) dollars for calls outside the corporate limits of any city in the County subject to annual funding approval by the Rockwall County Commissioner's Court during the regular budget process. Said payment shall be made on an annual basis upon written request from the City to the Rockwall County Auditor and will be payable within thirty (30) days after receipt of such, by the Auditor's Office.

Section 5. County hereby gives and grants to the City full and complete authority to operate its fire fighting vehicles on and over public roads, highways, and other thoroughfares of the County and other public places.

Section 6. City shall, at its own cost and expense, purchase and keep in force at all times insurance for the minimum amount of liability under the Texas Tort Claims Act. City agrees to provide copies of such policy or policies of insurance and/or other evidence satisfactory to the County Auditor of Rockwall County, Texas.

Section 7. The Fire Chief shall be the sole judge of the amount and type of equipment and number of personnel dispatched to calls made pursuant to this Agreement. Said Fire Chief, or his designee, shall be in charge of the firefighting techniques used in response to any calls.

For each call made pursuant to this Agreement, the Fire Chief shall prepare a report showing the date, location, and description of the call. True copies of such reports shall be on file with the Fire Chief and available for review by the County Auditor or Commissioner's Court of the County.

Section 8. City hereby agrees to render services to other Fire Districts within the County if backup emergency assistance is requested. The City's fire fighters shall report to the Requesting Party's Officer In Control at the location to which they have been assigned, and shall be under the command of the Requesting Party's Fire Chief and will be released when their services are no longer required.

Calls for assistance may be aborted only by (1) another Fire Department at the scene; (2) an officer of the Sheriff's Department at the scene; (3) a State Department of Public Safety Officer at the scene; (4) the responding department's Fire Chief or designee; (5) or Dispatch.

Section 9. While any fire fighter, regularly employed as such by the City, is in the service of the Requesting Party, such fire fighter shall be a fire fighter of the Requesting Party and be under the command of the Requesting Party's Chief, with all the powers of a regular fire fighter of the Requesting Party, as fully as if such fire fighter were within the territorial limits of the governmental entity where such fire fighter is regularly employed. A fire fighter's qualifications for employment by the governmental entity by which he or she is regularly employed shall constitute such fire fighter's qualifications for such position within the territorial limits of the Requesting Party, and no other oath, bond or compensation need be made.

Section 10. Each party to this Agreement expressly waives the right to recovery from the other party for reimbursement of wages, disability, pension payments, damages to equipment and clothing, medical expenses, travel, food and lodging expenses.

Section 11. Any fire fighter or other person who is assigned, designated or ordered by the Fire Chief of the party which regularly employs such, to perform duties pursuant to this Agreement, shall receive the same wages, salary, pension, compensation and all other rights for such service, including injury benefits, death benefits, and worker's compensation benefits, as if the service had been rendered within the territorial limits of the party where such fire fighter is regularly employed. Moreover, all wage and disability payments, including worker's compensation benefits, pension payments, damage to equipment and clothing, medical expenses, and expenses of travel, food and lodging, shall be paid by the party which regularly employs such person in the same manner as if the service had been rendered within the territorial limits of the party where such fire fighter is regularly for and lodging, shall be paid by the party which regularly employs such person in the same manner as if the service had been rendered within the territorial limits of the party where such fire fighter is regularly employed.

Section 12. In the event that any person performing fire fighting services pursuant to this Agreement shall be cited as a party to any civil lawsuit, state or federal, arising out of the performance of those services, such fire fighter shall be entitled to the same benefits that he or she would be entitled to receive if such civil action had arisen out of the performance of such person's

duties as a member of the department where and in the jurisdiction of the party where such person is regularly employed.

Section 13. Each party to this Agreement expressly waives all claims against the other party for compensation arising from loss, damage, personal injury or death occurring as a consequence of the performance of this Agreement.

Section 14. Third party claims against parties hereto shall be governed by the Texas Tort Claims Act or other appropriate statutes, charters and ordinances of the parties.

Section 15. It is expressly understood and agreed that by executing this Agreement, neither party waives, nor shall be deemed hereby to waive, any immunity or defense that would otherwise by available to it, against claims arising in the exercise of governmental powers and functions.

Section 16. This Agreement shall be binding upon and inure to the benefit of the parties hereto and their respective heirs, executors, administrators, legal representatives, successors and assigns.

Section 17. This Agreement shall be governed by and constructed in accordance with the laws of the State of Texas. Venue shall be in Rockwall County, Texas.

Section 18. If any one or more of the provisions contained in this Agreement shall, for any reason, be held to be invalid, illegal or unenforceable in any respect, such invalidity or illegality shall be construed as if such invalid, illegal or unenforceable provision had never been contained herein, and shall not render the entire Agreement invalid.

Section 19. This Agreement constitutes the entire Agreement and understanding between parties. Any modification, change or amendment to this Agreement shall be in writing and approved by both parties.

Section 20. This Agreement shall become effective as of October 1, 2023 and shall continue through September 30, 2024.

IN WITNESS WHEREOF, the parties hereto have caused this Agreement to be executed under authority of appropriate action taken by their respective governing bodies.

COUNTY OF ROCKWALL, TEXAS

Frank New County Judge

CITY OF ROCKWALL, TEXAS

Mary Smith, Rockwall City Manager

Kenneth Cullins, Rockwall Fire Chief

INTERLOCAL AGREEMENT FOR FIRE PROTECTION SERVICE CITY OF ROCKWALL - Page 5



MEMORANDUM

- TO: Mayor and City Council Members
- FROM: Mary Smith, City Manager
- DATE: September 18, 2023

SUBJECT: Affirm City's Investment Policy

The City's investment policy is amended periodically to reflect changes in state law pertaining to the investment of public funds. No changes were made as a result of the most recent legislative session. The statute requires the City to annually re-adopt the policy and that is accomplished with the accompanying Resolution.

The policy includes language listing the types of investments the City can make. While the policy outlines a variety of authorized investments, we limit our portfolio to money markets, local government pools, and high-quality governmental securities.

Staff recommends adoption of the Resolution and will be available at the meeting to answer any questions Council may have.

ATTACHMENTS:

- 1. 23-07_Resolution Adopting Citys Investment Policy_09-18-23
- 2. 23-07_EXHIBIT A_Investmeent Policy

CITY OF ROCKWALL, TEXAS

RESOLUTION NO. 23 - 07

A RESOLUTION OF THE CITY COUNCIL OF THE CITY OF ROCKWALL, TEXAS ADOPTING THE CITY OF ROCKWALL'S INVESTMENT POLICY; PROVIDING FOR AN EFFECTIVE DATE.

WHEREAS, Chapter 2256 of the Texas Government Code, commonly known as the "Public Funds Investment Act," requires the City to adopt an investment policy by resolution and any amendments thereto; and

WHEREAS, the Public Funds Investment Act requires the Investment Officer of the City to attend investment training; and

WHEREAS, the City of Rockwall approves attendance in the investment training courses sponsored by the Texas Municipal League and the University of North Texas Center for Public Management as required by the Public Funds Investment Act; and

WHEREAS, the attached investment policy and incorporated revisions comply with the Public Funds Investment Act, as amended, and authorize the investment of city funds in safe and prudent investments.

NOW THEREFORE, BE IT RESOLVED BY THE CITY COUNCIL OF THE CITY OF ROCKWALL, TEXAS, THAT:

Section 1. the City of Rockwall has complied with the requirements of the Public Funds Investment Act, and the Investment Policy, attached hereto as Exhibit A, is hereby adopted as the investment policy of the city;

Section 2. this resolution shall be in full force and effect from and after its passage and it is accordingly so resolved.

PASSED AND APPROVED BY THE CITY COUNCIL OF THE CITY OF ROCKWALL, TEXAS THIS 18^{TH} DAY OF <u>SEPTEMBER</u>, 2023.

APPROVED:

Trace Johannesen, Mayor

ATTEST:

Kristy Teague, City Secretary

EXHIBIT A

City of Rockwall Investment Policy

Introduction:

It is the policy of the City of Rockwall to invest public funds in a manner which will provide the maximum security with the highest investment return while meeting the daily cash flow demands of the city and conforming to all requirements of Chapter 2256 of the Government Code, as amended.

Scope:

This investment policy applies to all financial assets of the City of Rockwall. These funds are reported in the City of Rockwall's Comprehensive Annual Financial Report.

Objectives:

The City of Rockwall shall manage its investments with the following objectives listed in order of priority: Preservation and Safety of principal, Liquidity, and Yield. All investments shall be managed in a manner responsive to the public trust and consistent with state and local law.

Investment Officer:

The Director of Finance is designated as the Investment Officer of the City. The Investment Officer shall be responsible for compliance with all City Investment Policies and shall develop procedures and controls to ensure policy compliance. The Investment Officer shall not buy or sell an investment, or use as a broker for any transaction, any person or entity with whom a personal business relationship exists or to whom they are related within the second degree by affinity or consanguinity. The Investment Officer shall be responsible for the preparation and submission of all required reports to the City Council and City Manager. The Investment Officer shall be responsible for making investments using judgment and care, under prevailing circumstances at the time of the investment that a person of prudence, discretion, and intelligence would exercise in the management of the person's own affairs. In determining whether the Investment Officer has exercised these traits, with respect to an investment decision, the following criteria should be taken into consideration:

- 1. The investment of all funds under the control of the Investment Officer rather than consideration of the prudence of a single investment.
- 2. Whether the investment decision was consistent with the written investment policies of the City.

The Investment Officer shall be required to obtain all training required under Chapter 2256 or as required by the City. Training must include education in investment control, security risks, strategy risks, market risks and compliance with Chapter 2256.

Authorized Investments:

The following are authorized investments for the City of Rockwall; provided, however that at no time shall assets of the City be invested in any instrument or security not authorized for investment under the Act, as the Act may from time to time be amended. Generally the philosophy of the City will be to purchase securities with maturity no longer than 5 years

- 1. Obligations of the United States or its agencies and instrumentalities with finite maturity dates, with a maximum maturity of not greater than 5 years. Laddering of investments should be considered.
- 2. Direct Obligations of the State of Texas or its agencies and instrumentalities, with stated finite maturity dates.
- 3. Other Obligations, with finite maturity dates, the principal and interest of which are unconditionally guaranteed or insured by or backed by the full faith and credit of the State of Texas or the United States or their respective agencies and instrumentalities, including obligations that are fully guaranteed or insured by the Federal Deposit Insurance Corporation or by the explicit full faith and credit of the United States.
- 4. Obligations of states, agencies, counties, cities, and other political subdivisions of any state rated as to investment quality by a nationally recognized investment rating firm not less than A or its equivalent.
- 5. Certificates of deposits issued by a state or national bank domiciled in the State of Texas or a savings bank domiciled in the State of Texas provided that it is:
 - a. Guaranteed or insured by the Federal Deposit Insurance Corporation or its successor;
 - b. Secured by obligations outlined in items 1-4. The market value of all collateral must be marked to market on a daily basis and shall not be less than 102% of the principal amount of the certificate plus accrued interest.
 - c. Secured in any other manner and amount provided by law for deposits of the investing entity.
- 6. Repurchase agreements which are fully collateralized by obligations of the United States or its agencies and instrumentalities marked to market on a daily basis with a market value of at least 102% of the principal invested, including accrued interest, the securities being purchased must be pledged to the entity and held in the entities name by a third party selected and approved by the City. The repurchase agreement must have a defined termination date and be placed through a primary government

securities dealer or a financial institution doing business in the State. The repurchase agreements should be secured by obligations approved in this policy.

- 7. Banker acceptances having a stated maturity of 270 days or fewer, to be liquidated in full at maturity, which are rated not less than A-1 or P-1 (or an equivalent rating) by at least one nationally recognized credit rating agency provided that it is eligible for collateral for borrowing from a Federal Reserve Bank.
- 8. Commercial paper having a stated maturity of 270 days or less and is rated not less than A-1 or P-1 (or an equivalent rating) by at least two nationally recognized rating agencies or one nationally recognized rating agency and is fully secured by an irrevocable letter of credit issued by a bank organized and existing under the laws of the United States.
- 9. No-load money market mutual fund registered with and regulated by the Securities and Exchange Commission (SEC), which has a dollar-weighted average stated maturity of 90 days or less. It must have included in its investment objectives its intent to maintain a stable net assets value of \$1 for each share. The fund must provide the City with a prospectus and other information required by the SEC.
- 10. No-load mutual funds, registered with and regulated by the SEC, having an average weighted maturity of less than two years, and which invests exclusively in investments approved by this policy.
- 11. Investment Pools which are approved by the City Council, provided they meet all the criteria for investment pools outlined in Chapter 2256 and maintain a continuous rating not lower than AAA or AAA-m (or an equivalent rating) from at least one nationally recognized rating service.

Unauthorized Investment:

- 1. Any investment not expressly authorized by this policy.
- 2. Obligations whose payment represents the coupon payments on the outstanding principal balance of the underlying mortgage backed security collateral and pays no principal.
- 3. Obligations whose payment represents the principal stream of cash flow from the underlying mortgage-backed security collateral and bears no interest.
- 4. Collateralized Mortgage Obligations.

- 5. Diversification requirements:
 - a. Invest in aggregate more than 15% of its monthly average fund balance, excluding bond proceeds and reserves and other funds held for debt service in a no load money market mutual fund.
 - b. Invest any portion of bond proceeds, reserves and funds held for debt service in a non-money market mutual fund.
 - c. Invest in any one mutual fund an amount that exceeds 10% of the total assets of the mutual fund.
- 6. Guaranteed Investment Contracts.
- 7. Any investment that requires a minimum rating does not qualify as an authorized investment during the period the investment does not have the minimum rating. All prudent measures shall be taken consistent with this policy to liquidate an investment that does not have the minimum rating. Ratings are to be monitored on a weekly basis based on independent information from a nationally recognized rating agency.

Requirement and Selection of Broker/Dealers:

The governing body of the City shall at least annually review, revise & adopt a list of qualified brokers that are authorized to engage in investment transactions with the City of Rockwall. Persons seeking to sell to or purchase from the City investments must submit to the Investment Officer a written summary of their qualifications and the firm they represent. After the Investment Officer has conducted a thorough review, a copy of the City's Investment Policy shall be submitted for their review. The registered principal of the organization seeking to buy or sell an authorized investment must execute a written instrument agreement substantially to the effect that the registered principal as well as all brokers who may be in contact with the City have received and reviewed the policy thoroughly and that the business organization has implemented reasonable procedures and controls in an effort to preclude imprudent investment activities arising out of investment transactions conducted between the organization and the City. Upon written receipt of this instrument, the Investment Officer shall place their name on a list of authorized broker/dealers.

Clearing and Safekeeping:

Settlement transactions may be by electronic means to the contracted institution on a delivery versus payment basis with safekeeping at their location. SIPC insurance is required for safekeeping at the advisor institution.

Investment Strategies:

Investment Strategies for all funds shall seek to provide the following objectives:

- a. Suitability of Investment
- b. Preservation of Capital and Protection of Principal
- c. Maintenance of sufficient liquidity to meet operating needs
- d. Marketability of each investment
- e. Diversification of Investments
- f. Maximization of Return (yield)

The overall investment strategy of the City is based on the premise that a certain amount of City funds will be needed to pay current year expenditures or for projects that are to be completed within a specific time frame. These funds are to be invested in the short end (less than 1 year) of the yield curve or in the immediate portion of the yield curve (1-3 years) in order to meet the cash needs of specific projects. Remaining funds are considered to be reserves and, barring any unforeseen emergencies or events beyond the City's control, it is considered that these funds may be invested in securities generally maturing within 5 years so that the City may meet cash flow needs while attaining a higher possible rate of return. It is understood that longer term investments are sensitive to changes in interest rates and other market conditions; however, it is the City's belief that such securities may be held to maturity if necessary.

The primary objective is safety and liquidity with a reasonable yield. Authorized securities will be of the highest credit quality. The portfolio will be diversified to avoid market and credit risk. Diversification requirements can be met by maintaining a maximum 6 months weighted average maturity.

The General Operating Fund and Water/Sewer Fund are the primary operating funds of the City. The investment strategy must allow for the investment of anticipated cash flows to meet the anticipated liabilities of the funds. This is accomplished through short term investments including, but not limited to, repurchase agreements, investment pools, agency notes, commercial paper, Certificates of Deposit, and money market funds. Reserves of these funds may be invested in longer-term investments.

The Capital Project Funds are for defined projects with specific liability time frames. The strategy for these funds is to time investment maturities to anticipated project payments. The projects may require investments with short to intermediate maturities.

The Debt Service Funds should consist of short-term investments whose stated maturities meet the scheduled debt service payment timelines. Reserves may be invested in longer-term investments. Special Revenues and Internal Service Funds investments should be in short-term instruments with maturities laddered to meet projected cash needs. Reserves are idle funds that may be invested in immediate to longer-term investments after analysis of future plans for use of the funds.



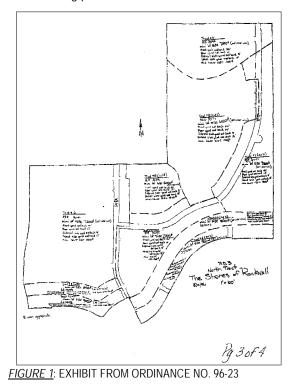
CITY OF ROCKWALL CITY COUNCIL MEMORANDUM

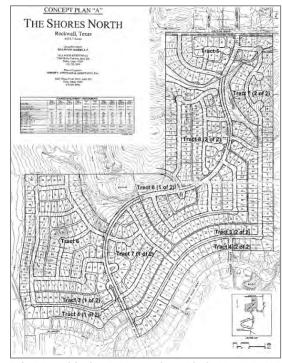
PLANNING AND ZONING DEPARTMENT 385 S. GOLIAD STREET • ROCKWALL, TX 75087 PHONE: (972) 771-7745 • EMAIL: PLANNING@ROCKWALL.COM

TO:	Mayor and City Council
CC:	Mary Smith, <i>City Manager</i> Joey Boyd, <i>Assistant City Manager</i>
FROM:	Ryan Miller, Director of Planning and Zoning
DATE:	September 18, 2023
SUBJECT:	Z2023-038; Amendment to Planned Development District 3 (PD-3)

On June 5, 2023, the City Council directed staff to begin the process of initiating zoning to amend the City's older Planned Development (PD) Districts in order to prepare consolidating ordinances (*i.e. writing one* [1] ordinance that supersedes all previous ordinances for the Planned Development Districts). The purpose of this effort is to [1] make zoning easier to understand for the City's external customers (*i.e. developers, homebuilders, and citizens*), and [2] to make the zoning ordinances easier to interpret internally by City staff; however, the proposed consolidating ordinances are <u>not</u> intended to change any of the requirements, land uses, concept plans, or development standards stipulated for any Planned Development (PD) District. This was successfully done recently to the Planned Development (PD) District for the Chandler's Landing Subdivision (*i.e. Planned Development District 8 [PD-8]*).

The Shores Subdivision -- *also known as Planned Development District 3 (PD-3)* -- was originally adopted in 1972, and currently consists of 116 pages of regulations within 11 regulating ordinances. The biggest issue that staff has with interpreting this Planned Development (PD) District is that *Ordinance No. 96-23 -- which was City initiated, currently regulates the majority of the Shores Subdivision, and changed the zoning of certain tracts in PD-3 -- does not align with the phases that were actually platted and constructed. Specifically, this affects all of the Shores North phases as seen in <i>Figures 1 & 2*. This means that the lot sizes and dimensional requirements that were approved through the zoning ordinance do not correspond with the lots sizes and dimensional requirements that were approved through the concept plans and subsequent subdivision plats and building permits.





<u>FIGURE 2</u>: CONCEPT PLAN USED TO SUBDIVIDE AND PERMIT HOUSING IN THIS SUBDIVISION

This issue also exists in *Tracts O & P* as depicted in staff's updated concept plan contained in the draft ordinance. In addition, Tract 3 (*i.e. the Shores HOA Clubhouse and Rockwall Golf and Athletic Club*) does <u>not</u> include development standards or a base zoning district in any of the ordinances that make up Planned Development District 3 (PD-3); however, staff has found documentation showing that the development of this area was constructed under both the General Retail (GR) District requirements contained in the 1997 Zoning Ordinance and the *General Commercial District Standards* contained in the 2012 version of the Unified Development Code (UDC). To remedy these issues staff researched the building permits and development cases (*depicted in the attached timeline*) to ascertain the development standards for each of these properties and incorporate them into the proposed draft ordinance. With this being said, since staff utilized standards that match the approved concept plans, subdivision plats, and building permits for these phases of the Shores Subdivision, the proposed zoning ordinance <u>does not</u> change the land uses and density and dimensional requirements for any of the existing properties in Planned Development District 3 (PD-3). Rather the proposed draft ordinance will bring what was constructed into unison with the approved zoning for these areas.

This being a zoning case, staff sent out 2,216 notices to all property owners and occupants of the Shore Subdivision and within 500-feet of the Shores Subdivision. In addition, staff notified the Rockwall Shores, the Shores on Lake Ray Hubbard, the Random Oaks/Shores, Promenade Harbor, Harlan Park, Stone Creek, Lakeview Summit, the Preserve, and the Hillcrest at the Shores Homeowner's Associations (HOAs), which were the only HOAs within 1,500-feet of the subject property. Included within the notice was a link to the City's website -- which has all of the zoning documents (i.e. the current Planned Development District 3 [PD-3] ordinances and the proposed draft ordinance) associated with the case --, and included with the notice was a letter explaining the purpose of the zoning amendment. To date, staff has received:

- (1) Two (2) property owner notifications from two (2) property owners located within the Shores Subdivision in favor of the proposed amendment.
- (2) Two (2) property owner notifications from two (2) property owners located within the Shores Subdivision opposed to the proposed amendment (*staff should point out that neither notice seem to address the intent of the case*).
- (3) Two (2) property owner notifications from two (2) property owners located within the 500-foot notification buffer, but outside of the Shores Subdivision in favor of the proposed amendment.
- (4) One (1) email from one (1) property owner outside of the Shores Subdivision in favor of the proposed amendment.
- (5) One (1) response from the online *Zoning & Specific Use Permit Input Form* from one (1) property owner in the Shores Subdivision in favor of the proposed amendment.
- (6) One (1) response from the online *Zoning & Specific Use Permit Input Form* from one (1) property owner in the Shores Subdivision indicating being both in favor and opposed to the proposed amendment.

For the City Council's review, staff has included a copy of the current and proposed Planned Development District 3 (PD-3) in the attached packet. In accordance with the requirements of the Unified Development Code (UDC), staff brought the proposed zoning amendment to the Planning and Zoning Commission. On September 12, 2023, the Planning and Zoning Commission approved a motion to recommend approval of the case by a vote of 6-0, with Commissioner Womble absent. Should the City Council have any questions, staff will be available at the <u>September 18, 2023</u> City Council meeting.



CITY OF ROCKWALL

PLANNING AND ZONING COMMISSION MEMORANDUM

PLANNING AND ZONING DEPARTMENT 385 S. GOLIAD STREET • ROCKWALL, TX 75087 PHONE: (972) 771-7745 • EMAIL: PLANNING@ROCKWALL.COM

TO:	Planning and Zoning Commission
FROM:	Ryan Miller, Director of Planning and Zoning
DATE:	September 12, 2023
SUBJECT:	Development Cases for Planned Development District 3 (PD-3)

The Shores Subdivision -- also known as Planned Development District 3 (PD-3) -- was originally adopted in 1972, and currently consists of 116 pages of regulations within 11 regulating ordinances. The following is a timeline and summary of the ~85 development cases associated with this Planned Development District:

<u>RED</u>: EXPIRED ORDINANCES <u>BLUE</u>: SUPERSEDED ORDINANCES <u>GREEN</u>: PARTIALLY SUPERSEDED ORDINANCES

- <u>1972</u>: The original Planned Development District 3 (PD-3) was established as part of the 1972 Zoning Ordinance, and allowed the following land uses: Single-Family Dwellings, Single-Family Cluster Home Housing, Duplexes, Townhomes, Multiple Family Dwellings, Neighborhood Services, General Retail, Church, School, Park, Community Center, and Golf Course. [SUPERSEDED BY ORDINANCE NO. 73-02]
- <u>FEBRUARY 5, 1973 (ORDINANCE NO. 73-02)</u>: This ordinance superseded the existing Planned Development District 3 (PD-3), and adopted a concept plan for the 439.70-acre tract of land that allowed a total of 2,115 dwelling units. These units consisted of single-family homes, cluster homes, and apartments. In addition, the ordinance allowed the following non-residential land uses: Church and Day School, School and Park Site, General Retail, Neighborhood Services and Office, Inn Restaurant, Pro Shop Marina, and Golf. [SUPERSEDED BY ORDINANCE NO. 77-19A]
- <u>OCTOBER 3, 1977 (ORDINANCE NO. 77-19A)</u>: This ordinance superseded Ordinance No. 73-02, and added an additional 147.10-acres to the Planned Development District for a total of 586.80-acres. Under this amendment the land uses were changed to: Single-Family Detached, Cluster Attached (Eight [8] Units Per Acre), Multi-Family (18 Dwelling Units Per Acre), Retail, Recreation, Recreation (Golf Course), and School Park. In addition, this amendment added minimum lot area, lot depth, and lot width standards for each lot type. [SUPERSEDED BY ORDINANCE NO. 80-33]
- <u>DECEMBER 1, 1980 (ORDINANCE NO. 1980-33)</u>: This ordinance superseded Ordinance No. 77-19A, changing the approved concept plan and added phasing for certain thoroughfare improvements proposed for the subdivision. Under this amendment the land uses were changed to: *Single-Family Detached, Cluster Attached, Multiple, Patio Homes, Retail, School,* and *Golf Course and Facilities.* This amendment also increased the number of permitted housing units from 2,115 to 2,714. [PARTIALLY SUPERSEDED BY ORDINANCE NO.'s 83-39, 89-04, 94-35, & 96-23]
- <u>APRIL 16, 1981</u>: Final Plat for Phase 2 of the Shores Subdivision was approved.
- <u>DECEMBER 3, 1984 (ORDINANCE NO. 1984-59)</u>: [Case No. PZ1984-101-01] This ordinance added a Temporary Recreation Vehicle Storage Area to the Planned Development District. This area was located at the then terminus of Shores Boulevard north of Shores Circle (approximately in the location of Islemere Drive or Aberdeen Lane). [EXPIRED]
- <u>APRIL 8, 1986 (ORDINANCE NO. 86-23)</u>: [Case No. PZ1985-59-01 & PZ1985-102-01] This ordinance allowed a Private Club as an accessory land use to a General Restaurant for the Shores Clubhouse, which was called out as Lot 1, Block A, The Shores Clubhouse Addition. [EXPIRED]
- <u>MAY 19, 1986 (ORDINANCE NO. 86-39)</u>: [Case No. PZ1986-022-01] This ordinance amended Ordinance No. 80-33 to add a 30.35-acre tract of land to Planned Development District 3 (PD-3) that created a total subdivision area of 611.15-acres. The northern areas of the Planned Development (PD) District were changed to a minimum lot size of 7,200 SF with a minimum unit size of 1,500 SF. This ordinance also established a buffer zone in between the 9,000 SF lots --platted as The Shores, Phase 1 -- and the proposed 7,200 SF lots. This buffer zone included three (3) rows of two (2) different product types that consisted of minimum lot sizes of 8,400 SF and minimum unit sizes that ranged from 1,500 SF to 1,800 SF. [SUPERSEDED BY ORDINANCE NO. 96-23]
- JUNE 9, 1986: [Case No. PZ1986-38-01] A Phasing Plan was adopted for the Shores Subdivision.

- <u>JULY 21, 1986 (ORDINANCE NO. 86-61)</u>: [Case No. PZ1986-038-01] This ordinance amended Ordinance No. 80-33 to add special conditions relating to thoroughfare plan phasing based on the number of units that were constructed.
- <u>AUGUST 17, 1987</u>: [Case No. 1987-052-01] A Replat of Phase 1 of the Shores Subdivision was submitted; however, this case was withdrawn on August 17, 1987.
- <u>OCTOBER 19, 1987</u>: [Case No. PZ1987-063-01, PZ1987-064-01, & PZ1987-065-01] A Preliminary Plat for Phases 2, 3, & 4 of the Shores Subdivision was approved.
- FEBRUARY 20, 1989: [Case No. PZ1988-036-01] A revised Preliminary Plat for the Shores Subdivision was approved.
- MARCH 20, 1989: [Case No. 1989-007-01] A Final Plat for the Shores Club House was approved.
- <u>MARCH 20, 1989 (ORDINANCE NO. 89-04)</u>: This ordinance amended Ordinance No. 1980-33 to change the concept plan and development standards for the northern tracts of land (*i.e. the land north of the buffer established by Ordinance No. 89-39*). This ordinance also established a concept plan and development standards for five (5) lots (*i.e. Lots* 17-21, Block H) east of the existing clubhouse off of Champions Drive. [PARTIALLY SUPERSEDED BY ORDINANCE NO. 96-23]
- <u>1989 (MISSING FOLDER)</u>: [Case No. PZ1989-027-01] A Preliminary Plat for Phase 2 of the Shores Subdivision was approved.
- <u>1989 (MISSING FOLDER)</u>: [Case No. PZ1989-029-01] A Final Plat for Phase 2 of the Shores Subdivision was approved.
- <u>AUGUST 20, 1990</u>: [*Case No. PZ1990-024-01*] A Preliminary Plat and Development Plan for Phases 3 & 4 of the Shores Subdivision was approved.
- <u>OCTOBER 15, 1990</u>: [Case No. PZ1990-026-01] A Final Plat for Phases 3 & 4 of the Shores Subdivision was approved. This subdivision plat was later vacated and replatted on March 18, 1991.
- <u>JANUARY 18, 1993</u>: [Case No. PZ1993-003-01 & Case No. PZ1993-004-01] A Preliminary Plat for Phases 4 & 5 of the Shores Subdivision was approved.
- <u>APRIL 19, 1993</u>: [Case No. PZ1993-008-01] A Final Plat for Phase 4 of the Shores Subdivision was approved.
- <u>MAY 17, 1993</u>: [*Case No. PZ1993-016-01*] A Final Plat for Phase 2 of the Shores Subdivision was approved. This subdivision plat was vacated by *Case No. PZ1995-071-01* on January 15, 1996.
- <u>JUNE 7, 1993</u>: [Case No. PZ1993-017-01] A Final Plat and Zoning for the Shores Park and School was denied by the City Council.
- <u>OCTOBER 17, 1994 (ORDINANCE NO. 94-35)</u>: [Case No. PZ1994-016-01] A Concept Plan, Zoning Change, and Preliminary Plat for the Random Oaks at the Shores Subdivision was approved. This ordinance amended Ordinance No. 80-33 to establish the concept plan and development standards for the Random Oaks at the Shores Subdivision.
- <u>DECEMBER 19, 1994</u>: [Case No. PZ1994-043-01] A Final Plat for the Random Oaks at the Shores Subdivision was approved.
- <u>SEPTEMBER 18, 1995</u>: [Case No. PZ1994-032-01] An abandonment of an Easement for Random Oaks at the Shores Subdivision was approved.
- JANUARY 15, 1996: [Case No. PZ1995-071-01] A Vacation Plat for Phase 3 of the Shores Subdivision was approved.
- <u>JUNE 24, 1996 (ORDINANCE NO. 96-23)</u>: This was a City initiated zoning case that amended the concept plan and development standards associated with Planned Development District 3 (PD-3), and superseded portions of Ordinance No. 80-33. This also allowed two (2) non-residential tracts to be governed by the General (GR) Retail and Commercial (C) District standards. This established new standards for: [1] the northern areas of the Planned Development (PD) District, [2] the southern tracts, and [3] the areas along Ridge Road West.
- <u>OCTOBER 21, 1996</u>: [Case No. PZ1996-067-01 & PZ1996-067-02] A Concept Plan and Preliminary Plats for Crestview, Hillside, and Fairway Pointe Subdivisions at the Shores were approved.
- <u>DECEMBER 16, 1996</u>: [Case No. 1996-088-01] Final Plats for the Crestview and Hillside Subdivisions were approved.
- <u>JANUARY 21, 1997</u>: [Case No. PZ1996-100-01, PZ1996-100-02, PZ1996-101-01, PZ1996-102-01 & PZ1996-103-01] A Concept Plan for Creekside at the Shores Subdivision and Phase 2 of the Creekside Village Subdivision and a Final Plat and Tree Plan for the Hillside and Crestview Subdivisions were approved.
- <u>FEBRUARY 17, 1997</u>: [*Case No. PZ1997-001-01*] A Final Plat for Phase 2 of the Fairway Pointe at the Shores Subdivision was approved.
- <u>MARCH 17, 1997</u>: [Case No. PZ1997-011-01] A Final Plat for Creekside at the Shores Subdivision was approved.
- OCTOBER 22, 1997: [Case No. PZ1997-082-01] A Replat for Creekside at the Shores Subdivision was approved.
- <u>OCTOBER 19, 1998</u>: [Case No. PZ1998-062-01, PZ1998-062-02, PZ1998-064-01, & PZ1998-064-02] A Preliminary Plat and Tree Plan for Phase 3 of the Fairway Pointe at the Shores Subdivision and Phase 3 of the Crestview Subdivision were approved.
- NOVEMBER 16, 1998: [Case No. PZ1998-071-01] A Replat for Creekside at the Shores Subdivision was approved.

- <u>JANUARY 19, 1999</u>: [Case No. PZ1998-088-01 & PZ1998-090-01] A Final Plat for Phase 3 of the Fairway Pointe at the Shores Subdivision and Phase 3 of the Crestview Subdivision were approved.
- FEBRUARY 15, 1999: [Case No. PZ1998-089-01] A Final Plat for Phase 3 of the Hillside Subdivision was approved.
- JANUARY 18, 2000: [Case No. PZ1999-107-01] A Preliminary Plat for the Creekside at the Shores Subdivision was approved.
- FEBRUARY 21, 2000: [Case No. PZ2000-005-01] A Replat for Phase 3 of the Hillside Subdivision was approved.
- <u>MARCH 20, 2000</u>: [Case No. PZ2000-006-01 & PZ2000-023-01] A Preliminary Plat for Phase 4 of the Hillside Subdivision and a Replat for Phase 3 of the Crestview Subdivision were approved.
- <u>MAY 19, 2000</u>: [Case No. PZ2000-038-01] A Final Plat for Phase 2 of the Creekside Village Subdivision was approved.
- <u>JUNE 19, 2000</u>: [Case No. PZ1999-036-01, PZ2000-028-01, PZ2000-040-01, PZ2000-050-01 & PZ2000-054-01] A Concept Plan for the Shores North Subdivision, Final Plats for Phases 2, 4, & 5 of the Hillside Subdivision, and a Replat for Phase 3 of the Fairway Pointe at Shores Subdivision were approved.
- JULY 17, 2000: [Case No. PZ2000-059-01] A Preliminary Plat for the Shores North Subdivision was approved.
- <u>AUGUST 21, 2000</u>: [Case No. PZ2000-067-01] A Preliminary Plat for Phase 1 of the Shores North Subdivision was approved.
- <u>OCTOBER 10, 2000</u>: [Case No.'s PZ2000-092-01 & PZ2000-092-02] A Preliminary Plat and Tree Plan for Phase 5 of the Shores North Subdivision was approved.
- <u>JANUARY 16, 2001</u>: [Case No.'s PZ2000-129-01, PZ2000-130-01, PZ2000-131-01, & PZ2000-132-01] Final Plats for Phases 1, 2A, 3A, & 4A of the Shores North Subdivision were approved.
- <u>FEBRUARY 19, 2001</u>: [Case No. PZ2001-009-01] A Final Plat for Phase 5 of the Shores North Subdivision was approved.
- <u>APRIL 16, 2001</u>: [Case No. PZ2001-034-01] A Preliminary Plat for Phase 6 of the Shores North Subdivision was approved.
- <u>OCTOBER 19, 2001</u>: [Case No.'s PZ2001-096-01 & PZ2001-096-02] A Final Plat and Tree Plan for Phase 6 of the Shores North Subdivision was approved.
- <u>OCTOBER 21, 2002</u>: [Case No. PZ2002-077-01] A Final Plat amending Phase 4A of the Shores North Subdivision was approved.
- <u>DECEMBER 16, 2002</u>: [Case No.'s PZ2002-091-01, PZ2002-091-02, PZ2002-092-01, PZ2002-092-02, PZ2002-093-01, & PZ2002-093-02] Final Plats and Landscape Plans for Phases 2B, 3B, & 4B of the Shores North Subdivision were approved.
- <u>FEBRUARY 6, 2006</u>: [Case No. P2006-004] A Final Plat for Lots 1 & 2, Block 1, Shops at Ridge Creek Addition was approved.
- <u>SEPTEMBER 4, 2012</u>: [Case No. SP2012-019] A Site Plan for the Rockwall Golf and Athletic Club allowing a metal building to provide an office and employee break room was approved.
- <u>NOVEMBER 21, 2013</u>: [*Case No. SP2013-018*] A Site Plan for the Shores Homeowner's Association's (HOA's) Clubhouse Building was approved.
- <u>DECEMBER 16, 2013</u>: [Case No. P2013-040] A Final Plat for Lots 2 & 3, Block A, The Shores Club House Addition was approved.
- JULY 15, 2014: [Case No. SP2014-015] A Site Plan for the Rockwall Golf and Athletic Club Restroom Facility was approved.

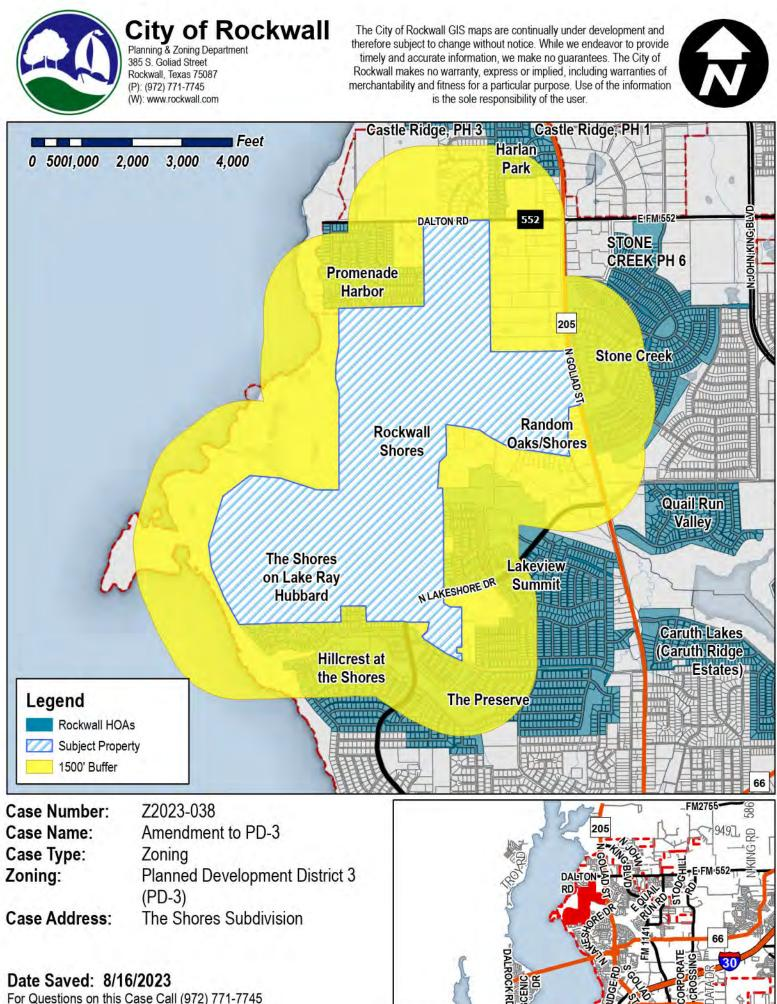




City of Rockwall Planning & Zoning Department 385 S. Goliad Street Rockwall, Texas 75087 (P): (972) 771-7745 (W): www.rockwall.com

The City of Rockwall GIS maps are continually under development and therefore subject to change without notice. While we endeavor to provide timely and accurate information, we make no guarantees. The City of Rockwall makes no warranty, express or implied, including warranties of merchantability and fitness for a particular purpose. Use of the information is the sole responsibility of the user.





For Questions on this Case Call (972) 771-7745

Page 57 of 510

Miller, Ryan

From:	Zavala, Melanie
Sent:	Thursday, August 17, 2023 2:02 PM
Cc:	Miller, Ryan; Ross, Bethany; Guevara, Angelica; Lee, Henry
Subject:	Neighborhood Notification Program [Z2023-038]
Attachments:	Public Notice (P&Z) (08.16.2023).pdf; HOA Map (08.16.2023).pdf; Public Notice Letter
	(08.09.2023).pdf

HOA/Neighborhood Association Representative:

Per your participation in the <u>Neighborhood Notification Program</u>, you are receiving this notice to inform your organization that a zoning case has been filed with the City of Rockwall that is located within 1,500-feet of the boundaries of your neighborhood. As the contact listed for your organization, you are encouraged to share this information with the residents of your subdivision. Please find the attached map detailing the property requesting to be rezoned in relation to your subdivision boundaries. Additionally, below is the summary of the zoning case that will be published in the Rockwall Herald Banner on <u>August 25, 2023</u>. The Planning and Zoning Commission will hold a public hearing on <u>Tuesday, September 12, 2023 at 6:00 PM</u>, and the City Council will hold a public hearing on <u>Monday, September 18, 2023 at 6:00 PM</u>. Both hearings will take place at 6:00 PM at City Hall, 385 S. Goliad, Rockwall, TX 75087.

All interested parties are encouraged to submit public comments via email to <u>Planning@rockwall.com</u> at least 30 minutes in advance of the meeting. Please include your name, address, and the case number your comments are referring to. These comments will be read into the record during each of the public hearings. Additional information on all current development cases can be found on the City's website: <u>https://sites.google.com/site/rockwallplanning/development/development-cases.</u>

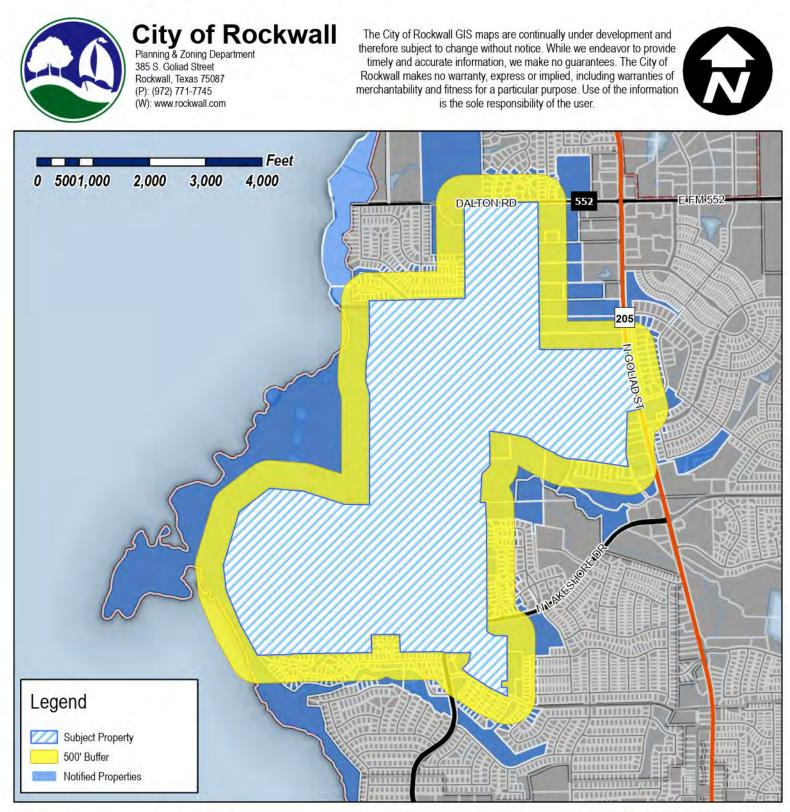
Z2023-038: Amendment to PD-3

Hold a public hearing to discuss and consider a request by the City of Rockwall for the approval of a <u>Zoning Change</u> amending Planned Development District 3 (PD-3) [Ordinance No.'s 72-02, 77-19A, 80-33, 84-59, 86-23, 86-39, 89-04, 96-35 & 96-23] for the purpose of consolidating the regulating ordinances for a 639.264-acre tract of land situated within the T. Dean Survey, Abstract No. 69; S. King Survey, Abstract No. 131; N. Butler Survey, Abstract No. 21; and, A. Hanna Survey, Abstract No. 98, City of Rockwall, Rockwall County, Texas, zoned Planned Development District 3 (PD-3), generally located south of Dalton Road, west of SH-205 [S. Goliad Street], and north of Lake Forest Drive, and take any action necessary.

Thank you,

Melanie Zavala

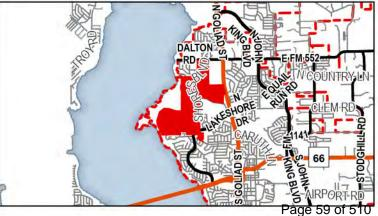
Planning & Zoning Coordinator | Planning Dept. | City of Rockwall 385 S. Goliad Street | Rockwall, TX 75087 <u>http://www.rockwall.com/</u> 972-771-7745 Ext. 6568



Z2023-038 Case Number: Case Name: Amendment to PD-3 Case Type: Zoning Zoning: Planned Development District 3 (PD-3) The Shores Subdivision

Case Address:

Date Saved: 8/16/2023 For Questions on this Case Call: (972) 771-7746



MOHAREB RAMI & MARIAN HANNA 1000 PINEHURST DR ROCKWALL, TX 75087

WHITAKER JOSHUA & KRISTIN 1000 RIDGE ROAD COURT ROCKWALL, TX 75087

CLASSEN THOMAS R AND PANDORA S 1005 POTTER AVENUE ROCKWALL, TX 75087

NORRIS EDWIN I AND KIYOMI JS 1006 EMBARCADERO DR ROCKWALL, TX 75087

ZHANG XINKANG 101 C GREENVILLE AVE #53 ALLEN, TX 75002

SPEIGHT OLIVER E AND SANDRA F 1010 LOMBARD DR ROCKWALL, TX 75087

> LATHAM MARK & SHANNA 1010 RIDGE ROAD CT ROCKWALL, TX 75087

PRADO GONZALO PABLO CABRERA AND LYL C MEDINA EYZAGUIRRE 1011 RICHMOND DRIVE ROCKWALL, TX 75087

> RUBARTS CHRISTOPHER D 1014 SUNNYVALE DRIVE ROCKWALL, TX 75087

MCGEE JORDON AND BRITTANY 1015 PINEHURST DR ROCKWALL, TX 75087 PEREIRA DOMINIC 1000 POTTER AVE ROCKWALL, TX 75087

KHAN ABDUL AND MAIMOONA REVOCABLE LIVING TRUST ABDUL RAHMAN KHAN AND MAIMOONA RAHMAN KHAN CO TRUSTEES 1002 CREEKWOOD DR GARLAND, TX 75044

BARLOW JULIE ANN & CHRISTOPHER CARTER 1005 RIDGE ROAD W ROCKWALL, TX 75087

> CHARVOZ ROBERT M JR 1007 LOMBARD DRIVE ROCKWALL, TX 75087

RESIDENT 1010 SHORES BLVD ROCKWALL, TX 75087

CHEEK WENDY AND ANTHONY AND DEBORAH YARBOROUGH 1010 PINEHURST DRIVE ROCKWALL, TX 75087

> BARRANCE JOSEPH 1010 SUNNYVALE DRIVE ROCKWALL, TX 75087

MORROW GLENN 1014 EMBARCADERO DRIVE ROCKWALL, TX 75087

RESIDENT 1015 MONT CASCADES DR ROCKWALL, TX 75087

LUNGER JOHNNY A AND ANNA B 1015 RICHMOND DRIVE ROCKWALL, TX 75087 JACCK RESIDENTIAL HOLDINGS LLC 1000 PULLEN ROAD MCLENDON CHISHOLM, TX 75032

MITCHELL BRANDON DEWAYNE AND VERONICA 1005 MONT CASCADES DR ROCKWALL, TX 75087

> GOLDBERG ASAHEL & NILI 10051 PROMONTORY DR FRISCO, TX 75035

EVANS DAVID 1007 RICHMOND DRIVE ROCKWALL, TX 75087

VARUGHESE THOMASKUTTY AND LIZY 1010 EMBARCADERO DR ROCKWALL, TX 75087

GELTNER IAN SCOTT AND ALISON 1010 POTTER AVE ROCKWALL, TX 75087

> CORRAL LEOBARDO 1011 LOMBARD DRIVE ROCKWALL, TX 75087

BURGE THEODORE J AND DEBRA L 1014 LOMBARD DRIVE ROCKWALL, TX 75087

ANDERSON JENNIFER A AND NATHAN S 1015 LOMBARD DR ROCKWALL, TX 75087

WALKER WARREN CLAYTON & LISA DENISE 1015 RIDGE RD W ROCKWALL, TX 75087 HAWKINS VICKIE AND STERLING 1017 SUNNYVALE DR ROCKWALL, TX 75087

BARRIENTOS SAN JUANA L AND ARTURO 1019 LOMBARD DRIVE ROCKWALL, TX 75087

PASCHALL CYNTHIA AND MICHAEL 1020 POTTER AVE ROCKWALL, TX 75087

CAMPBELL JEFFREY AND GRASIELA 1021 SUNNYVALE DRIVE ROCKWALL, TX 75087

BUSTOS JIMMY AND MARY 1022 EMBARCADERO DRIVE ROCKWALL, TX 75087

GONZALEZ GEORGE R & DENISE 1025 PINEHURST DR ROCKWALL, TX 75087

AINO DALLAS LLC 103 FOULK ROAD, SUITE 900 WILMINGTON, DE 19803

PERSER PHILIP DARRYL AND BARBARA MARIE 1030 POTTER AVE ROCKWALL, TX 75087

> RESIDENT 1035 POTTER AVE ROCKWALL, TX 75087

HICKS THOMAS W & SUSAN K 1040 MONT CASCADES DR ROCKWALL, TX 75087 CASCIO CAYLEE & MATTHEW GARRICK 1018 EMBARACADERO DRIVE ROCKWALL, TX 75087

> HERRINGTON JOE CLINTON 1020 MONT CASCADES DR ROCKWALL, TX 75087

HANSEN LESLIE THOMAS II AND SUSAN HOLT 1020 RIDGE ROAD CT ROCKWALL, TX 75087

> RESIDENT 1022 LOMBARD DR ROCKWALL, TX 75087

ROCKWALL STONE CREEK ESTATES HOMEOWNERS ASSOCIATION INC C/O NEIGHBORHOOD MANAGEMENT INC 1024 S GREENVILLE AVE SUITE 230 ALLEN, TX 75002

MOLINARI MATHEW ANTHONY AND LINDSEY ANNE MURRAY 1025 POTTER AVE ROCKWALL, TX 75087

> CAIN C5 HOLDINGS LLC 1030 MONT CASCADES DR ROCKWALL, TX 75087

WALLER RACHAEL Y AND JEFFREY W 1030 RIDGE ROAD CT ROCKWALL, TX 75087

> ATKINS MICHAEL & ERIKA 1035 MONT CASCADES DRIVE ROCKWALL, TX 75087

KING CHRISTOPHER AND SARAH 1040 PINEHURST DRIVE ROCKWALL, TX 75087 STREETER JAMES C AND ELIZABETH A 1018 LOMBARD DRIVE ROCKWALL, TX 75087

GAY ZACHARY JORDAN & HALEY 1020 PINEHURST DR ROCKWALL, TX 75087

2019 J M MASON REVOCABLE TRUST JAMES ADAM AND MARY LOUISE MASON-TRUSTEES 1020 SHORES BLVD ROCKWALL, TX 75087

> RESIDENT 1022 RICHMOND DR ROCKWALL, TX 75087

RESIDENT 1025 MONT CASCADES DR ROCKWALL, TX 75087

HOOPER LEANN AND RODNEY 1025 SUNNYVALE DRIVE ROCKWALL, TX 75087

HOPKINS WILLIAM J AND CINDY 1030 PINEHURST DR ROCKWALL, TX 75087

> WILLIAMS GLORIA W 1030 SHORES BLVD ROCKWALL, TX 75087

HARTFORD MESHEA AND AJALON 1035 PINEHURST DRIVE ROCKWALL, TX 75087

MYERS SAMUEL & CHRISTY 1040 POTTER AVE ROCKWALL, TX 75087 GOSSELIN GARY RAYMOND AND LILA JEAN 1040 RIDGE ROAD COURT ROCKWALL, TX 75087

> GOHLINGHORST DEREK ALLEN 1045 PINEHURST DR ROCKWALL, TX 75087

MOORE MICHELLE L AND SAMUEL A 1050 POTTER AVENUE ROCKWALL, TX 75087

> RESIDENT 1055 PINEHURST DR ROCKWALL, TX 75087

> ALFRED ALBERT 1055 POTTER AVE ROCKWALL, TX 75087

RESIDENT 1060 MONT CASCADES DR ROCKWALL, TX 75087

JONES JAMES AND JORDAN 1060 RIDGE ROAD WEST ROCKWALL, TX 75087

REECE BRENT C & CARREN R 1065 MONT CASCADES DR ROCKWALL, TX 75087

SHEPPARD MARY ANNE AND ENIO DICARLO 1070 POTTER AVENUE ROCKWALL, TX 75087

HURTADO JON AND AMY 1075 SHORES BOULEVARD ROCKWALL, TX 75087 LOAFMAN GARRY R & WILMA R 1040 SHORES BLVD ROCKWALL, TX 75087

> PRUITT MICHAEL & KASI 1050 MONT CASCADES ROCKWALL, TX 75087

MCCALLUM H WAYNE & CATHRYN S 1050 RIDGE RD W ROCKWALL, TX 75087

RUTHS HOUSE SPENDTHRIFT TRUST- BEVERLY FITHIAN- TRUSTEE ORCHARD STREET SPENDTHRIFT TRUST- REX W FITHIAN-TRUSTEE 1055 DALTON ROAD ROCKWALL, TX 75087

> WATTS KEVIN CONNELLY 106 PECAN DR ROCKWALL, TX 75087

EFFLER DOUGLAS KENT AND MONA 1060 PINEHURST DRIVE ROCKWALL, TX 75087

HOPKINS STEVEN CARL & AUDREY 1060 SHORES BLVD ROCKWALL, TX 75087

SHAMMARY ABDALLA AL & BADRIEH 1065 POTTER ROCKWALL, TX 75087

JENSEN SHANE A AND SUZANNA E 1075 MONT CASCADES DR ROCKWALL, TX 75087

MACIAS BEVERLY A 1080 MONT CASCADES DRIVE ROCKWALL, TX 75087 REYES KRYSTAIN AND ELISA 1045 MONT CASCADES DRIVE ROCKWALL, TX 75087

> MCINTYRE KERRY M 1050 PINEHURST DR ROCKWALL, TX 75087

> PARIS JACQUELINE 1050 SHORES BLVD ROCKWALL, TX 75087

SILVA TILAK V AND AURA V 1055 MONT CASCADES DR ROCKWALL, TX 75087

WATTS KEVIN C & MELODIE 106 PECAN DRIVE ROCKWALL, TX 75087

BARNES KEVIN P AND MELISSA C 1060 POTTER AVE ROCKWALL, TX 75087

> STEWART JAMES 1062 KCK WAY CEDAR HILL, TX 75104

BORNOWSKI STEVE D AND LINDA J 1070 MONT CASCADES DR ROCKWALL, TX 75087

AMUNDSON VERNON W AND KEY WATTERS 1075 POTTER AVE ROCKWALL, TX 75087

PADALECKI DAVID SCOTT & KRISTYN LYNN 1080 POTTER AVENUE ROCKWALL, TX 75087 RESIDENT 1085 DALTON RD ROCKWALL, TX 75087

RESIDENT 1090 MONT CASCADES DR ROCKWALL, TX 75087

HOESTEREY SEAN M & MELISSA M 1095 MONT CASCADES DR ROCKWALL, TX 75087

2019 M L RENNER REVOCABLE TRUST MATTHEW THOMAS RENNER AND LORI ANN RENNER- TRUSTEES 1100 ASHBOURNE DRIVE ROCKWALL, TX 75087

> RESIDENT 1105 SHORES BLVD ROCKWALL, TX 75087

SISSEL ALVIN C & LINDA P 1110 RIDGE RD W ROCKWALL, TX 75087

SITES SANDRA 1115 SHORES BLVD ROCKWALL, TX 75087

WRIGHT JUSTIN D & STEPHANIE L 1120 RIDGE RD WEST ROCKWALL, TX 0

> TEAT SHANNON NEAL 1125 SHORES BLVD ROCKWALL, TX 75087

GOODSELL LANCE DEE AND NANCY JO 1130 LAKE GLEN CIRCLE ROCKWALL, TX 75087 BRECKENRIDGE NEIL AND JUDITH A 1085 MONT CASCADES DRIVE ROCKWALL, TX 75087

> BARNETT DEBORAH 1090 POTTER AVENUE ROCKWALL, TX 75087

> IGBONOBA CHARLIE 1095 POTTER AVE ROCKWALL, TX 75087

> ROE JASON 1100 RIDGE RD W ROCKWALL, TX 75087

VLEAZQUEZ-CARLOS LORENZO AND LAUREN DOYAGUE 1109 W NORTH SHORE AVE CHICAGO, IL 60626

FOLSOM BILLY KEVIN AND STEPHANIE 1115 BAYSHORE DR ROCKWALL, TX 75087

> WAGNER GERALD P 112 LOS PECES ST GUN BARREL CITY, TX 75156

EDWARDS JOHN G & LANA C 1125 POTTER AVE ROCKWALL, TX 75087

KEITH MALCOLM AND NATALIE GAMEZ-KEITH 1125 WAWTERSIDE CIRCLE ROCKWALL, TX 75087

> AGEE KERRY & JANE 1130 RIDGE RD W ROCKWALL, TX 75087

TRIMBLE SHANNON AND STACY 1085 SHORES BLVD ROCKWALL, TX 75087

LOYD ERIC S AND SARA J 10921 SINCLAIR AVENUE DALLAS, TX 75218

HEALY BRETT 1095 SHORES BLVD ROCKWALL, TX 75087

RESIDENT 1105 RIDGE ROAD WEST ROCKWALL, TX 75087

RESIDENT 1110 ASHBOURNE DR ROCKWALL, TX 75087

HOWARD RHONDA K AND KASEY L ALEXANDER 1115 RIDGE ROAD WEST ROCKWALL, TX 75087

PIPER CHERYL 1120 ASHBOURNE DR ROCKWALL, TX 75087

FISCHER PEGGY 1125 RIDGE RD W ROCKWALL, TX 75087

PANGAN ERLINDA 1129 PLEASANT OAKS DR LEWISVILLE, TX 75067

MONROE JAMES 1130 SHORES BLVD ROCKWALL, TX 75087 SRP SUB, LLC 1131 W WARNER RD STE 102 SCOTTSDALE, AZ 85284

BUCHANAN BRENT & ANGIE M 1135 POTTER AVE ROCKWALL, TX 75087

RESIDENT 1140 RIDGE ROAD WEST ROCKWALL, TX 75087

ANGELUCCI ABIGAIL A AND ANTHONY M 1140 POTTER AVE ROCKWALL, TX 75087

> SAM TITUS K & NICOLE T 1145 ISLEMERE DR ROCKWALL, TX 75087

> > HAMDAN NADIA 1148 LOTT AVE AUSTIN, TX 78721

DUPUIS JORDAN MICHELLE & KYLE THOMAS 1150 ISLEMERE DR ROCKWALL, TX 75087

> CONDIT CLAUDIA AND TODD LEE II 1150 RIDGEWAY DRIVE ROCKWALL, TX 75087

DEFRATES JOAN 1150 WATERWOOD CIRCLE ROCKWALL, TX 75087

GRASKA SHAWN & VICKI 1155 RIDGE RD W ROCKWALL, TX 75087 CSH PROPERTY ONE, LLC 1131 W WARNER RD STE 102 TEMPE, AZ 85284

DREYER HENRY E & CAROLYN 1135 RIDGE RD W ROCKWALL, TX 75087

GARNER JAMES AND SIMONE 1140 ISLEMERE DR. ROCKWALL, TX 75087

SCHREIBER CHARLES & ADELE 1140 SHORES BLVD ROCKWALL, TX 75087

ENGLE ROBERT A AND JENNIFER 1145 POTTER AVE ROCKWALL, TX 75087

> RESIDENT 1150 POTTER AVE ROCKWALL, TX 75087

> ANDRUSKA KRISTIN 1150 LAKE GLEN CIR ROCKWALL, TX 75087

KELLY RUSSELL G 1150 SHORES BLVD ROCKWALL, TX 75087

VALENTINO JOHN A & CARRIE R 1155 ISLEMERE DR ROCKWALL, TX 75087

TROMBINI SOLANGE L & ENRICO 1155 SHORES BOULEVARD ROCKWALL, TX 75087 BOYD KENNETH AND DIANA 1135 ISLEMERE DRIVE ROCKWALL, TX 75087

MAULDIN JESSICA 1135 WATERSIDE CIRCLE ROCKWALL, TX 75087

SMITH RONALD B AND DAWN A 1140 LAKE GLEN CIR ROCKWALL, TX 75087

> SHANKS MICHAEL L 1140 WATERSIDE CIRCLE ROCKWALL, TX 75087

HUGHES MARK 1145 RIDGE RD W ROCKWALL, TX 75087

CAIN DENNIS R & MELISSA K 1150 CRESTCOVE DR ROCKWALL, TX 75087

VAHALIK LUKE A AND MELISSA A 1150 RIDGE ROAD W ROCKWALL, TX 75087

SHERMAN ROBERT & SUZANNE R 1150 WATERSIDE CIR ROCKWALL, TX 75087

SHEPHERD NATALIE E AND KEVIN MICHAEL SHEPHERD 1155 POTTER AVE ROCKWALL, TX 75087

MONES GRANT M AND CHRISTI ELISE 1155 WATERWOOD CIRCLE ROCKWALL, TX 75087 RESIDENT 1160 ISLEMERE DR ROCKWALL, TX 75087

YEAGER CLINTON W & DEBORAH A 1160 POTTER AVE ROCKWALL, TX 75087

COOPER CHRIS J & MELISSA D 1160 WATERSIDE CIR ROCKWALL, TX 75087

> HOUSTON NORMA KAY 1165 ISLEMERE DR ROCKWALL, TX 75087

DAVIS HOMER M & ANNABELLE 1165 RIDGE RD W ROCKWALL, TX 75087

ZHAO JULIAN ZHONGLIANG AND ROSE FAN 117 ROLLING HILL DRIVE MORGANVILLE, NJ 7751

> HANNA MELANIE AND DAVID L 1170 LAKE GLEN CIRCLE ROCKWALL, TX 75087

> > BURROUGHS KEN 1170 RIDGEWAY DRIVE ROCKWALL, TX 75087

COLLINGS MELVIN D & RENATA 1175 ABERDEEN LN ROCKWALL, TX 75087

> KELLY RONALD V 1175 LAKE GLEN CIR ROCKWALL, TX 75087

DAOUD JERRY TOMA AND MEREDITH CAVANAH-DAOUD 1160 CRESTCOVE DR ROCKWALL, TX 75087

> MORALES ELIZABETH 1160 RIDGE RD WEST ROCKWALL, TX 75087

SEABOURN JONATHAN AND MEREDITH 1160 WATERWOOD CIRCLE ROCKWALL, TX 75087

> VU QUANG & JACQUELINE 1165 LAKE GLEN CIR ROCKWALL, TX 75087

KERNAN MICHAEL & TOBYE 1165 WATERWOOD CIR ROCKWALL, TX 75087

BROWN DAVID A AND SUSAN YATES-BROWN 1170 CRESTCOVE DRIVE ROCKWALL, TX 75087

> GAY JOHN I AND KATE A 1170 POTTER AVE ROCKWALL, TX 75087

ROBERTSON GERALDINE C & LANCE S 1170 WATERSIDE CIRCLE ROCKWALL, TX 75087

> REYES RICHARD & JANICE 1175 CRESTCOVE DR ROCKWALL, TX 75087

ANDERSON MICHAEL THOMAS AND GAYLE SUZANNE 1175 POTTER AVENUE ROCKWALL, TX 75087 ROBBINS HERMAN 1160 LAKE GLEN CIRCLE ROCKWALL, TX 75087

MCKINNEY JAMES D & SUSAN D 1160 RIDGEWAY DR ROCKWALL, TX 75087

IRADI THOMAS E JR & DEBORAH V 1165 ABERDEEN LANE ROCKWALL, TX 75087

COTSAKIS DANIEL J & JOANNE C 1165 POTTER AVE ROCKWALL, TX 75087

PARAMEDHWARAN KODEESWARAN AND GNANACHCHELVI 1169 CLEMENSEN CIR FOLSOM, CA 95630

> NICHOL MORIAH R 1170 ISLEMERE DR ROCKWALL, TX 75087

BECK ANDREW & CHRISTIE 1170 RIDGE ROAD WEST ROCKWALL, TX 75087

SPILSBURY QUINN OLMSTEAD 1170 WATERWOOD CIRCLE ROCKWALL, TX 75087

TROXLER JERRY F & MARY R 1175 ISLEMERE DRIVE ROCKWALL, TX 75087

JOHNSON REGINA AND GEORGE A 1175 RIDGE ROAD WEST ROCKWALL, TX 75087 MEREMIKWU CODELIA 1175 SHORES BLVD ROCKWALL, TX 75087

SCHAEFER JAMES B & VICKI M 1180 ISLEMERE DR ROCKWALL, TX 75087

THOMPSON RICHARD B ETUX 1180 RIDGE RD W ROCKWALL, TX 75087

JORDAN SHANNAN AND FERNANDO DIRK CARVAJAL 1180 WATERWOOD CIRCLE ROCKWALL, TX 75087

MCLAUGHLIN THOMAS A & GEORGENE A 1185 ISLEMERE DR ROCKWALL, TX 75087

> DENHARTOG ADAM 1185 POTTER AVENUE ROCKWALL, TX 75087

HENSLEY GREGORY & JILL 1190 ABERDEEN LANE ROCKWALL, TX 75087

WARMAN DAVID JOHN 1190 LAKE GLEN CIRCLE ROCKWALL, TX 75087

HERNANDEZ DAVID & AMBER 1190 WATERSIDE CIR ROCKWALL, TX 75087

> GOODEN BRETT J 1195 ISLEMERE DRIVE ROCKWALL, TX 75087

PALMERI MARTHA A 1175 WATERWOOD CIR ROCKWALL, TX 75087

TAYLOR JAMES E AND PAMELA A 1180 LAKE GLEN CIRCLE ROCKWALL, TX 75087

> KINDRICK JEFFREY R 1180 RIDGEWAY DR ROCKWALL, TX 75087

CALDWELL JOSHUA T & STEPHANIE 1185 ABERDEEN LANE ROCKWALL, TX 75087

BARRON MEDINA AND DOUGLAS W 1185 LAKE GLEN CIR ROCKWALL, TX 75087

LEWIS KIMBERLY AND WILLIAM ERIC 1185 SHORES BLVD ROCKWALL, TX 75087

> MULLEN SCOTT AND KELSEY 1190 CREST COVE DRIVE ROCKWALL, TX 75087

RANGE MILES E JR 1190 POTTER AVE ROCKWALL, TX 75087

RESIDENT 1195 LAKE GLEN CIR ROCKWALL, TX 75087

SMITH LONNIE L JR & SHARON A 1195 POTTER AVE ROCKWALL, TX 75087 BLAGG RANDALL L AND KRISTINA LEIGH 1180 CRESTCOVE DRIVE ROCKWALL, TX 75032

LUNSFORD STEPHEN AND KATHY 1180 POTTER AVENUE ROCKWALL, TX 75087

AGUILERA ARMANDO & MARIA M 1180 WATERSIDE CIR ROCKWALL, TX 75087

FRONEK RICHARD JAMES III AND ASHLEY P 1185 CRESTCOVE DRIVVE ROCKWALL, TX 75087

> REDFIELD KIMBERLY K 1185 MCDOLE DRIVE SUGAR GROVE, IL 60554

RESIDENT 1190 RIDGEWAY DR ROCKWALL, TX 75087

BAKER KITTY A 1190 ISLEMERE DR ROCKWALL, TX 75087

BAKER SCOTT KEITH AND MARTHA JULIA 1190 RIDGE ROAD W ROCKWALL, TX 75087

BROOME NATHAN P & HOLLY A 1195 ABERDEEN LN ROCKWALL, TX 75087

> GARCIA JORGE A AND ROSE P LEE 1195 SHORES BLVD ROCKWALL, TX 75087

SFR BORROWER 2021-2 LLC 120 S RIVERSIDE PLAZ SUITE 2000 CHICAGO, IL 60606

HOME PARTNERS OF AMERICA INC 120 S RIVERSIDE PLZ STE 2000 CHICAGO, IL 60606

HPA II TEXAS SUB 2019-1 LLC 120 SOUTH RIVERSIDE PLAZA SUITE 2000 CHICAGO, IL 60606

FEHRENBACH RACHEL AND CODY 1200 ISLEMERE DR ROCKWALL, TX 75087

> KOCH EARLIS 1200 RIDGE RD W ROCKWALL, TX 75087

> RESIDENT 1205 SHORES BLVD ROCKWALL, TX 75087

MORROW BILL & JUDY LIVING TR WILBURN B & JUDITH TRUSTEES 1205 FAIRLAKES POINTE DR ROCKWALL, TX 75087

BALTHROP GREGORY M & SHANNON R 1205 POTTER AVE ROCKWALL, TX 75087

> RESIDENT 1210 RIDGEWAY DR ROCKWALL, TX 75087

SHORES COUNTRY CLUB LLC ATTN JOHN DUNN 1210 GLENWOOD OKLAHOMA CITY, OK 73116 SFR TEXAS ACQUISITIONS 1 LLC 120 S RIVERSIDE PLAZA SUITE 2000 CHICAGO, IL 60606

HPA II TEXAS SUB 2020-2 LLC 120 SOUTH RIVERSIDE PLAZA SUITE 2000 CHICAGO, IL 60606

ASHCRAFT BRANDON E & LORI B 1200 ABERDEEN LANE ROCKWALL, TX 75087

> SAUTER DANA & TINA 1200 LAKE GLEN CIR ROCKWALL, TX 75087

DOBBINS PATRICIA AND DENNIS 1200 WATERSIDE CIRCLE ROCKWALL, TX 75087

BAUER MICHAEL S & AUDREY F 1205 ABERDEEN LANE ROCKWALL, TX 75087

NEDRUD ERIK & JENNIFER B 1205 ISLEMERE DR ROCKWALL, TX 75087

HARTZKE FRED A ETUX 1205 RIDGE RD W ROCKWALL, TX 75087

CONSELMAN FRANK B & NICOLE S 1210 CRESTCOVE DR ROCKWALL, TX 75087

> TROXLER MATTHEW T & DEBORAH A 1210 ISLEMERE DR ROCKWALL, TX 75087

HPA TEXAS SUB 2018-1 MS LLC 120 S RIVERSIDE PLZ STE 2000 CHICAGO, IL 60606

HPA II TEXAS SUB 2020-1 GA LLC 120 SOUTH RIVERSIDE PLAZA SUITE 2000 CHICAGO, IL 60606

> JUNGELS ROBERT S & KRISTIN 1200 CRESTCOVE DR ROCKWALL, TX 75087

> > DENMAN RYAN AND HOLLY MAPEL 1200 POTTER AVE ROCKWALL, TX 75087

MCCAMPBELL CHARLES C & PATRICIA S 1203 WYNDEN CREEK DR HOUSTON, TX 77056

> ECKWERT HI SUN 1205 CRESTCOVE DR ROCKWALL, TX 75087

SCHROEDER DARYL 1205 LAKE GLEN CIRCLE ROCKWALL, TX 75087

UTNAGE WILLIAM L & VIRGINIA L 12074 RIDGE RD FORNEY, TX 75126

MALLOU DENISE MAXWELL 1210 FAIRLAKES POINTE DR ROCKWALL, TX 75087

> RAJ SANCHIN D 1210 POTTER AVE ROCKWALL, TX 75087

> > Page 67 of 510

QUINONEZ JASON AND HAYLEY 1210 RIDGE RD W ROCKWALL, TX 75087

> SOLOMON LAURA LEE 1215 COASTAL DR ROCKWALL, TX 75087

HAMMOND JAMES THOMAS AND KATHLEEN HAVERIN 1215 POTTER AVE ROCKWALL, TX 75087

ERIC R AND MARIAH D FRANCIS FAMILY TRUST ERIC R FRANCIS AND MARIAH D FRANCIS- CO TRUSTEES 12171 BLUE RIDGE DR FRISCO, TX 75033

> RESIDENT 1220 RIDGEWAY DR ROCKWALL, TX 75087

> BIZO LLC 1220 E FORK ROCKWALL, TX 75087

SALINAS ROBERT RHONDA 1220 RIDGE RD W ROCKWALL, TX 75087

BANKSTON HELEN M AND WESLEY 1225 CRESTCOVE DRIVE ROCKWALL, TX 75087

TIAN PETER PIREN AND LISA YUMEI LU 1225 LADY DE VANCE LN LEWISVILLE, TX 75056

OSORIO ERENDIRA R GUERRERO AND ORLANDO JESUS OSORIO JIMENEZ 1230 CRESTCOVE DR ROCKWALL, TX 75087 JEFFUS JUSTIN AND ERIN 1214 E FORK ROCKWALL, TX 75087

RICHER JAMES E AND DANIELLA TELLAM 1215 CRESTCOVE DRIVE ROCKWALL, TX 75087

BROOKS J CRAIG & LISA M 1215 RIDGE ROAD WEST ROCKWALL, TX 75087

RONALD J BOTT AND EILEEN P BOTT 2000 REVOCABLE TRUST RONALD J BOTT AND EILEEN P BOTT-COTRUSTEES 12172 GAY RIO DR LAKESIDE, CA 92040

> COATS CASEY AND LAUREN 1220 CRESTCOVE DRIVE ROCKWALL, TX 75087

BREC ENTERPRISES LLC 1220 E FORK DRIVE ROCKWALL, TX 75087

RESIDENT 1225 SHORES BLVD ROCKWALL, TX 75087

CONFIDENTIAL 1225 FAIRLAKES POINTE DR ROCKWALL, TX 75087

FIGERT ALEX P & ERIN M 1225 POTTER AVE ROCKWALL, TX 75087

HOUSER CHRISTIAN & LAURA 1230 ISLEMERE DR ROCKWALL, TX 75087 JACKSON RONALD L & LEEANN CROSSMAN 1215 ABERDEEN LANE ROCKWALL, TX 75087

ELLIS CAMERON AND GINA 1215 ISLEMERE DR ROCKWALL, TX 75087

COLLYEAR DEWITT & KIMBERLY 1215 SHORES BLVD ROCKWALL, TX 75087

> RESIDENT 1220 POTTER AVE ROCKWALL, TX 75087

BLASE CHRISTOPHER & JILL 1220 E FORK ROCKWALL, TX 75087

WILLMON RENEA MARGARET AND JOEL THOMAS 1220 ISLEMERE DR ROCKWALL, TX 75087

> ERICKSON DAVID L 1225 COASTAL DR ROCKWALL, TX 75087

WOODHAM SIM AND BRANDI G 1225 ISLEMERE DR ROCKWALL, TX 75087

THOMPSON JACK E & BARBARA E 1225 RIDGE RD W ROCKWALL, TX 75087

GILCREASE JACKIE EUGENE & SANDY ANNE 1230 POTTER AVE ROCKWALL, TX 75087 **DEMARCO DOUGLAS & CHERYLE** 1230 RIDGE RD W ROCKWALL, TX 75087

CRUZ CHRISTIAN SHANE KAIWI AND LISA ANNE 1235 COASTAL DRIVE ROCKWALL, TX 75087

> NORTON CHARLES CHRISTOPHER 1235 RIDGE WEST RD ROCKWALL, TX 75087

> > RESIDENT 1240 ISLEMERE DR ROCKWALL, TX 75087

DASILVA WAGNER E AND DAWN M BUSKE DASILVA **1240 POTTER AVENUE** ROCKWALL, TX 75087

1245 CRESTCOVE DR ROCKWALL, TX 75087

HUX MARK 1245 MISSION DR ROCKWALL, TX 75087

TAYEM ALEXANDER G & CINDY SIKES 1245 WALES DR ROCKWALL, TX 75032

NARVID ANDREA MURPHY AND JUSTIN C **1250 POTTER AVENUE** ROCKWALL, TX 75087

> IAMES DONA D 1255 CRESTCOVE DR ROCKWALL, TX 75087

EASTLAND LEWIS WILLIAM AND KENDAL ST CLAIR 1255 CRESTWAY DRIVE ROCKWALL, TX 75087

RESIDENT 1235 POTTER AVE ROCKWALL, TX 75087

WHITFIELD JAMES H & SHARON 1235 ISLEMERE DR ROCKWALL, TX 75087

> ANZAI BYRON H 1239 MISSION DRIVE ROCKWALL, TX 75087

FLANAGAN SHEREE L **1240 FAIRLAKES POINTE DRIVE** ROCKWALL, TX 75087

> RESIDENT 1245 POTTER AVE ROCKWALL, TX 75087

HUMPHREY MICHAEL D AND KONNI D **1245 ISLEMERE DRIVE** ROCKWALL, TX 75087

> MANIS KATHRYN D 1245 SHORES BLVD ROCKWALL, TX 75087

ZEPP JENNIFER AND MARK PHELPS 1250 CRESTCOVE

CONFIDENTIAL 1251 MISSION DR ROCKWALL, TX 75087

MITCHELL JASON N & AMELIA KATRINA **1255 POTTER AVENUE** ROCKWALL, TX 75087

1245 RIDGE ROAD W ROCKWALL, TX 75087

PUMMILL ZACHARY L AND MELISSA A

1250 COASTAL DR ROCKWALL, TX 75087

MANNING BILLY T & TAMMY L

MCCUNE DAVID CHARLES AND PAMELA 1250 RIDGE ROAD WEST ROCKWALL, TX 75087

MCGILL MARK & CHERI

BREWER ANNETTE 1245 CRESTWAY DR ROCKWALL, TX 75087

RESIDENT

1235 CRESTCOVE DR

ROCKWALL, TX 75087

TOWNSEND MICHAEL G AND MICHELLE G

1235 FAIRLAKES POINTE

ROCKWALL, TX 75087

FRERICHS KENNY J & DAVID BUSH 1235 SHORES BLVD ROCKWALL, TX 75087

DEMIEN ARLIE & TIFFANY

1240 COASTAL DR

ROCKWALL, TX 75087

GOUCHER DUSTY

1240 RIDGE RD W

ROCKWALL, TX 75087

ROCKWALL, TX 75087

GOFF JAMES AND TIFFANY 1255 RIDGE ROAD WEST ROCKWALL, TX 75087

SOWA MARK AND PATRICIA 12573 MONTEGO PLZ DALLAS, TX 75230

KEY JENNIFER V AND JOSHUA 1260 FAIRLAKES POINTE DR ROCKWALL, TX 75087

> RESIDENT 1264 SHORES BLVD ROCKWALL, TX 75087

RESIDENT 1265 GRANDVIEW DR ROCKWALL, TX 75087

DASGUPTA ROSHNI & AJAY VISVANATHAN 1270 COASTAL DR ROCKWALL, TX 75087

A WILLIAM AND SANDRA LINGNELL REVOCABLE TRUST 1270 SHORES CT ROCKWALL, TX 75087

> RESIDENT 1275 CRESTWAY DR ROCKWALL, TX 75087

FARROW DOUGLAS & LYNN 1275 CRESTCOVE DR ROCKWALL, TX 75087

IGLESIA MIRIAM 1280 COASTAL DR ROCKWALL, TX 75087 TAUZIN MICHAEL JAMES 1255 SHORES BOULEVARD ROCKWALL, TX 75087

COREY & SHEILA ALSOBROOK REVOCABLE TRUST COREY G ALSOBROOK AND SHEILA E ALSOBROOK- TRUSTEES 1260 COSTAL DRIVE ROCKWALL, TX 75087

MELTON RICHARD E AND ELIZABETH S 1260 SHORES CT ROCKWALL, TX 75087

> RESIDENT 1265 CRESTCOVE DR ROCKWALL, TX 75087

RESIDENT 1265 SHORES BLVD ROCKWALL, TX 75087

COOK BRETT AND LISA 1270 CRESTCOVE DRIVE ROCKWALL, TX 75087

RWC HILLCREST SHORES THREE HOMEOWNERS ASSOC INC C/O PRINCIPAL MANAGEMENT GROUP 12700 PARK CENTRAL DRIVE, SUITE 600 DALLAS, TX 75251

> RESIDENT 1275 GRANDVIEW DR ROCKWALL, TX 75087

DALSTON JEAN R & JANICE M 1275 SHORES BLVD ROCKWALL, TX 75087

> SCICLUNA JON 1280 CRESTCOVE DR ROCKWALL, TX 75087

WANG JESSE AND LESLIE C ROACH 1257 MISSION DR ROCKWALL, TX 75087

COMINGORE J ANDREW AND M KATIE 1260 CRESTCOVE DR ROCKWALL, TX 75087

> RESIDENT 1263 MISSION DR ROCKWALL, TX 75087

> RESIDENT 1265 CRESTWAY DR ROCKWALL, TX 75087

MAHROUMI MOHAMMAD AND PARISA SHAHBAZI MANOCHEHR KIANPOUR 1269 MISSION DRIVE ROCKWALL, TX 75087

PEYROVAN PEYMAN & MANDANA HAKIMI 1270 GRANDVIEW ROCKWALL, TX 75087

> MUMPER MATT A AND PAMELA J 1274 SHORES BLVD ROCKWALL, TX 75087

> > RESIDENT 1275 MISSION DR ROCKWALL, TX 75087

RESIDENT 1280 SHORES CT ROCKWALL, TX 75087

LOPEZ FRANKLIN AND AMBER 1280 FAIRLAKES POINTE DR ROCKWALL, TX 75087 MCCORMICK LINDA 1280 GRANDVIEW DR ROCKWALL, TX 75087

RESIDENT 1285 SHORES BLVD ROCKWALL, TX 75087

GONZALEZ FERNANDO 1285 GRANDVIEW ROCKWALL, TX 75087

BAYIH MESFIN AND EYERUSALEM ABERA BALAKER 1290 CRESTCOVE DRIVE ROCKWALL, TX 75087

CUPPETT BRYAN S & LISA H 1290 SHORES BLVD ROCKWALL, TX 75087

CHANDLER JEFFREY & KIMBERLY 1293 MISSION DR ROCKWALL, TX 75087

DORTON HAROLD AND DIANE M AND DIANE DORTON 1295 CRESTWAY DRIVE ROCKWALL, TX 75087

> HOLDER JANICE 1300 CHAMPIONS DRIVE ROCKWALL, TX 75087

YANCY CHRISTOPHER BURNS & KATHY ELAINE 1300 SCARBORO HILLS LN ROCKWALL, TX 75087

> CONFIDENTIAL 1303 SHORES CIR ROCKWALL, TX 75087

RESIDENT 1281 MISSION DR ROCKWALL, TX 75087

CONFIDENTIAL 1285 CRESTCOVE DR ROCKWALL, TX 75087

RESIDENT 1287 MISSION DR ROCKWALL, TX 75087

THELEN ROMAN 1290 FAIRLAKES DR ROCKWALL, TX 75087

HARTWIG FENTON WILLIAM & BETSY S 1290 SHORES CT ROCKWALL, TX 75087

> RESIDENT 1295 GRANDVIEW DR ROCKWALL, TX 75087

DUPLECHAIN REVOCABLE TRUST RODNEY J DUPLECHAIN AND SUE A DUPLECHAIN- COTRUSTEES 1295 SHORES BOULEVARD ROCKWALL, TX 75087

HATHCOCK LANA & CHRISTOPHER 1300 GOLD COAST DRIVE ROCKWALL, TX 75087

> PITLIK MARTIN & LUANN 1300 SHORES BLVD ROCKWALL, TX 75087

KELLY JAMES H IV & DAO 1305 CHAMPIONS DRIVE ROCKWALL, TX 75087 ROGERS DEBORAH R 1284 SHORES BLVD ROCKWALL, TX 75087

CLARK BRICE D AND BRITTANY A 1285 CRESTWAY DR ROCKWALL, TX 75087

BOWMAN JOHN II AND DEBORAH A 1290 COASTAL DR ROCKWALL, TX 75087

> SMITH JAMES R 1290 GRANDVIEW DR ROCKWALL, TX 75087

ARDEN JOSEPH R AND LISA M STEWART ARDEN 1292 HIGHLAND DR ROCKWALL, TX 75087

AYALA LOREANA AND BENY 1295 CRESTCOVE DRIVE ROCKWALL, TX 75087

GUANCIAL JOSEPH LOUIS AND SOPHIA XUAN VO 1299 MISSION DR ROCKWALL, TX 75087

> SORENSEN DOUG AND SUSAN 1300 MEANDERING WAY ROCKWALL, TX 75087

SCOTT MICHAEL & MANUELA 1300 SHORES CIR ROCKWALL, TX 75087

DUNN KENT AND AMBER 1305 CLEARMEADOW COURT ROCKWALL, TX 75087 HALL TIMOTHY ROBERT 1305 CRESTWAY DR ROCKWALL, TX 75087

WARD COLIN & SHELBY 1305 SHORES BLVD ROCKWALL, TX 75087

KOPINSKI CLIFFORD & BERNIECE B 1309 MEANDERING WAY ROCKWALL, TX 75087

MCCORMACK RODNEY LEE & JULIA 1310 CHAMPIONS DR ROCKWALL, TX 75087

CANTWELL PATRICK L & JENNY M 1310 GOLD COAST DRIVE ROCKWALL, TX 75087

> KIDD STEVEN D & GAYLE R 1310 SHORES CIR ROCKWALL, TX 75087

RESIDENT 1315 CLEARMEADOW CT ROCKWALL, TX 75087

WRIGHT DAVID A AND JENEE P 1315 SHORES BOULEVARD ROCKWALL, TX 75087

LAWHON THOMAS E & DEBORAH J 1319 SHORES CIR ROCKWALL, TX 75087

> CLEMENTS PHILLIP & AMY 1320 COLONIAL CT ROCKWALL, TX 75087

VANDERPOOL ANDREA T 1305 GOLD COAST DR ROCKWALL, TX 75087

HAND WESLEY C AND KARLIE J 1307 SHORES CIRCLE ROCKWALL, TX 75087

HEATH RENTAL PROPERTIES LLC 1309 MORAINE PLACE HEATH, TX 75032

FIELDSMITH ROBERT NATHAN 1310 CLEARMEADOW COURT ROCKWALL, TX 75087

PRUITT ROBERT A & NANCY N 1310 MEANDERING WAY ROCKWALL, TX 75087

WALTERS MICHAEL F & DAWN A 1311 SHORES CIRCLE ROCKWALL, TX 75087

MCCALL STEVEN A & MARYANN HALL 1315 CHAMPIONS DRIVE ROCKWALL, TX 75087

HICKSON SAM M & DEBORAH 1315 SHORES CIR ROCKWALL, TX 75087

JENKS KAREN SUE 1320 CHAMPIONS DRIVE ROCKWALL, TX 75087

WILDING DAVID AND MICHELLE 1320 FAIRLAKES POINTE DR ROCKWALL, TX 75087 BELL CHARLES ELMER 1305 MEANDERING WAY ROCKWALL, TX 75087

HARDY DAMON AND JODIE 1309 BRIMWOOD DR MCKINNEY, TX 75070

> RESIDENT 1310 SHORES BLVD ROCKWALL, TX 75087

HUNT PRISCILLA AND DARREN 1310 FAIRLAKES POINTE DR ROCKWALL, TX 75087

DERIEMAECKER JESSICA AND THOMAS 1310 SCARBORO HILLS LN ROCKWALL, TX 75087

KIM DANIELLE RENEE & JOHN SUB 1313 MEANDERING WAY ROCKWALL, TX 75087

WORSHAM BRAD AND RAEGAN 1315 CRESTWAY DR ROCKWALL, TX 75087

2019 K.B. OREGAN REVOCABLE TRUST KEITH JAMES OREGAN & BARBARA LINDSAY TRUSTEES 1317 MEANDERING WAY ROCKWALL, TX 75087

DIXON DOUGLAS E AND ANDREA L 1320 COASTAL DR. ROCKWALL, TX 75087

SCHWARTZ DAVID M AND CHERYL D 1320 GOLD COAST DR ROCKWALL, TX 75087

Page 72 of 510

CUNNINGHAM ELIZABETH M 1320 MEANDERING WAY ROCKWALL, TX 75087

> HEJKE K MICHAEL 1320 SHORES CIR ROCKWALL, TX 75087

RESIDENT 1325 SHORES CIR ROCKWALL, TX 75087

SMITH DAVID & ANDREA 1325 GOLD COAST DRIVE ROCKWALL, TX 75087

JONES HERMAN B 1325 SHORES BLVD ROCKWALL, TX 75087

MUNCY WILLARD DON AND NORMA MCCALLUM 1330 CHAMPIONS DR ROCKWALL, TX 75087

DAVIS DARIN L AND LORILYN R 1330 SCARBORO HILLS LN ROCKWALL, TX 75087

SIMS BENJAMIN D 1335 CHAMPIONS DRIVE ROCKWALL, TX 75087

CARLETON REVOCABLE LIVING TRUST GEOFFREY A AND PHUONG M CARLETON TRUSTEES 1335 COLONIAL CT ROCKWALL, TX 75087

BINGHAM WAYNE DOUGLAS & MARY KATHRYN 1335 SHORES BLVD ROCKWALL, TX 75087 SOTOODEH ALI & NARGES KABIRI 1320 SCARBORO HILLS LANE ROCKWALL, TX 75087

> RESIDENT 1325 CLEARMEADOW CT ROCKWALL, TX 75087

RESIDENT 1325 TANGLEVINE DR ROCKWALL, TX 75087

TAYLOR JAMES R 1325 HILLWAY DRIVE ROCKWALL, TX 75087

RESIDENT 1330 CLEAR MEADOW CT ROCKWALL, TX 75087

BOTT ERIC & JULIE 1330 COASTAL DR ROCKWALL, TX 75087

BRITT SUSAN JANETTE 1330 SHORES BLVD ROCKWALL, TX 75087

SELF DAVID & DEBRA 1335 CLEAR MEADOW COURT ROCKWALL, TX 75087

> ACKERMAN KRISTA J 1335 GOLD COAST DR ROCKWALL, TX 75087

KELLY KEVIN B ETUX 1335 SHORES CIR ROCKWALL, TX 75087 LANCASTER JERRY GLEN 1320 SHORES BLVD ROCKWALL, TX 75087

RESIDENT 1325 PETALUMA DR ROCKWALL, TX 75087

CLARK JAMES RONALD & MARCIA E 1325 CHAMPIONS DR ROCKWALL, TX 75087

GINGERICH PHILIP R & DIANE L 1325 MEANDERING WAY ROCKWALL, TX 75087

RESIDENT 1330 MEANDERING WAY ROCKWALL, TX 75087

PEREZ FERDINANDO 1330 CRESTWAY DR ROCKWALL, TX 75087

CONFIDENTIAL 1330 SHORES CIR ROCKWALL, TX 75087

BELTRAN WILLIE AND ANNE 1335 CLUBHILL DRIVE ROCKWALL, TX 75087

ABDELSHAHIED MAHER & ROSE MARIE 1335 MEANDERING WAY ROCKWALL, TX 75087

WALTER PAMELA H 1335 TANGLEVINE LN ROCKWALL, TX 75087

Page 73 of 510

BASINGER RICHARD R AND MARY D 1340 CHAMPIONS DR ROCKWALL, TX 75087

> SEARCY LAURA L 1340 COLONIAL CT ROCKWALL, TX 75087

TUCKER PATRICIA ANN 1340 MEANDERING WAY ROCKWALL, TX 75087

SCHWANEKE EDWARD E ETUX 1340 SHORES CIR ROCKWALL, TX 75087

GERLACH CHRISS AND RON FAMILY TRUST RON GERLACH, TRUSTEE 13435 ROANE CIR SANTA ANA, CA 92705

> MUSSER ROGER L & CAROL E 1345 CHAMPIONS DR ROCKWALL, TX 75087

> > FISHER JENNIFER A 1345 HILLWAY DR ROCKWALL, TX 75087

NICHOL CHARLES T & KAREN R 1345 SHORES BLVD ROCKWALL, TX 75087

RESIDENT 1350 CLEARMEADOW CT ROCKWALL, TX 75087

FIKES JAY S 1350 COASTAL DR ROCKWALL, TX 75087 SPIERS TERRY L & ANA P 1340 CLEAR MEADOW COURT ROCKWALL, TX 75087

> WILLIAMS LETA A 1340 CRESTWAY DR ROCKWALL, TX 75087

DWORKIN ROBERT E AND PATRICIA M 1340 SCARBORO HILLS LN ROCKWALL, TX 75087

WALKER LEONARD A JR & TRESSIA Y 1340 TANGLEVINE LN ROCKWALL, TX 75087

GARDENCREST SERIES A SEPARATE SERIES OF CAYUGA REALTY LLC 13449 BIGELOW LANE FRISCO, TX 75035

> RODEN JERRY & SHARON 1345 CLUBHILL DR ROCKWALL, TX 75087

ULLMANN JOSEPH J & ELIZABETH 1345 MEANDERING WAY ROCKWALL, TX 75087

KRIKORIAN RICHARD N & KATHERINE S 1345 SHORES CIR ROCKWALL, TX 75087

> RESIDENT 1350 WHITE SAND DR ROCKWALL, TX 75087

IRWIN CHARLES H & WILMA K 1350 COLONIAL CT ROCKWALL, TX 75087 SIMOWITZ MARK AND LETICIA UNDERWOOD 1340 COASTAL DRIVE ROCKWALL, TX 75087

NORVELL RONNIE L & ROBBIE L 1340 FAIRLAKES POINTE DR ROCKWALL, TX 75087

EDDIE AND EDITH FRAZIER REVOCABLE TRUST EDDIE LEON FRAZIER AND EDITH ANN FRAZIER-COTRUSTEES 1340 SHORES BLVD ROCKWALL, TX 75087

TRESHOCK WILLIAM AND EMILY ANN MATSON 1341 SCARBORO HILLS LANE ROCKWALL, TX 75087

> RESIDENT 1345 CLEARMEADOW CT ROCKWALL, TX 75087

> JORDAN ROY L & STACY L 1345 GOLD COAST DR ROCKWALL, TX 75087

SACHSE JUSTIN & LISA M 1345 PEBBLE HILLS DR ROCKWALL, TX 75087

JESTER IRVING P & ALICE 1345 TANGLEVINE LN ROCKWALL, TX 75087

BROESKE JASON S AND CRISTINA 1350 CHAMPIONS DR ROCKWALL, TX 75087

PRATER CHRISTOPHER WARREN & MEREDITH 1350 LEEWARD DR ROCKWALL, TX 75087 SANSOM TED & ANN 1350 MEANDERING WAY ROCKWALL, TX 75087

GOAD JOHN C 1350 RIVERSIDE OAKS DR ROCKWALL, TX 75087

HOFMANN SASCHA FRANZ & MARIA E 1350 SHORES CIRCLE ROCKWALL, TX 75087

> ASBELL JOHN C & PAMELA K 1351 MISTY CV ROCKWALL, TX 75087

RESIDENT 1355 TANGLEVINE DR ROCKWALL, TX 75087

STURKIE DONNA AND DAVID 1355 COLONIAL CT ROCKWALL, TX 75087

BROZE GREGORY J & KATHLEEN K 1360 CHAMPIONS DR ROCKWALL, TX 75087

BLACKWELL GILBERT & MICHELLE 1360 FAIRLAKES POINTE DR ROCKWALL, TX 75087

LAZORKO JACK & BRENDA G 1360 MEANDERING WAY ROCKWALL, TX 75087

MAGILL MICHAEL 1360 SCARBORO HILLS LANE ROCKWALL, TX 75087 PIKE FAMILY TRUST 1350 MISTY COVE ROCKWALL, TX 75087

PARNELL BRIAN AND BRIANA 1350 SCARBORO HILLS LANE ROCKWALL, TX 75087

ELLIS LAKE AND ELIZABETH 1351 COASTAL DR ROCKWALL, TX 75087

RIPPY REVOCABLE TRUST 1351 SCARBORO HILLS LN ROCKWALL, TX 75087

SANDERS BRIAN PETER AND CASSANDRA ALICE 1355 CLEAR MEADOW CT ROCKWALL, TX 75087

> LYONS JONATHAN D AND HOLLY E 1355 SHORES BOULEVARD ROCKWALL, TX 75087

STERLING MICHAEL C & KENYATTA T 1360 CLUBHILL ROAD ROCKWALL, TX 75087

LEDE' HOWARD G AND ANNETTE M 1360 GOLD COAST DRIVE ROCKWALL, TX 75087

> MURREY JOHN & ROSA 1360 MISTY COVE ROCKWALL, TX 75087

BROSIG DANIEL & DANIELA 1360 SHORES BOULEVARD ROCKWALL, TX 75087 RANDOLPH LARRY L & CHARLOTTE 1350 PEBBLE HILLS DR ROCKWALL, TX 75087

> LINDSEY WAYNE III 1350 SHORES BLVD ROCKWALL, TX 75087

BROWN BENJAMIN AND MAURA H D 1351 LEEWARD DR ROCKWALL, TX 75087

> HUNTER JERRY & KIM 1351 WHITE SAND DRIVE ROCKWALL, TX 75087

SWIERCINSKY JOSHUA L 1355 CLUBHILL DR ROCKWALL, TX 75087

NEWSOM RUSSELL AND OLIVIA 1355 SHORES CIRCLE ROCKWALL, TX 75087

> COLE CHARLES C AND LADONNA L IMMKEN 1360 COASTAL DR ROCKWALL, TX 75087

VAN MAREL CARL J REV TR CARL J & SARA S VAN MAREL CO TRUSTEES 1360 LEEWARD DR ROCKWALL, TX 75087

> NEECE SCOTT AND CARA 1360 RIVERSIDE OAK DR ROCKWALL, TX 75087

JANENE MAXINE SHANKS REVOCABLE TRUST JANENE MAXINE SHANKS- TRUSTEE 1360 SHORES CIRCLE ROCKWALL, TX 75087 THOMPSON BENJAMIN R & COURTNEY B **1360 SOUTHERN PINES** ROCKWALL, TX 75087

> **ENGLISH SCOTT T & GRETCHEN** 1361 COASTAL DR ROCKWALL, TX 75087

POSEY STEPHEN **1361 RIVERSIDE OAKS DRIVE** ROCKWALL, TX 75087

RESIDENT 1365 CLEARMEADOW CT ROCKWALL, TX 75087

GALLANDER TYSON & SUSAN 1365 CLUBHILL DRIVE ROCKWALL, TX 75087

HARTE REBECCA J & MICHAEL D 1365 SHORES CIR ROCKWALL, TX 75087

> RESIDENT 1370 TANGLEVINE DR ROCKWALL, TX 75087

STARK KELLY 1370 COASTAL DR ROCKWALL, TX 75087

KARGAKIS GEORGIOS & LAURA COOKIE SHAPIRO-KARGAKIS 1370 MEANDERING WAY ROCKWALL, TX 75087

> COOK DAVID L AND NANCY A 1370 RIVERSIDE OAKS DR ROCKWALL, TX 75087

WHATLEY KYLE THOMAS AND ERICA KRUEGER 1370 SCARBORO HILLS LN ROCKWALL, TX 75087

CARBAUGH KEVAN J AND ALICIA REBECA **RAY MICHAEL AND ASHLEY 1360 TANGLEVINE LANE** 1360 WHITE SAND DR ROCKWALL, TX 75087 ROCKWALL, TX 75087

> NEYLAND MATTHEW AARON AND TAMSYN ALICIA 1361 MISTY COVE DR ROCKWALL, TX 75087

MOSELEY JULIA BETH AND CODY ALLEN 1361 WHITE SAND DR ROCKWALL, TX 75087

> RESIDENT 1365 SOUTHERN PINES DR ROCKWALL, TX 75087

UUSITALO JOUNI 1365 PEBBLE HILLS DR ROCKWALL, TX 75087

RESIDENT 1370 FAIRLAKES POINTE DR ROCKWALL, TX 75087

VANDERVER WES A & SARA A 1370 CLEAR MEADOW COURT ROCKWALL, TX 75087

ROHRIG JAMES & LAURA 1370 LEEWARD DR ROCKWALL, TX 75087

WELCH GERALD J AND ELIZABETH A 1370 PEBBLE HILLS DR ROCKWALL, TX 75087

GARRISON CHARLES AND SHASTA 1370 SHORES BLVD ROCKWALL, TX 75087

PLUMMER JAROD AND HOLLY 1370 CHAMPIONS DR ROCKWALL, TX 75087

NUYTTEN CHRISTOPHER C AND

KATHLEEN T NUYTTEN

1361 LEEWARD DR

ROCKWALL, TX 75087

SAMPLES KEVIN W & AMANDA J

1361 SCARBORO HILLS LN

ROCKWALL, TX 75087

RESIDENT

1365 SHORES BLVD

ROCKWALL, TX 75087

TRAIL MARK A & DIANE P

1365 FAIRLAKES POINTE DR

ROCKWALL, TX 75087

RAYSHELL DRAKE M & SHELBY M

1365 TANGLEVINE LANE

ROCKWALL, TX 75087

1370 GOLD COAST DR ROCKWALL, TX 75087

HALLFORD BARON & STEPHANIE

2022 S A SPROUL REVOCABLE TRUST

STACEY ANN SPROUL- TRUSTEE 1370 MISTY COVE ROCKWALL, TX 75087

THOMPSON MAURICE AND PAT HARDEN 1370 SHORES CIRCLE ROCKWALL, TX 75087

> RESIDENT 1371 COASTAL DR ROCKWALL, TX 75087

TEDDER PAUL BURTON AND JANET 1371 RIVERSIDE OAKS DR ROCKWALL, TX 75087

MELLODY-CAMACHO GERARD AND CASEY 13734 BRAMBOROUGH ROAD HUNTERSVILLE, NC 28078

> ZOUTMAN DEBRA LYNN 1375 FAIRLAKES POINTE DR ROCKWALL, TX 75087

JOHNSEN AMANDA AND KENNETH 1375 SHORES CIR ROCKWALL, TX 75087

> MASELLA JOSHUA DANIEL 1380 CLUBHILL DR ROCKWALL, TX 75087

JARMUSCH KIRSTEN PATRICE 1380 GOLD COAST DR ROCKWALL, TX 75087

PETERSON MATTHEW DAVID AND KEELY ANNE 1380 PEBBLE HILLS DRIVE ROCKWALL, TX 75087

> MCKEE MARCUS D & GENA 1380 SHORES CIR ROCKWALL, TX 75087

CUNDY ROBERT PETER & MILDRED ARLENE 1370 SOUTHERN PNES ROCKWALL, TX 75087

ASBILL JOINT REVOCABLE LIVING TRUST 1371 LEEWARD DR ROCKWALL, TX 75087

> COOK MICHAEL D & TERESA 1371 SCARBORO HILLS LN ROCKWALL, TX 75087

RESIDENT 1375 CLEARMEADOW CT ROCKWALL, TX 75087

HAYEK CAROLINE C 1375 PEBBLE HILLS DRIVE ROCKWALL, TX 75087

RESIDENT 1380 MEANDERING WAY ROCKWALL, TX 75087

NOWACZYK DARREN 1380 COASTAL DRIVE ROCKWALL, TX 75087

GOBER COURTNEY AND DEVYN 1380 LEEWARD DR ROCKWALL, TX 75087

MORRIS TAYLOR AND AMBER 1380 SCARBORO HILLS LM ROCKWALL, TX 75087

> LOCKWOOD RYAN 1380 SOUTHERN PINES ROCKWALL, TX 75087

PARKER PAUL G & ALEIDA G 1370 WHITE SAND DRIVE ROCKWALL, TX 75087

CURRY RUSSELL E & HYON C 1371 MISTY CV ROCKWALL, TX 75087

NAUERT MELANIE BLISS 1371 WHITE SAND DRIVE ROCKWALL, TX 75087

SANFORD JOSHUA K 1375 CLUBHILL DR ROCKWALL, TX 75087

DURAN EMILIO AND BARBARA 1375 SHORES BLVD ROCKWALL, TX 75087

RESIDENT 1380 RIVERSIDE OAKS DR ROCKWALL, TX 75087

MARTINSON ERIC AND CINDY 1380 FAIRLAKES POINTE DR ROCKWALL, TX 75087

MCINTIRE ROBERT AND SUSAN 1380 MISTY COVE DR ROCKWALL, TX 75087

MISHOU STEPHANIE COLBERT 1380 SHORE BLVD ROCKWALL, TX 75087

LANGFORD JAMES GORDON 1380 TANGLEVINE LANE ROCKWALL, TX 75087 CONFIDENTIAL 1380 WHITE SAND DR ROCKWALL, TX 75087

HARGROVE TODD & TONDA 1381 LEEWARD DR ROCKWALL, TX 75087

DICKERSON JODY AND ASHWORTH JEFFREY D 1381 SCARBORO HILLS LANE ROCKWALL, TX 75087

RESIDENT 1385 WHITNEY LAKES DR ROCKWALL, TX 75087

BROWN HUBERT E & NORMA J 1385 PEBBLE HILLS DR ROCKWALL, TX 75087

ANDERSON VERNON & HARRIET 1385 SOUTHERN PNES ROCKWALL, TX 75087

> DUNIGAN FRANK C 1390 COASTAL DR ROCKWALL, TX 75087

FLETCHER PATRICK D & LINDA D 1390 MEANDERING WAY ROCKWALL, TX 75087

> DIVITA PAUL S & D LYNNE 1390 RIVERSIDE OAKS DR ROCKWALL, TX 75087

JONES SUNNY & MICHAEL BRENT 1390 SOUTHERN PINES ROCKWALL, TX 75087 MIX B CLAIRE 1380 WHITNEY LAKES DR ROCKWALL, TX 75087

EVANS KRIS AND AMANDA 1381 MISTY COVE DR ROCKWALL, TX 75087

KEARNS WILLIAM JOSEPH JR 1381 WHITE SAND DR ROCKWALL, TX 75087

GAGE DONALD R & GAIL M 1385 CLUBHILL DR ROCKWALL, TX 75087

SMITH MICHAEL D & KELLYE M 1385 SHORES BLVD ROCKWALL, TX 75087

DUNCAN JEFFREY A & NANCY S 139 HUNTER LN SAVANNAH, GA 31405

> JOHNSON GREGORY DON 1390 GOLD COAST DR ROCKWALL, TX 75087

TARANGO HERCULES & MARIA 1390 MISTY CV ROCKWALL, TX 75087

ALBRECHT ERIC W & STEPHANIE L 1390 SCARBORO HILLS LN ROCKWALL, TX 75087

NEECE DAVID W SR & LYNNE MARIE 1390 TANGLEVINE LN ROCKWALL, TX 75087 YATES MICHAEL CHRISTOPHER AND AMIE CHEATHAM 1381 COASTAL DRIVE ROCKWALL, TX 75087

JONES IAN D AND CASSANDRA R 1381 RIVERSIDE OAKS DRIVE ROCKWALL, TX 75087

> RESIDENT 1385 TANGLEVINE DR ROCKWALL, TX 75087

MORROW SHANNON AND CHRISTOPHER 1385 FAIRLAKES POINTE DRIVE ROCKWALL, TX 75087

> WEBB KAMI W & JASON M 1385 SHORES CIRCLE ROCKWALL, TX 75087

CAMPOS BENJAMIN & TRACY 139 WAGON TRAIL ROCKWALL, TX 75032

SMITH FRANKLIN & ARMENIA 1390 LEEWARD DR ROCKWALL, TX 75087

GIARDINO ANDREW AND ANNE 1390 PEBBLE HILLS DRIVE ROCKWALL, TX 75087

> VALENTINE H WAYNE 1390 SHORES BLVD ROCKWALL, TX 75087

LLAVONA RAMON J AND LAURA M 1390 WHITE SAND DR ROCKWALL, TX 75087

Page 78 of 510

ADAMS INNA AND DAVID M 1390 WHITNEY LAKES DRIVE ROCKWALL, TX 75087

BURNS EDWARD E III AND JULI 1391 MISTY COVE ROCKWALL, TX 75087

> STONE STEVEN T 1391 WHITE SAND DR ROCKWALL, TX 75087

CROCKER MICHAELA C AND LEE A BAESLER 1395 PEBBLE HILLS DRIVE ROCKWALL, TX 75087

SOUTH STACY M AND STACEY M 1395 WHITNEY LAKES DR ROCKWALL, TX 75087

> QUILL DAVID 1400 CLUBHILL DR ROCKWALL, TX 75087

LOWRANCE ROBERT L & CHRISTINE J 1400 GOLD COAST DR ROCKWALL, TX 75087

> JOHNSON RUTH A 1400 MISTY CV ROCKWALL, TX 75087

WILEY JEFFREY J & MARCELLA I 1400 SCARBORO HILLS LN ROCKWALL, TX 75087

PUGSLEY RICHARD D & KIM M 1400 WHITE SAND DR ROCKWALL, TX 75087 ALPERT SHIRLEY 1391 COASTAL DR ROCKWALL, TX 75087

CHIDESTER RONALD C JR & MONIDA LA TERISA 1391 RIVERSIDE OAKS DR ROCKWALL, TX 75087

> RESIDENT 1395 CLEARMEADOW CT ROCKWALL, TX 75087

RATTLER NEKITHA TOSHEA 1395 SHORES BLVD ROCKWALL, TX 75087

KURUVILA JACOB KUNNIRICKAL AND SUJAMMA 14 NUGENT STREET NEW HYDE PARK, NY 11040

> TRAXLER DEBRA 1400 COASTAL DR ROCKWALL, TX 75087

MUMFORD BLAKE 1400 LEEWARD DRIVE ROCKWALL, TX 75087

BOEHM JEFFREY S & LISA 1400 PLUMMER DR ROCKWALL, TX 75087

ALEXANDER WILLIAM JACKSON 1400 SOUTHERN PINES DR ROCKWALL, TX 75087

TROWBRIDGE LEROY 1400 WHITNEY LAKES DR ROCKWALL, TX 75087 ROTH DOUGLAS R & HEATHER Z 1391 LEEWARD DR ROCKWALL, TX 75087

BROOKS CECIL S III & KARLY E 1391 SCARBORO HILLS LN ROCKWALL, TX 75087

JIMMIE MCKENNEY LIFE ESTATE AND MARIA VICTORIA BARTSCH 1395 CLUBHILL DRIVE ROCKWALL, TX 75087

STUART MICHAEL D AND REBECCA 1395 SOUTHERN PINES ROCKWALL, TX 75087

> RESIDENT 1400 CHAMPIONS DR ROCKWALL, TX 75087

ESTRIDGE RONALD D & KAREN D 1400 FAIRLAKES POINTE DR ROCKWALL, TX 75087

> MERRITT CHRISTOPHER S 1400 MEANDERING WAY ROCKWALL, TX 75087

MILLS SEAN & CATHERINE 1400 RIVERSIDE OAKS DR ROCKWALL, TX 75087

WILSON ANDREW AND CARRI 1400 TANGLEVINE LANE ROCKWALL, TX 75087

BROUILLETTE DON PAUL & NICOLE K 1401 COASTAL DR ROCKWALL, TX 75087 CUELLAR CRISTINA & SALOMON 1401 LEEWARD DR ROCKWALL, TX 75087

YOUNG HENRY & KATHLEEN 1401 SCARBORO HILLS LN ROCKWALL, TX 75087

RESIDENT 1405 PEBBLE HILLS DR ROCKWALL, TX 75087

SHEFFIELD CLAYTON AND ANGELA SLAWINSKI 1405 FAIRLAKES POINTE DR ROCKWALL, TX 75087

> WALES JUSTIN TYLER 1405 PLUMMER DRIVE ROCKWALL, TX 75087

JONES LAURENT & ROBIN 14069 DOVE CANYON DR RIVERSIDE, CA 92503

SUDBOROUGH IVAN HAL & LINDA MORALES 1410 COASTAL DR ROCKWALL, TX 75087

CONFIDENTIAL 1410 MEANDERING WAY ROCKWALL, TX 75087

MATTSON MARK W & DOMONIE 1410 PEBBLE HILLS DR ROCKWALL, TX 75087

NELSON ALAN G & LINDA J 1410 SCARBORO HILLS LN ROCKWALL, TX 75087 SLINKARD TREY AND JACKIE 1401 MISTY COVE ROCKWALL, TX 75087

WILHELM DEBRA LYN & STEVEN D 1401 WHITE SAND DR ROCKWALL, TX 75087

> RESIDENT 1405 SHORES BLVD ROCKWALL, TX 75087

> DAY LISA R 1405 MEADOWS DR ROCKWALL, TX 75087

KHIEN TY & SEYLA EANG 1405 SOUTHERN PINE DRIVE ROCKWALL, TX 75087

VOGT NATHANIEL HENRY AND JENNIFER R 1407 SAN BRUNO COURT ROCKWALL, TX 75087

> DUE KEITH & SHERRI 1410 GOLD COAST DR ROCKWALL, TX 75087

> SHEPARD DARLA J 1410 MERION DR ROCKWALL, TX 75087

PARKER H WAYNE JR & PATRICIA 1410 PLUMMER DR ROCKWALL, TX 75087

> BRINKLEY JESSE K 1410 TANGLEVINE DR ROCKWALL, TX 75087

BOWLES ANTHONY W AND KELSEY M 1401 RIVERSIDE OAKS DR ROCKWALL, TX 75087

KABOBEL GRANT PETER AND NICOLE RAMONITA MORENO 1403 SAN BRUNO COURT ROCKWALL, TX 75087

BACH GEORGE L & JANE K 1405 CLUBHILL DRIVE ROCKWALL, TX 75087

DINNELL AMANDA AND ROBERT JOHN 1405 MEANDERING WAY ROCKWALL, TX 75087

MCGUIRE JAMES CASE AND PAULA 1405 WHITNEY LAKES DR ROCKWALL, TX 75087

FIRST UNITED METHODIST CHURCH 1408 S GOLIAD ST ROCKWALL, TX 75087

TRIGO KIMBERLY E AND RONALD D 1410 LEEWARD DR ROCKWALL, TX 75087

MORGAN CHAD D AND MAEGAN S 1410 MISTY COVE ROCKWALL, TX 75087

CEDAR ROBERT K & PAULA S 1410 RIVERSIDE OAKS DRIVE ROCKWALL, TX 75087

LEFF RYAN R AND SUSAN K 1410 WHITE SAND DR ROCKWALL, TX 75087 KOKARAM VICTORIUS AND MARGARET A MCBRIDE 1410 WHITNEY LAKES DRIVE ROCKWALL, TX 75087

MORRIS BRANDON K & JAN P 1411 MISTY CV ROCKWALL, TX 75087

BINGHAM KURT D AND BRENDA R 1415 CLUBHILL DR ROCKWALL, TX 75087

SULLIVAN TIMOTHY E & JOYCE 1415 PLUMMER DR ROCKWALL, TX 75087

BROWN ANGELA 1415 WHITNEY LAKES DR ROCKWALL, TX 75087

SULLIVAN BRIAN AND GABRIELLA 1420 FAIRLAKES POINTE DR ROCKWALL, TX 75087

> HOLLOWAY TY W 1420 MEANDERING WAY ROCKWALL, TX 75087

MITCHELL LETHA DANIELLE 1420 PLUMMER DR ROCKWALL, TX 75087

SHOLTIS EUGENE J JR AND SHANNON L 1420 TANGLEVINE LN ROCKWALL, TX 75087

> MCLEOD KIMBERLY 1421 MISTY COVE DRIVE ROCKWALL, TX 75087

NOFZIGER SCOTT 1411 COASTAL DR ROCKWALL, TX 75087

TAWADROUS ZAKARIA AND MARIANA 1411 RIVERSIDE OAKS DR ROCKWALL, TX 75087

> ROLLINS DEBORAH & BILLY 1415 MEADOWS DR ROCKWALL, TX 75087

ARCENEAUX WAYNE T 1415 SHORES BOULEVARD ROCKWALL, TX 75087

SMITH ELIZABETH & IAN J 1420 CLUBHILL DRIVE ROCKWALL, TX 75087

GARRETT GARY R AND HOLLY L 1420 GOLD COAST DR ROCKWALL, TX 75087

RIMMER J DUANE & ALEXIA W 1420 MERION DR ROCKWALL, TX 75087

PARKER BRYAN L & DENISE R 1420 RIVERSIDE OAKS DR ROCKWALL, TX 75087

PITCHLYN DEANO M & LYNETTE A 1420 WHITE SAND DR ROCKWALL, TX 75087

CRAIN RONNIE R AND LAURA K 1421 RIVERSIDE OAK DR ROCKWALL, TX 75087 AKRIDGE SHERRIE ANN 1411 LEEWARD DR ROCKWALL, TX 75087

SANCHEZ LUIS 1411 WHITE SAND ROCKWALL, TX 75087

KING SHAUN BUCKLEY AND MARY CLAIRE 1415 MEANDERING WAY ROCKWALL, TX 75087

FATHKE AMANDA AND ROBERT DWAYNE 1415 SOUTHERN PNES ROCKWALL, TX 75087

CONIGLIO CHRISTOPHER & BRANDIE 1420 COASTAL DRIVE ROCKWALL, TX 75087

BURNETT SARAHA E & GARY W 1420 LEEWARD DRIVE ROCKWALL, TX 75087

> TAYLOR MELISSA S 1420 MISTY COVE DRIVE ROCKWALL, TX 75087

FISCHER JASON AND STEPHANIE M 1420 SCARBORO HILLS LN ROCKWALL, TX 75087

> ATTEBERRY KELLE 1421 COASTAL DRIVE ROCKWALL, TX 75087

STARR NATHAN 1421 SCARBORO HILLS LANE ROCKWALL, TX 75087

Page 81 of 510

YANG SIMON AND FANG JUNG YEH 1421 WHITE SAND DRIVE ROCKWALL, TX 75087

CARRASCO CHRIS AND KIMBERLY 1425 FAIRLAKES POINTE ROCKWALL, TX 75087

LINDSAY RICHARD H AND DEBRA K LIVING TRUST 1425 PEBBLE HILLS DR ROCKWALL, TX 75087

> MICHAELS DONNA LORETTA GAIL 1430 CLUB HILL DRIVE ROCKWALL, TX 75087

BARNETT JOHN ROBERT ETUX 1430 MEANDERING WAY ROCKWALL, TX 75087

MATTHYS CHARLES D & JANIS E 1430 PEBBLE HILLS DR ROCKWALL, TX 75087

WOMACK TIMOTHY R & AMY E 1430 SCARBORO HILLS LN ROCKWALL, TX 75087

> COFFMAN THOMAS E & LINDA DARNELL 1431 COASTAL DR ROCKWALL, TX 75087

WARREN LINCOLN E III & NANCY BRANDON 1431 RIVERSIDE OAKS ROCKWALL, TX 75087

> MARTINEZ JOSE GONZALEZ 1435 CARMEL DRIVE ROCKWALL, TX 75087

ALAN J WONSOWSKI REVOCABLE TRUST & FRANCES H WONSOWSKI REVOCABLE TRUST ALAN J WONSOWSKI AND FRANCES H WONSOWSKI- TRUSTEES 1425 CARMEL DRIVE ROCKWALL, TX 75087

> CARTER ELIAS J 1425 MEADOWS DRIVE ROCKWALL, TX 75087

CARMICHAEL GLENN JAMES JR 1425 PLUMMER DR ROCKWALL, TX 75087

SPERLICH ROLAND & JENNIFER 1430 COASTAL DRIVE ROCKWALL, TX 75087

> REEDER JOHN KARL 1430 MERION DR ROCKWALL, TX 75087

MINO MICHAEL P AND JACI S 1430 PLUMMER DR ROCKWALL, TX 75087

LOVE PRESTON AND SHANNON 1430 WHITE SAND DR ROCKWALL, TX 75087

COFFMAN THOMAS E & LINDA 1431 COASTAL DR ROCKWALL, TX 75087

AMICK ROBERT L & SANDRA S 1431 SCARBORO HILLS LN ROCKWALL, TX 75087

QUARTRONE WILLIAM B JR AND JULIE A 1435 CLUBHILL DR ROCKWALL, TX 75087 LUTZEL TED W & GENNY 1425 CLUBHILL DR ROCKWALL, TX 75087

HENSLEY ALBERT R 1425 MEANDERING WAY ROCKWALL, TX 75087

PARKS AMY E 1425 WHITNEY LAKES DRIVE ROCKWALL, TX 75087

> SUMMERS JILL ANN 1430 GOLD COAST DR ROCKWALL, TX 75087

ELSIK SCOT & KIMBERLY 1430 MISTY CV ROCKWALL, TX 75087

COX SHULER P & KATHALYN 1430 RIVERSIDE OAKS DR ROCKWALL, TX 75087

TAN FELECIA 14300 CERVANTES AVE GERMANTOWN, MD 20874

BADER THOMAS WILLIAM AND MARGARET ABIGAIL URBAN-BADER 1431 MISTY COVE ROCKWALL, TX 75087

> ABREGO DARRIN K & DARLA R 1431 WHITE SAND DRIVE ROCKWALL, TX 75087

> > PORTER ELIZABETH B 1435 MEADOWS DR ROCKWALL, TX 75087

WOODSON THOMAS D 1435 MEANDERING WAY ROCKWALL, TX 75087

RESIDENT 1440 MISTY COVE DR ROCKWALL, TX 75087

CLEMENT CHRISTOPHER ROBERT 1440 COASTAL DR ROCKWALL, TX 75087

OLTMANNS RICHARD E & MARY 1440 MEANDERING WAY ROCKWALL, TX 75087

POWELL LINDSEY AND ROBERT RAINER 1440 SCARBORO HILLS LANE ROCKWALL, TX 75087

> WANTTAJA KEITH F 1441 COASTAL DRIVE ROCKWALL, TX 75087

TORRE DANIEL ALEJANDRO DE LA AND NAOMI CAROL DE LA 1441 WHITE SASND DR ROCKWALL, TX 75087

> ANDREWS DARRIN 1445 FAIRLAKES POINTE DRIVE ROCKWALL, TX 75087

> > COLLINS HARVEY 1445 PEBBLE HILLS DR ROCKWALL, TX 75087

WALSER JERRY B & DEBBIE K 1450 ASHBOURNE DR ROCKWALL, TX 75087 HAMILTON SHAWN & SANDRA 1435 PEBBLE HILLS DRIVE ROCKWALL, TX 75087

> RESIDENT 1440 TANGLEVINE DR ROCKWALL, TX 75087

CAREY KACIE L & MICHAEL D 1440 FAIRLAKES POINTE DRIVE ROCKWALL, TX 75087

ROBERT FITZGERALD REVOCABLE TRUST ROBERT FITZGERALD-TRUSTEE 1440 MERION DRIVE ROCKWALL, TX 75087

> WALKER JEFFREY LEE 1440 WHITE SAND DR ROCKWALL, TX 75087

MUNDEN MICHAEL D & LOUANNE B 1441 MISTY CV ROCKWALL, TX 75087

> RESIDENT 1445 CLUBHILL DR ROCKWALL, TX 75087

ILAOA BARBARA 1445 MEADOWS DR ROCKWALL, TX 75087

CUTLER VIVIAN M 1445 PLUMER DR ROCKWALL, TX 75087

BOYKIN MADELYN AND JACK 1450 CLUBHILL DR ROCKWALL, TX 75087 WEATHERS THERESA 1435 PLUMMER DR ROCKWALL, TX 75087

CONFIDENTIAL 1440 CLUBHILL DRIVE ROCKWALL, TX 75087

BARKER ROBERT BRUCE RICHARD AND DANICA BRYN 1440 GOLD COAST DRIVE ROCKWALL, TX 75087

> JACKSON ALAN P & CYNTHIA W 1440 PLUMMER DR ROCKWALL, TX 75087

PACESETTER HOMES LLC 14400 THE LAKES BLVD BUILDING C, SUITE 200 AUSTIN, TX 78660

> HAINLINE WILLIAM AND LORI 1441 RIVERSIDE OAK DR ROCKWALL, TX 75087

SINGLETON MICHAEL AND LYMEDA 1445 CARMEL DRIVE ROCKWALL, TX 75087

COOK JONATHAN EMERY & REBECCA ANN 1445 MEANDERING WAY ROCKWALL, TX 75087

> RESIDENT 1450 PLUMMER DR ROCKWALL, TX 75087

2016 S H STEVENSON REVOCABLE TRUST 1450 COASTAL DRIVE ROCKWALL, TX 75087 HURD DEBORAH 1450 MEANDERING WAY ROCKWALL, TX 75087

BROWN CHRISTOPHER W AND JAMIE L 1450 WHITE SAND DR ROCKWALL, TX 75087

> ABDULLA OSAMA AND SHAHAD MOHAMMED 1452 CARMEL DRIVE ROCKWALL, TX 75087

KREYMER TIMMY RAY & ROBIN 1455 MEADOWS DR ROCKWALL, TX 75087

MURRAY ROBERT AND JENNIFER 1455 PLUMMER DR ROCKWALL, TX 75087

> RESIDENT 1460 ASHBOURNE DR ROCKWALL, TX 75087

WEATHERFORD JASON S & KATHRYN N 1460 COASTAL DR ROCKWALL, TX 75087

ZIMMERMAN KARL J AND KARLA J 1460 MERION DR ROCKWALL, TX 75087

> SALTER GREGORY SCOTT 1461 COASTAL DRIVE ROCKWALL, TX 75087

YOON SEUNG WON AND JOHYUN KIM 14620 FALLING LEAF DRIVE FRISCO, TX 75035 JACKSON DAVID B & CONSTANCE 1450 MERION DR ROCKWALL, TX 75087

> ZEARES MELINDA A 1451 COASTAL DR ROCKWALL, TX 75087

DRISCOLL GREGORY D JR 1455 CARMEL DRIVE ROCKWALL, TX 75087

BAKER MARK Q 1455 MEANDERING WAY ROCKWALL, TX 75087

BELL JOINT REVOCABLE LIVING TRUST EARL WAYNE BELL AND AMINA JUMA BELL -TRUSTEES 1456 CARMEL DRIVE ROCKWALL, TX 75087

> RESIDENT 1460 PLUMMER DR ROCKWALL, TX 75087

GARRISON GARY & KARLA 1460 FAIRLAKES POINTE DR ROCKWALL, TX 75087

YARBROUGH BRUCE AND JOANNE 1460 MISTY COVE DR ROCKWALL, TX 75087

FERNANDEZ JAMES P & AMY E 1461 WHITE SAND DR ROCKWALL, TX 75087

> STALLINS HOLLY 1463 CARMEL DR ROCKWALL, TX 75087

HUBER LEE M 1450 MISTY CV ROCKWALL, TX 75087

DUTTA KANWAL N & MATTIE K 1451 WHITE SAND DR ROCKWALL, TX 75087

HILGER CHARLES EDWARD AND DENISE MARIE SAADI 1455 CLUBHILL DRIVE ROCKWALL, TX 75087

FLAIG ANNA-ROSE AND RICHARD GLEN 1455 PEBBLE HILLS DR ROCKWALL, TX 75087

> RESIDENT 1459 CARMEL DR ROCKWALL, TX 75087

LINCECUM TIMOTHY B AND KIMBERLY M EDWARDS 1460 CARMEL DR ROCKWALL, TX 75087

> OLVERA JOSE & LESLIE ZAVALA 1460 MEANDERING WAY ROCKWALL, TX 75087

HILES KIMBERLY S 1460 WHITE SAND DR ROCKWALL, TX 75087

CHU CHUNHSIN AND KOYI CHOU CHU 14610 14TH AVE SE MILL CREEK, WA 98012

> ROBINSON STACEY 1464 CARMEL DRIVE ROCKWALL, TX 75087

DETHLOFF RAYMOND P JR 1465 AVONLEA DR ROCKWALL, TX 75087

CANTRELL ROBERT D AND DEBORAH M 1465 MEANDERING WAY ROCKWALL, TX 75087

> FLUITT MARCUS LEE AND ANAIS CHAVEZ 1467 CARMEL DR ROCKWALL, TX 75087

SMITH JEFFREY R 1470 ASHBOURNE DR ROCKWALL, TX 75087

KEPNER JOHN D AND ESTHER 1470 MEANDERING WAY ROCKWALL, TX 75087

PETERSON JUSTIN H 1470 S JOHN KING BLVD #1207 ROCKWALL, TX 75032

LYONS WILLIAM CHRISTOPHER & ANGELA RENEE 1471 COASTAL DR ROCKWALL, TX 75087

> BRUCE JAY R AND TAYLOR L 1475 PLUMMER DRIVE ROCKWALL, TX 75087

ANSTEAD CHARLOTTE & CLIFF 1480 AVONLEA DR ROCKWALL, TX 75087

BURROWS PATRICIA R AND CYNTHIA R RAMIREZ 1480 PLUMMER DR ROCKWALL, TX 75087 PARKS JAMES AND LAURIE 1465 CLUBHILL DRIVE ROCKWALL, TX 75087

DARKAZANLI AMMAR 1465 PLUMMER DRIVE ROCKWALL, TX 75087

RAYAS SANDY MELENDEZ AND JUAN C MELENDEZ-RAYAS 1468 CARMEL DR ROCKWALL, TX 75087

> LEE JEONG HEE 1470 COASTAL DR ROCKWALL, TX 75087

COOK MARY F & WALLACE C 1470 MERION DR ROCKWALL, TX 75087

KONGER CHAD AND CAITLIN REESE 1470 WHITE SAND DR ROCKWALL, TX 75087

TOWNSEND SCOTT DAVID AND NUBIA A CARVAJAL 1475 ASHBOURNE DRIVE ROCKWALL, TX 75087

> LUBURICH DENNIS JACK 1475 SHORES BLVD ROCKWALL, TX 75087

THE CELLI FAMILY TRUST SARA SUE CELLI AND ROBERT H JR CELLI TRUSTEES 1480 COASTAL DR ROCKWALL, TX 75087

> CONFIDENTIAL 1480 SHORES BLVD ROCKWALL, TX 75087

MARCHAND SAMUEL JOHN AND OLGA 1465 MEADOWS DRIVE ROCKWALL, TX 75087

WILLIAMS LARRY J AND CLAUDIA H 1465 SHORES BLVD ROCWALL, TX 75087

> RESIDENT 1470 PLUMMER DR ROCKWALL, TX 75087

EAST LLOYD C & CAROLYN T 1470 FAIRLAKES POINTE DR ROCKWALL, TX 75087

EASTERWOOD CHET & AMANDA 1470 MISTY CV ROCKWALL, TX 75087

> RESIDENT 1471 WHITE SAND DR ROCKWALL, TX 75087

WAGGONER STEVEN AND PERRI 1475 AVONLEA DR ROCKWALL, TX 75087

> SERNA ALBERT T 1480 ASHBOURNE DRIVE ROCKWALL, TX 75087

SCOTT JASON AND CASEY 1480 FAIRLAKES POINTE DR ROCKWALL, TX 75087

WILLIAMS MICHAEL P & PIPER A 1480 WHITE SAND DR ROCKWALL, TX 75087 PWBG LIVING TRUST TYLER D GROSS AND TABATHA O'HARE GROSS-TRUSTEES 1481 COASTAL DR ROCKWALL, TX 75087

> CHILDRESS FRANCES S 1485 AVONLEA DRIVE ROCKWALL, TX 75087

> RESIDENT 1490 ASHBOURNE DR ROCKWALL, TX 75087

CORDRAY CHRIS AND ERIN 1490 WHITE SAND DR ROCKWALL, TX 75087

EIDE ANDREW 1495 ASHBOURNE DR ROCKWALL, TX 75087

DAVIS SUSAN PATRICIA 1500 ASHBOURNE DRIVE ROCKWALL, TX 75087

WIMS DANNY J & KRISTY E 1500 COASTAL DRIVE ROCKWALL, TX 75087

MILLER PAUL JOSEPH 1501 CARMEL DRIVE ROCKWALL, TX 75087

ADAMS CANDACE 1503 BURLINGAME DR ROCKWALL, TX 75087

ARMSTRONG BRAD ROSS 1505 ASHBOURNE DRIVE ROCKWALL, TX 75087 MOORE MARK T & JAN L 1481 WHITE SAND DR ROCKWALL, TX 75087

TAVANAEI MARY E 1485 PLUMMER ROCKWALL, TX 75087

COLLINS PETER F AND CHRIS 1490 AVONLEA DR ROCKWALL, TX 75087

MORREN JAMES DAVID & ELIZABETH ANN 1491 COASTAL DRIVE ROCKWALL, TX 75087

WHATLEY LEAMON TODD AND KAREN K 1495 AVONLEA DR ROCKWALL, TX 75087

LUIZ ZACHARY AND COURTNEY SHLENSKY 1500 AVONLEA DR ROCKWALL, TX 75087

ANDERSON REBECCA LYNNE & DAVID JAY 1500 MEADOWS CIR ROCKWALL, TX 75087

> GRUBBS GREGG & WENDEE 1501 COASTAL DRIVE ROCKWALL, TX 75087

RESIDENT 1505 AVONLEA DR ROCKWALL, TX 75087

PARKS KALEB AND MACKENZIE 1505 CARMEL DRIVE ROCKWALL, TX 75087 COLE JANICE & CURT COLE 1485 ASHBOURNE DR ROCKWALL, TX 75087

MOON JASON 1485 SHORES BOULEVARD ROCKWALL, TX 75087

AUGURSON CORNELIUS & VICTORIA 1490 COASTAL DRIVE ROCKWALL, TX 75087

> CHEEK JAMES & HALEY 1491 WHITE SAND DR ROCKWALL, TX 75087

CULLINS JO ANN 1495 PLUMMER DR ROCKWALL, TX 75087

SHARP J W 1500 CHAMPIONS DR ROCKWALL, TX 75087

SIMON KIMBERLY 1501 BURLINGAME DR ROCKWALL, TX 75087

AYALA JOSE A II & KRYSTAL 1502 BURLINGAME DRIVE ROCKWALL, TX 75087

RESIDENT 1505 BURLINGAME DR ROCKWALL, TX 75087

FITZGERALD JAMES V & SHIRLEY A FITZGERALD LIVING TRUST 1505 PLUMMER DR ROCKWALL, TX 75087 THOMAS ROBIN 1506 BURLINGAME DR ROCKWALL, TX 75087

BUTLER CONSTANCE (CONNIE) L 1510 ASHBOURNE DR ROCKWALL, TX 75087

CONGER DAVID & DEBRA 1510 COASTAL DR ROCKWALL, TX 75087

RESIDENT 1515 ASHBOURNE DR ROCKWALL, TX 75087

ANTON DAVID G AND BAMBI A 1517 BURLINGAME DRIVE ROCKWALL, TX 75087

BARNHILL ALEXANDER & SHAWN FAZEKAS 1520 ASHBOURNE DRIVE ROCKWALL, TX 75087

FISCHER PAUL A & JOY A TRUSTEES FISCHER FAMILY TRUST 1520 COASTAL DR ROCKWALL, TX 75087

OLGIN SHANNON D AND MARK 1522 BURLINGAME DRIVE ROCKWALL, TX 75087

> WILLS DALANA JEANE 1525 ASHBOURNE DR ROCKWALL, TX 75087

> RESIDENT 1530 AVONLEA DR ROCKWALL, TX 75087

PRIMROSE ANTHONY LEON & TAMMY ELAINE 1530 ASHBOURNE DR ROCKWALL, TX 75087 RESIDENT 1510 AVONLEA DR ROCKWALL, TX 75087

DILLARD ANDY C 1510 CHAMPIONS DR ROCKWALL, TX 75087

TOWNES KEVIN AND JAN 1511 COASTAL DRIVE ROCKWALL, TX 75087

FISHER STEVEN TROY & DONNA C 1515 PLUMMER DR ROCKWALL, TX 75087

> RESIDENT 1520 MEADOWS CIR ROCKWALL, TX 75087

RAY RHONDA G & TOMMY L 1520 CHAMPIONS DR ROCKWALL, TX 75087

MCGUIRE PATRICK A AND JOANN L 1521 BURLINGAME DR ROCKWALL, TX 75087

JOHNSON TODD CHRISTIAN & NOEL DENISE SAUL 1524 BAY VALLEY CIRCLE HEATH, TX 75032

> RAIBOURN JAMES C 1529 TELEGRAPH DRIVE ROCKWALL, TX 75087

HART CHARLETTE RENE AND RONZE HART 1530 CHAMPIONS DR ROCKWALL, TX 75087

MARES RODOLFO AND ALICIA CEDENO 1518 BURLINGAME DRIVE ROCKWALL, TX 75087

MCCORMICK GENEVIEVE M

1509 BURLINGAME DRIVE

ROCKWALL, TX 75087

MILSTEAD AMY O AND MATTHEW C

1510 BURLINGAME DRIVE

ROCKWALL, TX 75087

WINKLER JIMMY B & MARY A

1510 FAIRLAKES POINTE DR

ROCKWALL, TX 75087

RESIDENT

1515 AVONLEA DR

ROCKWALL, TX 75087

COPENHAVER CRYSTALINE AMBER & GARY RICHARD 1520 AVONLEA DR ROCKWALL, TX 75087

> PERKINS MAC H & SHIRLEY A 1520 FAIRLAKES POINTE DR ROCKWALL, TX 75087

RESIDENT 1523 TELEGRAPH DR ROCKWALL, TX 75087

WILLIAMS RICHARD D III AND CAITLYN M 1525 TELEGRAPH DRIVE ROCKWALL, TX 75087

Page 87 of 510

BOUCHER RICHARD K & OLYMPIA T 1530 COASTAL DRIVE ROCKWALL, TX 75087

> RIVERA ROGELIO JR 1531 COASTAL DR ROCKWALL, TX 75087

BOERNER DANIEL AND KELSEY 1537 TELEGRAPH DRIVE ROCKWALL, TX 75087

MINNISH JAMES E AND ROXANNE W 1540 CHAMPIONS DR ROCKWALL, TX 75087

> PIERATT ALAN & MELODY 1540 MEADOWS CIR ROCKWALL, TX 75087

HAMBLIN ADRIENNE AND KEVIN 1545 ASHBOURNE DR ROCKWALL, TX 75087

REYES JULIO C & CECILIA F 1550 AVONLEA DRIVE ROCKWALL, TX 75087

CANNAVO GENE GARY 1550 FAIRLAKES POINTE DR ROCKWALL, TX 75087

DARE BENJAMIN R & KATHERINE L 1551 COASTAL DRIVE ROCKWALL, TX 75087

> CLEM DONALD & MINDY 1555 FAIRLAKES CT ROCKWALL, TX 75087

CAVIN KYLE ANDREW & KELLEY LYNN 1530 FAIRLAKES POINTE DRIVE ROCKWALL, TX 75087

> CONFIDENTIAL 1533 TELEGRAPH DRIVE ROCKWALL, TX 75087

SMITH MICHAEL L & AMY BURNETT CAROL & JOHN 1540 ASHBOURNE DR ROCKWALL, TX 75087

KARDA BRUCE AND DONNA 1540 COASTAL DR ROCKWALL, TX 75087

WRIGHT ANTHONY AND CLAUDIA N 1541 COASTAL DR ROCKWALL, TX 75087

GRAND HOMES 2014 LP 15455 DALLAS PARKWAY SUITE 1000

> ANGUISH ROBERT H ET UX 1550 CHAMPIONS DR ROCKWALL, TX 75087

CHAFFIN DAVID AND JOANN 1550 MEADOWS CIR ROCKWALL, TX 75087

PULATIE EARL JAMES JR 1554 CHAMPIONS CT ROCKWALL, TX 75087

RESIDENT 1560 MEADOWS CIR ROCKWALL, TX 75087 TERRY MARGARET JOAN 1530 MEADOWS CIR ROCKWALL, TX 75087

NUNEZ MARIO 1535 ASHBOURNE DR ROCKWALL, TX 75087

FERGUSON KENNETH R & CHEREE L 1540 AVONLEA DR ROCKWALL, TX 75087

TAYLOR COLEMAN DAVID & SARA DIANE 1540 FAIRLAKES POINTE DR ROCKWALL, TX 75087

> WALLE VANESSA AND MERA 1541 TELEGRAPH DRIVE ROCKWALL, TX 75087

> > BARTON BRIAN 1550 ASHBOURNE DR ROCKWALL, TX 75087

BURTON THOMAS G AND PEGGY W 1550 COASTAL DR ROCKWALL, TX 75087

> ROLLINS ROBBY AND JAMI 1550 WATER WAY COURT ROCKWALL, TX 75087

DANAHY KATHLEEN & JOHN M 1555 CHAMPIONS CT ROCKWALL, TX 75087

2018 R M LOVETT REVOCABLE TRUST RANDALL JAY LOVETT AND MELANIE NICHOLE LOVETT- TRUSTEES 1560 CHAMPIONS DRIVE ROCKWALL, TX 75087 COLTON DUDLEY TEEPELL AND KAREN SUE 1560 COASTAL DR ROCKWALL, TX 75087

> BARTHOLD FRED L 1561 COASTAL DRIVE ROCKWALL, TX 75087

CANTRELL RICHARD D & CYNTHIA P 1565 CHAMPIONS COURT ROCKWALL, TX 75087

> GONZALEZ EDUARDO H 1570 CHAMPIONS DRIVE ROCKWALL, TX 75087

LEEK LEONARD R 1570 FAIRLAKES CT ROCKWALL, TX 75087

WESTMORELAND SHELLEY 1570 WATER WAY CT ROCKWALL, TX 75087

SMITH AMY DIANE & ANTHONY DAVID 1574 CHAMPIONS CT ROCKWALL, TX 75087

> LAMBRETH CHARLES & SUSAN 1575 FAIRVIEW DR ROCKWALL, TX 75087

BASSILI ANTHONY AND MELANIE 1580 COASTAL DRIVE ROCKWALL, TX 75087

RAPP ANDREW AND WHITNEY 1581 COASTAL DRIVE ROCKWALL, TX 75087 ACHENBACH WILLIAM M & REBECCA A 1560 FAIRLAKES POINTE DR ROCKWALL, TX 75087

> LINTER PAUL R & LORETTA M LINTER 1561 WATER WAY CT ROCKWALL, TX 75087

VANARSDALL EDNA MAE 1565 CHAMPIONS CT ROCKWALL, TX 75087

CADDELL LYLE AND CATHERINE 1570 COASTAL DRIVE ROCKWALL, TX 75087

GRUBBS DAVID F JR & SHANNON 1570 FAIRLAKES POINTE DR ROCKWALL, TX 75087

> ALHUSSEINI MAZEN 1571 COASTAL DRIVE ROCKWALL, TX 75087

CARROLL JUDY AND RICHARD 1575 CHAMPIONS COURT ROCKWALL, TX 75087

RESIDENT 1580 FAIRLAKES POINTE DR ROCKWALL, TX 75087

> JONES KEVIN AND JILL 1580 FAIRVIEW DR ROCKWALL, TX 75087

GROOP GARY A & CINDY 1581 WATER WAY CT ROCKWALL, TX 75087 TACAZON MARK 1560 WATER WAY COURT ROCKWALL, TX 75087

TORRES RICHARD R 1564 CHAMPIONS CT ROCKWALL, TX 75087

LANG WILLIAM J & JILL A 1565 FAIRVIEW DR ROCKWALL, TX 75087

LEEK PATRICIA A & LEONARD 1570 FAIRLAKES CT ROCKWALL, TX 75087

WEIR ROBERT & MELANIE 1570 FAIRVIEW DR ROCKWALL, TX 75087

GLUCK STEFAN & ELIZABETH ASHLEY 1571 WATER WAY CT ROCKWALL, TX 75087

COGGINS MICHAEL AND BRITTAIN 1575 FAIRLAKES COURT ROCKWALL, TX 75087

> CLAGGETT STEVEN B 1580 CHAMPIONS DRIVE ROCKWALL, TX 75087

REID MICHAEL E & SUZANNE 1580 WATER WAY CT ROCKWALL, TX 75087

VICTOR B MILLER AND SUSAN D MILLER 2017 REVOCABLE TRUST 15815 INDIAN VALLEY RD JAMAL, CA 91935

Page 89 of 510

KENNETH J FOLEY AND MARGARET S FOLEY FAMILY TRUST KENNETH J AND MARGARET S FOLEY- TRUSTEES 1584 CHAMPIONS COURT ROCKWALL, TX 75087

BAUER DONALD G AND DEE ANN 1585 FAIRLAKES POINTE DR ROCKWALL, TX 75087 FISHER CHARLES H & DONNA M 1585 FAIRVIEW DR ROCKWALL, TX 75087

SWITZER KEVIN & NICOLE 1590 CHAMPIONS DR ROCKWALL, TX 75087 BURKE MARK P 1590 COASTAL DR ROCKWALL, TX 75087 BARFIELD JOHN E & RACHEL M 1590 WATER WAY CT ROCKWALL, TX 75087 VONDERHOYA SALLY 1600 CHAMPIONS DR ROCKWALL, TX 75087

KALASH JAMES AND SUSAN 1600 FAIRVIEW DR ROCKWALL, TX 75087

PATTERSON BRANDON E AND JASMINE 1601 COASTAL DRIVE ROCKWALL, TX 75087

> ELAM BRAD S & KATHLEEN A 1605 FAIRVIEW DRIVE ROCKWALL, TX 75087

NORMAN GREGORY 1610 ASHBOURNE DRIVE ROCKWALL, TX 75087

THURLKILL BILLY RAY II AND MARIE KAY 1610 FAIRLAKES POINT DR ROCKWALL, TX 75087

> LUKOWSKY DENISE DANIELLE 1610 WATER WAY CT ROCKWALL, TX 75087

ROBERTS KYLE L & SUNDEE L 1615 CRESTHILL DR ROCKWALL, TX 75087

ELKINS MATTHEW AND KATHARINE 1620 ASHBOURNE DRIVE ROCKWALL, TX 75087

STANESIC FRANK L AND CHRISTINE Z 1620 COASTAL DR ROCKWALL, TX 75087 DUREN MATTHEW L AND JENNIFER RENEE 1600 COASTAL DR ROCKWALL, TX 75087

GLOSSUP VERNON R AND MARY ANNE 1600 PLUMMER DR ROCKWALL, TX 75087

> BOMKAMP TONYA ANN 1605 ASHBOURNE DR ROCKWALL, TX 75087

PUCKETT MARY 1605 PLUMMER DR ROCKWALL, TX 75087

MARTINEZ JOHN C & TONNIE 1610 CHAMPIONS DR ROCKWALL, TX 75087

> BOGGS JOHN S 1610 PLUMMER DR ROCKWALL, TX 75087

SIVATHARMAN NATHAN & GOWRY 1611 COASTAL DR ROCKWALL, TX 75087

SCOTT JAMES DAVID & JOLAINE MARIE 1615 FAIRLAKES POINT DR ROCKWALL, TX 75087

> SARPONG JOSEPH F 1620 AVONLEA DRIVE ROCKWALL, TX 75087

STROHMEYER NANCY & JAMES 1620 FAIRLAKES POINTE DR ROCKWALL, TX 75087 NELSON MICHAEL S AND SUSAN B 1600 FAIRLAKES CT ROCKWALL, TX 75087

> ALLEN CLAUDIS 1600 WATER WAY CT ROCKWALL, TX 75087

EVAN E COCHRANE IRREVOCABLE TRUST PATRICIA L COCHRANE TRUSTEE 1605 FAIRLAKES COURT ROCKWALL, TX 75087

> STANLEY SHIRLEY AND KEVIN 1605 SHORES BLVD ROCKWALL, TX 75087

MORELAN RICHARD P & SANDRA L 1610 COASTAL DRIVE ROCKWALL, TX 75087

PRITCHARD DONNA CULLINS 1610 SHORES BLVD ROCKWALL, TX 75087

> RESIDENT 1615 SHORES BLVD ROCKWALL, TX 75087

WATKINS JAMES C JR & LYDIA 1615 PLUMMER DR ROCKWALL, TX 75087

HESLER ROBERT L & LYNN B 1620 CHAMPIONS DR ROCKWALL, TX 75087

> FULMER BETTY L 1620 PLUMMER DR ROCKWALL, TX 75087

LAWS DON MICHAEL 1620 SHORES BLVD ROCKWALL, TX 75087

SPARKS M JANE 1625 ASHBOURNE DR ROCKWALL, TX 75087

GROARK MICHAEL H & CONSTANCE M 1625 PLUMMER DR ROCKWALL, TX 75087

MELINDA STARKEY ODOM REVOCABLE TRUST MELINDA STARKEY ODOM- TRUSTEE 1630 AVONLEA DRIVE ROCKWALL, TX 75087

> SHULMAN STEVEN MARC AND VICTORIA OLIVE DREW 1630 SHORES BLVD ROCKWALL, TX 75087

SOLOMON HAROLD E & SANDRA S 1635 SHORES BLVD ROCKWALL, TX 75087

BARNETT AARON AND KATESSA 1640 PLUMMER DR ROCKWALL, TX 75087

BIRKHOLZ LYNELLE KAYE HILL-1645 PLUMMER DRIVE ROCKWALL, TX 75087

HAGENY MARY & MATTHEW 1650 PLUMMER DR ROCKWALL, TX 75087

FOSTER DAVID L AND VICKI H 1655 CRESTHILL DRIVE ROCKWALL, TX 75087 RHODES TERRY E 1620 WATER WAY CT ROCKWALL, TX 75087

HONEYCUTT CLINTON R & DAWN C 1625 CRESTHILL DR ROCKWALL, TX 75087

MILLER RYAN ROGER WILLIAM 1625 SHORES BLVD ROCKWALL, TX 75087

IRIS BELK SMITH REVOCABLE TRUST IRIS BELK SMITH- TRUSTEE 1630 COASTAL DRIVE ROCKWALL, TX 75087

> BARBAY TERRY & ZELENA 1635 CRESTHILL DR ROCKWALL, TX 75087

KENNEDY JUAN AND ANDREA 1640 ASHBOURNE DRIVE ROCKWALL, TX 75087

> RESIDENT 1645 CRESTHILL DR ROCKWALL, TX 75087

BAUGHIER BARRY G & STEPHANIE L 1645 SHORES BLVD ROCKWALL, TX 75087

> RESIDENT 1655 SHORES BLVD ROCKWALL, TX 75087

HUGHES DAVID H AND BRENDA SUE FIELD 1655 PLUMMER DRIVE ROCKWALL, TX 75087 MCGARY DONALD 1621 COASTAL DRIVE ROCKWALL, TX 75032

CROOM FORREST D & KAREN M 1625 FAIRLAKES POINTE DRIVE ROCKWALL, TX 75087

> RESIDENT 1630 ASHBOURNE DR ROCKWALL, TX 75087

MORGAN CHAD AND NICOLE 1630 PLUMMER DRIVE ROCKWALL, TX 75087

WOFFORD REVOCABLE LIVING TRUST JOHN WILLIAM WOFFORD AND LINDA SUE WOFFORD TRUSTEES 1635 PLUMMER DRIVE ROCKWALL, TX 75087

> MIAN JASMINE AND SAMI 1640 COASTAL DRIVE ROCKWALL, TX 75087

JAHNER ERIC 1645 ASHBOURNE ROCKWALL, TX 75087

HERB LOUIS L & MICHELE R THE LOUIS L HERB & MICHELE R HERB REVOCABLE LIVING TRUST 1650 ASHBOURNE DRIVE ROCKWALL, TX 75087

> CONFIDENTIAL 1655 ASHBOURNE DR ROCKWALL, TX 75087

COOK RUSSELL E & AMANDA L 1660 ASHBOURNE DR ROCKWALL, TX 75087 ANDERSON DONALD S & LINDA T 1660 PLUMMER DR ROCKWALL, TX 75087

> MIXON JAMES 1665 PLUMMER DR ROCKWALL, TX 75087

KOLLEHNER STEVEN AND AMY 1670 LAKE BROOK CIR ROCKWALL, TX 75087

SEED DANIEL B & BARBARA A 1670 PLUMMER DR ROCKWALL, TX 75087

HUDGENS GERALD FRANK & ROCHELLE EAVONNE 1675 AVONLEA DRIVE ROCKWALL, TX 75087

> COLWELL DAVID 1675 PLUMMER DRIVE ROCKWALL, TX 75087

GARRETT DAVID W & JULIE L 1680 LAKE BROOK CIR ROCKWALL, TX 75087

> RESIDENT 1685 CRESTHILL DR ROCKWALL, TX 75087

PRODAHL DALE A & KAREN S 1685 PLUMMER DR ROCKWALL, TX 75087

> FORINASH JONATHAN 1690 LAKE BROOK CR ROCKWALL, TX 75087

GRESHAM BRENT & MELINDA 1665 ASHBOURNE DR ROCKWALL, TX 75087

WALL DOUGLAS G AND DEANA C WALL 1665 SHORES BLVD ROCKWALL, TX 75087

ELY JAMES 1670 PARK VIEW DR ROCKWALL, TX 75087

WEST JIMMIE C AND CAROLYN O 16710 TELGE ROAD CYPRESS, TX 77429

> PYLE JERRY W & JUDY K 1675 CRESTHILL DR ROCKWALL, TX 75087

CECIL WILLIAM R ETUX 1675 SHORES BLVD ROCKWALL, TX 75087

CATLETT JAMES W & PATRICIA A TRUSTEES JAMES W & PATRICIA A CATLETT REV LIVING TRUST 1680 PARK VIEW DR ROCKWALL, TX 75087

EFENEY W MICHAEL JR & AMY LYNN 1685 LAKE BROOK CIR ROCKWALL, TX 75087

> KING CLYDE A & VICKIE 1685 SHORES BLVD ROCKWALL, TX 75087

EDWARDS DENISE 1690 LAKE FOREST DR ROCKWALL, TX 75087 VRANA CAITLIN & ALEXANDER 1665 CRESTHILL DRIVE ROCKWALL, TX 75087

> RESIDENT 1670 ASHBOURNE DR ROCKWALL, TX 75087

SEED DANIEL BRUCE & BARBARA A 1670 PLUMMER ROCKWALL, TX 75087

> KING JENNIFER 1675 ASHBOURNE DR. ROCKWALL, TX 75087

RIGGINS JOSH DAVID AND MEGHAN HARRIS 1675 LAKE BROOK CIRCLE ROCKWALL, TX 75087

BURNS JOE W & DEBORAH 1680 ASHBOURNE DR ROCKWALL, TX 75087

HUYNH SANG T 1680 PLUMMER DRIVE ROCKWALL, TX 75087

PRODAHL DALE AND KAREN 1685 PLUMMER DR ROCKWALL, TX 75087

CHEEK CHARLES M & JUNE M 1690 ASHBOURNE DRIVE ROCKWALL, TX 75087

> BARTON ALLEN J SR & STANA WHITE BARTON 1690 PLUMMER DR ROCKWALL, TX 75087

RESIDENT 1695 LAKE BROOK CIR ROCKWALL, TX 75087 SHARTZER LEVI GENE & LAUREN NICHOLE 1695 LAKE FOREST DR ROCKWALL, TX 75087 PARR JACOB AND ANGELA 1695 PLUMMER DRIVE ROCKWALL, TX 75087

RESIDENT 1700 CRESTHILL DR ROCKWALL, TX 75087

BOYNE DAVID ROBERT & DEBORAH K 1700 LAKE BROOK CIR ROCKWALL, TX 75087

MANCUSO TYLER J & TAMMY B 1705 LAKE FOREST DR ROCKWALL, TX 75087

> RESIDENT 1709 PLUMMER DR ROCKWALL, TX 75087

HEATHINGTON ERNESTINE 1710 CRESTHILL DR ROCKWALL, TX 75087

PIPES CAMERON S AND STEPHANIE P DUTY 1715 CRESTHILL DRIVE ROCKWALL, TX 75087

JONES GARY 1717 PLUMMER DR ROCKWALL, TX 75087

MCCUTCHEON JOHN C AND MYCHEL L MACINNIS 1720 PLUMMER DR ROCKWALL, TX 75087

JARCY EVAN 1725 LAKE FOREST DRIVE ROCKWALL, TX 75087 RESIDENT 1700 PLUMMER DR ROCKWALL, TX 75087

DEMOVILLE TREY & SARAH 1700 LAKE FOREST DR ROCKWALL, TX 75087

LEE KENNETH M AND TERRI LEE 1705 PLUMMER DR ROCKWALL, TX 75087

> RESIDENT 1710 ASHBOURNE DR ROCKWALL, TX 75087

DEARING JAMES AND KANESHA 1710 LAKE FOREST DR ROCKWALL, TX 75087

2019-1 IH BORROWER LP 1717 MAIN SST SUITE 2000 DALLAS, TX 75201

WHIPPLE JOHN & COLLEEN 1720 CRESTHILL DR ROCKWALL, TX 75087

HOLDMAN KRISTOPHER D AND SARAH A 1721 PLUMMER DRIVE ROCKWALL, TX 75087

BAUCHMAN MICHAEL & JEANETTE 1725 PLUMMER DR ROCKWALL, TX 75087 SOWARDS DAVID E & EDNA M 1700 ASHBOURNE DRIVE ROCKWALL, TX 75087

> RESIDENT 1705 CRESTHILL DR ROCKWALL, TX 75087

ZHU JIA & JIANXIONG DONG 1706 MAGNOLIA CIRCLE PLEASANTON, CA 94566

> RESIDENT 1710 PLUMMER DR ROCKWALL, TX 75087

LAWSHE G MICHAEL & SARAH E 1713 PLUMMER DR ROCKWALL, TX 75087

CSH PROPERTY ONE LLC 1717 MAIN STREET SUITE 2000 DALLAS, TX 75201

PRISOCK ANGELA RENEE 1720 LAKE FOREST DRIVE ROCKWALL, TX 75087

HERNANDEZ IGNACIO AND ELVIA 1725 CRESTHILL DR ROCKWALL, TX 75087

> RESIDENT 1729 PLUMMER DR ROCKWALL, TX 75087

> > Page 94 of 510

LOE REVOCABLE TRUST STEVEN LOE AND KIMBERLEY LOE- TRUSTEES 173 BLACK POWDER CIRCLE FOLSOM, CA 95630

JEFFRESS TIMOTHY W & MICHELLE L 1730 PLUMMER DR ROCKWALL, TX 75087

> RESIDENT 1735 PLUMMER DR ROCKWALL, TX 75087

CLARK CHARLES L & SANDRA J TRUSTEES CHARLES L & SANDRA J CLARK FAMILY TRUST 1739 MORLEY STREET SIMI VALLEY, CA 93065

ODOM STEVEN WILLIAM AND AMPARO 1740 PLUMMER DR ROCKWALL, TX 75087

> MARTIN DONALD 1745 LAKE FOREST DRIVE ROCKWALL, TX 75087

WILLIAMSON MICHAEL R & NANCY S 1750 LAKE FOREST DR ROCKWALL, TX 75087

FAWCETT BRIAN P & THERESA E 1755 PLUMMER DRIVE ROCKWALL, TX 75087

MINO MADISON AND ADRIANA 1760 PLUMMER DRIVE ROCKWALL, TX 75087

BAAS DENNIS R & MITZI K 1765 LAKE FOREST DR ROCKWALL, TX 75087 RESIDENT 1730 CRESTHILL DR ROCKWALL, TX 75087

STARK ROBERT JR & KIMBERLY A 1730 WIND HILL RD ROCKWALL, TX 75087

TETLEY GEOFFREY & PAULA SCRUBBS TETLEY 1735 CRESTHILL DR ROCKWALL, TX 75087

> RESIDENT 1740 CRESTHILL DR ROCKWALL, TX 75087

FONTENOT JORDAN L AND ALISON R 1740 WIND HILL ROAD ROCKWALL, TX 75087

WEGHORST ALLAN & NANETTE 1745 PLUMMER DR ROCKWALL, TX 75087

CRAFT REID L AND ELIZABETH A WADE 1750 PLUMMER DR ROCKWALL, TX 75087

> SOUTH KIMBERLY GAIL 1760 CRESTHILL DRIVE ROCKWALL, TX 75087

DOLLINS JUSTIN RYAN AND LISA NOEL 1760 WIND HILL ROAD ROCKWALL, TX 75087

> CORDELL JOSEPH AND APRIL 1765 PLUMMER DR ROCKWALL, TX 75087

KIM SEONG CHEOL & HEE SOOK 1730 LAKE FOREST DR ROCKWALL, TX 75087

> HILL MICHAEL G ETUX 1733 PLUMMER DR ROCKWALL, TX 75087

MARSHALL JOHN & HEATHER 1735 LAKE FOREST DR ROCKWALL, TX 75087

ULAND HARRY E & JERI M 1740 LAKE FOREST DR ROCKWALL, TX 75087

RESIDENT 1745 CRESTHILL DR ROCKWALL, TX 75087

CONFIDENTIAL 1750 CRESTHILL DR ROCKWALL, TX 75087

RESIDENT 1755 CRESTHILL DR ROCKWALL, TX 75087

FOSTER MARTHA K REVOCABLE TRUST 1760 LAKE FOREST DR ROCKWALL, TX 75087

REASOR BRYAN E & KIMBERLY 1765 CRESTHILL DR ROCKWALL, TX 75087

> ATHEY PATSY R 1770 PLUMMER DRIVE ROCKWALL, TX 75087

CUTLER STEVEN R 1770 WIND HILL RD ROCKWALL, TX 75087

RESIDENT 1780 WIND HILL RD ROCKWALL, TX 75087

KING CLIFTON C & ROBBI LINN 1790 WIND HILL RD ROCKWALL, TX 75087

> RESIDENT 1801 ISLE ROYALE DR ROCKWALL, TX 75087

PALLONE JOSEPH & MONIKA 1805 WIND HILL RD ROCKWALL, TX 75087

DEHART KEVIN D & LEE ANN 1811 LYNCH CT ROCKWALL, TX 75087

PERKINS STEVEN M & LISA M 1815 WIND HILL RD ROCKWALL, TX 75087

GIBSON JASON D AND LEILA D 1820 HIDDEN HILLS ROCKWALL, TX 75087

LYNCH JOSEPH P & CONSTANCE J 1821 LYNCH CT ROCKWALL, TX 75087

KOOB F PAUL & CAROLE A 1825 WIND HILL RD ROCKWALL, TX 75087 WHITE BONNIE SUE 1775 LAKE FOREST DRIVE ROCKWALL, TX 75087

WEIGAND THOMAS MATTHEW AND JOANNA 1780 LAKE FOREST ROCKWALL, TX 75087

> RESIDENT 1800 LYNCH CT ROCKWALL, TX 75087

STEPHENS BRIAN SCOTT & MARGARET JOSEPHINE 1801 LYNCH COURT ROCKWALL, TX 75087

> METCALF-KELLY KEVIN P 1810 WIND HILL RD ROCKWALL, TX 75087

ULSRUD TAREN A & JASON ULSRUD 1811 RANDOM OAKS DR ROCKWALL, TX 75087

> HUGHES COLE 1817 RANDOM OAKS DR ROCKWALL, TX 75087

BROWN CHARLES W & AMBERLY A 1820 WINDHILL RD ROCKWALL, TX 75087

> WALLACE DUANE & PAULA 1822 EMERALD BAY DR ROCKWALL, TX 75087

HUA ALEXANDER AND THU THUY 1829 HAINESWORTH DR ROCKWALL, TX 75087 COLLIER DARBY AND CASEY JAMES COLLIER 1775 PLUMMER DRIVE ROCKWALL, TX 75087

DYE KATIE 1780 PLUMMER DR ROCKWALL, TX 75087

KULA THOMAS W & JEANNETTE G 1800 WIND HILL RD ROCKWALL, TX 75087

> WRIGHT MELINDA M 1805 RANDOM OAKS DR ROCKWALL, TX 75087

RESIDENT 1811 ISLE ROYALE DR ROCKWALL, TX 75087

SONNEN GREGORY & ANNETTE 1814 EMERALD BAY DR ROCKWALL, TX 75087

> RESIDENT 1820 LYNCH CT ROCKWALL, TX 75087

BROWNING JAMES O & JAN RAMEY BROWNING REVOCABLE TRUST JAMES O & JAN R BROWNING TRUSTEES 1821 ISLE ROYALE DRIVE ROCKWALL, TX 75087

> NICHOLS MONTE C & SHERRI E 1823 RANDOM OAKS DR ROCKWALL, TX 75087

FOSNIGHT PETER AND MELISSA 1829 RANDOM OAKS DRIVE ROCKWALL, TX 75087 NEUGENT MEREDITH & ANNE 1830 EMERALD BAY DR ROCKWALL, TX 75087

> PERSER JOHN R ETUX 1830 WIND HILL RD ROCKWALL, TX 75087

AVENETTI QUINT D & BRENDA 1831 LYNCH CT ROCKWALL, TX 75087

BOBACK STEPHEN P & DONNA A 1835 RANDOM OAKS DR ROCKWALL, TX 75087

MONTGOMERY BARRY A AND MARY R 1838 OAK BEND DR ROCKWALL, TX 75087

> RESIDENT 1840 WIND HILL RD ROCKWALL, TX 75087

OWENS MARLENE SANDERS 1840 HIDDEN HILLS ROCKWALL, TX 75087

MULLET STEPHEN PAUL 1844 OAK BEND DR ROCKWALL, TX 75087

LAMBERT THOMAS & JULIE 1847 RANDOM OAKS DR ROCKWALL, TX 75087

PENCE RICHARD G & SHELLEY R 1850 LA GRANDE DR ROCKWALL, TX 75087 KLEIN MAX E JR & GLENDA M 1830 HIDDEN HLS ROCKWALL, TX 75087

RESIDENT 1831 HAINSWORTH DR ROCKWALL, TX 75087

RESIDENT 1833 HAINSWORTH DR ROCKWALL, TX 75087

OSTROWSKI JOHN J SR & VITA M 1835 WIND HILL RD ROCKWALL, TX 75087

NARRAVULA SUNDEEP AND VENKATA N CHINTALA 18380 CLEMSON AVE SARATOGA, CA 95070

GARCIA MANUEL DE JESUS AND MONICA J 1840 CLUBVIEW DRIVE ROCKWALL, TX 75087

> KUNHARDT CARL J & JULIA E 1841 ISLE ROYAL DRIVE ROCKWALL, TX 75087

COX RAEUL G JR & SUSAN 1845 HIDDEN HLS ROCKWALL, TX 75087

HUNDLEY TERRY G & SHERRIE M 1850 CRESTLAKE DR ROCKWALL, TX 75087

GREEN CHRISTOPHER AND JULIE 1850 OAK BEND DRIVE ROCKWALL, TX 75087 SLOAN CHRISTOPHER A & MISTI D 1830 OAK BEND DRIVE ROCKWALL, TX 75087

TAYLOR DAVID C AND HEATHER 1831 ISLE ROYALE DR ROCKWALL, TX 75087

LAABS MICHAEL AND HAYLEY 1835 HIDDEN HILL ROCKWALL, TX 75087

HATCHER BLAYNE AND KRISTEN 1838 EMERALD BAY DR ROCKWALL, TX 75087

> RESIDENT 1839 OAK BEND DR ROCKWALL, TX 75087

IVEY CRAIG & NICOLE 1840 CRESTLAKE DR ROCKWALL, TX 75087

HUSTON BRIAN AND SUSAN 1841 RANDOM OAKS DRIVE ROCKWALL, TX 75087

RAKOW DONALD E JR & RHONDA 1845 OAK BEND DR ROCKWALL, TX 75087

BYROM ROBERT M & JANET R 1850 HIDDEN HLS ROCKWALL, TX 75087

FKH SFR PROPCO B-HLD, LP C/O FIRST KEY HOMES LLC 1850 PARKWAY PLACE SUITE 900 MARIETTA, GA 30067 FKH SFR PROPCO A LP 1850 PARKWAY PLACE SUITE 900 MARIETTA, GA 30067 SUNDERSON JOHN MAURICE JR & GWENDOLYN B 1850 WIND HILL RD ROCKWALL, TX 75087

COWDEN DIANE S 1853 RANDOM OAKS DR ROCKWALL, TX 75087

TOKUZ MAHMUT & BARBARA LYNN 1855 WIND HILL RD ROCKWALL, TX 75087

BARTLEY JOSHUA AND ASHLEY 1859 RANDOM OAKS DR ROCKWALL, TX 75087

> KAMINSKI STEVEN J & LORRAINE F KAMINSKI 1860 CRESTLAKE DR ROCKWALL, TX 75087

RESIDENT 1862 OAK BEND DR ROCKWALL, TX 75087

WHITE TRACY ALANE 1865 HILLCROFT DR ROCKWALL, TX 75087

MAPENGO DERECK B AND TERI 1868 OAK BEND DRIVE ROCKWALL, TX 75087

WHITAKER BARBARA A AND WADE H 1870 CRESTLAKE DR ROCKWALL, TX 75087

> ASBILL PAULA L 1871 RANDOM OAKS DR ROCKWALL, TX 75087

FOWLER JEREMEY & DALAIH 1855 CRESTLAKE DR ROCKWALL, TX 78087

REDMOND BRIAN AND NICOLE 1856 OAK BEND DR ROCKWALL, TX 75087

MOORE HEATHER & STEVEN 1859 RANDOM OAKS DRIVE ROCKWALL, TX 75087

WIEDEMANN MATTHEW 1860 LA GRANDE DRIVE ROCKWALL, TX 75087

GARCIA RACHELLE N 1863 OAK BEND DR ROCKWALL, TX 75087

SMITH PATRICK R & KIMBERLY 1865 RANDOM OAKS DR ROCKWALL, TX 75087

> RESIDENT 1869 OAK BEND DR ROCKWALL, TX 75087

MIZE JAMES M AND JULIE K 1870 HILLCROFT DRIVE ROCKWALL, TX 75087

RESIDENT 1875 CRESTLAKE DR ROCKWALL, TX 75087 PECORARO LUIGI AND JULIE 1851 OAK BEND DRIVE ROCKWALL, TX 75087

BARNETT JOSEPH R & LADONNA K 1855 HIDDEN HLS ROCKWALL, TX 75087

LOPEZ CECILIA LIZETH MENDEZ 1857 OAK BEND DR ROCKWALL, TX 75087

> ELY MINNIE E 1860 CLUBVIEW DR ROCKWALL, TX 75087

DOBIYANSKI JOHN WILLIAM & DORIS MAILLOUX 1860 WIND HILL RD ROCKWALL, TX 75087

> KAMINSKI CHERYL L 1865 CRESTLAKE DR ROCKWALL, TX 75087

NIKKARI MELISSA R 1865 WIND HILL ROAD ROCKWALL, TX 75087

GEGENHEIMER MARLENE 1870 CLUBVIEW DRIVE ROCKWALL, TX 75087

FERGUSON TRAVIS & MELISSA 1870 WIND HILL CIR ROCKWALL, TX 75087

> RESIDENT 1875 OAK BEND DR ROCKWALL, TX 75087

HERVEY CLAY AND ANNIE 1876 OAK BEND DRIVE ROCKWALL, TX 75087

HILL CHRISTOPHER AND SHELLEY 1880 WIND HILL CIRCLE ROCKWALL, TX 75087

> FOSTER MARCIA M 1885 CRESTLAKE DRIVE ROCKWALL, TX 75087

TURNER FAMILY TRUST GARY & DANA TURNER CO-TRUSTEES 1890 CLUBVIEW DR ROCKWALL, TX 75087

> STONE WARREN C 1890 WIND HILL CIR ROCKWALL, TX 75087

BUNCH HAROLD GARY & LAUREN ANN 1895 HILLCROFT DRIVE ROCKWALL, TX 75087

STRICKER MICHAEL CLAY & CYNTHIA JAYNELL 1900 CRESTLAKE DRIVE ROCKWALL, TX 75087

> WANDREY DANIEL E 1900 WIND HILL CIRCLE ROCKWALL, TX 75087

> BAILEY MANA COX AND LINDA LOVVORN 1905 CLUBVIEW DR ROCKWALL, TX 75087

MERTENS ANDREW J & TIFFANY R 1905 HILLCROFT DR ROCKWALL, TX 75087 CONFIDENTIAL 1877 RANDOM OAKS DR ROCKWALL, TX 75087

STEPHENS KENNETH & HOLLY 1885 CLUBVIEW DR ROCKWALL, TX 75087

> NASUFI ZIKRI & TEUTA 1885 HILLCROFT DR ROCKWALL, TX 75087

SANTANA ALBERTO J 1890 CRESTLAKE DRIVE ROCKWALL, TX 75087

RESIDENT 1895 CRESTLAKE DR ROCKWALL, TX 75087

ROJAS PEDRO & SANDRA 1900 CLUB LAKE CIR ROCKWALL, TX 75087

LOCKETTE RAGAN FRANKLIN AND DONNA ANN

1900 HILLCROFT DRIVE

ROCKWALL, TX 75087

HOPKINS GARY L & GRETCHEN C 1880 CRESTLAKE DR ROCKWALL, TX 75087

STEWART NATHAN A & BRITTANY T, TRUSTEES OF NATHAN & BRITTANY STEWART LIVING TRUST 1885 CREEKSIDE DRIVE ROCKWALL, TX 75087

> I&G SFR II BORROWER LLC 1887 WHITNEY MESA DRIVE #3380 HENDERSON, NV 89014

> > BILLUPS RYAN & REBECCA 1890 HILLCROFT DRIVE ROCKWALL, TX 75087

RHYNER KENNETH R & VALERIE L 1895 CREEKSIDE DR ROCKWALL, TX 75087

LOWHORN JEREMIAH AND BROOKE 1900 CREEKSIDE DRIVE ROCKWALL, TX 75087

GODFREY CHRISTIAN & MONICA M SAWAYA 1900 MONT CASCADES DR ROCKWALL, TX 75087

RESIDENT 1905 HIDDEN VALLEY ROCKWALL, TX 75087

TURLEY NANCY C AND GEORGE D 1905 CREEKSIDE DR ROCKWALL, TX 75087

LEAHY STEVEN AND JENNIFER 1905 MURIFIELD AVE ROCKWALL, TX 75087 LOWKE LYNDIA CAROL 1905 CLUB LAKE CIR ROCKWALL, TX 75087

NEKUYI FARZAD AND BEHNAZ GHOLAMI 1905 CRESTLAKE DR ROCKWALL, TX 75087

HORN DONALD O & STEPHANIE L 1905 RANDOM OAKS DR ROCKWALL, TX 75087

Page 99 of 510

RESIDENT 1910 CREEKSIDE DR ROCKWALL, TX 75087

ANDERSON A JEANETTE 1910 CRESTLAKE DR. ROCKWALL, TX 75087

SCHULTZ JENNIFER S & ERIC 1910 RANDOM OAKS DRIVE ROCKWALL, TX 75087

RESIDENT 1911 RANDOM OAKS DR ROCKWALL, TX 75087

PEARRE CHARLES W & JANET L 1915 CREEKSIDE DR ROCKWALL, TX 75087

CATER CARL & DEBORAH 1915 HILLCROFT DR ROCKWALL, TX 75087

WEYGANDT DEBORA ANN 1918 RANDOM OAKS DRIVE ROCKWALL, TX 75087

MOLINAR JOHN L & KATHY B 1920 CLUB LAKE CIR ROCKWALL, TX 75087

CHRISTENSEN SHIRLEY AND BETHANY TERRY 1920 HILLCROFT DRIVE ROCKWALL, TX 75087

JONES ROBERT & JANET 1920 WIND HILL ROCKWALL, TX 75087 SHEERAN PATRICK K AND JANE E 1910 CLUB LAKE CIRCLE ROCKWALL, TX 75087

GIROD DEVIN AND ANGELICA 1910 HILLCROFT DRIVE ROCKWALL, TX 75087

BOWHALL ELMER F ET UX 1910 RIDGE CREST PL ROCKWALL, TX 75087

RESIDENT 1915 CLUBVIEW DR ROCKWALL, TX 75087

COPELAND DONNA 1915 CRESTLAKE DR ROCKWALL, TX 75087

REEVES RUSSELL A & SARA 1915 MURIFIELD AVENUE ROCKWALL, TX 75087

PETERSEN MICHAEL P & JANICE D 1919 RANDOM OAKS DR ROCKWALL, TX 75087

> NATAL ERIC AND SUSAN 1920 CLUBVIEW DRIVE ROCKWALL, TX 75087

DRUMMOND REBECCA AND BRENDA COX 1920 MURIFIELD AVE ROCKWALL, TX 75087

DENSON CODY WAYNE AND NATALIE JENAE 1925 CLUB LAKE CIRCLE ROCKWALL, TX 75087 KIM DO BAE & JUNG KYU PARK 1910 CLUBVIEW DR ROCKWALL, TX 75087

> NELSON KAREN S 1910 MURIFIELD AVE ROCKWALL, TX 75087

SHIBLEY DAVID W ET UX 1910 WIND HILL CIR ROCKWALL, TX 75087

NABORS MARTIN E AND LEAANN 1915 CLUB LAKE CIR ROCKWALL, TX 75087

> HOLMAN JANICE K 1915 HIDDEN VALLEY ROCKWALL, TX 75087

ORR J STEVEN & KAY LISA BOHLS 1915 WIND HILL RD ROCKWALL, TX 75087

> RESIDENT 1920 CRESTLAKE DR ROCKWALL, TX 75087

GUILFOYLE JOANNE AND HENRY PASTERCZYK 1920 CREEKSIDE DR ROCKWALL, TX 75087

> FERINA JAKE VICTOR 1920 RIDGE CREST PLACE ROCKWALL, TX 75087

STONE ROBERT BRIAN AND KIMBERLY ANN STONE 1925 CLUBVIEW DRIVE ROCKWALL, TX 75087

CAGLE CHRISTOPHER 1925 CREEKSIDE DR ROCKWALL, TX 75087

NORTRIDGE SUSAN J **1925 HILLCROFT DRIVE** ROCKWALL, TX 75087

WITT ANYA ELLEN 1927 RANDOM OAKS DR ROCKWALL, TX 75087

ISON CHARLES R & SANDRA D 1930 CREEKSIDE DRIVE ROCKWALL, TX 75087

> **ROSE DAVID & KAREN R 1930 HILLCROFT DRIVE** ROCKWALL, TX 75087

SHAVER BRADLEY AND KENDRA 1930 WIND HILL RD ROCKWALL, TX 75087

> PRESCOTT BYRON C 1935 CREEKSIDE DR ROCKWALL, TX 75087

GRAND-LIENARD JACOB E 1935 HIDDEN VALLEY ROCKWALL, TX 75087

HEIN AMANDA LORRAINE 1935 MURIFIFI D AVF ROCKWALL, TX 75087

JAMES JAY & VALERIE 1940 CLUB LAKE CIR ROCKWALL, TX 75087

RIDDLE ANDREW G **1925 CRESTLAKE DRIVE** ROCKWALL, TX 75087

HOWARD SCOTT E & LISA A **1925 MURIFIELD AVENUE** ROCKWALL, TX 75087

MCDONALD KRISTOPHER AND LYDIANNE **1930 CLUB LAKE CIRCLE** ROCKWALL, TX 75087

> DORINSKI DAVID ALAN **1930 CRESTLAKE DRIVE** ROCKWALL, TX 75087

GORDON DANNY & LINDA 1930 MURIFIELD AVE ROCKWALL, TX 75087

SMITH OWEN R AND HOLLIE M **1935 CLUB LAKE CIRCLE** ROCKKWALL, TX 75087

PRESCOTT BYRON C AND WENDI D 1935 CREEKSIDE DR ROCKWALL, TX 75087

CAMPBEL WILLIAM M & JO G 1935 HILLCROFT DR ROCKWALL, TX 75087

PRINCE STEPHEN AND JESSICA **1935 RANDOM OAKS DRIVE** ROCKWALL, TX 75087

> CHASE BRANDON P **1940 CREEKSIDE DR** ROCKWALL, TX 75087

COUCH RICHARD A & ELISA 1925 HIDDEN VALLEY ROCKWALL, TX 75087

WILLS GARTH C ET UX 1925 WIND HILL RD ROCKWALL, TX 75087

GRASSO SUZAN F AND MARK A 1930 CLUBVIEW DR ROCKWALL, TX 75087

HARDING ROBERT TATUM AND SHELLEY ANN **1930 HIDDEN VALLEY** ROCKWALL, TX 75087

JOSEPH AND WENDY COLES REVOCABLE TRUST JOSEPH R COLES III AND WENDY ALLYCE COLES. CO-TRUSTEES 1930 RIDGE CREST PLACE ROCKWALL, TX 75087

> VALENTINE VICTORIA 1935 CLUBVIEW DR ROCKWALL, TX 75087

THOMPSON JOHN D AND RHONDA G 1935 CRESTLAKE DR ROCKWALL, TX 75087

> CATINCHI RODOLFO J **1935 MURIFIELD AVE** ROCKWALL, TX 75087

JORGENSEN HARRIS HOLT & DONNA T 1935 WIND HILL RD ROCKWALL, TX 75087

> **BRINDOCK ANDREW J ETUX** 1940 HIDDEN VLY ROCKWALL, TX 75087

Page 101 of 510

ALI VANESA ELIZABETH **1940 MURIFIELD AVE** ROCKWALL, TX 75087

RAMIREZ ANTHONY A & CYNTHIA R 1940 WIND HILL RD ROCKWALL, TX 75087

HAZLEWOOD TAD D & MICHELLE D **1945 CREEKSIDE DRIVE** ROCKWALL, TX 75087

SULLINS BRIAN AND CRYSTAL 1945 WIND HILL ROAD ROCKWALL, TX 75087

WOON FAMILY TRUST RICHARD T WOON AND DIANE M WOON-COTRUSTEES 1950 CLUB LAKE CIRCLE ROCKWALL, TX 75087

HEIMER BRAD RYAN & SHANNON 1950 MURIFIELD AVE ROCKWALL, TX 75087

ZEPEDA NORA E **1953 RANDOM OAKS DRIVE** ROCKWALL, TX 75087

> RESIDENT 1955 WIND HILL RD ROCKWALL, TX 75087

ROORDA DIRK J & ASTAIRE H 1955 MURIFIELD AVENUE ROCKWALL, TX 75087

FARROW DOUGLAS E & REBECCA B **1960 CREEKSIDE DR** ROCKWALL, TX 75087

HOLT TRACYE NELSON AND MICHAEL ROY **1960 HIDDEN VALLEY** ROCKWALL, TX 75087

WOODS THOMAS M ETUX 1940 RIDGE CREST PL ROCKWALL, TX 75087

JONES PETER W AND WHITNEY M JONES LIVING TRUST PETER W JONES AND WHITNEY M JONES TRUSTEES **1945 CLUB LAKE CIRCLE** ROCKWALL, TX 75087

> CONVERSE CODY E **1945 MURIFIELD AVENUE** ROCKWALL, TX 75087

RESIDENT 1950 HIDDEN VALLEY ROCKWALL, TX 75087

TORRIERO STEVE OTTO 1950 LAKE FOREST DR ROCKWALL, TX 75087

GURAWALE MAKARAND G AND ASHWINI GURWALE 1950 WIND HILL ROAD ROCKWALL, TX 75087

> RESIDENT 1955 HIDDEN VALLEY ROCKWALL, TX 75087

SCHILLING BRANDON S AND ANGELIQUE **1955 CREEKSIDE DR** ROCKWALL, TX 75087

LEE JEANNE YU-HAN & EDWARD MARTIN SCOTT 1960 CLUB LAKE CIRCLE ROCKWALL, TX 75087

SANDERS MARK LINDSAY AND PIPER NICOLE 1960 LAKE FOREST DR ROCKWALL, TX 75087

Page 102 of 510

KROPP CLIFTON M & LESLIE 1950 CREEKSIDE DR

ROCKWALL, TX 75087

FLETCHER ROBERT L & PATRICIA 1950 RIDGE CREST PL ROCKWALL, TX 75087

BROWN LARRY W & DIANE 1954 RANDOM OAKS DR ROCKWALL, TX 75087

1955 CLUB LAKE CIR ROCKWALL, TX 75087

LEE JEANNE YU-HAN & EDWARD MARTIN SCOTT **1960 CLUB LAKE CIRCLE** ROCKWALL, TX 75087

GENTZLER STEPHEN M

1945 HIDDEN VALLEY ROCKWALL, TX 75087

RESIDENT

1940 N LAKESHORE RD

ROCKWALL, TX 75087

HOWELLS TYLER LEE

1941 RANDOM OAKS DR

ROCKWALL, TX 75087

HOLSTROM GAIL AND JERRY

CLARY AUDREY BLAIR AND KENNETH LEE

1947 RANDOM OAKS DRIVE

ROCKWALL, TX 75087

PETERSON LAURA C. 1960 MURIFIELD AVE ROCKWALL, TX 75087 LOPEZ JUAN S AND JENNIFER KNICKERBOCKER 1960 RANDOM OAKS ROCKWALL, TX 75087

RESIDENT

1961 RANDOM OAKS DR

ROCKWALL, TX 75087

SUMNERS ROY L & DEBBIE K 1960 RIDGE CREST PL ROCKWALL, TX 75087

CHASTAIN JEREMY M AND SARAH 1960 WIND HILL ROAD ROCKWALL, TX 75087

LAYMAN NICHOLAS AND AMY 1965 CREEKSIDE DR ROCKWALL, TX 75087

DAVIS CHRISTOPHER & CHRISTINE

1965 WIND HILL RD

ROCKWALL, TX 75087

1965 HIDDEN VLY ROCKWALL, TX 75087

LOVELESS WYMAN D & LINDA G

PEREZ JOHN & BRITANIE 1966 RANDOM OAKS DR ROCKWALL, TX 75087

RESIDENT 1970 RIDGE CREST PL ROCKWALL, TX 75087

HOLT CHARLES W JR & CLAUDIA 1970 HIDDEN VLY ROCKWALL, TX 75087

FINCH DANIEL JOSEPH SR AND CHERI LYNN 1970 WINDHILL RD ROCKWALL, TX 75087

> GORE ELTON & JEANNE 1975 HIDDEN VLY ROCKWALL, TX 75087

BRADDOCK JAMES A AND SARAH J 1980 CLUB LAKE CIR ROCKWALL, TX 75087

CURRY LISA RAE AND MARK 1980 MURIFIELD AVENUE ROCKWALL, TX 75087 ROCKWALL, TX 75087

GOODEN-ANDERSON TAMECKA C AND EARNTY

T ANDERSON

1970 CLUB LAKE CIRCLE

MENEFEE SHAWN AND NICOLE 1970 LAKE FOREST DRIVE ROCKWALL, TX 75087

TWOMEY WESTON AND VALERIE 1975 CLUB LAKE CIRCLE ROCKWALL, TX 75087

VENT GEORGE L JR 1975 MURIFIELD AVENUE ROCKWALL, TX 75087

VERVALIN MARY 1980 HIDDEN VALLEY ROCKWALL, TX 75087

GAYLE PHILIP D AND PAMELA F DUNNING 1980 RIDGE CREST PL ROCKWALL, TX 75087 ALBERS STEPHEN & MITZI 1965 CLUB LAKE CIRCLE ROCKWALL, TX 75087

MOODY JONITA 1965 MURIFIELD AVE ROCKWALL, TX 75087

RESIDENT 1967 RANDOM OAKS DR ROCKWALL, TX 75087

SLEDGE CHAD 1970 CREEKSIDE DR ROCKWALL, TX 75087

TWILLEY EDWARD GLEN & KATHERINE ANN 1970 MURIFIELD AVENUE ROCKWALL, TX 75087

BOHNER NICHOLAS B AND MISHAWNA K 1975 CREEKSIDE DRIVE ROCKWALL, TX 75087

> RESIDENT 1980 CREEKSIDE DR ROCKWALL, TX 75087

PIERCE RICHARD T & MISTY O 1980 LAKE FOREST DR ROCKWALL, TX 75087

> FORD MARILYN J 1980 WIND HILL RD ROCKWALL, TX 75087

BUSKIRK DERECK F AND YESENIA J 1985 CLUB LAKE CIRCLE ROCKWALL, TX 75087

ROHDE CHRISTOPHER TODD AND SHANNON LEANNE 1985 LAKE FOREST DR ROCKWALL, TX 75087

> AFROIMSKY LAURA EDWARD AFROIMSKY 1990 CREEKSIDE DR ROCKWALL, TX 75087

OREFICE ALDO & RITA A 1990 WIND HILL RD ROCKWALL, TX 75087

HULBEN REVOCABLE LIVING TRUST STANLEY GEORGE HULBEN AND KIMBERLY ANN HULBEN- COTRUSTEES 1995 CREEKSIDE DRIVE ROCKWALL, TX 75087

> RESIDENT 2000 MURIFIELD AVE ROCKWALL, TX 75087

GARRETT KATHY 2000 GLENCOE DR ROCKWALL, TX 75087

OLSON GREG & CHARLENE 2001 WHITNEY BAY DR ROCKWALL, TX 75087

CONFIDENTIAL 2005 CLUB LAKE CIRCLE ROCKWALL, TX 75087

EGANRIDGE SERIES A SERIES OF CA & LA LLC 201 GOLD STREET SUITE 300 GARLAND, TX 75042 REESE DEREK DENNIS AND KARA LEE 1985 CREEKSIDE DRIVE ROCKWALL, TX 75087

TUMA BRITTANY HINES & CHRISTOPHER GEORGE 1985 MURIFIELD AVE ROCKWALL, TX 75087

> BENNETT BYRON R & STACEY L 1990 MURIFIELD AVE ROCKWALL, TX 75087

> > RESIDENT 1995 MURIFIELD AVE ROCKWALL, TX 75087

ROYALL DWIGHT FRANK 1995 HIDDEN VLY ROCKWALL, TX 75087

BUTLER EDWARD J VI AND MELISSA 2000 BERKDALE LN ROCKWALL, TX 75087

> ARAUZ CARLOS 2000 LAKE FOREST DR ROCKWALL, TX 75087

RESIDENT 2005 HEATHER GLEN DR ROCKWALL, TX 75087

PIERCE PATRICK AND MARLA 2005 LAKE FOREST DRIVE ROCKWALL, TX 75087

RESIDENT 2010 GLENCOE DR ROCKWALL, TX 75087 KEEN JAMES D JR AND CYNTHIA A 1985 HIDDEN VALLEY ROCKWALL, TX 75087

> DURST STEVEN P 1990 CLUB LAKE CIR ROCKWALL, TX 75087

PATTERSON WALTER F II AND CARRIE E 1990 RIDGE CREST PLACE ROCKWALL, TX 75087

WICKHAM ROBERT O II & MITA P 1995 CLUB LAKE CIR ROCKWALL, TX 75087

> MORRISON WARD C 1998 LAKE FOREST DRIVE ROCKWALL, TX 75087

THAI TONG HOA & CHRISTINE UYEN 2000 CLUB LAKE CIR ROCKWALL, TX 75087

MOORE NICHOLAS AND KERRI-ANN 2000 RIDGE CREST PL ROCKWALL, TX 75087

> GARZA JUAN M 2005 BERKDALE LN ROCKWALL, TX 75087

TANGLEVINE SERIES, A SERIES OF CA & LA, LLC 201 GOLD STREET SUITE 300 GARLAND, TX 75042

> RESIDENT 2010 HEATHER GLEN DR ROCKWALL, TX 75087

FULLERTON ELVIN R & DIANNA D 2010 ASHBOURNE DRIVE ROCKWALL, TX 75087

BERENSON MITCHELL & ROBERTA 2010 CRESTLAKE DR ROCKWALL, TX 75087

HUFFMAN MELISSA ANN AND JOHN EDWIN 2015 BERKDALE LANE ROCKWALL, TX 75087

> SMITH STEPHEN C & HELEN S 2015 HEATHER GLEN DRIVE ROCKWALL, TX 75087

> > RESIDENT 2020 HILLCROFT DR ROCKWALL, TX 75087

SCOTT HERBERT & JILL 2020 CLUBVIEW DR ROCKWALL, TX 75087

HEGGAR RICKEY & LAKECIA 2020 LAKE FOREST DR ROCKWALL, TX 75087

RUTHERFORD KAREN 2025 CLUB LAKE CIR ROCKWALL, TX 75087

GG & MG FAMILY REVOCABLE TRUST GREGORY ENLOE GOFF & MITZIE RENEE GOFF-CO-TRUSTEES 2025 LAKE FOREST DRIVE ROCKWALL, TX 75087

> HURT TYRONE & BARBARA 2030 CRESTLAKE DR ROCKWALL, TX 75087

HANSEN HOLGER B 2010 BERKDALE LN ROCKWALL, TX 75087

CALVERT MYRNA 2010 HILLCROFT DRIVE ROCKWALL, TX 75087

MINOR TIMOTHY & JENNIFER 2015 CLUB LAKE CIR ROCKWALL, TX 75087

KAMPMAN STEVEN & JANIS 2015 HILLCROFT DR ROCKWALL, TX 75087

SMITH DAN R & DEBORAH D 2020 ASHBOURNE DR ROCKWALL, TX 75087

MAY STEPHEN AND MELANIE 2020 GLENCOE DR ROCKWALL, TX 75087

RESIDENT 2021 WHITNEY BAY DR ROCKWALL, TX 75087

KING ROGER AND JULIA 2025 HEATHER GLEN DR ROCKWALL, TX 75087

DAWSON PAULA G 2030 ASHBOURNE DRIVE ROCKWALL, TX 75087

MCCOLLOM JOE A & MARCINE G 2030 GLENCOE DR ROCKWALL, TX 75087 LONG SCOTT E 2010 CLUB LAKE CIR ROCKWALL, TX 75087

FLECK CORY M & LINDSEY 2011 WHITNEY BAY DRIVE ROCKWALL, TX 75087

BJORKLUND ROBERT PAUL AND LAURA LYNN 2015 CLUBVIEW DR ROCKWALL, TX 75087

> RESIDENT 2020 BERKDALE LN ROCKWALL, TX 75087

HUGHES LARRY AND DONABEL 2020 CLUB LAKE CIRCLE ROCKWALL, TX 75087

ROSS MICHAEL C & PAULA FRASSINETTI 2020 HEATHER GLEN DRIVE ROCKWALL, TX 75087

> ROPER DAN A & TINA P 2025 BERKDALE LN ROCKWALL, TX 75087

RANDLE MICHAEL & REBECCA 2025 HILLCROFT DR ROCKWALL, TX 75087

CRUMRINE MICHAEL V & ANDREA L 2030 BERKDALE LANE ROCKWALL, TX 75087

> DRAPER LESLIE WIENHOLD 2030 HEATHER GLEN DR ROCKWALL, TX 75087

> > Page 105 of 510

WILK TERESA HALEY 2030 LAKE FOREST DR ROCKWALL, TX 75087

PRUIETT CHARLES S & ANGELA 2035 CLUBVIEW DRIVE ROCKWALL, TX 75087

> RESIDENT 2040 CLUBVIEW DR ROCKWALL, TX 75087

> DUFFY JUSTIN 2040 GLENCOE DRIVE ROCKWALL, TX 75087

> SWINFORD STEVE 2040 LAKE FOREST DR ROCKWALL, TX 75087

RESIDENT 2041 WHITNEY BAY DR ROCKWALL, TX 75087

STURGEON DENNIS J & KAREN S 2045 CLUB LAKE CIR ROCKWALL, TX 75087

WOODUL LEX E & KIMBERLY M 2045 HILLCROFT DRIVE ROCKWALL, TX 75087

> RESIDENT 2050 BELFRY CT ROCKWALL, TX 75087

> MORRIS CYNTHIA 2050 BERKDALE LN ROCKWALL, TX 75087

DOUGLAS DARYL 2035 BERKDALE LN ROCKWALL, TX 75087

CAMPBELL BRADLEY M AND VICKY J 2035 HEATHER GLEN DRIVE ROCKWALL, TX 75087

BALEK JENNIFER AND CHARLES 2040 ASHBOURNE DRIVE ROCKWALL, TX 75087

> CONFIDENTIAL 2040 HEATHER GLEN DR ROCKWALL, TX 75087

ZAESKE ROGER A JR & BRIDGET 2040 WHITNEY BAY ROCKWALL, TX 75087

> VALLE JAMES JUAN 2041 GLENCOE DRIVE ROCKWALL, TX 75087

LEE JUSTIN V AND CHRISTINA 2045 CLUBVIEW DR ROCKWALL, TX 75087

ATTERBURY ANDREW J 2045 LAKE FOREST DRIVE ROCKWALL, TX 75087

RESIDENT 2050 GLENCOE DR ROCKWALL, TX 75087

PARDUE JASON AND SUZAN 2050 GARDEN CREST DR. ROCKWALL, TX 75087 LOTZ BRADY CHRISTOPHER CHARLENE R 2035 CLUBLAKE CIRCLE ROCKWALL, TX 75087

SANCHEZ ARTURO M & DIANNE M 2035 HILLCROFT DR ROCKWALL, TX 75087

MCCLAIN MAURICE & LAKISHA 2040 BERKDALE LN ROCKWALL, TX 75087

> SWINGER JEFFREY A & KIMBERLY A 2040 HILLCROFT DR ROCKWALL, TX 75087

RESIDENT 2041 ASHBOURNE DR ROCKWALL, TX 75087

MCGOVERN MARTIN ORVILLE & TAMMY STARK 2045 BERKDALE LANE ROCKWALL, TX 75087

> SLAYTON MICHAEL AND CYNTHIA 2045 HEATHER GLEN DR ROCKWALL, TX 75087

> > WILLIAMS CEMETERY C/O MIKE PHEMISTER 205 W RUSK ST ROCKWALL, TX 75087

BOTERO JUAN AND OLGA ARCINIEGAS 2050 ASHBOURNE DR ROCKWALL, TX 75087

URRUTIA DIANA M AND FLAVIO DALLAGASPERINA 2050 HEATHER GLEN DR ROCKWALL, TX 75087

ARMON STEVEN J & LETICIA 2050 WHITNEY BAY DR ROCKWALL, TX 75087

CLARK MICHAEL D AND LESLIE ANN GRIFFIN 2051 WHITNEY BAY DRIVE ROCKWALL, TX 75087

SCHULTER SUSAN 2055 CRESTLAKE DR ROCKWALL, TX 75087

RESIDENT 2060 GARDEN CREST DR ROCKWALL, TX 75087

DENNY LARRY A II AND ERIN 2060 ASHBOURNE DR ROCKWALL, TX 75087

JOHNSON JAMES E & CYNTHIA A 2060 GLENCOE DR ROCKWALL, TX 75087

> RESIDENT 2061 BELFRY CT ROCKWALL, TX 75087

BARNES GREGORY B & HOLLY T 2061 WHITNEY BAY ROCKWALL, TX 75087

RESIDENT 2065 HEATHER GLEN DR ROCKWALL, TX 75087

JORDAN GORDON AND ANNE-MARIE 2065 HILLCROFT DRIVE ROCKWALL, TX 75087 AMMER MARK E & ROSANNE M 2051 ASHBOURNE DR ROCKWALL, TX 75087

> RESIDENT 2055 BERKDALE LN ROCKWALL, TX 75087

WILSON JEFFREY A AND DANIELLE L 2055 GARDEN CREST DR ROCKWALL, TX 75087

> RESIDENT 2060 HILLCROFT DR ROCKWALL, TX 75087

PARKER BROC & CRYSTAL 2060 BELFRY COURT ROCKWALL, TX 75087

MCCUTCHEON TERESA 2060 HEATHER GLEN DR ROCKWALL, TX 75087

SAETZ JESSE W & BARBARA 2061 ASHBOURNE DR ROCKWALL, TX 75087

RESIDENT 2065 CRESTLAKE DR ROCKWALL, TX 75087

COLMENERO ROSA 2065 BERKDALE LN ROCKWALL, TX 75087

CARROLL BOBBY & CAROLYN 2065 LAKE FOREST DR ROCKWALL, TX 75087 BIRK STEPHEN J AND ALISON L 2051 GLENCOE DR ROCKWALL, TX 75087

> RESIDENT 2055 CLUB LAKE CIR ROCKWALL, TX 75087

GRIM MELODY 2055 HEATHER GLEN DR ROCKWALL, TX 75087

HENDERSON MARKHAM L 2060 ABERDEEN LN ROCKWALL, TX 75087

CLARK KENNETH P 2060 BERKDALE LN ROCKWALL, TX 75087

GARABEDIAN EUGENE C & COURTNEY 2060 WHITNEY BAY DR ROCKWALL, TX 75087

> ROTH JASON AND STEPHANIE 2061 GLENCOE DRIVE ROCKWALL, TX 75087

RESIDENT 2065 GARDEN CREST DR ROCKWALL, TX 75087

SWARINGEN STEPHEN NEAL 2065 CLUB LAKE CIR ROCKWALL, TX 75087

> RESIDENT 2069 BELFRY CT ROCKWALL, TX 75087

NHUAN HUU HOANG HOAN T NGUYEN 2069 BELFRY CT ROCKWALL, TX 75087

DUNKLAU BRENT & TAMIE 2070 BELFRY CT ROCKWALL, TX 75087

RUTLEDGE RONNIE & KAREN 2070 GLENCOE DR ROCKWALL, TX 75087

MATHIS SUMMER 2071 ASHBOURNE DRIVE ROCKWALL, TX 75087

RESIDENT 2075 CRESTLAKE DR ROCKWALL, TX 75087

HORN JAN AND JULI 2075 CLUBLAKE CIR ROCKWALL, TX 75087

RESIDENT 2080 GLENCOE DR ROCKWALL, TX 75087

FLORES PETER 2080 BELFRY CT ROCKWALL, TX 75087

DAVIS DONALD EUGENE AND GRACE MARIA 2080 HEATHER GLEN DR ROCKWALL, TX 75087

> SEED DANIEL BLAKE 2081 GLENCOE DR ROCKWALL, TX 75087

MEYER KEVIN J AND JULIE E 2070 ABERDEEN LN ROCKWALL, TX 75087

RITLAND AMY 2070 BERKDALE LN ROCKWALL, TX 75087

MCDERMOTT ERIN M 2070 HEATHER GLEN DR ROCKWALL, TX 75087

GREEN TYE 2071 GLENCOE DRIVE ROCKWALL, TX 75087

RESIDENT 2075 GARDEN CREST DR ROCKWALL, TX 75087

CAMPMAN LAYNE & CINDY 2075 LAKE FOREST DR ROCKWALL, TX 75087

MANN DEEDRA D 2080 ABERDEEN LN ROCKWALL, TX 75087

ALVES CHRISTIAN S & LISA D 2080 BERKDALE LN ROCKWALL, TX 75087

SINK JERRY D AND HESTER 2081 ABERDEEN LN ROCKWALL, TX 75087

MCCONNELL KAITLYN AND BRAZOS ELKINS 2081 WHITNEY BAY DR ROCKWALL, TX 75087 BOLDEN WILLIE II & JENNIFER L 2070 ASHBOURNE DR ROCKWALL, TX 75087

> SISKA PATRICIA DAWN 2070 GARDEN CREST DR ROCKWALL, TX 75087

STRONZA JOSEFINA 2070 WHITNEY BAY DR ROCKWALL, TX 75087

PATEL ASISH & SMRUTI 2071 WHITNEY BAY DR ROCKWALL, TX 75087

HAYNES SCOTT A & RHONDA 2075 BERKDALE LN ROCKWALL, TX 75087

> BROWN DONALD K 2079 BELFRY CT ROCKWALL, TX 75087

DANIELS CURTIS LEON AND KENYA RENEE 2080 ASHBOURNE DRIVE ROCKWALL, TX 75087

> GREGA JON C 2080 GARDEN CREST DR ROCKWALL, TX 75087

RICE DAVID AND ELIZABETH PEREZ 2081 ASHBOURNE DR ROCKWALL, TX 75087

HARRIS VINCENT AND FANTASIA 2085 BERKDALE LANE ROCKWALL, TX 75087

Page 108 of 510

BEARDEN GABRIEL 2085 CLUB LAKE CIR ROCKWALL, TX 75087

VELEZ CARLOS E 2085 HEATHER GLEN DR ROCKWALL, TX 75087

BULLOCK JAKE W & NICOLE 2090 ABERDEEN LANE ROCKWALL, TX 75087

> TABER JAMES E 2090 BERKDALE LANE ROCKWALL, TX 75087

SMITH MICHAEL AND KAMIA 2090 WHITNEY BAY DR ROCKWALL, TX 75087

GLAZIER JOSHUA KENT & ANDREA 2091 WHITNEY BAY DRIVE ROCKWALL, TX 75087

> DELEMOS MARTHA J 2095 GARDEN CREST DR ROCKWALL, TX 75087

COURTNEY ZACK AND MICHELLE 2100 CLUBVIEW DRIVE ROCKWALL, TX 75087

JOSIAH ANDRE R AND BRIDGET D 2100 HEATHER GLEN DR ROCKWALL, TX 75087

MAZZUCA MICHAEL JR AND JULIE 2100 TWIN CREEK LN ROCKWALL, TX 75087 SIMPSON JASON L & LISA D NORMAN L PICKENS 2085 CRESTLAKE DR ROCKWALL, TX 75087

KANE HUGH AND JANET 2089 BELFRY CT ROCKWALL, TX 75087

RICHMOND THOMAS R III 2090 ASHBOURNE DR ROCKWALL, TX 75087

HOLLOWELL DAVID L & JULIE K 2090 GLENCOE DRIVE ROCKWALL, TX 75087

ANKEBRANT BRANDON LEE & WHITNEY DENISE ROCKEY 2091 ASHBOURNE DR ROCKWALL, TX 75087

MCCARTHY ROBERT M & DEBORAH M 2095 BERKDALE LN ROCKWALL, TX 75087

> CONFIDENTIAL 2100 ABERDEEN LN ROCKWALL, TX 75087

KENNETH L GRANGER FAMILY TRUST KENNETH L GRANGER- TRUSTEE 2100 GARDEN CREST DRIVE ROCKWALL, TX 75087

> BERTOLINI SUSAN 2100 HILLCROFT DR ROCKWALL, TX 75087

RESIDENT 2101 LACEBARK LN ROCKWALL, TX 75087 CONGER EDWARD G & CATHERINE A 2085 GARDEN CREST DR ROCKWALL, TX 75087

> RESIDENT 2090 GARDEN CREST DR ROCKWALL, TX 75087

COCK ROBERT T & KIMBERLY M 2090 BELFRY COURT ROCKWALL, TX 75087

> RUSHIN ASHLEY R 2090 HEATHER GLEN DR ROCKWALL, TX 75087

SAILORS THOMAS L AND ALBERTA J 2091 GLENCOE DRIVE ROCKWALL, TX 75087

ROTHERMEL JASON M AND CRYSTAL M 2095 CRESTLAKE DR ROCKWALL, TX 75087

> RICH WILLIAM ANDRE 2100 BERKDALE LANE ROCKWALL, TX 75087

SIMONETTI LISA JOYCE AGNEW 2100 GLENCOE DR ROCKWALL, TX 75087

CROWDER KENNETH C & JAN L 2100 LACEBARK LN ROCKWALL, TX 75087

> RESIDENT 2101 TWIN CREEK LN ROCKWALL, TX 75087

GILBERT NATHAN C & ELAINE T 2101 GLENCOE DR ROCKWALL, TX 75087

HOWELL MARCUS JR AND EMILY 2105 CLUBVIEW DRIVE ROCKWALL, TX 75087

BRAMLETT D KYLE & DEIDRE 2105 LAKE FOREST DR ROCKWALL, TX 75087

ISTEL DONALD III AND KRISHA 2107 LACEBARK LANE ROCKWALL, TX 75087

BENNETT PATTI 2110 GARDEN CREST DR ROCKWALL, TX 75087

SCHRAP JOHANN M & WANDA 2112 LACEBARK LN ROCKWALL, TX 75087

JOSEPH AND NAOMI WRIGHT REVOCABLE TRUST JOSEPH PATTEN WRIGHT- TRUSTEE 2114 BARLASS DRIVE ROCKWALL, TX 75087

> HOANG WAYNE N 2115 GARDEN CREST DR ROCKWALL, TX 75087

CONFIDENTIAL 2116 BARLASS DRIVE ROCKWALL, TX 75087

LAPARE DENNIS E & RENEE E 2118 TWIN CREEK LN ROCKWALL, TX 75087 RESIDENT 2105 GARDEN CREST DR ROCKWALL, TX 75087

KUPONIYI OLANREWAJU AND FUNMILAYO 2105 CRESTLAKE DR ROCKWALL, TX 75087

> STILWELL DEBORAH 2106 LACEBARK LN ROCKWALL, TX 75087

BEASLEY WILLIAM KENNETH AND JENNIFER D 2110 BERKDALE LN ROCKWALL, TX 75087

BRIDGES JOHN MARCUS JR & HYUNJU 2110 HEATHER GLEN DR ROCKWALL, TX 75087

> AJAM HANI AND ZAHRA ELHANOUN 2112 TWIN CREEK LN ROCKWALL, TX 75087

ROBERTSON JEFFREY MICHAEL & ALEXANDRA HANSARD 2115 CLUBVIEW DRIVE ROCKWALL, TX 75087

> YOON SAM HEE & HYANG SOOK 2115 HILLCROFT DR ROCKWALL, TX 75087

> > BRAUN LISA AND BRIAN 2118 BARLASS DR ROCKWALL, TX 75087

SMITH JEFFERY D & JANIC R 2119 LACEBARK LN ROCKWALL, TX 75087 2022 M.J. MITCHELL REVOCABLE TRUST MICHAWL JAMES MITCHELL AND JANINE KIMBERLY MITCHELL 2105 BERKDALE LANE ROCKWALL, TX 75087

JONES CHRISTINA N & BRANDON S 2105 HILLCROFT DRIVE ROCKWALL, TX 75087

WETMORE BRENT & CHELSEA 2106 TWIN CREEK LANE ROCKWALL, TX 75087

ARLAUSKAS ROBERT AND MILDA 2110 CLUBVIEW DRIVE ROCKWALL, TX 75087

WANG YUAN CHUAN CHAD & HUI CHIN CHENG WANG 2110 HILLCROFT DR ROCKWALL, TX 75087

JOHNSTON BENJAMIN AND CHASARETH 2113 LACEBARK LN ROCKWALL, TX 75087

> SMITH CAROL ANN 2115 CRESTLAKE DR ROCKWALL, TX 75087

HIBBS DANIEL AARON AND JENNIFER ANGELA 2115 LAKE FOREST DR ROCKWALL, TX 75087

MORGAN DEVON OLIVIA AND WILLIAM RILEY 2118 LACEBARK LN ROCKWALL, TX 75087

> RESIDENT 2120 BERKDALE LN ROCKWALL, TX 75087

RESIDENT 2120 CRESTLAKE DR ROCKWALL, TX 75087

BRADY CHRISTOPHER 2120 GARDEN CREST DR ROCKWALL, TX 75087

RESIDENT 2124 TWIN CREEK LN ROCKWALL, TX 75087

FOLZ GILBERT F JR & TERESA 2125 GARDEN CREST DR ROCKWALL, TX 75087

PARDUE SUZAN LEIGH LUX 2125 LAKE FOREST DR ROCKWALL, TX 75087

LEWIS JONATHAN 2130 CLUBVIEW DRIVE ROCKWALL, TX 75087

MAJORS NATHAN & MICHELLE 2130 HEATHER GLEN DR ROCKWALL, TX 75087

PAULSEN ROBERT ALLAN III AND KATHRYN BLAIR 2135 CLUBVIEW DRIVE ROCKWALL, TX 75087

> PIERCE KRISTEN 2135 HEATHER GLEN DRIVE ROCKWALL, TX 75087

> > RESIDENT 2136 TWIN CREEK LN ROCKWALL, TX 75087

CAVAZOS BRUNO 2120 BARLASS DRIVE ROCKWALL, TX 75032

BURNS MARK A AND ASHLEY R 2120 HEATHER GLEN DR ROCKWALL, TX 75087

MANAK PAUL W & LINDA L 2125 CLUBVIEW DR ROCKWALL, TX 75087

DELURINTU CRISTIANA AND WILEY JACKSON JR 2125 HEATHER GLEN DRIVE ROCKWALL, TX 75087

> LANG NEAL & TAMMY 2127 LACEBARK LN ROCKWALL, TX 75087

DIAZ FRANCISCO C AND ANDREA SILVA 2130 CRESTLAKE DR ROCKWALL, TX 75087

PENNISTON GAROLD J & BETTYE J 2130 HILLCROFT DR ROCKWALL, TX 75087

> CAMPION ANGELA D 2135 CRESTLAKE DRIVE ROCKWALL, TX 75087

HUGHES BARTON B AND CATHERINE H 2135 HILLCROFT DR ROCKWALL, TX 75087

> LEE-GRAHAM WENDY 214 HEATHER GLEN DR ROCKWALL, TX 75087

ZINK EDMUND D AND DEBORAH K 2120 CLUBVIEW DR ROCKWALL, TX 75087

LAFFERTY STEPHEN K & CHRISTINA A 2120 HILLCROFT DR ROCKWALL, TX 75087

> SMILEY KEVIN & JENNIFER 2125 CRESTLAKE DR ROCKWALL, TX 75087

SCHIFFMANN RAPHAEL 2125 HILLCROFT DR ROCKWALL, TX 75087

NICHOLS KESNEY 2130 BERKDALE LANE ROCKWALL, TX 75087

TURNER ROBERT LINCOLN III AND JOSEFINA C 2130 GARDEN CREST DRIVE ROCKWALL, TX 75087

> COLLINS KIT J 2130 TWIN CREEK LN ROCKWALL, TX 75087

DAVIS RANDAL R 2135 GARDEN CREST DR ROCKWALL, TX 75087

KABA GAZMENT & SHQIPE 2135 LAKE FOREST DR ROCKWALL, TX 75087

STELMAR THOMAS E JR TRACY J STELMAR 2140 CLUBVIEW DR ROCKWALL, TX 75087

SHAW KIRK D & MELISSA M 2140 CRESTLAKE DRIVE ROCKWALL, TX 75087

BOREK RICHARD J II AND OLGA 2140 HILLCROFT DR ROCKWALL, TX 75087

GARCIA LAURA AND AMANDA SUSTAITA 2145 CLUBVIEW DRIVE ROCKWALL, TX 75087

BAUCOM KERRY E & CHRISTOPHER S 2145 HILLCROFT DRIVE ROCKWALL, TX 75087

PACOT MICHELLE BROUSSARD & SCOTT 2150 GARDEN CREST DR ROCKWALL, TX 75087

> BALL JUSTIN 2155 CLUBVIEW DR ROCKWALL, TX 75087

> TANKERSLEY LUTHER 2155 GARDEN CREST ROCKWALL, TX 75087

DEAN LANTY W & MARY F 216 W QUAIL RUN RD ROCKWALL, TX 75087

BURROW RUSTY & CHRISTINE 2160 GARDEN CREST DR ROCKWALL, TX 75087

RESIDENT 2165 GARDEN CREST DR ROCKWALL, TX 75087 DELANEY JIMMY 2140 GARDEN CREST DR ROCKWALL, TX 75087

PERCEFUL LARRY P 2140 LAKE FOREST DRIVE ROCKWALL, TX 75087

ROBINSON RAY & BARBARA 2145 GARDEN CREST DR ROCKWALL, TX 75087

HAENFTLING JOHN E & TAMMY J 2150 CLUBVIEW DR ROCKWALL, TX 75087

DEMUTH RAYMOND P & MARY E 2150 HEATHER GLEN DR ROCKWALL, TX 75087

> BALL JUSTIN D 2155 CLUBVIEW DRIVE ROCKWALL, TX 75087

VOGELMAN EUGENE R AND JENNIFER H 2155 HILLCROFT DRIVE ROCKWALL, TX 75087

> KING TRAVIS S & BRIDGETTE K 2160 CLUBVIEW DR ROCKWALL, TX 75087

SCHEETZ STEPHEN P & CARLA J 2160 HILLCROFT DR ROCKWALL, TX 75087

> WILLIAMS RANDY 2165 CLUBVIEW DR ROCKWALL, TX 75087

LEE-GRAHAM WENDY 2140 HEATHER GLEN DR ROCKWALL, TX 75087

RESIDENT 2145 CRESTLAKE DR ROCKWALL, TX 75087

KOTWAL MICHAEL CHAD 2145 HEATHER GLEN DR ROCKWALL, TX 75087

OP SPE PHX1 LLC 2150 E GERMANN RD SUITE #1 CHANDLER, AZ 85286

> LI SHIYOU 2150 HILLCROFT DR ROCKWALL, TX 75087

LEAF SHOENE J & WILLIAM F II 2155 CRESTLAKE DR ROCKWALL, TX 75087

> ROOF STEPHEN 2155 LAKE FOREST DR ROCKWALL, TX 75087

ROSE JAMES D AND NANCY L 2160 CRESTLAKE DR ROCKWALL, TX 75087

WRIGHT REBEKAH R & KEVIN P 2160 LAKE FOREST DRIVE ROCKWALL, TX 75087

> WILCOX RICHARD C 2165 CRESTLAKE DR ROCKWALL, TX 75087

SMITH KENNETH D & DENISE M DUNCAN SMITH 2165 HILLCROFT DR ROCKWALL, TX 75087

BALLENGER DANIEL & JULIE 2170 GARDEN CREST DR ROCKWALL, TX 75087

> FISCHER SARA 2175 CRESTLAKE DR ROCKWALL, TX 75087

DAVIS RICHARD S & LYNDELL R 2175 LAKE FOREST DR ROCKWALL, TX 75087

SCHILLE JOSHUA AND ALISHA 2180 HILLCROFT DR ROCKWALL, TX 75087

> RESIDENT 2185 CRESTLAKE DR ROCKWALL, TX 75087

MCKENZIE DONALD & SHELBIE 2185 LAKE FOREST DR ROCKWALL, TX 75087

WILKERSON STEPHEN AND LORI 2190 LAKE FOREST DR ROCKWALL, TX 75087

WINSON PETER & THERESA TRAN 2195 HILLCROFT DR ROCKWALL, TX 75087

THONG SUNNARAK & PHAL K 2200 HILLCROFT DR ROCKWALL, TX 75087 WANG GUONENG AND HUI SUN 2165 HOLLYHOCK CT GILROY, CA 95020

GREEN WILLIAM M AND LINDSAY 2170 HILLCROFT DR FATE, TX 75087

CHILDERS JOHN & EMILY A 2175 GARDEN CREST DR ROCKWALL, TX 75087

HYDE TRENT D & DEBRA A 218 W QUAIL RUN RD ROCKWALL, TX 75087

FLORES ANGEL O & GENISE J 2180 LAKE FOREST DRIVE ROCKWALL, TX 75087

LUX MARGERY S 2185 GARDEN CREST DRIVE ROCKWALL, TX 75087

CARREIRO DENNIS 2190 GARDEN CREST DR ROCKWALL, TX 75087

RESIDENT 2195 GARDEN CREST DR ROCKWALL, TX 75087

HUNTER MICHAEL B & VICKIE D 220 W QUAIL RUN RD ROCKWALL, TX 75087

> ROPER PATTY 2205 FALLS VIEW DRIVE ROCKWALL, TX 75087

GLADNEY CAROL 2170 CRESTLAKE DR ROCKWALL, TX 75087

CONFIDENTIAL 2175 CLUBVIEW DR ROCKWALL, TX 75087

JOSE JEFFRIN & LINDA THOMAS 2175 HILLCROFT DRIVE ROCKWALL, TX 75087

RESIDENT 2180 GARDEN CREST DR ROCKWALL, TX 75087

RESIDENT 2185 CLUBVIEW DR ROCKWALL, TX 75087

KEISER ANDREW B AND ELIZABETH M 2185 HILLCROFT DR ROCKWALL, TX 75087

HEFFNER STEPHEN D & DEBORAH L 2190 HILLCROFT DR ROCKWALL, TX 75087

GAWEDZINSKI ROBERT W & DIANE B 2195 CRESTLAKE DRIVE ROCKWALL, TX 75087

MOORE KENNETH S & JENNIFER R 2200 CRESTLAKE DR ROCKWALL, TX 75087

WHITE LARRY & JANETLYN 2205 GARDEN CREST DRIVE ROCKWALL, TX 75087

ROCKWALL, TX 75087

WEIN ROBERT T & YULIA 2205 HILLCROFT DR ROCKWALL, TX 75087

ARZYMBETOV RUSTEM 2210 THOMAS JEFFERSON DR RENO, NV 89509

FORD FRANK G & RHYS O 2215 GARDEN CREST DR ROCKWALL, TX 75087

LEE MARK AND KIMBERLY 222 EAGLES BLUFF BLVD BULLARD, TX 75757

MCKELROY KENNETH G AND LORI 2220 BARLASS DRIVE ROCKWALL, TX 75087

ARANYOS JOSEPH AND KESHETTE BURTON 2225 FALLS VIEW DR ROCKWALL, TX 75087

> BOWMAN JOHN D AND BARBARA 2228 BARLASS DR ROCKWALL, TX 75087

> > BALLARD LINDA A 2232 BARLASS DRIVE ROCKWALL, TX 75087

> > RESIDENT 224 W QUAIL RUN RD ROCKWALL, TX 75087

JONES STEVEN H AND MARY R 2240 WATER WAY ROCKWALL, TX 75087 RESIDENT 2210 GARDEN CREST DR ROCKWALL, TX 75087

GARDNER SUZANNE ROGERS 2215 CRESTLAKE DR ROCKWALL, TX 75087

HARPER JOHN R & RINA N 2215 HILLCROFT DR ROCKWALL, TX 75087

GORDON CECILIA A 222 W QUAIL RUN RD ROCKWALL, TX 75087

MYRICK CHASE AND CHRISTINA 2224 BARLASS DR ROCKWALL, TX 75087

> VELA IGNACIO 2225 HILLCROFT DR ROCKWALL, TX 75087

SARTAIN ROBBIE R AND KIM M 2230 BARLASS DR ROCKWALL, TX 75087

ROHLF DWAYNE C & KIMBERLY L 2235 FALLS VIEW DR ROCKWALL, TX 75087

WALKER MERVIN NELSON AND NELDA DARLENE 2240 GARDEN CREST DR ROCKWALL, TX 75087

> HILTON W DARRELL & MELINDA G HILTON 2245 FALLS VIEW DR ROCKWALL, TX 75087

FOUTZ DONALD L & DEBORA L 2210 HILLCROFT DR ROCKWALL, TX 75087

LEE RYAN AND CHRISTINA 2215 FALLS VIEW DRIVE ROCKWALL, TX 75087

ESTATE OF OEXMAN ALVIN & JOHNNIE 222 DAISE LN LINDALE, TX 75771

> RESIDENT 2220 GARDEN CREST DR ROCKWALL, TX 75087

> RESIDENT 2225 GARDEN CREST DR ROCKWALL, TX 75087

LOFLAND WILLIAM CHRISTOPHER AND LYNDSEY NICOLE 2226 BARLASS DR. ROCKWALL, TX 75087

> BOND MARK A 2230 GARDEN CREST DRIVE ROCKWALL, TX 75087

DUNNE ELIZABETH 2235 GARDEN CREST DR ROCKWALL, TX 75087

CONFIDENTIAL 2240 SHORECREST DR ROCKWALL, TX 75087

VITIELLO KRISTINE A & DAN F 2245 GARDEN CREST DR ROCKWALL, TX 75087 TOWER MATTHEW C AND CANDACE ELAINE 2245 SHORECREST DRIVE ROCKWALL, TX 75087

MIKOLASEK FAMILY TRUST RICHARD A AND TIMARIE A MIKOLASEK 22535 S BRAMBLE HILL RD JOLIET, IL 60404

> CONFIDENTIAL 2260 GARDEN CREST DR ROCKWALL, TX 75087

GRIMES OTIS M 2265 FALLS VIEW DR ROCKWALL, TX 75087

PORTOFINO DRIVE LLC 2266 LAFAYETTE LANDING HEATH, TX 75032

VAZQUEZ EDWIN J 2270 WATER WAY ROCKWALL, TX 75087

FALETTO DARRYL D 2275 GARDEN CREST DR ROCKWALL, TX 75087

MORGAN WILLIAM E & MARIAN G 2280 SHORECREST DR ROCKWALL, TX 75087

WISEMAN CAREY STEPHEN AND REBECCA DENESE 2285 FALLS VIEW DRIVE ROCKWALL, TX 75087

> RESIDENT 2290 GARDEN CREST DR ROCKWALL, TX 75087

FRANCES B STINNETT REVOCABLE TRUST FRANCES BELK STINNETT- TRUSTEE 2250 GARDEN CREST DRIVE ROCKWALL, TX 75087

PEACOCK DONALD AND MEGAN 2255 FALLS VIEW DR ROCKWALL, TX 75087

THOMAS NATHAN & APRIL 2260 SHORECREST DRIVE ROCKWALL, TX 75087

KRATZ WILLIAM 2265 GARDEN CREST DR ROCKWALL, TX 75087

CORBELL TAMMIE 2270 GARDEN CREST DR ROCKWALL, TX 75087

BOOKER JON 2271 LAFAYETTE LANDING ROCKWALL, TX 75032

MIZE CAROLYN 2275 SHORECREST DR ROCKWALL, TX 75087

SEATON GREGORY B AND KAYLA E 2280 WATER WAY ROCKWALL, TX 75087

KRAWIETZ LUKE & CYNTHIA 2285 GARDEN CREST DR ROCKWALL, TX 75087

CHRISTIAN JOHN CASEY 2290 WATER WAY ROCKWALL, TX 75087 COERVER HOLLY H 2250 WATER WAY ROCKWALL, TX 75087

GLENN JOHN AND CHRISHTAN 2255 GARDEN CREST DR ROCKWALL, TX 75087

RADCLIFF DAVID M & MICHELLE L 2260 WATER WAY ROCKWALL, TX 75087

> NESKOVIC BRANO & RADA 2265 SHORECREST DR ROCKWALL, TX 75087

GARCIA MARY A 2270 SHORECREST DR ROCKWALL, TX 75087

BUSTOS SONYA 2275 FALLS DRIVE ROCKWALL, TX 75087

RESIDENT 2280 GARDEN CREST DR ROCKWALL, TX 75087

WISEMAN CAREY S AND REBECCA 2285 FALLS VIEW DR ROCKWALL, TX 75087

HOLLOWAY GREGORY & TERRY 2285 SHORECREST DR ROCKWALL, TX 75087

CRUMP ERIKA B & ALRED T IV 2295 FALLS VIEW DRIVE ROCKWALL, TX 75087 WAGNER STACY L 2295 GARDEN CREST DR ROCKWALL, TX 75087

KNIGHT KENNY 2300 WATER WAY ROCKWALL, TX 75087

RESIDENT 2305 FALLS VIEW DR ROCKWALL, TX 75087

SILVA DAVID & SHEILA 2305 GOLD COAST CT ROCKWALL, TX 75087

ROBERT J MINBIOLE & ROSEMARY S MINBIOLE REVOCABLE LIVING TRUST ROBERT J MINBIOLE & ROSEMARY S MINBIOLE, TRUSTEES 2305 SHOAL CREEK LANE ROCKWALL, TX 75087

> BEHNE DONALD P & LISA R 2310 WATER WAY ROCKWALL, TX 75087

RESIDENT 2315 FALLS VIEW DR ROCKWALL, TX 75087

SIEG JEFFREY P AND REBECCA L 2315 GOLD COAST CT ROCKWALL, TX 75087

CALHOUN JACKIE III & JOY 2320 SHOAL CREEK LANE ROCKWALL, TX 75087

BRISCOE OIL INC 2323 STEVENS RD ROCKWALL, TX 75032 POLK JEREMY DON & JENNIFER SHAE 2300 GOLD COAST COURT ROCKWALL, TX 75087

> FISCHER PAUL A II AND JANE 2301 WATER WAY ROCKWALL, TX 75087

RILEY DANA J AND RICHARD E 2305 CRESTLAKE DR ROCKWALL, TX 75087

MULLIKEN MATTHEW S & ELLIE T 2305 LAKE FOREST DR ROCKWALL, TX 75087

> RESIDENT 2310 GOLD COAST CT ROCKWALL, TX 75087

RICH JOANNA AND ADAM RICH 2311 WATER WAY ROCKWALL, TX 75087

RESIDENT 2315 GARDEN CREST DR ROCKWALL, TX 75087

MCMILLAN MICHAEL T 2315 SHOAL CREEK LANE ROCKWALL, TX 75087

FREEMAN ROBERT PEYTON & TERESA L 2320 WATER WAY ROCKWALL, TX 75087

> RESIDENT 2325 FALLS VIEW DR ROCKWALL, TX 75087

MORGENTHALER EDWARD P 2300 SHOAL CREEK LN ROCKWALL, TX 75087

ALBRECHT ALEXANDER 2301 WHITNEY BAY DR ROCKWALL, TX 75087

STEGMAN STACIE AND JOSHUA 2305 GARDEN CREST DR ROCKWALL, TX 75087

WATSON DANIEL L AND JANIS A 2305 SADDLEBROOK LN ROCKWALL, TX 75087

> RESIDENT 2310 SHOAL CREEK LN ROCKWALL, TX 75087

MILNER LYNNE HARBART 2312 SERENITY LN ROCKWALL, TX 75032

BENTON JOHN 2315 CRESTLAKE DRIVE ROCKWALL, TX 75087

BAILEY JOHN BRANDON & MARESA RAMOS 2320 GOLD COAST COURT ROCKWALL, TX 75087

> OBRYAN LINDA 2321 WATER WAY ROCKWALL, TX 75087

RESIDENT 2325 SHOAL CREEK LN ROCKWALL, TX 75087

Page 116 of 510

MILLIGAN GINGER LYNNETTE & ROBERT WILLIAM 2325 CRESTLAKE DR ROCKWALL, TX 75087

> ALCORN DAVID E AND DAYSHA A CRAIN 2325 GOLD COAST COURT ROCKWALL, TX 75087

> HOLT DAYLAN & JENNIFER 2330 GOLD COAST COURT ROCKWALL, TX 75087

BARSOUM GABRIEL AND BARAAT JAMIEL ALFAHEL 2330 WATER WAY ROCKWALL, TX 75087

> ENGLE ROBERT AND SHANNON 2335 DESERT FALLS LANE ROCKWALL, TX 75087

HOLMES JOHN ROGER & MARILYN L 2335 SHORECREST DR ROCKWALL, TX 75087

FORMAN JOSEPH & ELIZABETH 2340 SHORECREST DR ROCKWALL, TX 75087

BARKELEW JOSEPH MATTHEW 2345 CRESTLAKE DR ROCKWALL, TX 75087

REESE DENNIS P & GLORIA K 2345 LAKE FOREST DR ROCKWALL, TX 75087

COKER SUZANNE & WESLEY C 2350 DESERT FALLS LN ROCKWALL, TX 75087 LIPPEL EVERRETT AND DANA 2325 DESERT FALLS ROCKWALL, TX 75087

RICHEY MICHAEL D AND TAMIE L 233 RIDGE POINT DR HEATH, TX 75126

TWEDELL ELIZABETH AND MATTHEW 2330 SHOAL CREEK LN ROCKWALL, TX 75087

> RESIDENT 2331 WATER WAY ROCKWALL, TX 75087

PACOT SCOTT TREVOR AND MICHELLE BROUSSARD-PACOT 2335 FALLS VIEW DR ROCKWALL, TX 75087

SWANSON AARON J & PRISCILLA 2340 DESERT FALLAS LN ROCKWALL, TX 75087

ENGLAND JESSE AND MEREDITH 2340 WATER WAY ROCKWALL, TX 75087

HICKEY COLIN P & CAROLYN G 2345 DESERT FALLS LANE ROCKWALL, TX 75087

> MARTIN PHYLLIS A 2345 SHOAL CREEK LN ROCKWALL, TX 75087

DANIEL ANDREW AND KATHARINE 2350 SHOAL CREEK ROCKWALL, TX 75087 CONFIDENTIAL 2325 GARDEN CREST DR ROCKWALL, TX 75087

TOWLES JEFFREY AND STEPHANIE TOWLES 2330 DESERT FALLS LANE ROCKWALL, TX 75087

BROWN AARON ETUX 2330 SHORECREST DR ROCKWALL, TX 75087

KING JON JOSHUA 2335 CRESTLAKE DRIVE ROCKWALL, TX 75087

BROWN CINDY AND ROBERT 2335 SHOAL CREEK ROCKWALL, TX 75087

CERVANTES JOSE AND ALEJANDRA 2340 SHOAL CREEK LN ROCKWALL, TX 75087

NORTHCUTT TERRY C & JANET R 2341 WATER WAY ROCKWALL, TX 75087

CONDREN ROBERT & SHEILA 2345 FALLS VIEW DR ROCKWALL, TX 75087

CDEBACA CHRISTI W & BRIAN P 2345 SHORECREST DR ROCKWALL, TX 75087

> WEIR STEVEN CRAIG 2350 SHORECREST DR ROCKWALL, TX 75087

SAMARAS GREGORY S & MEREDITH D 2351 WATER WAY ROCKWALL, TX 75087

> DECKER JOE & ELIZABETH 2355 SHOAL CREEK LN ROCKWALL, TX 75087

FITZPATRICK ADAM AND SARAH 2360 LAKE FOREST DRIVE ROCKWALL, TX 75087

BORAWSKI PHILIP M AND TERRI R STCLAIR 2361 WATER WAY ROCKWALL, TX 75087

> RAGNO LINDA L 2365 FALLS VIEW DR ROCKWALL, TX 75087

PATTERSON DAVID W 2370 DESERT FALLS LN ROCKWALL, TX 75087

SINUTKO JOHN & NANCY BEVERLY 2375 FALLS VIEW DRIVE ROCKWALL, TX 75087

> EDWARDS MORGAN AND CHANCE WOOD 2380 SHORECREST DRIVE ROCKWALL, TX 75087

> PINE ROBERT E & ELLEN R 2390 DESERT FALLS LN ROCKWALL, TX 75087

HUNT ROBERT WESLEY & INES VALENTINA 2390 WATER WAY ROCKWALL, TX 75087 MCGEE CHARLES E AND SHANNON L 2355 DESERT FALLS LANE ROCKWALL, TX 75087

GONZALEZ MARTIN N & ANGELA D 2355 SHORECREST DRIVE ROCKWALL, TX 75087

COUGHLIN JOHN & LYNETTE 2360 SHORECREST DR ROCKWALL, TX 75087

WINKLER LIVING TRUST MAGNOLIA L WINKLER- TRUSTEE 2365 DESERT FALLS LANE ROCKWALL, TX 75087

HOLLOWAY WILLIAM DAVID & LISA K 2365 LAKE FOREST DRIVE ROCKWALL, TX 75087

> CONFIDENTIAL 2370 SHORECREST DR ROCKWALL, TX 75087

HOLT KELLY AND TAMARA LYNN 2375 LAKE FOREST DRIVE ROCKWALL, TX 75087

> YARBROUGH JAMES S 2380 WATER WAY ROCKWALL, TX 75087

REED CARA M 2390 SHORECREST DR ROCKWALL, TX 75087

COBLE JONATHAN B 2395 FALLS VIEW DR ROCKWALL, TX 75087 WHITE BRADY D AND SARAH E 2355 FALLS VIEW DRIVE ROCKWALL, TX 75087

JOHNSON BRIAN W & STEPHANIE KAHN 2360 DESERT FALLS LN ROCKWALL, TX 75087

> DILLON JOSEPH W & TILLERI F 2360 WATER WAY ROCKWALL, TX 75087

> > RAGNO LINDA L 2365 FALLS VIEW DR ROCKWALL, TX 75087

> > KHATER CHARLES J 2368 E FM 552 ROCKWALL, TX 75087

DONHAM BRENT L & ELESA H 2370 WATER WAY ROCKWALL, TX 75087

PERRY ALLEN D AND KAREN S 2380 DESERT FALLS LN ROCKWALL, TX 75087

GEISINGER MATT D & JOYCE O 2385 FALLS VIEW DR ROCKWALL, TX 75087

HUNT INES V & ROBERT W 2390 WATER WAY ROCKWALL, TX 75087

AMH 2015-2 BORROWER LLC 23975 PARK SORRENTO SUITE 300 CALABASAS, CA 91302

Page 118 of 510

AMERICAN HOMES 4 RENT PROPERTIES EIGHT LLC 23975 PARK SORRENTO SUITE 300 CALABASAS, CA 91302

> RAY DUSTIN K & JORDAN E 2400 SHORECREST DRIVE ROCKWALL, TX 75087

ARNEY TONI GALE AND JEFFREY M FEYERHERM 2405 SHOAL CREEK LANE ROCKWALL, TX 75087

CONFIDENTIAL 2410 WATER WAY ROCKWALL, TX 75087

DANIEL BILLY AND SHERRY 2420 SHORECREST DR ROCKWALL, TX 75087

MATHSON KATHLEEN G 2430 SHORECREST DR ROCKWALL, TX 75087

WARE WILSON G & CARRIE L 2440 SHORECREST DR ROCKWALL, TX 75087

STEVENSON BENJAMIN AND LAUREN 2450 SHORECREST DRIVE ROCKWALL, TX 75087

KEITH MACKENZIE D & KERRY S 2470 SHORECREST DRIVE ROCKWALL, TX 75087

> DEVLIN MARY RACHEL 249 CRAFTS ST NEWTON, MA 2460

PINK DALLAS LLC 240 WILLOWCREST ROCKWALL, TX 75032

LAMB KELLY 2400 WATER WAY ROCKWALL, TX 75087

RESIDENT 2410 SHORECREST DR ROCKWALL, TX 75087

SMITH STOVE L III AND AMY ONOFRIO-SMITH 2415 FALLS VIEW DR ROCKWALL, TX 75087

> STARR RICHARD 2420 WATER WAY ROCKWALL, TX 75087

FASELER BRIAN J AND JENNIFER R 2430 WATER WAY ROCKWALL, TX 75087

> STRUNCK LYNDALL 2440 WATER WAY ROCKWALL, TX 75087

RESIDENT 2460 SHORECREST DR ROCKWALL, TX 75087

PARKER CEMETERY C/O BARBARA WILLESS 2471 FM 1141 ROCKWALL, TX 75087

WHITE RICHARD A 2490 SHORECREST DR ROCKWALL, TX 75087 RESIDENT 2400 DESERT FALLS LN ROCKWALL, TX 75087

DUGGAN JOEL D & MELBA L 2405 FALLS VIEW DR ROCKWALL, TX 75087

PORTER JON E & KAREN K 2410 DESERT FALLS LN ROCKWALL, TX 75087

RITTER DAVID AND HERMI 2415 SHOAL CREEK LANE ROCKWALL, TX 75087

HAYES WILLIAM AND PATRICIA HAYES 2425 SHOAL CREEK LN ROCKWALL, TX 75087

BARDWELL MICHAEL G & MARSHA L 2435 SHOAL CREEK LN ROCKWALL, TX 75087

> FRITZ COREY F & SUSAN D 2445 SHOAL CREEK LN ROCKWALL, TX 75087

QUAN HONG 2469 SLEEPY HOLLOW TRL FRISCO, TX 75034

MUNN ROBERT W & MARCIA C 2480 SHORECREST DR ROCKWALL, TX 75087

THE BRANCH OFFICE PROPERTIES LLC C/O WILLIAM BRANCH 25 NOBLE COURT HEATH, TX 75032 MCLAUGHLIN BRETT AND LEIGH 2500 DESERT FALLS LANE ROCKWALL, TX 75087

TETER ERIC JASON AND MELANIE ANN 2510 SHORECREST DRIVE ROCKWALL, TX 75087

FREDERICKS GARY AND CHRISTINE 2530 SHORECREST DRIVE ROCKWALL, TX 75087

GOTROCKS PROPERTIES LLC ATTN: GENE COOPER, MANAGER 2560 TECHNOLOGY DRIVE SUITE 100 PLANO, TX 75074

> BURKEY DARBY D 2585 DESERT FALLS LANE ROCKWALL, TX 75087

SCHAMBER DAVID & SORAYA 2600 DESERT FALLS LN ROCKWALL, TX 75087

> YANG RICHARD 2605 DESERT FALLS LN ROCKWALL, TX 75087

MITCHELL AND AMY COOK LIVING TRUST MITCHELL V COOK AND AMY V DAVIS COOK-TRUSTEES 2610 MIRAGE LANE ROCKWALL, TX 75087

> RESIDENT 2620 NOVA PARK CT ROCKWALL, TX 75087

GORDON REVOCABLE TRUST 2620 MIRAGE LN ROCKWALL, TX 75087 NIEBLA OYUKI 2500 SHORECREST DRIVE ROCKWALL, TX 75087

MEDINA MANUELA AND MARIA DEL CARMEN MONTANA 2513 CHANTILLY CT HEATH, TX 75032

COLON STEPHEN AND JULIENNE 2530 WATER WAY ROCKWALL, TX 75087

CUPP MARCUS D AND TRACY DEE KERR 2565 DESERT FALLS LN ROCKWALL, TX 75087

> GALLAGHER JAMES E & RENA J 2595 DESERT FALLS LN ROCKWALL, TX 75087

> > LOPEZ SYLVIA A 2600 EGANRIDGE LN ROCKWALL, TX 75087

RESIDENT 2610 ARGYLE SHORE DR ROCKWALL, TX 75087

RESIDENT 2611 NOVA PARK CT ROCKWALL, TX 75087

BENDA LINDSEY ANN 2620 ARGYLE SHORE DRIVE ROCKWALL, TX 75087

PEPPER-FARRIS JO ANN 2621 EGANRIDGE LN ROCKWALL, TX 75087 ELLIOTT JOEL S & SHARON KIM 2510 DESERT FALLS LANE ROCKWALL, TX 75087

> RILEY TONY & KATHY 2520 SHORECREST DR ROCKWALL, TX 75087

HARRIS FAMILY LIVING TRUST MARLENE & NORMAN HARRIS TRUSTEES 25534 WEST COLETTE WAY CALABASAS, CA 91364

> LIECHTY HOMES INC 258 WINDY LN ROCKWALL, TX 75087

RESIDENT 2600 CHAMPIONS DR ROCKWALL, TX 75087

RESIDENT 2601 NOVA PARK CT ROCKWALL, TX 75087

STELZER PATTI J 2610 EGANRIDGE LN ROCKWALL, TX 75087

BRIGGS THOMAS & KARLA 2615 DESERT FALLS LANE ROCKWALL, TX 75087

PEARSON JEREMY 2620 EGANRIDGE LANE ROCKWALL, TX 75087

TAUSS RYAN BENTON AND JENNIFER LYNN 2621 NOVA PARK CT ROCKWALL, TX 75087

HIGGINS JACOB AND CORI SUZANNE 2625 DESERT FALLS LANE ROCKWALL, TX 75087

RESIDENT 2630 NOVA PARK CT ROCKWALL, TX 75087 GANT WENDY 2630 ARGYLE SHORE DRIVE ROCKWALL, TX 75087

MCMULLIN GRANVILLE 2630 EGANRIDGE LN ROCKWALL, TX 75087 SHELBURNE CHARLES J AND STACY H SHELBURNE 2630 MIRAGE LANE ROCKWALL, TX 75087

NEILL JEFFREY & ASHLEI C 2631 EGANRIDGE LN ROCKWALL, TX 75087 FRANKENFIELD DIANA & JASON 2635 DESERT FALLS LANE ROCKWALL, TX 75087

> TRAHAN JASON 2640 MIRAGE LANE ROCKWALL, TX 75087

> HABER TRAVIS 2641 NOVA PARK CT ROCKWALL, TX 75087

> RESIDENT 2650 NOVA PARK CT ROCKWALL, TX 75087

WERCHAN CONNIE 2650 EGANRIDGE LN ROCKWALL, TX 75087

RESIDENT 2651 EGANRIDGE LN ROCKWALL, TX 75087

MUELLER LUCILLE M 2660 EGANRIDGE LANE ROCKWALL, TX 75087

RESIDENT 2661 NOVA PARK CT ROCKWALL, TX 75087

RESIDENT 2670 EGANRIDGE LN ROCKWALL, TX 75087

BRIDGER CHRISTOPHER J AND WENDY L 2670 NOVA PARK COURT ROCKWALL, TX 75087 RIGGS ROBERT THOMAS & NOELLE MARIE 2640 ARGYLE SHORE DRIVE ROCKWALL, TX 75087

EVANS MICHAEL J AND CHERYL A 2640 NOVA PARK COURT ROCKWALL, TX 75087

> RESIDENT 2645 DESERT FALLS LN ROCKWALL, TX 75087

SHORES ON LAKE RAY HUBBARD HOME OWNERS ASSOCIATION 2650 CHAMPIONS ROCKWALL, TX 75087

> DUNNIGAN MICHAEL 2650 FERN VALLEY LN ROCKWALL, TX 75087

SCOTT CANDACE ANGELL RICHARDSON AND WADE ASHLEY 2651 NOVA PARK CT ROCKWALL, TX 75087

> STOVALL HUGH & BETTY JO 2660 FERN VALLEY LN ROCKWALL, TX 75087

BRITT CHRISTINA S & HUGH A 2661 EGANRIDGE LN ROCKWALL, TX 75087

> RESIDENT 2670 FERN VALLEY LN ROCKWALL, TX 75087

RESIDENT 2671 NOVA PARK CT ROCKWALL, TX 75087 SMITH KEVIN D 2640 EGANRIDGE LN ROCKWALL, TX 75087

HENRY MICHAEL & JENNIFER 2641 EGANRIDGE LN ROCKWALL, TX 75087

RESIDENT 2650 ARGYLE SHORE DR ROCKWALL, TX 75087

THE SHORES ON LAKE RAY HUBBARD OWNERS ASSOCIATION INC 2650 CHAMPIONS ROCKWALL, TX 75087

> DINH KIM OANH THI & KHOI NGUYEN DANG 2650 MIRAGE LN ROCKWALL, TX 75087

RESIDENT 2660 NOVA PARK CT ROCKWALL, TX 75087

LOUTHAN KELSEY N 2660 MIRAGE LANE ROCKWALL, TX 75087

YOUNG GARY L AND JENNIFER E CAWTHON 2665 FERN VALLEY LN ROCKWALL, TX 75087

> RESIDENT 2670 MIRAGE LN ROCKWALL, TX 75087

CREBS TIFFANY MARY 2671 EGANRIDGE LANE ROCKWALL, TX 75087 RESIDENT 2680 EGANRIDGE LN ROCKWALL, TX 75087

MCKINNEY JUDY ANN LIPPERT 2681 EGANRIDGE LANE ROCKWALL, TX 75087

KOWALCYK NICHOLAS & RACHEL 2690 EGANRIDGE LN ROCKWALL, TX 75087

> RESIDENT 2691 EGANRIDGE LN ROCKWALL, TX 75087

JOLLEY LOIS MAYNO 2700 FERN VALLEY LN ROCKWALL, TX 75087

PARKS NADINE R 2701 NOVA PARK CT ROCKWALL, TX 75087

CABALLERO MELISSA ANNE 2710 EGANRIDGE LANE ROCKWALL, TX 75087

DILBECK JAMES SCOTT AND HILLARY ANN 2711 EGANRIDGE LN ROCKWALL, TX 75087

MAXWELL KRISTIN R AND NATHANIEL A 2720 FERN VALLEY LN ROCKWALL, TX 75087

> CARROLL CALVIN AND MARIA 2721 NOVA PARK COURT ROCKWALL, TX 75087

RESIDENT 2680 FERN VALLEY LN ROCKWALL, TX 75087

WILLIAMS TAYLOR L AND GWENDOLYN E 2681 NOVA PARK CT ROCKWALL, TX 75087

> MORGAN ELLEN IONE 2690 FERN VALLEY LN ROCKWALL, TX 75087

GALYON KELLY MELISSA 2691 NOVA PARK CT ROCKWALL, TX 75087

CARRIS RONALD WILLIAM 2700 NOVA PARK CT ROCKWALL, TX 75087

COLLIER CASEY JAMES 2705 FERN VALLEY LANE ROCKWALL, TX 75087

WOUDWYK TYLER AND ANDREA L CROASDALE WOUDWYK 2710 FERN VALLEY LN ROCKWALL, TX 75087

> MICHIE JOHN D & PHYLLIS R 2711 NOVA PARK CT ROCKWALL, TX 75087

> > IZAK MARY L 2720 NOVA PARK CT ROCKWALL, TX 75087

RESIDENT 2730 EGANRIDGE LN ROCKWALL, TX 75087 FRANKS JOHN D & JESSICA 2680 NOVA PARK CT ROCKWALL, TX 75087

WEISS WALTER J & AURELIA JOANN 2685 FERN VALLEY LN ROCKWALL, TX 75087

> JERNIGAN WILLIAM CHAD 2690 NOVA PARK COURT ROCKWALL, TX 75087

RESIDENT 2700 EGANRIDGE LN ROCKWALL, TX 75087

RESIDENT 2701 EGANRIDGE LN ROCKWALL, TX 75087

HAWKINS JIMMY & MARY ANN 2710 CLUBVIEW DR ROCKWALL, TX 75087

THOMAS PATIENCE AND JAMES 2710 NOVA PARK ROCKWALL, TX 75087

> RESIDENT 2720 EGANRIDGE LN ROCKWALL, TX 75087

PANOS HELEN 2721 EGANRIDGE LN ROCKWALL, TX 75087

MATHEW DANIEL AND EMILIE MENDALA-MATHEW 2730 FERN VALLEY LANE ROCKWALL, TX 75087 SAENZ RICHARD GEORGE AND BERNADINE 2730 NOVA PARK CT ROCKWALL, TX 75087

> RESIDENT 2740 EGANRIDGE LN ROCKWALL, TX 75087

WOODDELL SCOTT W AND DEBBIE L 2741 NOVA PARK CT ROCKWALL, TX 75087

POULSON LESLIE C & CAROL D 2760 FERN VALLEY LN ROCKWALL, TX 75087

ABC FINANCING INVESTMENT & HOLDING LLC 28 RUE PRINCIPALE 67160 ALTENSTADT FRANCE,

> HENRIQUEZ ERICK J ASHLEY NICOLE ONEY 2802 EMBERWOOD DR GARLAND, TX 75043

LANGSTON ELAINA AND TIMOTHY 2830 EAGEN RIDGE LN ROCKWALL, TX 75087

> RESIDENT 2845 EGANRIDGE LN ROCKWALL, TX 75087

RESIDENT 2865 EGANRIDGE LN ROCKWALL, TX 75087

RESIDENT 3005 N GOLIAD ST ROCKWALL, TX 75087 NIEBUR ALAN R & COURTNEY 2731 EGANRIDGE LN ROCKWALL, TX 75087

> RICH JENNIFER A 2740 FERN VALLEY LN ROCKWALL, TX 75087

> RESIDENT 2750 EGANRIDGE LN ROCKWALL, TX 75087

WEATHERFORD CONNIE 2770 FERN VALLEY LANE ROCKWALL, TX 75087

MERRILL NOLAN 2800 EGANRIDGE LN ROCKWALL, TX 75087

LAZORKO JACOB & SHAWNA LAZORKO 2820 EGANRIDGE LN ROCKWALL, TX 75087

> DOORNEK JORDAN 2835 EGANRIDGE LANE ROCKWALL, TX 75087

GRUBBS BEN R & SHIRLEY J 2855 EGANRIDGE LN ROCKWALL, TX 75087

WESLEY RANDALL & CYNTHIA 2937 SAN DIEGO DRIVE DALLAS, TX 75228

RESIDENT 3009 N GOLIAD ROCKWALL, TX 75087 DELLA FRANK E II 2731 NOVA PARK COURT ROCKWALL, TX 75087

NABI HOSNI A & LYNN 2740 NOVA PARK CT ROCKWALL, TX 75087

RESIDENT 2750 FERN VALLEY LN ROCKWALL, TX 75087

LAWSON JAMES W & SARAH 2780 FERN VALLEY LANE ROCKWALL, TX 75087

HODGES BARBARA 2800 FERN VALLEY LANE ROCKWALL, TX 75087

KECK MELISSA M 2825 EGANRIDGE LANE ROCKWALL, TX 75087

RESIDENT 2840 EGANRIDGE LN ROCKWALL, TX 75087

BARRON RODOLFO & KRISTIN M 2860 EGANRIDGE LANE ROCKWALL, TX 75087

WATSON CAROLYN J 300 MCCREARY RD #2023 WYLIE, TX 75098

CUNNINGHAM CURTIS AND KIMBERLY 301 WOODED TRL ROCKWALL, TX 75087

Page 124 of 510

CLARK TROY & JANICE 3025 N GOLIAD ST ROCKWALL, TX 75087

GREER PATRICIA L 3031 N GOLIAD ST ROCKWALL, TX 75087

RESIDENT 3045 N GOLIAD RD ROCKWALL, TX 75087

FERGUSON DAVEY L & SHIRLEY C DAVID W FERGUSON AS JOINT TENANTS 3055 N GOLIAD ST ROCKWALL, TX 75087

THE STEED FAMILY LIVING TRUST JASON STEED AND NATALIE MARIE STEED -TRUSTEES 3065 N GOLIAD ST ROCKWALL, TX 75087

BURTON RICHARD E AND MARGARET H 3090 N GOLIAD ST #828102 ROCKWALL, TX 75087

STRACHAN GREGORY & CAITLYN 3300 ROSWELL RD NW UNIT 5324 ATLANTA, GA 30305

> M13 PROPERTIES LLC 3494 N STODGHILL RD FATE, TX 75087

SELMAN ENTERPRISES INC 3612 HILLTOP CIR ROCKWALL, TX 75087

CITY OF ROCKWALL ATTN;MARY SMITH 385 S GOLIAD ST ROCKWALL, TX 75087 ROSS JODY ALAN & KAREY 3027 N GOLIAD ST ROCKWALL, TX 75087

RESIDENT 3031 N GOLIAD ST ROCKWALL, TX 75087

LAM PROPERTY 3051 N GOLIAD ST ROCKWALL, TX 75087

WEST JEFFREY A & CHANTEL M 3059 N GOLIAD STREET ROCKWALL, TX 75087

STEED JASON & NATALIE MARIE 3065 N GOLIAD STREET ROCKWALL, TX 75087

> PINEHURST SHORES LLC 3105 LIVE OAK DR ROWLETT, TX 75088

SHATSWELL RICHARD & CHRISTINE 3307 WHITELEY RD WYLIE, TX 75098

> RESIDENT 350 DALTON ROAD ROCKWALL, TX 75087

SELMAN ENTERPRISES INC 3612 HILLTOP CIR ROCKWALL, TX 75087

GREENLEE JAMES JR AND ANTOINETTE 4047 I-30 CADDO MILLS, TX 75135 RESIDENT 3029 N GOLIAD ST ROCKWALL, TX 75087

GREER TIMOTHY K 3033 N GOLIAD ROCKWALL, TX 75087

STONE DAVID 3053 N GOLIAD ST ROCKWALL, TX 75087

MARKEE DAVID E & SUSAN M 3064 WILD ORCHID LN BURTON, MI 48519

LIU JOHN AND CONNIE Q 3069 N GOLIAD ROCKWALL, TX 75087

MITCHELL STEPHEN NEAL & DEBORAH ELAINE 324 AME LANE ROYSE CITY, TX 75189

> WATTS ANGELA & DAVID 3345 SOUTHLAKE AVE BATON ROUGE, LA 70810

SULLIVAN PATRICK 3562 OAK CLIFF DR FALLBROOK, CA 92028

MALCHEV CHARLES G & IVANKA 3635 NAVARRO WAY FRISCO, TX 75034

CARTER RICHARD W AND JODY 406 MCKINZIE PL ROCKWALL, TX 75087 DAVENPORT RENTAL PROPERTIES - SERIES 200 DARRIN DRIVE 407 CASTLE PINES DRIVE HEATH, TX 75032

> OPENDOOR PROPERTY TRUST I 410 N SCOTTSDALE RD STE 1600 TEMPE, AZ 85281

> > HAURY NORMAN L & SHANNON R BOSTON 4186 RAVENBANK DR ROCKWALL, TX 75087

GU HUI 430 S 14TH ST SAN JOSE, CA 95112

GOODWIN FAMILY REVOCABLE TRUST 4559 LANDEROS AVE LA VERNE, CA 91750

AFFINITY DEVELOPMENT COMPANY LLC 480 WILDWOOD FOREST DRIVE SUITE 801 THE WOODLANDS, TX 77380

> SIEGELMAN LORI GOODWIN 4936 COUNTY ROAD 312B CLEBURNE, TX 76031

CURTIS JOSEPH & THERESA 500 SHADOW OAKS CT ROCKWALL, TX 75087

ZOPP THOMAS M & MITZI ANN 502 BENDING OAKS TRL ROCKWALL, TX 75087

OPEN HOUSE TEXAS REALTY & INVESTMENTS LLC 5050 QUORUM DR #225 DALLAS, TX 75254 RESIDENT 408 MCKINZIE PL ROCKWALL, TX 75087

OPENDOOR PROPERTY TRUST I, A DELAWARE STATUTORY TRUST 410 N SCOTTSDALE RD SUITE 1600 TEMPE, AZ 85281

> BRYANT ROBERT W AND JANET R 420 BIRCH LANE RICHARDSON, TX 75081

SANDERS DORIS A & JOE C 4400 BEACON PLACE PARKWAY APT 2806 TUSCALOOSA, AL 35405

> YANG BO AND YUE HU 4651 S CUSTER ROAD #2211 MCKINNEY, TX 75070

MELARA RUTH AND TATYANA VELASQUEZ 489 BENDING OAK TRAIL ROCKWALL, TX 75087

CONFIDENTIAL 495 BENDING OAKS TRL ROCKWALL, TX 75087

ALTO ASSET COMPANY 2 LLC 5001 PLAZA ON THE LAKE SUITE 200 AUSTIN, TX 78746

2011 WILCOX-HYUM FAMILY TRUST ERIC C WILCOX AND JENNY K HYUN 5037 RHONDA DRIVE SAN JOSE, CA 95129

HAYASHI MASATOSHI 5050 QUORUM DRIVE SUITE 225 DALLAS, TX 75254 MASON KEITH AND ANN MARIE MASON 410 MCKENZIE PLACE ROCKWALL, TX 75087

OSBORNE JAMES 410 N SCOTTSDALE RD STE 1600 TEMPE, AZ 85288

GODINES MANUEL & ANNA 4255 N HAMLIN AVE CHICAGO, IL 60618

> RESIDENT 450 W QUAIL RUN RD ROCKWALL, TX 75087

SWAN DANIEL AND CAMILLE 471 MONTEREY DR ROCKWALL, TX 75087

NEIGHBORS LEONARD V AND LINDA L 490 BENDING OAKS ROCKWALL, TX 75087

TOWELL KEITH R AND MARTHA M 496 BENDING OAKS TRAIL ROCKWALL, TX 75087

> RESIDENT 501 BENDING OAKS TR ROCKWALL, TX 75087

ARRIAGA HENRY 505 HIDDEN OAK LN ROCKWALL, TX 75087

RESIDENT 506 SHADOW OAKS CT ROCKWALL, TX 75087 BORN SHELLEY L 507 BENDING OAKS TRAIL ROCKWALL, TX 75087

JASMAN JAMES BLAKE 511 HIDDEN OAK LN ROCKWALL, TX 75087

PHAM DAN Q 5158 COUNTY ROAD 3115 CAMPBELL, TX 75422

MOORE RICHARD DOUGLAS AND CAROLYN ANN 519 EAST I-30 PMB 705 ROCKWALL, TX 75087

> RESIDENT 525 SHADOW OAKS CT ROCKWALL, TX 75087

CORTEZ GERRE L 531 HIDDEN OAK LANE ROCKWALL, TX 75087

SAPUTA DUANE & MONICA 536 HIDDEN OAK LN ROCKWALL, TX 75087

SCOTT WILLIAM F & PATRICIA R 538 TALL OAKS PL ROCKWALL, TX 75087

P V REAL ESTATE HOLDINGS SERIES LLC SERIES C 540 NANCE RD SUNNYVALE, TX 75182

> NADIR LADONNA AND BARBARA MATHIS 544 TALL OAKS PLACE ROCKWALL, TX 75087

HASSAN IBRAHIM AND LATIFAT 5090 BERLIN PLACE DULLES, VA 20189

SARMIENTO FAMILY LIV REV TRUST FRANCIS H SARMIENTO - BENEFICIARY 513 BENDING OAKS TRL ROCKWALL, TX 75087

> RESIDENT 517 SHADOW OAKS CT ROCKWALL, TX 75087

MURRAY NANCY J 519 HIDDEN OAK LN ROCKWALL, TX 75087

FITZGERALD GLORIA J MCWHIRTER & DON 525 HIDDEN OAK LANE ROCKWALL, TX 75087

BOSTROM DAVID MATTHEW & RACHEL 533 SHADOW OAKS CT ROCKWALL, TX 75087

> HOLLAND RODNEY B 536 LOMA VISTA HEATH, TX 75032

WALN IRMA SUE REVOCABLE LIVING TRUST 539 TALL OAKS PL ROCKWALL, TX 75087

> HAYES MELANIE S 542 HIDDEN OAK LN ROCKWALL, TX 75087

VASQUEZ GLORIA 545 TALL OAKS PL ROCKWALL, TX 75087 RESIDENT 510 BENDING OAKS TR ROCKWALL, TX 75087

JOHNSON NATALIE K 514 SHADOW OAKS COURT ROCKWALL, TX 75087

DAYMAN DENNIS & JENNIFER 519 CELLARS CT ROCKWALL, TX 75087

ZANDOMENI GABRIELA M AND ARIEL A QUIROGA 524 WILLOW SPRINGS DR HEATH, TX 75032

JUAREZ CORAL AND JOSE A 530 HIDDEN OAK LN ROCKWALL, TX 75087

THIRION MARK P & ELIZABETH 533 TALL OAKS PL ROCKWALL, TX 75087

> COLE MARK A 537 HIDDEN OAK LN ROCKWALL, TX 75087

P V REAL ESTATE HOLDINGS SERIES LLC SERIES B 540 NANCE RD SUNNYVALE, TX 75182

> FOSTER MICHAEL A 543 HIDDEN OAK LANE ROCKWALL, TX 75087

RESIDENT 548 HIDDEN OAK LN ROCKWALL, TX 75087 MARSH SABREANA SMITH AND MATTHEW W 549 HIDDEN OAK LN ROCKWALL, TX 75087

S HAYS FAMILY PARTNERSHIP LTD 555 LONE RIDER CT ROCKWALL, TX 75087

SALTZMAN DANIEL 5620 S COLONY BLVD APT 810 THE COLONY, TX 75056

ASHLEY MARGARET P 5805 YACHT CLUB ROCKWALL, TX 75032

DELA TORRE KENNETH C & MARIA CHATU SERRA 6004 AUBURNDALE AVE APT C DALLAS, TX 75205

CAMPBELL DUNCAN AND TIFFANY 629 ARCADIA WAY

KSSMS LLC 6501 YELLOW FLOWER WAY PLANO, TX 75024

HULL JEFFREY C AND CARLA R 659 MISSION DR ROCKWALL, TX 75087

COLLIER JAMES P AND LINDA K 663 MISSION DRIVE ROCKWALL, TX 75087

BLACKWELL DEREK AND CASSIE 667 MISSION DR ROCKWALL, TX 75087

> RESIDENT 670 PRINCETON WAY ROCKWALL, TX 75087

FORESEE MICHAEL D AND JEAN A 6709 BAROLO DRIVE ROWLETT, TX 75088

JOHNSTON KERRY A AND ELIZABETH A 672 BRYN MAHR ROCKWALL, TX 75087

CALVIN AND EMILY CARTER REVOCABLE TRUST CALVIN CARTER AND EMILY CARTER- TRUSTEES **672 PRINCETON WAY** ROCKWALL, TX 75087

HEATH, TX 75032

LALUMIA MICHAEL

6 LEE DRIVE

ROCKWALL, TX 75087

BLACK RICARDO N & LORY C 655 MISSION DR ROCKWALL, TX 75087

CUMMINGS TERRENCE J & CHERYL L 661 MISSION DR ROCKWALL, TX 75087

EBEIER JOHN C & DANIELLE B EBEIER 664 MISSION DR ROCKWALL, TX 75087

GROVES JOSEPH M & MARIE E 668 BRYN MAHR LN ROCKWALL, TX 75087

STUDENNIKOV VITALY AND VLADIMIR STUDENNIKOV AND MARINA **STUDENNIKOVA** 670 BRYN MAHR LN ROCKWALL, TX 75087

> COBB STEPHEN L & MELANIE E 671 BRYN MAHR ROCKWALL, TX 75087

6000 SHEPHERD MOUNTAIN CV UNIT 301 AUSTIN, TX 78730

COSTELLO LISA J

BATEMAN ROBERT L, TRUSTEE ROBERT L BATEMEN REVOCABLE LIVING TRUST 642 SUNCREST CT SHERRARD, IL 61281

> MALONE CLANTON 657 MISSION DR ROCKWALL, TX 75087

GEHAN MICHAEL P & AMY M 6613 SHADY POINT DR PLANO, TX 75024

RAMSEY JAMES & CYNTHIA 665 MISSION DR ROCKWALL, TX 75087

JACKSON TRACY & RETHA 668 MISSION DR ROCKWALL, TX 75087

DAVIS AARON F & AMANDA M 670 MISSION DRIVE ROCKWALL, TX 75087

MEANS AMANDA & AARON 671 PRINCETON WAY ROCKWALL, TX 75087

STEWART KIMBERLYN & CAROLYN 672 ST JOHNS PLACE ROCKWALL, TX 75087

GRAVES JAMES GREGORY & ALISHA DIANE 673 BRYN MAHR LN ROCKWALL, TX 75087

FLYNT MARK A & JOAN L TRUSTEES FLYNT FAMILY LIVING TRUST 674 PRINCETON WAY ROCKWALL, TX 75087

PERKINS RUSSELL AND LESLIE 675 PRINCETON WAY ROCKWALL, TX 75087

NIELSEN MATTHEW GRIFFITH 676 SAINT JOHNS PL ROCKWALL, TX 75087

> OGBONNA OBIOMA 678 PRINCETON WAY ROCKWALL, TX 75087

BARKER CHARLES W & LISA M 680 BRYN MAHR LANE ROCKWALL, TX 75087

POWELL AMANDA AND DUANE 685 SHORES BLVD ROCKWALL, TX 75087

KIRK DAVID AND KATIE CHEY 705 CORNELL DR ROCKWALL, TX 75087

VATS AKHIL AND DEEPTI 709 CORNELL DR ROCKWALL, TX 75087

RESIDENT 7100 ODELL ROCKWALL, TX 75087 BURKHOLDER DANIEL 673 PRINCETON WAY ROCKWALL, TX 75087

MATTESON TORY AND BRITTANY 674 SAINT JOHNS PLACE ROCKWALL, TX 75087

NORVILLE HORACE SCOTT AND HEATHER JACKSON 676 BRYN MAHR LANE ROCKWALL, TX 75087

PALMER JAMIE A AND MITCHELL 677 BRYN MAHR LN ROCKWALL, TX 75087

DHAKAL PRABESH AND ALINA 678 SAINT JOHNS PLACE ROCKWALL, TX 75087

M REA PROPERTIES 2 LLC 6807 OVERBROOK DR PARKER, TX 75002

CARROLL JEFF L & CANDY D 695 SHORES BLVD ROCKWALL, TX 75087

VOORHIES JON AND TERESA 707 CORNELL DR ROCKWALL, TX 75087

CONFIDENTIAL 709 W. RUSK ST. SUITE B-852 ROCKWALL, TX 75087

> BULLARD JUSTIN JOLIE DAY 7100 HARLAN DRIVE ROCKWALL, TX 75087

VOTTERI CHRISTOPHER MARK & BONNIE DARLINDA 674 BRYN MAHR LN ROCKWALL, TX 75087

> TREVINO RAUL & MARIA J 675 BRYN MAHR LANE ROCKWALL, TX 75087

KARRETT JAMES M JR AND RAFFAELA 676 PRINCETON WAY ROCKWALL, TX 75087

> SOLOMON BRIAN & KELLY 678 BRYN MAHR LANE ROCKWALL, TX 75087

HUDSON MATTHEW AND JESSICA 679 PRINCETON WAY ROCKWALL, TX 75087

CORONADO JIMMY AND SHANNA V 681 BRYN MAHR LN ROCKWALL, TX 75087

MAYS RONALD E ETUX 704 LONESOME DOVE TRAIL HURST, TX 76054

YANG BO AND YUE HU 707-8633 CAPSTAN WAY RICHMOND CANADA,

GREER PATRICIA L 710 BROOKFIELD DR GARLAND, TX 75040

WAY BRAD G AND KELLY S 7100 HUNT LN ROCKWALL, TX 75087 SCHULZE DAVID J & CYNTHIA K 7101 HARLAN DR ROCKWALL, TX 75087

ANDERSON PATRICK STEVEN & ROSEANNE 7102 HARLAN DR ROCKWALL, TX 75087

> RESIDENT 7103 HARLAN DR ROCKWALL, TX 75087

PATLAN MARIO JR AND AMY 7104 HARLAN DR ROCKWALL, TX 75087

> RESIDENT 7105 HUNT LN <Null> ROCKWALL, TX 75087

RESIDENT 7106 ODELL AVE ROCKWALL, TX 75087

SHORES SUSAN RUTH 7107 HARLAN DRIVE ROCKWALL, TX 75087

ROMERO JOE JR 7108 HUNT LN ROCKWALL, TX 75087

THOMPSON THOMAS J & PAIGE C TILEY 7109 HOLDEN DR ROCKWALL, TX 75087

GREENLEY MARY E TRUSTEE MARY E GREENLEY REVOC LIVING TRUST 7110 HOLDEN DR ROCKWALL, TX 75087 NABORS MIKE N ETUX JULIE 7101 HUNT LN ROCKWALL, TX 75087

FRINK JOSEPH B & DIANA G 7102 HUNT LN ROCKWALL, TX 75087

DOWNS MICHAEL 7103 HUNT LN ROCKWALL, TX 75087

KELSO JAMES P & BLYSON R 7104 HUNT LN ROCKWALL, TX 75087

LOMBARD THOMAS E AND PAULA J 7105 HARLAN DRIVE ROCKWALL, TX 75087

> BURKE AIMEE M 7106 HARLAN DR ROCKWALL, TX 75087

> SEVERN POLLY JEAN 7107 HUNT LN ROCKWALL, TX 75087

CONFIDENTIAL 7108 ODELL AVE ROCKWALL, TX 75087

ROMANS STEPHEN WAYNE & BROOK CONAWAY 7109 ODELL AVENUE ROCKWALL, TX 75087

> RESIDENT 7111 HOLDEN DR ROCKWALL, TX 75087

KOSMAS NICHOLAS AND SABRINA 7101 ODELL AVE ROCKWALL, TX 75087

LAWRENCE KIMBERLY DALE LIVING TRUST KIMBERLY DALE LAWRENCE TRUSTEE 7102 ODELL AVENUE ROCKWALL, TX 75087

> MCKINNEY TERRY L 7103 ODELL AVE ROCKWALL, TX 75087

LUNA ERIC AND ANNABELL 7104 ODELL AVENUE ROCKWALL, TX 75087

DREXLER PAUL E & TAMRA L 7105 ODELL AVE ROCKWALL, TX 75087

MCWHIRTER SATHINA ANJEANNETTE 7106 HUNT LN ROCKWALL, TX 75087

CEGELSKI ERIC & ASHLEY DICKENS 7107 ODELL AVENUE ROCKWALL, TX 75087

> RESIDENT 7109 HUNT LN ROCKWALL, TX 75087

PROTHRO LANCE G AND DERONDA 711 CORNELL DR ROCKWALL, TX 75087

> JONES BRADLEY R 7113 HOLDEN DR ROCKWALL, TX 75087

CORY CLAYTON M & KATHLEEN A 7125 HOLDEN DR ROCKWALL, TX 75087

GAMMILL KYLE E & ANGELINE L 716 STARLIGHT PASS ROCKWALL, TX 75032

MCCOWN WILLIAM SCOTT 745 SHORES BOULEVARD ROCKWALL, TX 75087

SATRIO FAMILY LIVING TRUST 7512 JOSHUA RD FRISCO, TX 75033

> RESIDENT 754 VALLEJO DR ROCKWALL, TX 75087

FORD TERRY AND RACHEL NICHOLE 755 SHORES BLVD ROCKWALL, TX 75087

HAMMOND MARK L & DENISE L 775 RIDGE RD W ROCKWALL, TX 75087

HUMERICKHOUSE MARCUS NEAL AND ANDREA L 780 SHORES BLVD ROCKWALL, TX 75087

> RAY DAVID J & MARY H 785 SHORES BLVD ROCKWALL, TX 75087

HENDERSON ERIC S & MEGAN A 788 BARRYMORE DRIVE ROCKWALL, TX 75087 AKHTAR USMAN AND AQSA MAHMOOD 713 CORNELL DRIVE ROCKWALL, TX 75087

RS XII DALLAS OWNER 1 LP C/O STREETLANE HOMES 717 N HARWOOD STREEET SUITE 2800 DALLAS, TX 75201

> RESIDENT 750 W QUAIL RUN RD ROCKWALL, TX 75087

KREMEN IRINA AND IGOR 7520 HADDON WAY PLANO, TX 75025

BUCHANAN DONALD BLAKE AND CHRISTINA MARIE 754 MONTEREY DRIVE ROCKWALL, TX 75087

ALSROUJI ALAA AND DOAA ALSROUJI 755 VALLEJO DR ROCKWALL, TX 75087

> CALHOUN EVELYN ANNE 775 SHORES BLVD ROCKWALL, TX 75087

CONFIDENTIAL 784 BARRYMORE DR ROCKWALL, TX 75087

WEEKS FAMILY LIVING REVOCABLE TRUST DONALD C WEEKS AND BETTY WEEKS- CO TRUSTEES 785 WEST RIDGE ROAD ROCKWALL, TX 75087

> RESIDENT 790 OAK HOLLOW LN ROCKWALL, TX 75087

RESIDENT 715 CORNELL DR ROCKWALL, TX 75087

LI LI AND XUEQING WANG 7409 WEMBLEY CT PLANO, TX 75024

DODSON HUA 751 MONTEREY DR ROCKWALL, TX 75087

KREMEN IRINA AND IGOR 7520 HADDOW WAY PLANO, TX 75025

RESIDENT 755 GEARY DR ROCKWALL, TX 75087

RESIDENT 765 SHORES BLVD ROCKWALL, TX 75087

TAYLOR LAURA 778 OAK HOLLOW ROCKWALL, TX 75087

MCPHAIL STEPHANIE 784 OAK HOLLOW LANE ROCKWALL, TX 75087

TBC FAMILY TRUST TONY AND BRENDA CAMPAGNA TRUSTEES 786 BARRYMORE DRIVE ROCKWALL, TX 75087

MAGUIRE LINDSAY T & CHRISTOPHER M 790 BARRYMORE DRIVE ROCKWALL, TX 75087 STEVENS PATRICK & KIMBERLY 790 SHORES BLVD ROCKWALL, TX 75087

> LAMB CHANCE DUKE 794 BARRYMORE DR ROCKWALL, TX 75087

MRVA MICHAEL & PENNY 795 SHORES BLVD ROCKWALL, TX 75087

LING SEAN AND AMY M 796 FEATHERSTONE DRIVE ROCKWALL, TX 75087

PERRY DAYLENE ROSE & BRUCE ALEXANDER 797 OAK HOLLOW LANE ROCKWALL, TX 75087

> JGLV LLC, A TX LLC 80 SHILOH RD ODESSA, TX 79762

CONFIDENTIAL 801 AMHERST DRIVE ROCKWALL, TX 75087

HALL STEVEN J AND BRENDA M 802 OAK HOLLOW LN ROCKWALL, TX 75087

HINTON GRADY T III AND PATRICIA A HINTON 803 BEAR BRANCH CT ROCKWALL, TX 75087

BEASLEY TIMOTHY A & SARINA C 803 OAK HOLLOW LN ROCKWALL, TX 75087 BARRERA TOBY 790 W RIDGE ROAD ROCKWALL, TX 75087

MULLIS RHETT DANIEL AND SUSAN 794 FEATHERSTONE DR ROCKWALL, TX 75087

> RESIDENT 796 OAK HOLLOW LN ROCKWALL, TX 75087

HELM MARICELA & MATTHEW 796 W RIDGE RD ROCKWALL, TX 75087

> RESIDENT 798 BARRYMORE DR ROCKWALL, TX 75087

ROCHE CHRISTOPHER & MELANIE 800 BARRYMORE DR ROCKWALL, TX 75087

JONES BRYAN M AND MERICHELLE E 802 BARRYMORE DR ROCKWALL, TX 75087

JACOB AND ALEXANDRA EDWARDS FAMILY LIVING TRUST JACOB LEE EDWARDS AND ALEXANDRA BOONE EDWARDS- COTRUSTEES 802 RIDGE ROAD WEST ROCKWALL, TX 75087

> CAIN DENNIS & MELISSA 803 DALTON RD ROCKWALL, TX 75087

KHAN MASROOR 804 BARRYMORE DRIVE ROCKWALL, TX 75087 REID PAUL & HEATHER COOPER 792 BARRYMORE DR ROCKWALL, TX 75087

JERAY FAMILY LIVING TRUST DENNIS M & PATRICIA E JERAY TRUSTEES 795 RIDGE ROAD WEST ROCKWALL, TX 75087

JAMES LANIER BALLARD & ELIZABETH SUTTER BALLARD REVOCABLE LIVING TRUST JAMES LANIER BALLARD & ELIZABETH SUTTER BALLARD TRUSTEES 796 BARRYMORE DRIVE ROCKWALL, TX 75087

> RESIDENT 797 FEATHERSTONE DR ROCKWALL, TX 75087

> RESIDENT 798 FEATHERSTONE DR ROCKWALL, TX 75087

CEBRYNSKI TINA MARIA AND ALEXANDER JAMES JR 800 SHORES BLVD ROCKWALL, TX 75087

> STAFFORD SHANE L & ELIZABETH A 802 BEAR BRANCH COURT ROCKWALL, TX 75087

HEWITT DEREK THOMAS AND CAMERON ELISE 803 AMHERST DRIVE ROCKWALL, TX 75087

> CAIN DENNIS & MELISSA 803 DALTON RD ROCKWALL, TX 75087

GHC CAPITAL LLC 806 CALM CREST DRIVE ROCKWALL, TX 75087 MOBLEY JANET 807 AMHERST DR ROCKWALL, TX 75087

ARMSTRONG NELLO AND SUZANNE 808 RIDGE ROAD WEST ROCKWALL, TX 75087

DELGADO BRADLEY AND BRIANNA 809 OAK HOLLOW LN ROCKWALL, TX 75087

BALOG DAVID JR AND JESSICA 814 OAK HOLLOW LN ROCKWALL, TX 75087

SLATON STEPHEN P & JENNIFER 815 BEAR BRANCH COURT ROCKWALL, TX 75087

FRYE STEVEN E AND CHERRY 820 SHORES BLVD ROCKWALL, TX 75087

> RESIDENT 821 OAK HOLLOW LN ROCKWALL, TX 75087

RESIDENT 825 GOLIAD ST ROCKWALL, TX 75087

MATTHEWS JACK ALEXANDER AND HONGLIU HAN 826 RIDGE ROAD W ROCKWALL, TX 75087

FARRELL COLLIN D AND HOLLY J 830 SHORES BLVD ROCKWALL, TX 75087 FRAZIER ROBERT & KAREN FOX 808 BEAR BRANCH CT ROCKWALL, TX 75087

SISTO MICHAEL A & SUSAN E 809 BEAR BRANCH CT ROCKWALL, TX 75087

SOSA RUDDY & JOLIENE 810 SHORES BLVD ROCKWALL, TX 75087

CRAIGHEAD JULIE CHRISTINE 814 RIDGE ROAD WEST ROCKWALL, TX 75087

> RESIDENT 820 BEAR BRANCH CT ROCKWALL, TX 75087

LEE CRYSTAL Z AND BENJAMIN S 820 WEST RIDGE RD ROCKWALL, TX 75032

NAPPS ADAM D 821 BEAR BRANCH COURT ROCKWALL, TX 75087

RESIDENT 826 OAK HOLLOW LN ROCKWALL, TX 75087

VORNBERG SCOTT A & LAURI L 827 BEAR BRANCH CT ROCKWALL, TX 75087

MINCKLER CHRISTOPHER AND SARAI 832 BEAR BRANCH COURT ROCKWALL, TX 75087 YANG BO 808 OAK HOLLOW LANE ROCKWALL, TX 75087

GARY DENNIS & DIANNE 809 COUNTY CLUB DRIVE HEATH, TX 75032

RESIDENT 814 BEAR BRANCH CT ROCKWALL, TX 75087

RESIDENT 815 OAK HOLLOW LN ROCKWALL, TX 75087

MERCER TAYLOR 820 OAK HOLLOW LN ROCKWALL, TX 75087

GRAF SANDRA E & HAYES M 8207 MARYLAND LN BRENTWOOD, TN 37027

WINDSOR HOMES CUMBERLAND LLC 8214 WESTCHESTER SUITE 710 DALLAS, TX 75225

> GIETEMA CHRISTINA M 826 BEAR BRANCH CT ROCKWALL, TX 75087

PEARSON LEIF AND MELISSA N 827 OAK HOLLOW LANE ROCKWALL, TX 75087

WILLBANKS DAVID & AMANDA 832 OAK HOLLOW LN ROCKWALL, TX 75087

Page 133 of 510

WATSON KATHERINE ROSE 832 RIDGE RD W ROCKWALL, TX 75087

JCDB GOLIAD HOLDINGS LLC C/O DA GOLIAD PARTNERS LP AND DAVID R NELSON-ROTH IRA AND DAVID NELSON 8350 N CENTRAL EXPRESSWAY SUITE 1300 DALLAS, TX 75206

GREENLEY MARCIA DAVIDSON & JOSEPH R 838 RIDGE RD W ROCKWALL, TX 75087

SN DFW LLC 8390 E VIA DE VENTURA F-110 #303 SCOTTSDALE, AZ 85258

COUSINEAU STACEY 8424 SANTA MONICA BLVD # A818 WEST HOLLYWOOD, CA 90069

> DEPUE DANIEL AND DEANA CUTTILL 844 RIDGE ROAD W ROCKWALL, TX 75087

HERNANDEZ FRANKLYN C & JUDY JAMES-HERNANDEZ 850 BEAR BRANCH CT ROCKWALL, TX 75087

> GANT JUSTIN AND MARGARET C 860 SHORE BLVD ROCKWALL, TX 75087

CRAWFORD JESSICA MORGAN 875 SHORES BLVD ROCKWALL, TX 75087

VINSON BARRY AND MICHELLE 890 SHORES BOULEVARD ROCKWALL, TX 75087 SHOUSE JAMIE L AND ANGELA M HARDT 833 BEAR BRANCH CT ROCKWALL, TX 75087

> MILBERGER KYLE A 838 BEAR BRANCH CT ROCKWALL, TX 75087

RESIDENT 839 OAK HOLLOW LN ROCKWALL, TX 75087

GONZALEZ JOHN AND DEBRA 840 SHORES BLVD ROCKWALL, TX 75087

> COOPER MARNIE 844 BEAR BRANCH CT ROCKWALL, TX 75087

RESIDENT 845 BEAR BRANCH CT ROCKWALL, TX 75087

FLEETWOOD MARGARETTA 850 OAK HOLLOW LN ROCKWALL, TX 75087

BARSOUM NAHIA 865 SHORES BLVD ROCKWALL, TX 75087

WARDELL JAKE P AND MEREDITH 880 SHORES BLVD ROCKWALL, TX 75087

> SMITH KAREN R 895 SHORES BLVD ROCKWALL, TX 75087

HARRISON JASON J AND BARBARA JEAN 833 OAK HOLLOW LANE ROCKWALL, TX 75087

> HUMPHREY KEREN MARIE 838 OAK HOLLOW LN ROCKWALL, TX 75087

BILLINGS BRIAN & ERIKA 839 BEAR BRANCH CT ROCKWALL, TX 75087

JOHNSON BERTON C & SONYA L 8404 COUNTY RD 592 NEVADA, TX 75173

> WALTERS CHRIS 844 OAK HOLLOW LANE ROCKWALL, TX 75087

STUFFT MICHAEL AND STUFFT CHERYL ANN AND ALAN LEE 845 OAK HOLLOW LANE ROCKWALL, TX 75087

> FRAIZER MARK C & STACY D 850 SHORES BLVD ROCKWALL, TX 75087

MAXWELL GABRIEL D SR & MELISSA JEAN 870 SHORES BLVD ROCKWALL, TX 75087

> ROWE DAVID A & SUSAN M 885 SHORES BLVD ROCKWALL, TX 75087

> > URTEAGA PATRICIA 910 POTTER AVE ROCKWALL, TX 75087

> > > Page 134 of 510

BLAGAILA EMANUEL & DORCA 9115 PEBBLE FIELD WAY SACRAMENTO, CA 95829

PEDERSEN MARK AND ANDREA 920 POTTER AVENUE ROCKWALL, TX 75087

CHAMNESS JOHNNY OTTO & MYUNG DAWN 925 POTTER AVE ROCKWALL, TX 75087

> ARMSTRONG JASON J & TARA A 935 MONT CASCADES DR ROCKWALL, TX 75087

GOMEZ JASON D & KELLY 945 MONT CASCADES DRIVE ROCKWALL, TX 75087

BELIEVE ICDI LLC 9472 E WHITEWING DR SCOTTSDALE, AZ 85262

GARCIA JARRETT AND DEBORAHA 955 MONT CASCADES DRIVE ROCKWALL, TX 75087

> SHERMAN WANDA D AND JOHANNA BAER 960 SHORES BLVD ROCKWALL, TX 75087

RESIDENT 970 POTTER AVE ROCKWALL, TX 75087

UGARTEMENDIA MARIA INMACULADA 975 POTTER AVE ROCKWALL, TX 75087 YOUNG MATTHEW AND THERESA 915 MONT CASCADES DR ROCKWALL, TX 75087

SEUTTER JEREMY LEE & HEATHER DEANN 920 SHORES BOULEVARD ROCKWALL, TX 75087

HIRSCHI JONATHAN K AND CHERYL 930 POTTER AVE ROCKWALL, TX 75087

> RESIDENT 940 SHORES BLVD ROCKWALL, TX 75087

BROCKWAY TRACY R AND MIN H KIM 945 POTTER AVENUE ROCKWALL, TX 75087

> SPIVY MATTHEW & JENNIFER 950 POTTER AVENUE ROCKWALL, TX 75087

WEABLE KEVIN RAY AND JESSICA C 955 POTTER AVE ROCKWALL, TX 75087

> STROUP MARY 965 MONT CASCADES DR ROCKWALL, TX 75087

BAKER STEVEN R AND MELISSA A 970 SHORES BLVD ROCKWALL, TX 75087

THOMAS SAMSON N & LINDA R 980 HEATHER FALLS DRIVE ROCKWALL, TX 75087 HURWITZ ROBERT A & SHARON K 915 POTTER AVE ROCKWALL, TX 75087

> RESIDENT 925 MONT CASCADES DR ROCKWALL, TX 75087

NAUERT STEVEN L JR 930 SHORES BLVD ROCKWALL, TX 75087

LE UYEN AND PETER NGUYEN 940 POTTER AVENUE ROCKWALL, TX 75087

BROWN KEVIN 947 SUNSET HILL ROCKWALL, TX 75087

BOWKER LEROY C & KIM L 950 SHORES BLVD ROCKWALL, TX 75087

KHAN SABTAIN 960 POTTER AVE ROCKWALL, TX 75087

ARMSTRONG CHRISTOPHER A AND KRISTY K BRADY 965 POTTER AVE ROCKWALL, TX 75087

> COLWILL JESSE & DIANA 975 MONT CASCADES DR ROCKWALL, TX 75087

MAGBEE MILTON MARK AND SHERRI 980 POTTER AVENUE ROCKWALL, TX 75087 MACK DANNY AND JANET 980 SHORES BLVD ROCKWALL, TX 75087

SPAULDING PATRICK F & OLIVIA J 990 PINEHURST DR ROCKWALL, TX 75087

BEESON TRACI AND BRANDON LANE 995 POTTER AVE ROCKWALL, TX 75087

ARP 2014-1 BORROWER LLC ATTN: PROPERTY TAX DEPARTMENT 23975 PARK SORRENTO , SUITE 300 CALABASAS, CA 91302

RICHARDSON LIVING TRUST MICHAEL DAVID RICHARDSON & GAIL LORRAINE RICHARDSON- COTRUSTEES 1780 WIND HILL RD ROCKWALL, TX 75087

VANWINKLE DAVID T AND PATRICIA K P. O. BOX 773451 STEAMBOAT SPRINGS, CO 80477

> CARSON JANICE P P.O. BOX 332 ROCKWALL, TX 75087

HODGDON DAVID L & SUE WYCHE PO BOX 1106 ROCKWALL, TX 75087

> BULLOCK LINDA PO BOX 1508 ROCKWALL, TX 75087

WILSON DAVID G PO BOX 1927 ROCKWALL, TX 75087 LITOVSKY MARIA AND ROBERTO PO BOX 2004

ROCKWALL, TX 75087

GEORGE THOMAS & ANIEAMMA THOMAS 990 SHORES BLVD ROCKWALL, TX 75087

DELALOYE JOHN F & SHARON

985 MONT CASCADES DR

ROCKWALL, TX 75087

AMH 2014-3 BORROWER LLC ATTN: PROPERTY TAX DEPARTMENT 23975 PARK SORRENTO SUITE 300 CALABASAS, CA 91302

AMH 2014-3 BORROWER LLC ATTN: PROPERTY TAX DEPARTMENT 23975 PARK SORRENTO SUITE 300 CALABASAS, CA 91302

LAUBE ALICIA MARIE AND TIMOTHY MICHAEL P. O. BOX 1285 ROCKWALL, TX 75087

> MELTON TOBY JEFF P.O. BOX 2166 ROWLETT, TX 75030

WU XIAOHONG & DING XIAOHANG & DOMINIQUE SONG P.O. BOX 374 ODESSA, FL 33556

> BOX DIANE M & WEYMON K PO BOX 1135 ROCKWALL, TX 75087

> > WHITT JACK AND

OLD REPUBLIC EXCHANGE AND FACILITATOR CO

PO BOX 153

ROCKWALL, TX 75087

BENJAMIN DAVIS 995 MONT CASCADES DRIVE ROCKWALL, TX 75087

ELAZAR CAROLINA AND

RESIDENT

990 POTTER AVE

ROCKWALL, TX 75087

AMERICAN RESIDENTIAL LEASING COMPANY LLC ATTN: PROPERTY TAX DEPARTMENT 23975 PARK SORRENTO, SUITE 300 CALABASAS, CA 91302

US BANK TRUST NA AS TRUSTEE FOR LSF9 MASTER PARTICIPATION TRUST C/O HUDSON HOMES MANAGEMENT LLC 2711 N HASKELL AVE STE 2100 DALLAS, TX 75204

> VENETO HOLDINGS LLC P. O. BOX 2379 CHANDLER, AZ 85244

PARAN LLC P.O. BOX 27337 ANAHEIM, CA 92809

KENNIMER LINDA K PO BOX 1022 ROCKWALL, TX 75087

RICHMOND THOMAS R & JANET M PO BOX 1145 ROCKWALL, TX 75087

CASKEY BRUCE LIFE ESTATE AND ANGELA KAE MCCORD & LORI ANNE PHILLIPS PO BOX 1821 ROCKWALL, TX 75087

> FLORES JAMES AND PATRICIA ORR FLORES PO BOX 237 ROCKWALL, TX 75087

DOUPHRATE SHARON K PO BOX 2561 ROCKWALL, TX 75087

SFR V TRANCHE 3 BORROWER LLC PO BOX 4090 SCOTTSDALE, AZ 85261

LAKEVIEW SUMMIT HOMEOWNERS ASSOCIATION C/O REAL MANAGE PO BOX 803555 DALLAS, TX 75380

DELLINGER TRUST MARVIN L DELLINGER AND ELAINE S DELLINGER CO-TRUSTEES PO BOX 906 SOLANA BEACH, CA 92075

> BUTLER MARILYN F 820 BEAR BRANCH COURT ROCKWALL, TX 75087

JCK CONCRETE INC PO BOX 311 FATE, TX 75132

DEWEES JAMES R & CLOMA J PO BOX 609 ROCKWALL, TX 75087

> TRAN KELLY H PO BOX 894578 MILILANI, HI 76789

FLORES JAMES & PATRICIA PO BOX 992 ROCKWALL, TX 75087

> IANNELLI VINCENT 798 BARRYMORE DR ROCKWALL, TX 75087

TRUE NORTH PROPERTY OWNER A, LLC PO BOX 4090 SCOTTSDALE, AZ 85261

PROMENADE HARBOR OWNERS ASSOC C/O REAL MANAGE PO BOX 803555 DALLAS, TX 75380

RICHARD CARL M AND ROSE M PO BOX 904 ROCKWALL, TX 75087

> SCHILZ LINDA A 18770 VISTA DEL SOL DALLAS, TX 75287



August 9, 2023

TO: The Residents of the Shores Subdivision

FROM: Ryan Miller, AICP City of Rockwall Planning and Zoning Department 385 S. Goliad Street Rockwall, Texas 75087

SUBJECT: Case No. Z2023-038; Amendment to Planned Development District 3 (PD-3)

Property Owners and/or Residents of the Shores Subdivision,

The City of Rockwall has initiated an amendment to Planned Development District 3 (PD-3) for the purpose of consolidating the regulating ordinances contained within this Planned Development District. Currently, Planned Development District 3 (PD-3) -- which currently regulates the Shores Subdivision -- consists of over 116 pages of regulations within 11 regulating ordinances, and over 85 development cases. The proposed amendment <u>does not</u> change the land uses, development requirements, or the concept plans associated with these ordinances. The proposed amendment will, however, consolidate these ordinances, resolutions, and development cases into a single Planned Development District ordinance. The purpose of making this change is to make the document easier to read and understand for residents and contractors looking to do work in the Shores Subdivision.

WHY AM I GETTING THIS NOTICE?

The Local Government Code for the State of Texas requires notices to be sent to all property owners and occupants effected by a zoning change. The City of Rockwall establishes a 500-foot notification buffer around the subject property as the notice areas. This means that you are receiving this notice because you either live within the Shores Subdivision or within 500-feet of its boundaries. The attached map is a visual representation of the subject property (*i.e. the Shores Subdivision*) and the 500-foot notification buffer surrounding the zoning area.

DOES THIS CHANGE MY PROPERTY'S ZONING?

<u>NO</u>. The proposed amendment to Planned Development District 3 (PD-3) will <u>not</u> change your zoning or any development requirements associated with your property or any other properties located within the Shores Subdivision. It will <u>only</u> make it easier to find the development requirements associated with property for property owners, contractors, and city staff. Any property that is located within the 500-foot notification area -- but is not situated within the Shores Subdivision -- will <u>not</u> be affected by the proposed zoning change.

WHEN CAN I LEARN MORE ABOUT THIS AMENDMENT?

The Planning and Zoning Commission will hold a *PUBLIC HEARING* on Tuesday, September 12, 2023 at 6:00 PM, and the City Council will hold a *Public Hearing* on Monday, September 18, 2023 at 6:00 PM. These hearings will be held in the City Council Chambers at City Hall, 385 S. Goliad Street. Should a resident wish to attend these meetings they will be open to the public. In addition, all meetings will be available to be streamed live and via recording after the meeting through the City's website (*i.e. www.rockwall.com*). If you have specific questions about the amendment you can contact the Rockwall Planning and Zoning Department at (972) 772-6441 or email planning@rockwall.com.

Ryan Miller, AICP Director of Planning and Zoning

PUBLIC NOTICE

Property Owner and/or Resident of the City of Rockwall:

You are hereby notified that the City of Rockwall Planning and Zoning Commission and City Council will consider the following application:

Z2023-038: Amendment to PD-3

Hold a public hearing to discuss and consider a request by the City of Rockwall for the approval of a <u>Zoning Change</u> amending Planned Development District 3 (PD-3) [Ordinance No.'s 72-02, 77-19A, 80-33, 84-59, 86-23, 86-39, 89-04, 96-35 & 96-23] for the purpose of consolidating the regulating ordinances for a 639.264-acre tract of land situated within the T. Dean Survey, Abstract No. 69; S. King Survey, Abstract No. 131; N. Butler Survey, Abstract No. 21; and, A. Hanna Survey, Abstract No. 98, City of Rockwall, Rockwall County, Texas, zoned Planned Development District 3 (PD-3), generally located south of Dalton Road, west of SH-205 [S. Goliad Street], and north of Lake Forest Drive, and take any action necessary.

For the purpose of considering the effects of such a request, the Planning and Zoning Commission will hold a public hearing on <u>Tuesday</u>, <u>September 12</u>, <u>2023 at</u> <u>6:00 PM</u>, and the City Council will hold a public hearing on <u>Monday</u>, <u>September 18</u>, <u>2023 at 6:00 PM</u>. These hearings will be held in the City Council Chambers at City Hall, 385 S. Goliad Street.

As an interested property owner, you are invited to attend these meetings. If you prefer to express your thoughts in writing please return the form to:

Ryan Miller Rockwall Planning and Zoning Dept. 385 S. Goliad Street Rockwall, TX 75087

You may also email your comments to the Planning Department at planning@rockwall.com. If you choose to email the Planning Department please include your name and address for identification purposes.

Your comments must be received by Monday, September 18, 2023 at 4:00 PM to ensure they are included in the information provided to the City Council.

Sincerely,

Ryan Miller, AICP

Director of Planning & Zoning





MORE INFORMATION ON THIS CASE CAN BE FOUND AT: https://sites.google.com/site/rockwallplanning/development/development-cases

- - PLEASE RETURN THE BELOW FORM

Case No. Z2023-038: Amendment to PD-3

Please place a check mark on the appropriate line below:

I am in favor of the request for the reasons listed below.

I am opposed to the request for the reasons listed below.

Name:	
Address:	

Tex. Loc. Gov. Code, Sec. 211.006 (d) If a proposed change to a regulation or boundary is protested in accordance with this subsection, the proposed change must receive, in order to take effect, the affirmative vote of at least three-fourths of all members of the governing body. The protest must be written and signed by the owners of at least 20 percent of either: (1) the area of the lots or land covered by the proposed change; or (2) the area of the lots or land immediately adjoining the area covered by the proposed change and extending 200 feet from that area.

PLEASE SEE LOCATION MAP OF SUBJECT PROPERTY ON THE BACK OF THIS NOTICE

Zoning & Specific Use Permit Input Form

Case Number *

Please provide the Case Reference Number of the Zoning or Specific Use Permit (SUP) request that you are providing input on (Example: Z2019-001).

Z2023-038

Please place a check mark on the appropriate line below: *

I am in favor of the request.

I am in opposition to the request.

Please provide any additional information concerning your support or opposition to the request.

As this ordinance does not change the land uses and density and dimensional requirements for any of the existing properties, I am in favor of the proposed changes.

Respondent Information Please provide your information.

First Name *

Alicia

Last Name *

Carbaugh

Address *

1360 Tanglevine Lane

City *
Rockwall
State *
TX
Zip Code *
75087
Please check all that apply: *
I live nearby the proposed Zoning or Specific Use Permit (SUP) request.
I work nearby the proposed Zoning or Specific Use Permit (SUP) request.
I own property nearby the proposed Zoning or Specific Use Permit (SUP) request.
I own a business nearby the proposed Zoning or Specific Use Permit (SUP) request.
Other:
How did you hear about this Zoning or Specific Use Permit (SUP) request? *
I received a property owner notification in the mail.
I read about the request on the City's website.
I saw a zoning sign on the property.
I read about the request in the Rockwall Herald Banner.
My neighbors told me about the request.
O Other:

This content is neither created nor endorsed by Google.

Google Forms

Zoning & Specific Use Permit Input Form

Case Number *

Please provide the Case Reference Number of the Zoning or Specific Use Permit (SUP) request that you are providing input on (Example: Z2019-001).

Z2023-038

Please place a check mark on the appropriate line below: *

I am in favor of the request.

I am in opposition to the request.

Please provide any additional information concerning your support or opposition to the request.

I do not fully understand Section 5 and do not want street public space to be taken away. With the size of families in the shores, will residence be allowed to continue to park on the street as there is not enough space to park all vehicles in the driveway? As I understand, the streets are public property, which should allow residents to park there.

Does Section 5 take away public access parking in the Shores neighborhood?

Respondent Information Please provide your information.

First Name *
David
Last Name *
Morren
Address *
1491 Coastal Dr.

ckwall	
ate *	
o Code *	
087	
ease check all that apply: *	
I live nearby the proposed Zoning or Specific Use Permit (SUP) request.	
I work nearby the proposed Zoning or Specific Use Permit (SUP) request.	
I own property nearby the proposed Zoning or Specific Use Permit (SUP) request.	
I own a business nearby the proposed Zoning or Specific Use Permit (SUP) request.	
) Other:	
ow did you hear about this Zoning or Specific Use Permit (SUP) request? *	
I received a property owner notification in the mail.	
I read about the request on the City's website.	
) I saw a zoning sign on the property.	
I read about the request in the Rockwall Herald Banner.	
) My neighbors told me about the request.	
) Other:	

This content is neither created nor endorsed by Google.

Google Forms

Ryan,

I hope this email finds you well my friend! Miss being in Rockwall sometimes, but out here next to Union Valley is so much quieter and slow ;) - I wanted to make sure you got some feedback on the notices you work so hard to put out. On Z2023-038 we are in FAVOUR and don't have issues with the consolidation process needing to happen here.

If you need anything else from us, please let me know

-Dennis

CAUTION: This email originated from outside of the organization. Do not click links or open attachments unless you recognize the sender and know the content is safe.

CAUTION: This email originated from outside of the organization. Do not click links or open attachments unless you recognize the sender and know the content is safe.

Please place a check mark on the appropriate line below:

I am in favor of the request for the reasons listed below.

I am opposed to the request for the reasons listed below.

STREEMINING AND Ethiciency Name: 16 55 ASh BOLLE DA, R/42 TK: Address:

Tex. Loc. Gov. Code, Sec. 211.006 (d) If a proposed change to a regulation or boundary is protested inaccordance with this subsection, the proposed change must receive, in order to take effect, the affirmative vote of at least three-fourths of all members of the governing body. The protest must be written and signed by the owners of at least 20 percent of either: (1) the area of the lots or land covered by the proposed change; or (2) the area of the lots or land immediately adjoining the area covered by the proposed change and extending 200 feet from that area.

PLEASE SEE LOCATION MAP OF SUBJECT PROPERTY ON THE BACK OF THIS NOTICE



- - PLEASE RETURN THE BELOW FORM

Case No. Z2023-038: Amendment to PD-3

Please place a check mark on the appropriate line below:

am in favor of the request for the reasons listed below.

I am opposed to the request for the reasons listed below.

Name:

Address:

EDDIE L. FRANTER 1340 STHORES BLVD

Tex. Loc. Gov. Code, Sec. 211.006 (d) If a proposed change to a regulation or boundary is protested in accordance with this subsection, the proposed change must receive, in order to take effect, the affirmative vote of at least three-fourths of all members of the governing body. The protest must be written and signed by the owners of at least 20 percent of either: (1) the area of the lots or land covered by the proposed change; or (2) the area of the lots or land immediately adjoining the area covered by the proposed change and extending 200 feet from that area.

PLEASE SEE LOCATION MAP OF SUBJECT PROPERTY ON THE BACK OF THIS NOTICE

CITY OF ROCKWALL • PLANNING AND ZONING DEPARTMENT • 385 S. GOLIAD STREET • ROCKWALL, TEXAS 75087 • P: (972) 771-7745 • E: PLANNING@ROCKWALL.COM Page 146 of 510 - - PLEASE RETURN THE BELOW FORM

Case No. Z2023-038: Amendment to PD-3

Please place a check mark on the appropriate line below:

X I am in favor of the request for the reasons listed below.

I am opposed to the request for the reasons listed below.

TO MAKE DOCUMENTS EASIER TO READ, ETC.

Name: ELAINE DELLINGER DELLINGER TRUST Address: 1695 LAKE BROOK CIRCLE, ROCKWALL, TX 75087

Tex. Loc. Gov. Code, Sec. 211.006 (d) If a proposed change to a regulation or boundary is protested in accordance with this subsection, the proposed change must receive, in order to take effect, the affirmative vote of at least three-fourths of all members of the governing body. The protest must be written and signed by the owners of at least 20 percent of either: (1) the area of the lots or land covered by the proposed change; or (2) the area of the lots or land immediately adjoining the area covered by the proposed change; or (2) the area of the lots or land immediately adjoining the area covered by the proposed change; or (2) the area of the lots or land immediately adjoining the area covered by the proposed change and extending 200 feet from that area.

PLEASE SEE LOCATION MAP OF SUBJECT PROPERTY ON THE BACK OF THIS NOTICE.

CITY OF ROCKWALL • PLANNING AND ZONING DEPARTMENT • 385 S. GOLIAD STREET • ROCKWALL, TEXAS 75087 • P: (972) 771-7745 • E: PLANNING@ROCKWALL COM Page 147 of 510

Please place a check mark on the appropriate line below:

I am in favor of the request for the reasons listed below.

* am opposed to the request for the reasons listed below.

Name: 40 GARRENCrest Address:

Tex. Loc. Gov. Code, Sec. 211.006 (d) If a proposed change to a regulation or boundary is protested in accordance with this subsection, the proposed change must receive, in order to take effect, the affirmative vote of at least three-fourths of all members of the governing body. The protest must be written and signed by the owners of at least 20 percent of either: (1) the area of the lots or land covered by the proposed change; or (2) the area of the lots or land immediately adjoining the area covered by the proposed change and extending 200 feet from that area.

PLEASE SEE LOCATION MAP OF SUBJECT PROPERTY ON THE BACK OF THIS NOTICE

CITY OF ROCKWALL • PLANNING AND ZONING DEPARTMENT • 385 S. GOLIAD STREET • ROCKWALL, TEXAS 75087 • P: (972) 771-7745 • E: PLANNING@ROCKWALL.COM



Please place a check mark on the appropriate line below:

I am in favor of the request for the reasons listed below.

I am opposed to the request for the reasons listed below.

Name:

Address:

Judy MORROW 1203 FAIR LAKES FT. DR., ROCKWALL, TX 75089

Tex. Loc. Gov. Code, Sec. 211.006 (d) If a proposed change to a regulation or boundary is protested in accordance with this subsection, the proposed change must receive, in order to take effect, the affirmative vote of at least three-fourths of all members of the governing body. The protest must be written and signed by the owners of at least 20 percent of either: (1) the area of the lots or land covered by the proposed change; or (2) the area of the lots or land immediately adjoining the area covered by the proposed change and extending 200 feet from that area.

PLEASE SEE LOCATION MAP OF SUBJECT PROPERTY ON THE BACK OF THIS NOTICE

CITY OF ROCKWALL • PLANNING AND ZONIN C PARTMENT • 385 S. GOLIAD STREET • ROCKWALL, TEXAS 75087 • P: (972) 771-7745 • E: PLAN Rage 1249/01/15/00/

Please place a check mark on the appropriate line below:

am in favor of the request for the reasons listed below.

I am opposed to the request for the reasons listed below.

Name: Max E. Klein dr. Address: 1830 Hidden Hills Fockwall, Tx 75087

Tex. Loc. Gov. Code, Sec. 211.006 (d) If a proposed change to a regulation or boundary is protested in accordance with this subsection, the proposed change must receive, in order to take effect, the affirmative vote of at least three-fourths of all members of the governing body. The protest must be written and signed by the owners of at least 20 percent of either: (1) the area of the lots or land covered by the proposed change; or (2) the area of the lots or land immediately adjoining the area covered by the proposed change and extending 200 feet from that area.

PLEASE SEE LOCATION MAP OF SUBJECT PROPERTY ON THE BACK OF THIS NOTICE

CITY OF ROCKWALL • PLANNING AND ZONING DEPARTMENT • 385 S. GOLIAD STREET • ROCKWALL, TEXAS 75087 • P: (972) 771-7745 • E: PLANNIR agge CK50Lof 54 0

PLEASE RETURN THE BELOW FORM

Case No. Z2023-038: Amendment to PD-3

Please place a check mark on the appropriate line below:

I am in favor of the request for the reasons listed below.

isted below.

and add 0 W OUr roods Te s have increase Name: amson Address: Forest

Tex. Loc. Gov. Code, Sec. 211.006 (d) If a proposed change to a regulation or boundary is protested in accordance with this subsection, the proposed change must receive, in order to take effect, the affirmative vote of at least three-fourths of all members of the governing body. The protest must be written and signed by the owners of at least 20 percent of either: (1) the area of the lots or land covered by the proposed change; or (2) the area of the lots or land immediately adjoining the area covered by the proposed change and extending 200 feet from that area.

PLEASE SEE LOCATION MAP OF SUBJECT PROPERTY ON THE BACK OF THIS NOTICE

CITY OF ROCKWALL • PLANNING AND ZONING DEPARTMENT • 385 S. GOLIAD STREET • ROCKWALL, TEXAS 75087 • P: (972) 771-7745 • E: PLANNING@ROCKWALL COM 51 of 510

PLANNED DEVELOPMENT DISTRICT - 3 - Single Family Dwellings, Cluster Housing, Duplexes, Townhouses, Multiple Family Dwellings, Neighborhood Service and General Retail, Churches, Schools, Park, Community Center and Golf Course. (Symbol designation PD-3-Multiple Use).

Planned Development District permitting uses for Single Family Dwellings, Single Family Cluster Home housing, Duplexes, Townhouses, Multiple Family Dwellings, Neighborhood Service and General Retail, Church, School, Park, Community Center and Golf Course, subject to the approval of the site plan by the Planning and Zoning Commission prior to the issuance of any building permit or certificate of occupancy for any structure or use on the Such site plan shall set forth the areas designated premises. for the basic building areas, yards, setbacks, offstreet parking, points of access, sidewalks, drives, drainage facilities, utility easements, recreational areas and service areas appropriate to the location and function of the development, and shall provide for the dedication and improvement of any street deemed necessary by the Planning and Zoning Commission for access to the property, to adjacent property or for circulation around the site.

The Church and Day School site shall consist of not less than 5.34 acres. The School and Park site shall consist of not less than 14.56 acres. The Community Center and Golf Course shall consist of not less than 81.80 acres. The area for Cluster Housing shall consist of not more than 51.23 acres and not more than 280 dwelling units. The Single Family area with lots of 7,200 to 7,500 square feet in area shall consist of not more than 48.83 acres and for not more than 200 lots. The Single Family area for lot sizes from 7,500 to 10,000 square feet shall consist of not more than 90.09 acres for not more than 280 lots. The Duplex area shall consist of not more than 32.12 acres and not more than 184 dwelling The area for Townhouses shall consist of not more than units. 7.71 acres and not more than 90 dwelling units. The area for Multiple Family Garden Apartments shall consist of not more than 54.35 acres and not more than 1,080 dwelling units. The area for Retail and Neighborhood Service use shall consist of not more than 23.29 acres.

The density, coverage, height, park and offstreet loading standards shall be as set forth on the site plan.

The requisite site plan may be approved in whole or in part provided the elements influencing the development of the entire tract, such as access, parking and circulation are considered by an overall site plan.

ORDINANCE NO. 73-21

AN ORDINANCE OF THE CITY OF ROCKWALL, TEXAS, AMENDING THE COMPREHENSIVE ZONING ORDINANCE OF THE CITY, AS HERETOFORE AMENDED, BY AMENDING THE REGULATIONS APPLICABLE TO PLANNED DEVELOPMENT DISTRICT NO. 3; APPROVING THE SITE PLAN FOR PLANNED DEVELOPMENT DISTRICT NO. 3 AND MAKING THE SAME A PART OF THIS ORDINANCE; PRESCRIBING CONDITIONS; PRESCRIBING A PENALTY; AND DECLARING AN EMERGENCY.

WHEREAS, the City Planning Commission of the City of Rockwall and the governing body of the City of Rockwall, in compliance with the laws of the State of Texas and the ordinances of the City of Rockwall, have given the requisite notices by publication and otherwise, and after holding due hearings and affording a full and fair hearing to all persons interested and in the exercise of its legislative discretion has concluded that the Comprehensive Zoning Ordinance should be amended; now, therefore,

BE IT ORDAINED BY THE CITY COUNCIL OF THE CITY OF ROCKWALL, TEXAS:

SECTION 1. That the Comprehensive Zoning Ordinance of the City of Rockwall, as heretofore amended, be, and the same is hereby amended so as to amend the conditions applicable to Planned Development District No. 3, heretofore created, so that the following conditions shall be applicable to Planned Development District No. 3:

(a) That the area covered by Planned Development District No. 3 shall be divided into the following uses, with the following number of acres and limited to the number of dwelling units as hereafter provided, to-wit:

Acres Families

_	6,19
Church & Day School	
School & Park Site	14.56
Single Family	55.68 152
Single family	59.2 178
Single Family	
Single Family	
Single Family	41.06 123
Single Family	

	Acres	Families
Cluster Homes (8 per acre)	38.10	305
Cluster Homes (6 per acre)	30.46	183
Cluster Homes (6.5 per acre)	9.08	59
Apartments (18 per acre)	29.67	534
Apartments (18 per acre)	19.42	350
General Retail	2.37	
General Retail	2.06	
Neighborhood Svc. & Office	12.12	
Neighborhood Service	6.74	
Inn - Restaurant	4.26	100
Proshop - Marina	6.25	
Golf - Streets - Green Space	53.98	
Total	439.70	2115

(b) That the Development Plan, Site Plan, attached hereto and made a part hereof for all purposes, shall control the development under Planned Development District No.
3, and such Planned Development District shall be developed in accordance with such site plan.

(c) That all development of property covered by this ordinance, being Planned Development District No. 3, shall be in accordance with the approved site plan, and no substantial change in the development shall be permitted except after obtaining approval of the change of such site plan in the manner required for change and amendments to the Comprehensive Zoning Ordinance.

SECTION 2. That all ordinances of the City of Rockwall in conflict with the provisions of this ordinance be, and the same are hereby repealed, and all other ordinances of the City of Rockwall not in conflict with the provisions of this ordinance shall remain in full force and effect.

SECTION 3. That the above described Planned Development District No. 3 shall be used only in the manner and for the purposes provided for by the Comprehensive Zoning Ordinance of the City of Rockwall, as heretofore amended and as amended herein in accordance with the site plan herein approved.

SECTION 4. That any person, firm or corporation violating any of the provisions or terms of this ordinance shall be subject to the same penalty as provided for in the Comprehensive

-2-

Zoning Ordinance of the City of Rockwall, as heretofore amended, and upon conviction shall be punished by a fine not to exceed the sum of Two Hundred Dollars (\$200.00) for each offense.

SECTION 5. Whereas, it appears that the above described Planned Development District requires that it be amended in order to permit its proper development and in order to protect the public interest and general welfare of the City of Rockwall, and creates an urgency and an emergency in the preservation of the public health, safety and welfare, and requires that this ordinance shall take effect immediately from and after its passage and publication of the caption of said ordinance, as the law in such cases provides.

DULY PASSED by the City Council of the City of Rockwall, Texas, on the <u>5</u>th day of <u>Ebunary</u>, 1973.

APPROVED:

DULY ENROLLED:

APPROVED AS TO FORM:

Kom Dichols

ORDINANCE NO. 77-19A

AN ORDINANCE OF THE CITY OF ROCKWALL, TEXAS, AMENDING THE COMPREHENSIVE ZONING ORDINANCE OF THE CITY, AS HERETOFORE AMENDED, BY AMENDING THE REGULATIONS APPLICABLE TO PLANNED DEVELOPMENT DISTRICT NO. <u>3</u>: APPROVING THE SITE PLAN FOR PLANNED DEVELOPMENT DISTRICT NO. <u>3</u> AND MAKING THE SAME A PART OF THIS ORDINANCE; PRESCRIBING CONDITIONS; PRESCRIBING A PENALTY; AND DECLARING AN EMERGENCY.

WHEREAS, the City Planning Commission of the City of Rockwall and the governing body of the City of Rockwall, in compliance with the laws of the State of Texas and the ordinances of the City of Rockwall, have given the requisite notices by publication and otherwise, and after holding due hearings and affording a full and fair hearing to all persons interested and in the exercise of its legislative discretion has concluded that the Comprehensive Zoning Ordinance should be amended; now, therefore,

BE IT ORDAINED BY THE CITY COUNCIL OF THE CITY OF ROCKWALL, TEXAS:

SECTION 1. That the Comprehensive Zoning Ordinance of the City of Rockwall, as heretofore amended, be, and the same is hereby amended so as to amend the conditions applicable to Planned Development District No. 3, heretofore created, so that the following conditions shall be applicable to Planned Development District No. 3:

(a) That the area covered by Planned Development
 District No. <u>3</u> shall be divided into the following uses,
 with the following number of acres as hereafter provided,
 to-wit:

Use		Acres
Single Family Single Family Single Family Single Family	Detached Detached	56.9 161.5 69.0 52.0

Use	Acres
Cluster-Attached (8 per acre) Cluster-Attached (8 per acre) Multi-Family Multi-Family Multi-Family Retail Recreation Recreation Recreation (Golf Course) School - Park Site	$\begin{array}{c} 22.0 \\ 42.1 \\ 20.4 \\ 29.5 \\ 24.0 \\ 11.5 \\ 6.4 \\ 12.0 \\ 65.9 \\ \underline{13.6} \\ 586.8 \end{array}$
Recreation (Golf Course)	65.9

(b) That the Development Plan, Site Plan, attached hereto and made a part hereof for all purposes, shall control the development under Planned Development District No. 3_, and such Planned Development District shall be developed in accordance with such site plan.

(c) That all development of property covered by this ordinance, being Planned Development District No. <u>3</u>, shall be in accordance with the approved site plan, and no substantial change in the development shall be permitted except after obtaining approval of the change of such site plan in the manner required for change and amendments to the Comprehensive Zoning Ordinance.

SECTION 2. That all ordinances of the City of Rockwall incconflict with the provisions of this ordinance be, and the same are hereby repealed, and all other ordinances of the City of Rockwall not in conflict with the provisions of thisoordinance shall remain in full force and effect.

SECTION 3. That the above described Planned Development District No. <u>3</u> shall be used only in the manner and for the purposes provided forbby the Comprehensive Zoning Ordinance of the City of Rockwall, as heretofore amended and as amended herein in accordance with the site plan herein approved.

SECTION 4. That any person, firmcorecorporation violating any of the provisions or terms of this ordinance shall be subject to the same penalty as provided for in the Comprehensive Zoning Ordinance of the City of Rockwall, as heretofore amended, and upon conviction shall be punished by a fine not to exceed the sum of Two Hundred Dollars (\$200.00) for each offense.

SECTION 5. Whereas, it appears that the above described Planned Development District requires that it be amended in order to permit its proper development and in order to protecttthe public interest and general welfare of the City of Rockwall, and cfeates an urgency and an emergency in the preservation of the public health, safety and welfare, and requires that this ordinance shall take effect immediately from and after its passage and publication of the caption of said ordinance, as the law in such cases provides.

DULY PASSED by the City Council of the City of Rockwall, Texas, on the <u>3rd day of</u> <u>October</u>, 1977.

APPROVED:

DULY ENROLLED:

APPROVED AS TO FORM:

ATTORNEY

"Shores" PD-3 10-3-77



STATE OF TEXAS COUNTY OF ROCKWALL

BEING a tract of land located in the Samuell King Survey, Abstract No. 131; the Thomas Dean Survey, Abstract No. 69; the Nathan Butler Survey, Abstract No. 21; and the Archibald Hanna Survey, Abstract No. 98, said tract being more particularly described as follows:

BEGINNING at the point of intersection of the North line of said King Survey with the West right-of-way of State Highway 205; THENCE: North 89° 30' West, 1507.7 feet to a point for a corner; THENCE: North 0° 49' East, 50 feet to a point for a corner; South 89° 43' West, 915.1 feet to a point for a corner; THENCE: North 0° 44' East, 903.2 feet to a point for a corner; THENCE: South 89° 22' West, 1451.9 feet to a point for a corner; THENCE: THENCE: South 89° 39'West, 765 feet, more or less, to a point on the City of Dallas Take Line for Lake Ray Hubbard; Following said Take Line: South 0° 03' West, 738.9 feet; South 9° 47' West, 355.1 feet; South 1° 47' West, 330.2 feet; South 13° 51' East, THENCE: 276 feet; South 0° 03' West, 65 feet; South 0° 53' West, 1921.9 feet; North 89° 49' West, 649.6 feet; North 67° 00' West, 515.9 feet; North 81° 50' West, 375.9 feet; South 75° 14' West, 326.3 feet; South 62° 57' West, 367.1 feet; North 89° 49' West, 160.9 feet; South 17° 48' West, 1068.5 feet; South 6° 03' East, 448.3 feet; South 21° 51' East, 675.2 feet; and South 28° 28' East, 607.6 feet to a point in a County Road and the South line of said Butler Survey; THENCE: South 89° 57' East, 636.1 feet to a point for a corner; South 89° 29' East, 1396.8 feet to a point for a corner; North 0° 26' West, 353.5 feet to a point for a corner; South 89° 36' East, 503.7 feet to a point for a corner; South 1° 17' East, 348.2 feet to a point for a corner; THENCE: THENCE: THENCE: THENCE: South 89° 56' East, 1253.6 feet to a point for a corner; THENCE: South 13° 39' West, 185 feet to a point for a corner; THENCE: South 45° 44' West, 146.1 feet to a point for a corner; South 42° 40' East, 39 feet to a point for a corner; South 56° 04' East 465.3 feet to a point for a corner; THENCE: THENCE: THENCE: South 63° 32' East, 383.3 feet to a point for a corner; THENCE: North 0° 33' East, 790.6 feet to a point for a corner; THENCE: North 0° 03' East, 279.4 feet to a point for a corner; THENCE: North 88° 39' West, 229.1 feet to a point for a corner; North 60° 24' West, 140.3 feet to a point for a corner; THENCE: THENCE: North 0° 47' East, 1786.6 feet to a point for a corner; THENCE: North 1° 13' West, 518.1 feet to a point for a corner; THENCE: North 89° 07' West, 99.1 feet to a point for a corner; THENCE: North, 435 feet to a point for a corner; THENCE: THENCE: North 40° 08' East, 259.5 feet to a point for a corner: North 1° 40' East, 629.1 feet to a point for a corner; THENCE: South 84° 39' East, 252.6 feet to a point for a corner; THENCE: South 77° 52' East, 201.2 feet to a point for a corner; THENCE: South 76° 30' East, 242.3 feet to a point for a corner; South 54° 42' East, 245.7 feet to a point for a corner; South 62° 04' East, 210.1 feet to a point for a corner; South 64° 26' East, 320.8 feet to a point for a corner; THENCE: THENCE: THENCE: THENCE: South 82° 40' East, 397.5 feet to a point for a corner; THENCE: THENCE: South 80° 07' East, 422.3 feet to a point for a corner; THENCE: South 80° 08' East, 309 feet to a point for a corner;

THENCE: North 10° 06' West, 236.3 feet to a point for a corner;
THENCE: North 2° 24' East, 550.1 feet to a point for a corner;
THENCE: North 2° 03' East, 507.4 feet to a point for a corner;
THENCE: North 0° 12' East, 451.2 feet to a point on the Westerly right-of-way of State Highway 205;
THENCE: Following said right-of-way line North 7° 06' West a distance of 371

feet to the Place of Beginning and Containing 587 Acres of Land, more or less.

C

Page 160 of 510

. '

MINIM	UM STANDA	RDS .	
TRACT	LOT AREA . SQ. FT	DEPTH	WIDTH
· 1	7,200	120'	60'
2	9,000	120'	. 75'
3	8,400	120'	70'
4	9,000	120'	75'
5	4,000	100'	35'
6	4,000	100'	35'
7,8,9	MAXIMUM	8 UNITS F	PER GROSS AC.

RECREATION

PERMITTED USES TO INCLUDE :

TRACT 12-CLUB HOUSE AND RELATED USES, TENNIS AND RACKET BALL COURTS, SWIM POOL, INN, AND PARKING

TRACT II- TENNIS AND RACKET BALL COURTS, SWIM POOL, HANDBALL COURTS, STABLES AND PADDOCKS, CLUB BUILDING, AND PARKING

TRACT	AREA .AC.'S	USE
l	56.9	SINGLE FAMILY DETACHED
2	161.5	SINGLE FAMILY. DE TACHED
3	69.0	SINGLE FAMILY DETACHED
4	52.0	SINGLE FAMILY DETACHED
5	22.0	CLUSTER·ATTACHED
6	42.1	CLUSTER AT TACHED
7	20.4	MULTI- FAMILY
8	29.5	MULTI-FAMILY
9	24.0	MULTI-FAMILY
· 10	11.5	RETAIL
1 1	6. 4	RECREATION
12	12.0	RECREATION
13	65.9	GOLF COURSE
14	13.6	SCHOOL PARK SITE
;	586.8 AC.'S	

ORDINANCE NO. 80-33

AN ORDINANCE OF THE CITY OF ROCKWALL, TEXAS, AMENDING THE COMPREHENSIVE ZONING ORDINANCE OF THE CITY OF ROCKWALL, AS HERETOFORE AMENDED, SO AS TO AMEND THE APPROVED SITE PLAN ON PD-3 PLANNED DEVELOPMENT DISTRICT NUMBER 3; ATTACHING THE APPROVED SITE PLAN AS EXHIBIT "A"; PROVIDING FOR A THOROUGHFARE PHASING PLAN; PROVIDING FOR SPECIAL CONDITIONS; PROVIDING FOR A PENALTY OF FINE NOT TO EXCEED THE SUM OF TWO HUNDRED DOLLARS (\$200.00) FOR EACH OFFENSE; AND PROVIDING AN EFFECTIVE DATE.

WHEREAS, the Planning and Zoning Commission of the City of Rockwall and the governing body of the City of Rockwall in compliance with the laws of the State of Texas and the ordinances of the City of Rockwall, have given the requisite notices by publication and otherwise, and have held public hearings and afforded a full and fair hearing to all property owners generally and to all persons interested in and situated in the affected area, and in the vicinity thereof, and the governing body in the exercise of its legislative discretion, has concluded that the Comprehensive Zoning Ordinance of the City of Rockwall should be amended as follows, NOW, THEREFORE,

BE IT ORDAINED BY THE CITY COUNCIL OF THE CITY OF ROCKWALL, TEXAS:

SECTION 1. That the Comprehensive Zoning Ordinance of the City of Bockwall, Texas, as heretofore amended, be, and the same is hereby, amended by amending the approved site plan for "PD-3" Planned Development District Number 3. That said amended site plan is attached hereto as Exhibit "A" and made a part hereof for all purposes.

SECTION 2. That all ordinances of the City of Rockwall in conflict with the provisions of this ordinance be, and the same are hereby, repealed and all other ordinances of the City of Rockwall not in conflict with the provisions of this ordinance shall remain in full force and effect. SECTION 3. That Planned Development District Number 3 shall be used only in the manner and for the purposes authorized by the Comprehensive Zoning Ordinance of the City of Rockwall, as heretofore amended and as amended hereby, provided that the amendment of the approved site plan for Planned Development District Number 3 shall affect only the property shown thereon and said property shall be limited to the uses, density, area, setback and other requirements set forth thereon, subject to the following special conditions:

> (a) That the site plan attached hereto as Exhibit "A" and made a part hereof shall control the development of Planned Development District Number 3 and any and all such development shall be in strict accordance with such site plan.

(b) That there is hereby adopted as a special condition for Planned Development District Number 3 a Thoroughfare Phasing Plan, which plan reads as follows, to-wit:

Phases 2 and 3 as shown on Exhibit "A" may be developed without the provision of additional access to the development.
 The remaining areas designated as single family, or an equivalent number of housing units, shall proceed for development only upon completion and connection of Lakeshore Drive or Alamo Road which will provide a second means of access to the development.

(3) The remaining housing units designated on the development plan shall be developed only upon completion and connection of Alamo Road or Lakeshore Drive to provide a third means of access to The Shores.

(4) In addition to the requirements of paragraphs (2) and (3),
Areas 6 and 7 shall develop only in conjunction with the construction and connection of a street along the west boundary of the area, from Ridge Road West to Quail Run to Highway 205, which connection shall provide a means of access for this area in addition to that provided by Ridge Road West.
(5) The developer will provide a 70' right-of-way for Lakeshore Drive and 44' of pavement for Lakeshore Drive through Phase
2. The construction of Lakeshore Drive shall be to City



specifications and the location thereof shall be subject to approval by the City Council. The developer will provide 100' of right-ofway for Lake Shore Drive prior to tying into the proposed collector street through the designated multi-family area Number 11. (6) Alamo Road shall be constructed to City specifications as a major arterial street from Lake Shore Drive to Highway 205. The width and location of Alamo Road will be determined by the current approved thoroughfare plan of the City of Rockwall for the area at the time of the development.

(c) No substantial change in development of The Shores shall be permitted except after obtaining approval of the change of such development through amendment of this site plan or the Thoroughfare Phasing Plan or other changes in the Comprehensive Zoning Ordinance applicable to Planned Development District Number 3 in the manner required for changes or amendments to the Comprehensive Zoning Ordinance.

(d) All other area requirements for each use not specifically covered on the site plan attached as Exhibit "A" shall be as required in the least restrictive zoning district in the Comprehensive Zoning Ordinance in which such use is allowed.

(e) At the platting stage of any phase of The Shores development, a screening and landscaping plan shall be submitted by the developer for the approval of the Planning and Zoning Commission and the City Council.

SECTION 4. Any person, firm or corporation violating any of the provisions of this ordinance shall be subject to the same penalty as provided for in the Comprehensive Zoning Ordinance of the City of Rockwall, as heretofore amended, and as amended hereby, and upon conviction shall be punished by a fine not to exceed the sum of Two Hundred Dollars (\$200.00) for each offense, and each and every day such offense shall continue shall be deemed to constitute a separate offense.

SECTION 5. This ordinance shall become effective from and after its passage and the publication of the caption as the law in such cases provides. DULY PASSED BY THE CITY COUNCIL OF THE CITY OF ROCKWALL, TEXAS, ON THE <u>15+</u> DAY OF <u>December</u>, 19<u>80</u>.

APPROVED:

ÉM

ATTEST:

APPROVED AS TO FORM:

TRACT NO.	ACREAGE	USE	MIN.LOT AREA	MIN. DEPTH	MIN WIDTH	MAX. UNITS
	42.1	CLUSTER - ATTACHED	4,000 S.F.	100'	40'	315
(2)	9.7-	RECREATION	S E E			
3 -	33.2	SINGLE FAM DETACHED	7,200 S.F.	120'	60'	138 .
4 -	- 20.5 .	SINGLE FAMDETACHED	9,000 S.F.	120'	75'	52
5	. DE	ETED		•		
6	24.0 <	MULTIPLE			·	4 32
7	13.1	PATIO HOMES	5,000 S.F.	100'	50'	79
8 -	- 143.3	SINGLE FAMDETACHED	9,000 S.F.	120'	75'	257·
9	47.0	SINGLE FAMDETACHED	12,000 S.F.	130'	90'	120
10	11,5	RETAIL	SEE	NOTE .	3	
11	49.9 -	MULTIPLE				898
12 -	- 23.8	SINGLE FAMDETACHED	8,400 S.F.	· 120'	70'	85
13	· 19.6	CLUSTER-ATTACHED	4,000 S.F.	100'	40'	147
14	- 52.0	SINGLE FAM DETACHED	9, 000 S.F.	120'	75'	173
15 -	- 4.6	SINGLE FAM-DETACHED	8,400 S.F.	120'	70'	18
16	13.6	SCHOOL				
17	78.9	GOLF COURSE & FACILITIES	SEE	NOTE	2	
•	-	÷				
TAL ACRES	586.8				TOTAL U	NITS = 2714
POOL, STABLES	B PADDOCKS AND	TENNIS, RACKET, & HANDBA EQUESTRIAN TRAILS, TO BE IS & RACKETBALL COURTS, PO	PRIVATELY OWNED A	ND MAINTAINED.	ATED HEES	
		ALL USES UNDER THE CITY OF				
	NNG SETBACK FOR	SINGLE FAMILY DETACHED, MUI AND PATIO HOMES SHALL BE 2				
AXIMUM LOT	COVERAGE SHALL	BE 35% FOR SINGLE FAMILY	DETACHED, ALL OTHE	R AREAS SHALL H	IAVE	

-

.

Page 166 of 510



-	ace . 666 .	Team for wedy.	**************************************		COVE CONLARS	
-41	E. 10 Pd 4 - af fad ag 0 -	1. 1.99.94	PT:		19	
0.0	000 mg ad mba					
1.10.1		1.0000.0.0		M'	130	
000	- Print we minden		110	1	M	1
	an 1 ma					
0.0	S10.0	1			• m ·	
191	10 mpot 0	10000	-	4		1 · ·
100	the part in a set hereit	A met ac	100	15	911	1
	1291 9 8 91999		111	-W-	112	1 · ·
		. 000	0010			<u>ار</u> ا
** 2	mai ma	L				
100	0000 1 100 - FQ bet upp	1.2.12	90	M	- 91	1
L.º.	0. 1010 - 011 od m20	4,000 0 0				
000	Croad Gam - M Rodert D	0.0000	65	19	ND	
	may	0.0000	Me			1
1 .19						
1.9.	100 0000 A A TIL S	- ane	287.8			1
		L	I	10000	6. 140	{

÷ •

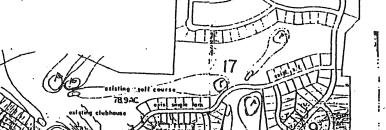
 γ_{2} :

Ξ. خزا









NOLE FA

136AC 116 SCHOOL

ندار د.

AN ORDINANCE OF THE CITY OF ROCKWALL, TEXAS, AMENDING THE COMPREHENSIVE ZONING ORDINANCE OF THE CITY OF ROCKWALL, AS HERETOFORE AMENDED, AND AMENDING ORDINANCE NO. 80-33, BY AMENDING THE PRELIMINARY PLAN FOR PLANNED DEVELOPMENT DIS-TRICT NO. 3 THE SHORES TO ALLOW THE PLACEMENT OF A RECREA-TIONAL VEHICLE STORAGE AREA; PROVIDING FOR CONDITIONS; PRO-VIDING FOR A PENALTY OF FINE NOT TO EXCEED ONE THOUSAND DOLLARS (\$1,000.00); PROVIDING FOR A SEVERABILITY CLAUSE; AND PROVIDING FOR AN EFFECTIVE DATE.

WHEREAS, the City Planning Commisison of the City of Rockwall and the governing body of the City of Rockwall, in compliance with the laws of the State of Texas and the ordinances of the City of Rockwall, have given the requisite notices by publication and otherwise, and after holding due hearings and affording a full and fair hearing to all property owners generally and to all persons interested in and situated in the affected area, and in the vicinity thereof, and the governing body in the exercise of its legislative discretion, has concluded that the Comprehensive Zoning Ordinance and Ordinance No. 80-33 of the City of Rockwall should be amended; now, therefore,

BE IT ORDAINED by the City Council of the City of Rockwall, Texas:

SECTION 1. That the Comprehensive Zoning Ordinance of the City of Rockwall, as heretofore amended, and Ordinance No. 80-33 are hereby amended so as to amend the preliminary plan applicable to Planned Development District No. 3, heretofore created, so that a recreational vehicle storage area may be constructed as shown on the site plan labeled "Exhibit A" and attached hereto.

SECTION 2. That the recreational vehicle storage area shall be constructed and maintained according to the following conditions:

 The storage area and drive shall be located as shown on "Exhibit A".

- 2. The storage area and drive shall be covered with gravel.
- 3. The storage area shall be lighted with low intensity bulbs pointed in and down.
- 4. The developer shall promptly address any complaints of glare from the lighting.
- 5. The storage area shall be for the use of residents of The Shores only.
- 6. The storage area shall be used for the storage of motor homes, boats, campers. and other recreational vehicles only.
- 7. The storage area may be used for a period of one year from the date of first use or one year from the date of approval of a revised master preliminary plan, whichever comes first.
- 8. At the end of this time limit, the storage area and drive shall be returned to a state consistent with the revised master plan.

SECTION 3. Any person, firm or corporation violating any of the provisions of this ordinance shall be deemed guilty of a misdemeanor and upon conviction shall be punished by a penalty of fine not to exceed the sum of ONE THOUSAND DOLLARS (\$1,000.00) for each offense and each and every day such offense shall continue shall be deemed to constitute a separate offense.

SECTION 4. If any section, sentence, phrase, or provision of this ordinance or the application of that section, sentence, phrase, or provision to any person, firm, corporation situation, circumstance if for any reason is judged invalid, the adjudication shall not affect any other provision of this ordinance or the application of any other provision to any other person, firm, corporation, situation, or circumstance, nor shall adjudication affect any other section, phrase or provision of the Comprehensive Zoning Ordinance No. 83-23 or Ordinance Nô. 80-33 of the City of Rockwall, Texas, and the City Council declares that it would have adopted the valid portions and applications of the ordinances without the invalid parts and to this end the provisions of this ordinance are declared to be severable.

SECTION 5. That all ordinances of the City of Rockwall in conflict with the provisions of this be and the same are hereby repealed, and all other ordinances of the City of Rockwall not in conflict with the provisions of this ordinance shall remain in full force and effect.

SECTION 6. This ordinance shall take effect immediately from and after its passage and the publication of the caption of said ordinance as the law in such cases provides.

DULY PASSED AND APPROVED this 3rd day of December, 1984.

,

APPROVED:

Mayor

ATTEST:

. .

City/Secre

ORDINANCE NO. 86-23

AN ORDINANCE OF THE CITY OF ROCKWALL, TEXAS, AMENDING THE COMPREHENSIVE ZONING ORDINANCE OF THE CITY OF ROCK-WALL, AS HERETOFORE AMENDED SO AS TO AMEND THE PRELIM-INARY PLAN FOR PD-3, THE SHORES; PROVIDING FOR A PRI-VATE CLUB AS AN ACCESSORY TO A GENERAL RESTAURANT ON THE TRACT MORE PARTICULARLY DESCRIBED HEREIN; PROVID-ING FOR SPECIAL CONDITIONS; PROVIDING FOR A PENALTY OF FINE NOT TO EXCEED THE SUM OF ONE THOUSAND DOLLARS (\$1,000.00) FOR EACH OFFENSE; PROVIDING FOR A REPEALER CLAUSE; PROVIDING FOR A SEVERABILITY CLAUSE; PROVIDING FOR AN EFFECTIVE DATE

WHEREAS, the Planning and Zoning Commisison of the City of Rockwall and the governing body of the City of Rockwall, in compliance with the laws of the State of Texas and the ordinances of the City of Rockwall, have given the requisite notices by publication and otherwise, and have held public hearings and afforded a full and fair hearing to all property owners generally, and to all persons interested in and situated in the affected area and in the vicinity thereof, the governing body in the exercise of its legislative discretion has concluded that the Comprehensive Zoning Ordinance of the City of Rockwall should be amended as follows:

NOW, THEREFORE, BE IT ORDAINED by the City Council of the City of Rockwall, Texas:

Section 1. That the Comprehensive Zoning Ordinance of the City of Rockwall, as heretofore amended, be and the same is hereby amended so as to approve a change in the preliminary plan for "PD-3" Planned Development District No. 3 to provide for a private club as an accessory to a general restaurant on the tract of land described as Lot 1, Block A, The Shores Clubhouse.

Section 2. That the granting of the change in the preliminary plan for "PD-3", The Shores, for a private club shall be subject to the following conditions: The private club shall meet all conditions for the issuance of private club permits set by the City Council in Ordinance No. 85-2 and any future regulatory ordinances.

Section 3. That all ordinances of the City of Rockwall in conflict with the provisions of this ordinance be, and the same are hereby repealed, and all other ordinances of the City of Rockwall not in conflict with the provisions of this ordinance shall remain in full force and effect.

Section 4. That the tract of land described as Lot 1,Block A shall be used only in the manner and for the purposes provided for in the Comprehensive Zoning Ordinance of the City of Rockwall as heretofore amended, as amended herein by granting of this zoning change, and as may be amended in the future.

Section 5. Any person, firm or corporation violating any of the provisions of this ordinance shall be deemed guilty of a misdemeanor and upon conviction shall be punished by a penalty of fine not to exceed the sum of ONE THOUSAND DOLLARS (\$1,000.00) for each offense and each and every day such offense shall continue shall be deemed to constitute a separate offense.

Section 6. If any section or provision of this ordinance or the application of that section or provision to any person, firm, corporation or situation is for any reason judged invalid, the adjudication shall not affect any other section or provision of this ordinance or the application of any other section or provision to any other person, firm, corporation or situation, nor shall adjudication affect any other section or provision of the Comprehensive Zoning Ordinance No. 83-23 of the City of Rockwall, Texas, and the City Council declares that it would have adopted the valid portions and applications of the ordinance without the invalid parts and to this end the provisions of this ordinance are declared to be severable. Section 7. That this ordinance shall take effect immediately from and after its passage and the publication of the caption of said ordinance as the law in such cases provides.

DULY PASSED AND APPROVED this 8th day of April, 1986.

APPROVED:

Mayor

ATTEST:

har Secretary

lst reading <u>3/31/86</u> 2nd reading <u>4/8/86</u>

Page 173 of 510

ORDINANCE NO. 86-39

AN ORDINANCE OF THE CITY OF ROCKWALL, TEXAS, AMENDING THE COMPREHENSIVE ZONING ORDINANCE AND ORDINANCE NUM-BER 80-33 AS HERETOFORE AMENDED SO AS TO GRANT A ZON-ING CHANGE FROM "AG" AGRICULTURAL DISTRICT CLASSIFICA-TION TO "PD-3", THE SHORES, TO ADD A TRACT OF LAND CON-TAINING 30.35 ACRES, MORE FULLY DESCRIBED HEREIN IN EXHIBIT "A" ATTACHED HERETO, SO AS TO AMEND THE APPROVED SITE PLAN ON PD-3, THE SHORES; PROVIDING SPECIAL CONDI_ TIONS; PROVIDING FOR A PENALTY OF FINE NOT TO EXCEED THE SUM OF ONE THOUSAND DOLLARS (\$1,000.00) FOR EACH OFFENSE; PROVIDING FOR A SEVERABILITY CLAUSE; PROVIDING FOR A REPEALER CLAUSE; PROVIDING FOR AN EFFECTIVE DATE.

WHEREAS, the Planning and Zoning Commission of the City of Rockwall and the governing body of the City of Rockwall in compliance with the laws of the State of Texas and the ordinances of the City of Rockwall, have given the requisite notices by publication and otherwise, and have held public hearings and afforded a full and fair hearing to all property owners generally and to all persons interested in and situated in the affected area, and in the vicinity thereof, and the governing body in the exercise of its legislative discretion, has concluded that the Comprehensive Zoning Ordinance of the City of Rockwall and Ordinance No. 80-33 of the City of Rockwall should be amended as follows:

NOW, THEREFORE, BE IT ORDAINED by the City Council of the City of Rockwall, Texas:

Section 1. That the Comprehensive Zoning Ordinance of the City of Rockwall, Texas, and Ordinance No. 80-33, as heretofore amended, be and the same are hereby amended by amending the approved site plan for PD-3, Planned Development District Number 3, on the tract of land containing 30.3536 acres more fully described on Exhibit "A" attached hereto and made a part hereof.

Section 2. That development of Tracts 2, 3, 4, and 5 as designated on Exhibit "B", shall meet the requirements of the area requirements

of "SF-7", Single Family District Classification with the following exceptions:

- A. Buffer Zone One Lot Deep (as designated on Exhibit "B") Minimum Lot Size------8,400 sq. ft. Minimum Unit Size-----1,800 sq. ft.
- B. Buffer Zone Two Lots Deep (as designated on Exhibit "B") Minimum Lot Size------8,400 sq. ft. Minimum Unit Size-----1,500 sq. ft.
- C. Remainder of Land in Tracts 2, 3, 4, and 5

Minimum Lot Size-----7,200 sq. ft. Minimum Unit Size-----1,500 sq. ft.

Section 3. Prior to approval of a development plan on Tracts 2, 3, 4, or 5 as shown on Exhibit "B", a neighborhood park site of three to five acres shall be submitted and approved to be located in Tract 4.

Section 4. That Planned Development District Number 3: The Shores shall be used only in the manner and for the purposes authorized by the Comprehensive Zoning Ordinance of the City of Rockwall, as heretofore amended and as amended hereby, provided that the granting of Planned Development District No. 3, The Shores to the above described tract of land is subject to the following special conditions:

> Prior to the issuance of any building permit in Α. Planned Development District No. 3, The Shores, a comprehensive development plan shall be filed with the Planning and Zoning Commission, and after appropriate recommendation by the Commission, and - after hearing, the City Council shall approve a final development plan, which shall be filed and included as Exhibit "C" and made a part of this ordinance for all purposes. Such development plan shall set forth in detail the requirements for ingress and egress to the property, public or private streets or drives, with adequate right-of-way to conform to the thoroughfare plan of the City of Rockwall, sidewalks utilities, drainage, parking space, height of buildings, maximum lot coverage, yards and open spaces, screening walls or fences and other development and protective requirements considered necessary by the City Council so as to create a reasonable transition to and protection of the adjacent property.

B. All development of property covered by Planned Development District No. 3: The Shores shall be in accordance with the provisions of this ordinance and the finally approved comprehensive site plan and list of approved uses, and no substanial change in the development shall be permitted except after obtaining approval of the change of such site plan in the manner required for changes and amendments to the Comprehensive Zoning Ordinance

Section 5. Any person, firm or corporation violating any of the provisions of this ordinance shall be deemed guilty of a misdemeanor and upon conviction shall be punished by a penalty of fine not to exceed the sum of ONE THOUSAND DOLLARS (\$1,000.00) for each offense and each and every day such offense shall continue shall be deemed to constitute a separate offense.

Section 6. If any section, subsection, sentence, phrase, paragraph, provision of this ordinance or the application of that section, subsection, sentence, phrase, paragraph, or provision to any person, firm, corporation, situation, circumstance is for any reason judged invalid, the adjudication shall not affect any other section, sentence, phrase, word, paragraph, or provision of this ordinance or the application of any other section, subsection, sentence, phrase, paragraph or provision to any other person, firm, corporation, situation, or circumstance, nor shall adjudication affect any other section, subsection, sentence, phrase, paragraph, or provision of the Comprehensive Zoning Ordinance No. 83-23 of the City of Rockwall, Texas, and the City Council declares that it would have adopted the valid portions and applications of the ordinance without the invalid parts and to this end the provisions for this ordinance are declared to be severable.

Section 7. That all ordinances of the City of Rockwall in conflict with the provisions of this be and the same are hereby repealed, and all other ordinances of the City of Rockwall not in conflict with the provisions of this ordinance shall remain in full force and effect. Section 8. That this ordinance shall take effect immediately from and after its passage and the publication of the caption of said ordinance as the law in such cases provides.

DULY PASSED AND APPROVED this 19th day of May, 1986

APPROVED:

-----Mayor

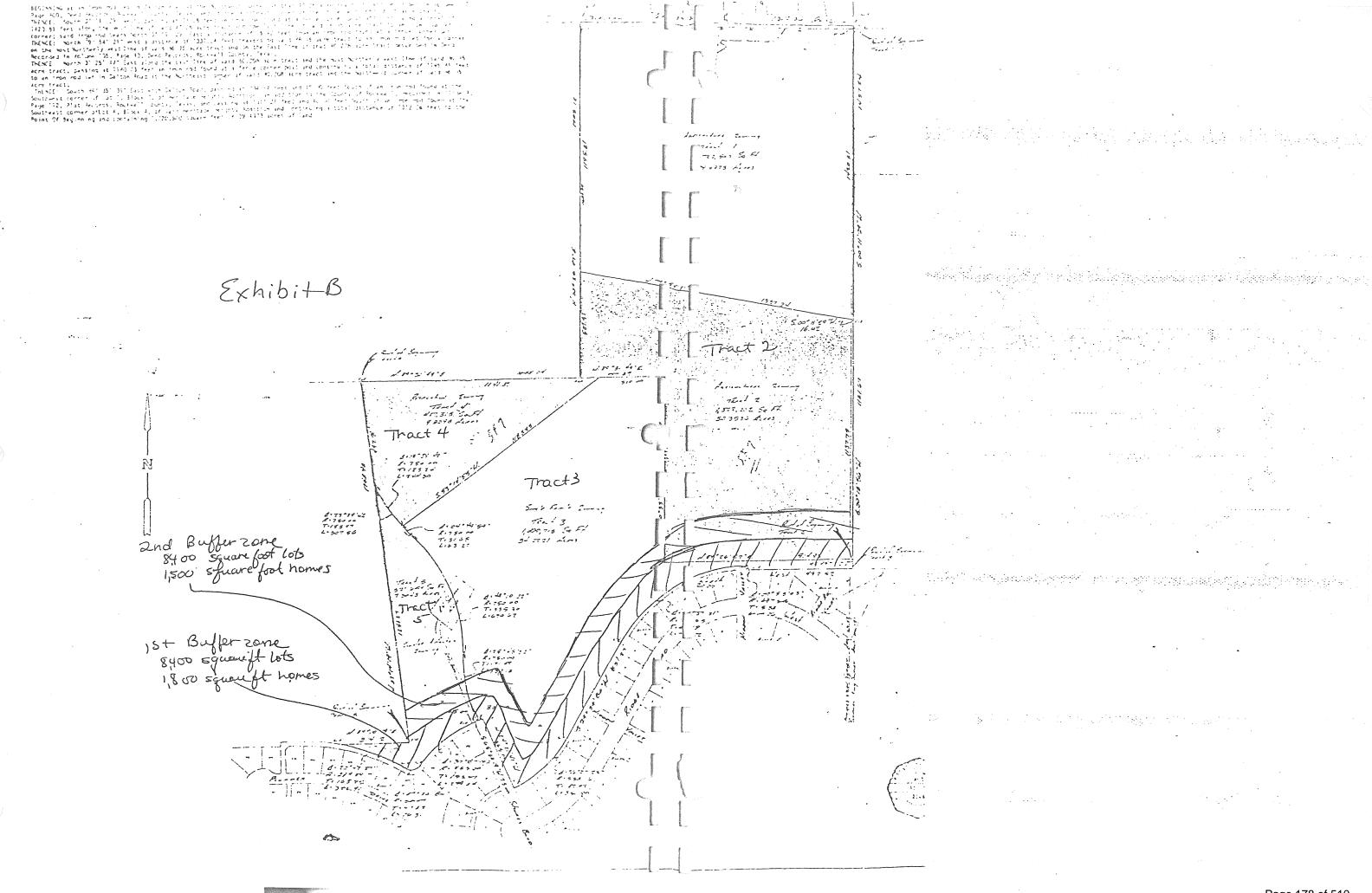
ATTEST:

BY: Jinnifer Sparrett

lst reading 5/5/86
2nd reading 5/19/86

- ----

. -



LOOK@ 86-39

FOR OFFICE USE ONLY

ORDINANCE NO. 86-61

AN ORDINANCE OF THE CITY OF ROCKWALL, TEXAS, AMENDING THE COMPREHENSIVE ZONING ORDINANCE AND ORDINANCE NUM-BER 80-33 AS HERETOFORE AMENDED SO AS TO AMEND PD-3, PLANNED DEVELOPMENT DISTRICT NO. 3, THE SHORES, TO PROVIDE FOR A REVISED THOROUGHFARE PHASING PLAN; PRO-VIDING FOR A PENALTY OF FINE NOT TO EXCEED THE SUM OF ONE THOUSAND DOLLARS (\$1,000.00) FOR EACH OFFENSE; PROVIDING FOR A SEVERABILITY CLAUSE; PROVIDING FOR A REPEALER CLAUSE; PROVIDING FOR AN EFFECTIVE DATE.

WHEREAS, the Planning and Zoning Commission of the City of Rockwall and the governing body of the City of Rockwall, in compliance with the laws of the State of Texas and the ordinances of the City of Rockwall, have given the requisite notices by publication and otherwise, and have held public hearings and afforded a full and fair hearing to all property owners generally, and to all persons interested in and situated in the affected area and in the vicinity thereof, the governing body in the exercise of its legislative discretion has concluded that the Comprehensive Zoning Ordinance of the City of Rockwall should be amended as follows:

NOW, THEREFORE, BE IT ORDAINED by the City Council of the City of Rockwall, Texas:

Section 1. That the Comprehensive Zoning Ordinance of the City of Rockwall, Texas, and Ordinance No. 80-33, as heretofore amended, be and the same are hereby amended by amending Section 2(b) of Ordinance No. 80-33 to hereby read as follows:

> "(b) That there hereby is adopted as a special condition for Planned Development District No. 3 a Thoroughfare Phasing Plan, which plan reads as follows, to-wit:

- Any subsequent platting over the existing Phase 1 up to an additional 200 units shall include a requirement for the design and construction of a northbound left turn lane along SH-205 at its intersection with Ridge Road.
- Additional platting beyond the above 450 dwelling units shall include escrowing sufficient funds for a traffic signal at Ridge Road and SH-205.
- Additional platting beyond a total of 700 dwelling units shall require the construction of either Lakeshore Boulevard or Alamo Road to provide a second means of access into the development.
- 4. Additional platting beyond a total of 1,450 dwelling units shall require the construction of a third means of access

into The Shores with the completion of the road not completed in Section 3.

- 5. The Multifamily tract located adjacent to SH-205 shall not be included in the above numbers so long as direct access from SH-205 is provided into the development of the tract.
- 6. The developer will provide and construct the required streets to City standards and specifications based on current adopted plans and specifications."

Section 2. Any person, firm or corporation violating any of the provisions of this ordinance shall be deemed guilty of a misdemeanor and upon conviction shall be punished by a penalty of fine not to exceed the sum of ONE THOUSAND DOLLARS (\$1,000.00) for each offense and each and every day such offense shall continue shall be deemed to constitute a separate offense.

Section 3. If any section, subsection, sentence, phrase, paragraph, provision of this ordinance or the application of that section, subsection, sentence, phrase, paragraph, or provision to any person, firm, corporation, situation, circumstance is for any reason judged invalid, the adjudication shall not affect any other section, sentence, phrase, word, paragraph, or provision of this ordinance or the application of any other section, subsection, sentence, phrase, paragraph or provision to any other person, firm, corporation, situation, or circumstance, nor shall adjudication affect any other section, subsection, sentence, phrase, paragraph, or provision of the Comprehensive Zoning Ordinance No. 83-23 of the City of Rockwall, Texas, and the City Council declares that it would have adopted the valid portions and applications of the ordinance without the invalid parts and to this end the provisions for this ordinance are declared to be severable.

Section 4. That all ordinances of the City of Rockwall in conflict with the provisions of this be and the same are hereby repealed, and all other ordinances of the City of Rockwall not in conflict with the provisions of this ordinance shall remain in full force and effect.

Section 5. That this ordinace shall take effect immediately from and after its passage and the publication of the caption of said ordinance as the law in such cases provides.

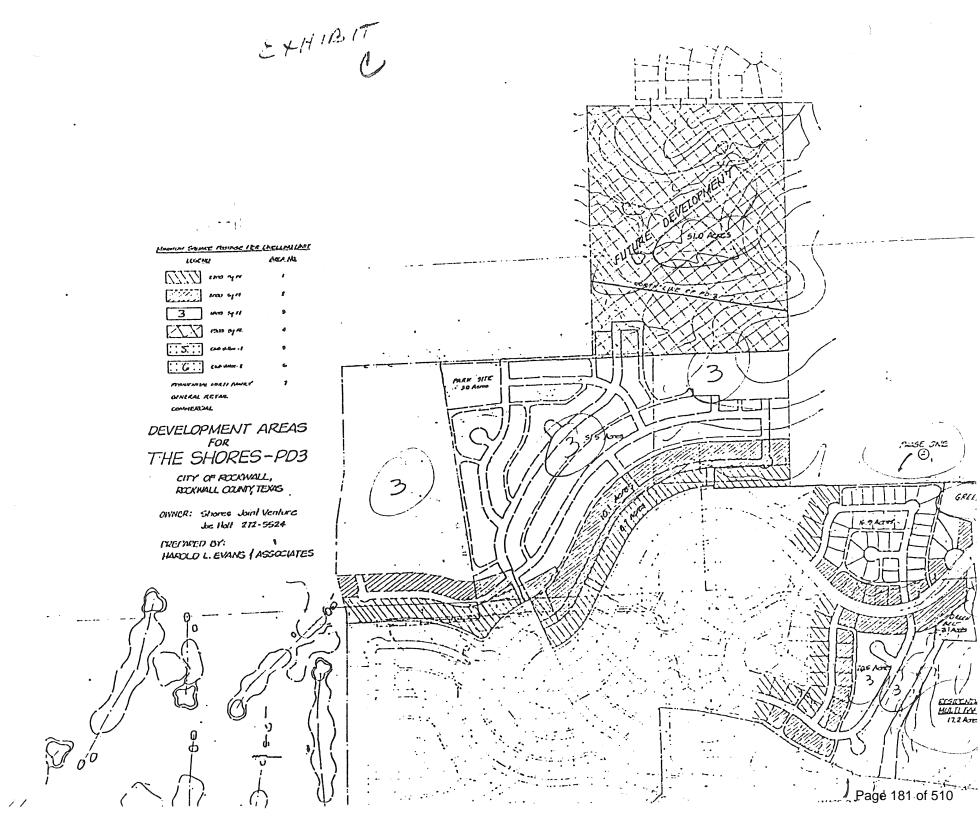
DULY PASSED AND APPROVED this 21st day of July, 1986.

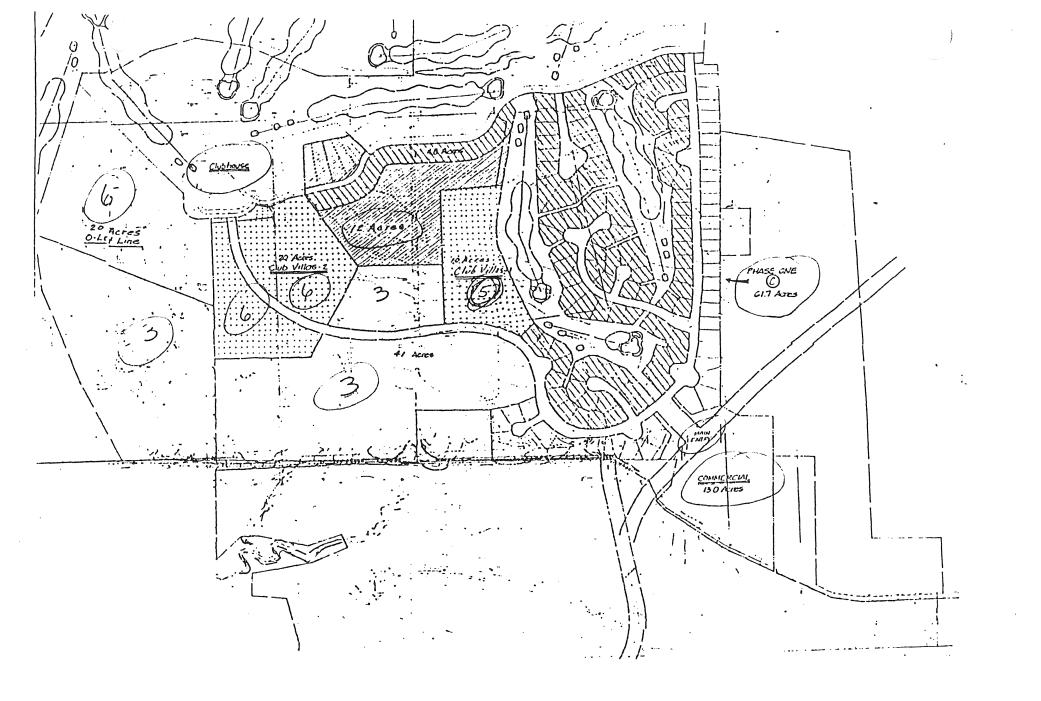
APPROVED:

ATTEST:

h. sieft. lst reading

2nd reading ______7/21/86





ORDINANCE NO. 89-4

1-2-2 C-Cy

AN ORDINANCE OF THE CITY OF ROCKWALL, TEXAS, AMENDING THE COMPREHENSIVE ZONING ORDINANCE OF THE CITY OF ROCKWALL AND ORDINANCE NO. 80-33, AS HERETOFORE AMENDED, SO AS TO AMEND THE APPROVED PRELIMINARY PLAN ON PD-3 PLANNED DEVELOPMENT DISTRICT NUMBER 3; ATTACHING THE APPROVED PRELIMINARY PLAN AS EXHIBIT "B"; ADOPTING REVISED AREA REQUIREMENTS AS SHOWN ON EXHIBIT "C"; PROVIDING FOR SPECIAL CONDITIONS; PROVIDING FOR A PENALTY OF FINE NOT TO EXCEED THE SUM OF TWO THOUSAND DOLLARS (\$2,000) FOR EACH OFFENSE; PROVIDING FOR A SEVERABILITY CLAUSE; PROVIDING FOR A REPEALER CLAUSE; AND PROVIDING AN EFFECTIVE DATE.

WHEREAS, a change in the Preliminary Plan for PD-3, further described in Exhibit "A", has been submitted by The Shores 205 Joint Venture; and

WHEREAS, the Planning and Zoning Commission of the City of Rockwall and the governing body of the City of Rockwall in compliance with the laws of the state of Texas and the ordinances of the City of Rockwall, have given the requisite notices by publication and otherwise, and have held public hearings and afforded a full and fair hearing to all property owners generally and to all persons interested in and situated in the affected area, and in the vicinity thereof, and the governing body in the exercise of its legislative discretion, has concluded that the Comprehensive Zoning Ordinance of the City of Rockwall and Ordinance No. 80-33 should be amended as follows,

NOW, THEREFORE, BE IT ORDAINED by the City Council of the City of Rockwall, Texas:

Section 1. That the Comprehensive Zoning Ordinance of the City of Rockwall, Texas, as heretofore amended be, and the same is hereby, amended by amending the approved Preliminary Plan for "PD-3" Planned Development District Number 3. That said amended Preliminary Plan is attached hereto as Exhibit "B" and made a part hereof for all purposes.

Section 2. That Planned Development District Number 3 shall be used only in the manner and for the purposes authorized by the Comprehensive Zoning Ordinance of the City of Rockwall, as heretofore amended and as amended hereby, provided that the amendment of the approved Preliminary Plan for Planned Development District Number 3 shall affect only the property shown thereon and said property shall be limited to the uses, density, area, setback and other requirements set forth herein, subject to the following special conditions:

(a) That the preliminary plan attached hereto as Exhibit "B" and made a part hereof shall control the development of Planned Development District Number 3 and any and all such development shall be in strict accordance with such Preliminary Plan.

(b) The 3.1 acre greenbelt shown on Exhibit "B" located south of Ridge Road West between the proposed single family and the multifamily shall be maintained by the owners of the multifamily tract and shall be developed at the time the multifamily tract is developed.

(c) A temporary real estate sales office shall be permitted in the 3.5 acre tract located on the northwest corner of Ridge Road West and SH-205 designated as greenbelt.

(d) Development of areas designated as areas 1-6 on Exhibit "B" shall meet the area requirements as shown on Exhibit "C", attached hereto and made a part hereof.

(e) No substantial change in development of The Shores shall be permitted except after obtaining approval of the change of such development through amendment of this Preliminary Plan in the manner required for changes or amendments to the Comprehensive Zoning Ordinance.

(f) All other area requirements for each use not specifically covered herein or as previously adopted shall be as required in the least restrictive zoning district in the Comprehensive Zoning Ordinance in which such use is allowed.

SECTION 4. Any person, firm or corporation violating any of the provisions of this ordinance shall be punished by a penalty of fine not to exceed the sum of TWO THOUSAND DOLLARS (\$2,000.00) for each offense and each and every day such offense shall continue shall be deemed to constitute a separate offense.

SECTION 5. If any section or provision of this ordinance or the application of that section or provision to any person, firm, corporation, situation or circumstance is for any reason judged invalid, the adjudication shall not affect any other section or provision of this ordinance or the application of any other section or provision to any other person, firm, corporation, situation or circumstance, nor shall adjudication affect any other section or provision of the Comprehensive Zoning Ordinance of the City of Rockwall, Texas, and the City Council declares that it would have adopted the valid portions and applications of the ordinance without the invalid parts and to this end the provisions of this ordinance shall remain in full force and effect.

SECTION-6. That all ordinances of the City of Rockwall in conflict with the provisions of this ordinance be and the same are hereby repealed to the extent of that conflict.

SECTION 7. That this ordinance shall take effect immediately from and after its passage and the publication of the caption of said ordinance as the law in such case provides.

DULY PASSED AND APPROVED this _20th _____ day of _____March, 1989

APPROVED:

The Chulin Mayor

ATTEST:

Miny Michaels BY_

1st reading <u>3/6/89</u> 2nd reading <u>3/20/89</u> STATE OF TEXAS COUNTY OF ROCKWALL

Exhibit "Au

BEING a tract of land located in the Samuell King Survey, Abstract No. 131; the Thomas Dean Survey, Abstract No. 69; the Nathan Butler Survey, Abstract No. 21; and the Archibald Hanna Survey, Abstract No. 98, said tract being more particular-'y described as follows:

BEGINNING at the point of intersection of the North line of said King Survey with the West right-of-way of State Highway 205; North 89° 30' West, 1507.7 feet to a point for a corner; . THÉNCE: North 0° 49' East, 50 feet to a point for a corner; THENCE: South 89° 43' West, 915.1 feet to a point for a corner; THENCE: North 0° 44' East, 903.2 feet to a point for a corner; THENCE: South 89° 22' West, 1451.9 feet to a point for a corner; THENCE: South 89° 39' West, 765 feet, more or less, to a point on the City of THENCE: Dallas Take Line for Lake Ray Hubbard; Following said Take Line: South 0° 03' West, 738.9 feet; South 9° 47' THENCE: West, 355.1 feet; South 1° 47' West, 330.2 feet; South 13° 51' East, 276 feet; South 0° 03' West, 65 feet; South 0° 53' West, 1921.9 feet; North 89° 49' West, 649.6 feet; North 67° 00' West, 515.9 feet; North 81° 50' West, 375.9 feet; South 75° 14' West, 326.3 feet; South 62° 57' West, 367.1 feet; North 89° 49' West, 160.9 feet; South 17° 48' West, 1068.5 feet; South 6° 03' East, 448.3 feet; South 21° 51' East, 675.2 feet; and South 28° 28' East, 607.6 feet to a point in a County Road and the South line of said Butler Survey; South 89° 57' East, 636.1 feet to a point for a corner; . THENCE: South 89° 29' East, 1396.8 feet to a point for a corner; THENCE: North 0° 26' West, 353.5 feet to a point for a corner; THENCE: South 89° 36' East, 503.7 feet to a point for a corner; THENCE: South 1° 17' East, 348.2 feet to a point for a corner; THENCE: South 89° 56' East, 1253.6 feet to a point for a corner; South 13° 39' West, 185 feet to a point for a corner; ENCE: IHENCE: South 45° 44' West, 146.1 feet to a point for a corner; THENCE: South 42° 40' East, 99 feet to a point for a corner; THENCE: South 56° 04' East 465.3 feet to a point for a corner; THENCE: South 63° 32' East, 383.3 feet to a point for a corner; THENCE: North 0° 33' East, 790.6 feet to a point for a corner; THENCE: North 0° 03' East, 279.4 feat to a point for a corner; THENCE: North 88° 39' West, 229.1 feet to a point for a corner; THENCE: North 60° 24' West, 140.3 feet to a point for a corner; THENCE: North 0° 47' East, 1786.6 feet to a point for a corner; . THENCE: North 1° 13' West, 518.1 feet to a point for a corner; THENCE: North 89° 07' West, 99.1 feet to a point for a corner; THENCE: North, 435 feet to a point for a corner; THENCE: North 40° 08' East, 259.5 feet to a point for a corner; THENCE: North 1° 40' East, 629.1 feet to a point for a corner; THENCE: South 84° 39' East, 252.6 feet to a point for a corner; THENCE: South 77° 52' East, 201.2 feet to a point for a corner; THENCE: South 76° 30' East, 242.3 feet to a point for a corner; THENCE: South 54° 42' East, 245.7 feet to a point for a corner; THENCE: South 62° 04' East, 210.1 feet to a point for a corner; THENCE: South 64° 26' East, 320.8 feet to a point for a corner; THENCE: South &2° 40' East, 397.5 feet to a point for a corner; THENCE: South 80° 07' East, 422.3 feet to a point for a corner; THENCE: South 80° 08' East, 309 feet to a point for a corner; THENCE:

•

1

, THENCE:	North 10°06' West, 236.3 feet to a point for a corner;
- THENCE:	North 2° 24' East, 550.1 feet to a point for a corner;
	North 2°03' East, 507.4 feet to a point for a corner;
THENCE:	North 0° 12' East, 451.2 feet to a point on the Westerly right-of-way
	of State Highway 205;
HENCE:	Following said right-of-way line North 7°06' West a distance of 371

ferror: rollowing said right-of-way line North 7°06' West a distance of 371 feet to the Place of Beginning and Containing 587 Acres of Land, more or less.

•.

page 3 of 3

Exhibit "A"

ιή.

EGINNING at an iron rod on the East line of the above mentioned 86.95 acre tract, said iron rod bears North O° 18' 56" a istance of 43.94 feet along the East line of said 86.95 acre tract from the most Northerly East corner of Lot 5, Block M, f The Shores, Phase One, An Addition to the City of Rockwall recorded in Slide A, Page 299, Plat Records, Rockwall County, exas;

HENCE: South 89° 26' 57" West a distance of 914.93 feet to an iron rod set for a corner on the most Southerly West line of aid 86.95 acre tract and on the most Northerly East line of the above mentioned 439.7 acre tract;

HENCE: North O° 33' 27" East a distance of 893.40 feet along said West line and said East line to an iron rod set at an Ell" corner of said 86.95 acre tract and at the Northeast corner of said 439.7 acre tract;

IENCE: South 89° 31' 49" West a distance of 407.85 feet along the North line of said 439.7 acre tract and the most Westerly buth line of said 86.95 acre tract to an iron red found for a corner at the most Northerly Southwest corner of said 86.95 tre tract and at the Southeast corner of that 80.208 acre tract of land described in Deed Recorded in Volume 105, Page 43, bed Records, Rockwall County, Texas;

ENCE: North 0° 25' 47" East a distance of 507.31 feet along the East line of said 80.208 acre tract and the most Northerly est line of said 86.95 acre tract to an iron rod set for a corner;

ENCE: South 79° 54' 21" East a distance of 1337.24 feet traversing said 86.95 acre tract to an iron rod set for a corner on The East line of said 86.95 acre tract;

(ENCE: South O° 11' 29" West a distance of 16.42 feet along said East line to an iron rod found for a correr:

IEBCE: South 0° 18' 56" West a distance of 1137.73 feet continuing along said East line and containing 1,322,202 square feet

- 30.3536 acres of land.

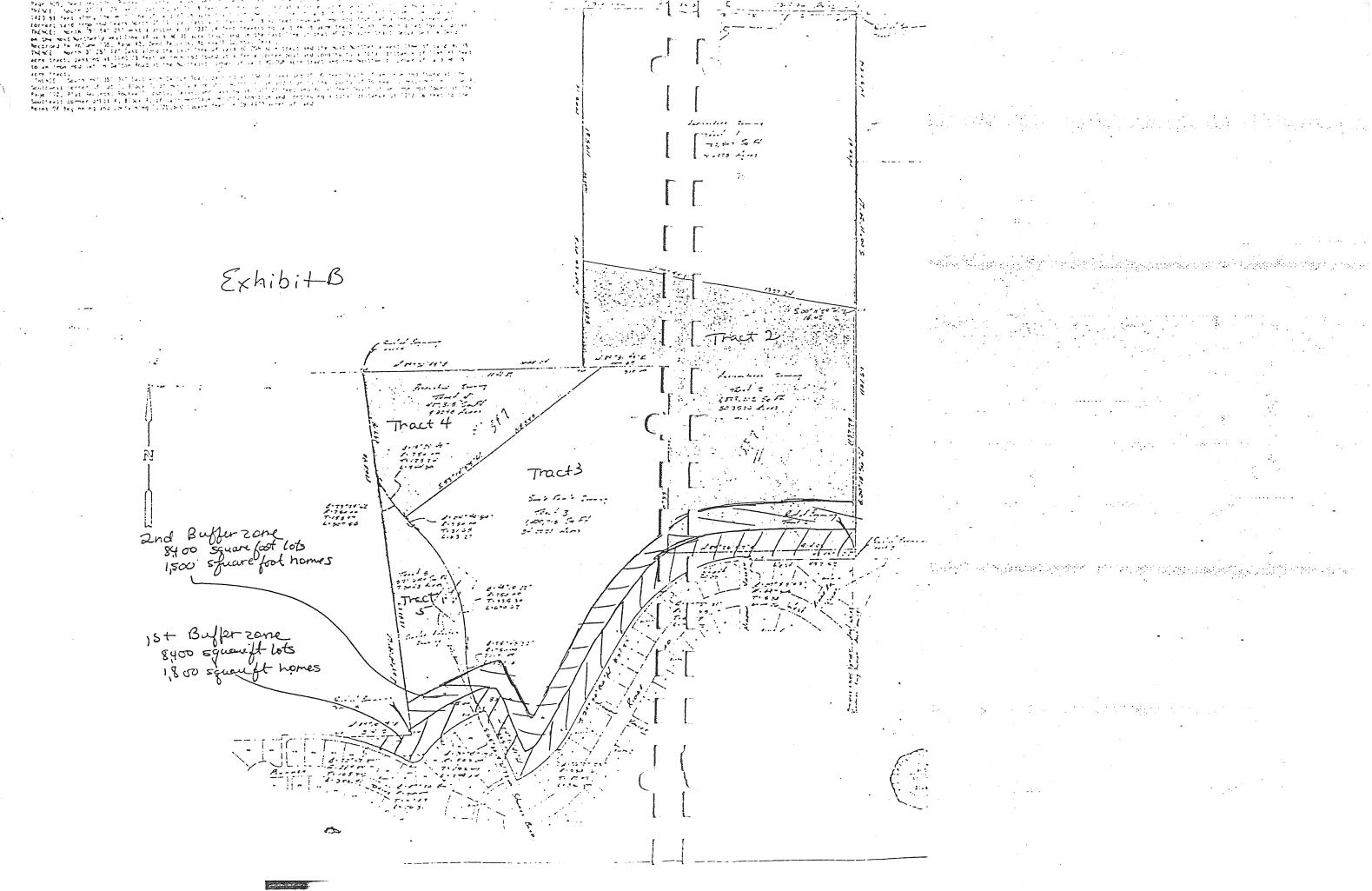


EXHIBIT "C"

PD 3 - THE SHORES

AREA REQUIREMENTS - AREA - 1

- 1. Hinimum lot area -9000 square feet
- 2. Max. no. of single family duelling units per lot 1
- 3. Minimum square footage per dvelling unit 2200 square feet
- 4. Minimum lot Width 70 feet at building line
- 5. Minimum lot depth 100 feet
- 6. Minimum depth of front set back 20 feet
- 7. Minimum depth of rear set back 10 feet
- 8. Minimum width of side set back
 - a) Internal lot 5 feet
 - b) Sideyard set back -abutting street 15 feet
 - c) Sideyard set back abutting an arterial 20 feet
- 9. Mininum distance between separate buildings on the same lot or parcel of Tand 10 feet
- 10. Maximum building area as a percentage of lot area 35%
- 11. Maximum height of structures 36 feet
- 12. Minimum number of off street parking spaces per unit 2 (the garage area will not be considered)

AREA REQUIREMENTS - AREA - 2

- 1. Minimum lot area -8400 square feet
- 2. Max. no. of single family dwelling units per lot 1
- 3. Minimum square footage per dwelling unit 2000 square feet
- 4. Minimum lot Width 60 feet at building line
- 5. Minimum lot depth 100 feet
- 6. Minimum depth of front set back 20 feet
- 7. Minimum depth of rear set back 10 feet
- 8. Minimum width of side set back
 - a) Internal lot 6 feet
 - b) Sideyard set back -abutting street 15 feet
 - c) Sideyard set back abutting an arterial 20 feet
- 9. Miminum distance between separate buildings om the same lot or parcel of land 10 feet
- 10. Maximum building area as a percentage of lot area 35%
- 11. Maximum height of structures 36 feet
- 12. Minimum number of off street parking spaces per unit 2 (the garage area will not be considered)

AREA REQUIREMENTS - AREA - 3

- 1. Minimum lot area -7200 square feet
- 2. Max. no. of single family dwelling units per lot 1
- 3. Minimum square footage per dwelling unit 1800 square feet
- 4. Minimum lot Width 60 feet at building line
- 5. Minimum lot depth 100 feet
- 6. Minimum depth of front set back 20 feet
- 7. Minimum depth of rear set back 10 feet
- 8. Minimum width of side set back
 - a) Internal lot 5 feet

.. •

- b) Sideyard set back -abutting street 15 feet
- c) Sideyard set back abutting an arterial 20 feet
- 9. Miminum distance between separate buildings om the same lot or parcel of land 10 feet
- 10. Maximum building area as a percentage of lot area 35%
- 11. Maximum height of structures 35 feet
- 12. Minimum number of off street parking spaces per unit 2 (the garage area will not be considered)

AREA REQUIREMENTS - AREA - 4

- 1. Minimum lot area -7200 square feet
- 2. Max. no. of single family dwelling units per lot 1
- 3. Minimum square footage per dwelling unit 1500 square fect
- 4. Minimum lot Width 60 feet at building line
- 5. Minimum lot depth 100 feet
- 6. Minimum depth of front set back 20 feet
- 7. Minimum depth of rear set back 10 feet
- 8. Minimum width of side set back
 - a) Internal lot 5 feet
 - b) Sideyard set back -abutting street 15 feet
 - c) Sideyard set back abutting an arterial 20 feet
- 9. Miminum distance between separate buildings on the same lot or parcel of land 10 feet
- 10. Maximum building area as a percentage of lot area 35%
- 11. Maximum height of structures 36 feet
- 12. Minimum number of off street parking spaces per unit 2 (the garage area will not be considered)

AREA REQUIREMENTS - CLUB VILLAS - 1 Area - 5

- 1. Minimum lot area -5000 square feet
- 2. Max. no. of single family duelling units per lot 1
- 3. Minimum square footage per duelling unit 1,800 square feet
- 4. Minimum lot Width 50 feet at building line
- 5. Minimum lot depth 90 feet
- 6. Minimum depth of front set back 20 feet plus 1'/ft. of ht. over 25 feet.
- 7. Ninimum depth of rear set back 10 feet
- Minimum width of side set back
 - a) Internal lot O feet on one side, 10 feet on other side.
 - b) Sideyard set back -abutting street 15 feet
 - c) Sideyard set back abutting an arterial 20 feet
- 9. Mininum distance between separate buildings on the same lot or parcel of land 10 feet
- 10. Maximum building area as a percentage of lot area 50%
- 11. Maximum height of structures 30 feet
- 12. Minimum number of off street parking spaces per unit 2 (the garage area will not be considered)

AREA REQUIREMENTS - CLUB VILLAS - 2/zero Lot Line - Area

- 1. Minimum lot area -5000 square feet
- 2. Max. no. of single family duelling units per lot 1
- 3. Minimum square footage per duelling unit 1250 square feet
- 4. Minimum lot Width 50 feet at building line
- 5. Ninimum lot depth 90 feet
- 6. Minimum depth of front set back 20 feet plus 1'/ft. of ht. over 25 feet.
- 7. Hinimum depth of rear set back 10 feet
- Minimum width of side set hack
 - a) Internal lot O feet on one side, 10 feet on other side.
 - b) Sideyard set back -abutting street 15 feet
 - c) Sideyard set back abutting an arterial 20 feet
- 9. Mininum distance between separate buildings on the same lot or parcel of land 10 feet

11

- 10. Maximum building area as a percentage of lot area 50%
- 11. Maximum height of structures 30 feet

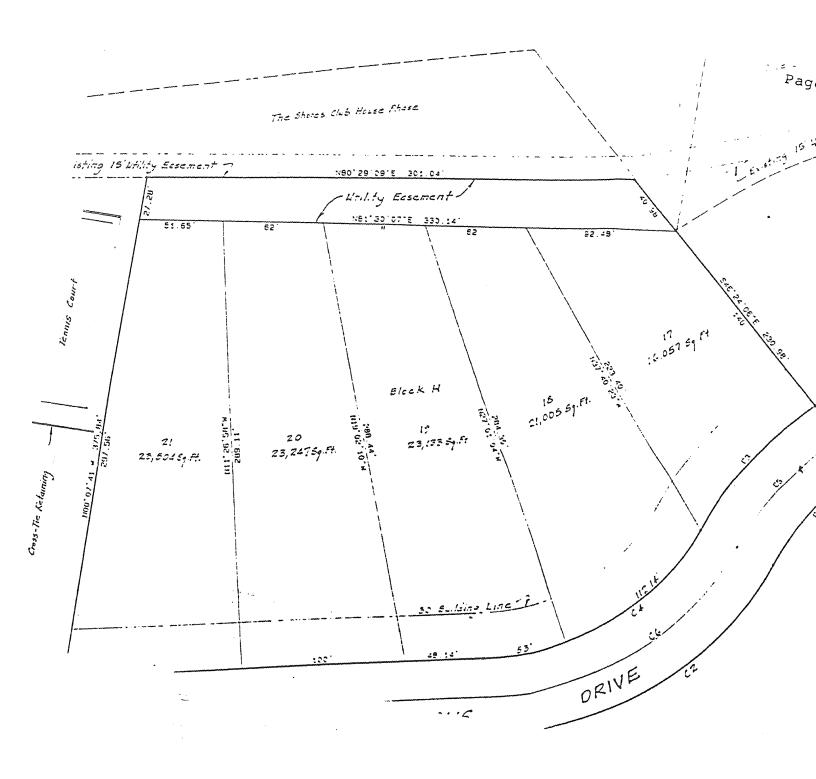
12. Minimum number of off street parking spaces per unit - 2 (the garage area Will not be considered)

AREA REQUIREMENTS - CLUB HOUSE TRACT (3.7 Acres North of Champions Drive)

- 1. Max. no. of single family dwelling units per lot 1
- 2. Minimum square footage per duelling unit
 - a) Lot 17, Block A, 2200 square feet
 - b) Lots 18, 19, 20, 4 21, Block A, 2000 square feet
- 3. The lot width, lot depth and lot area of the 5 lots shall conform to the dimensions as shown on Page 8" of this Exhibit.
- 4. Minimum depth of front set back 30 feet
- 5. Minimum depth of rear set back 25 feet
- 6. Minimum width of side set back 10 feet
- 7. Himinum distance between separate buildings on the same lot or parcel of land 10 feet

. .

- 8. Maximum building area as a percentage of lot area 35%
- Haximum height of structures 30 feet
- 10. <u>Hinimum number of off street parking spaces per unit</u> 2 (the garage area will not be considered)
- 11. No Garage shall open on Champions Drive.



.• ·

CREIE ..

EGINNING at an iron rod on the East line of the above mentioned 86.95 acre tract, said iron rod bears North O° 18' 56" a istance of 43.94 feet along the East line of said 86.95 acre tract from the most Northerly East corner of Lot 5, Block M, f The Shores, Phase One, An Addition to the City of Rockwall recorded in Slide A, Page 299, Plat Records, Rockwall County, exas;

HENCE: South 89° 26' 57" West a distance of 914.93 feet to an iron rod set for a corner on the most Southerly West line of and 86.95 acre tract and on the most Northerly East line of the above mentioned 439.7 acre tract;

ENCE: North 0° 33' 27" East a distance of 893.40 feet along said West line and said East line to an iron rod set at an 11" corner of said 86.95 acre tract and at the Northeast corner of said 439.7 acre tract;

UNCE: South 89° 31' 49" West a distance of 407.85 feet along the North line of said 439.7 acre tract and the most Westerly buth line of said 86.95 acre tract to an iron red found for a corner at the most Northerly Southwest corner of said 86.95 are tract and at the Southeast corner of that 80.208 acre tract of land described in Deed Recorded in Volume 105, Page 43, are Records, Rockwall County, Texas;

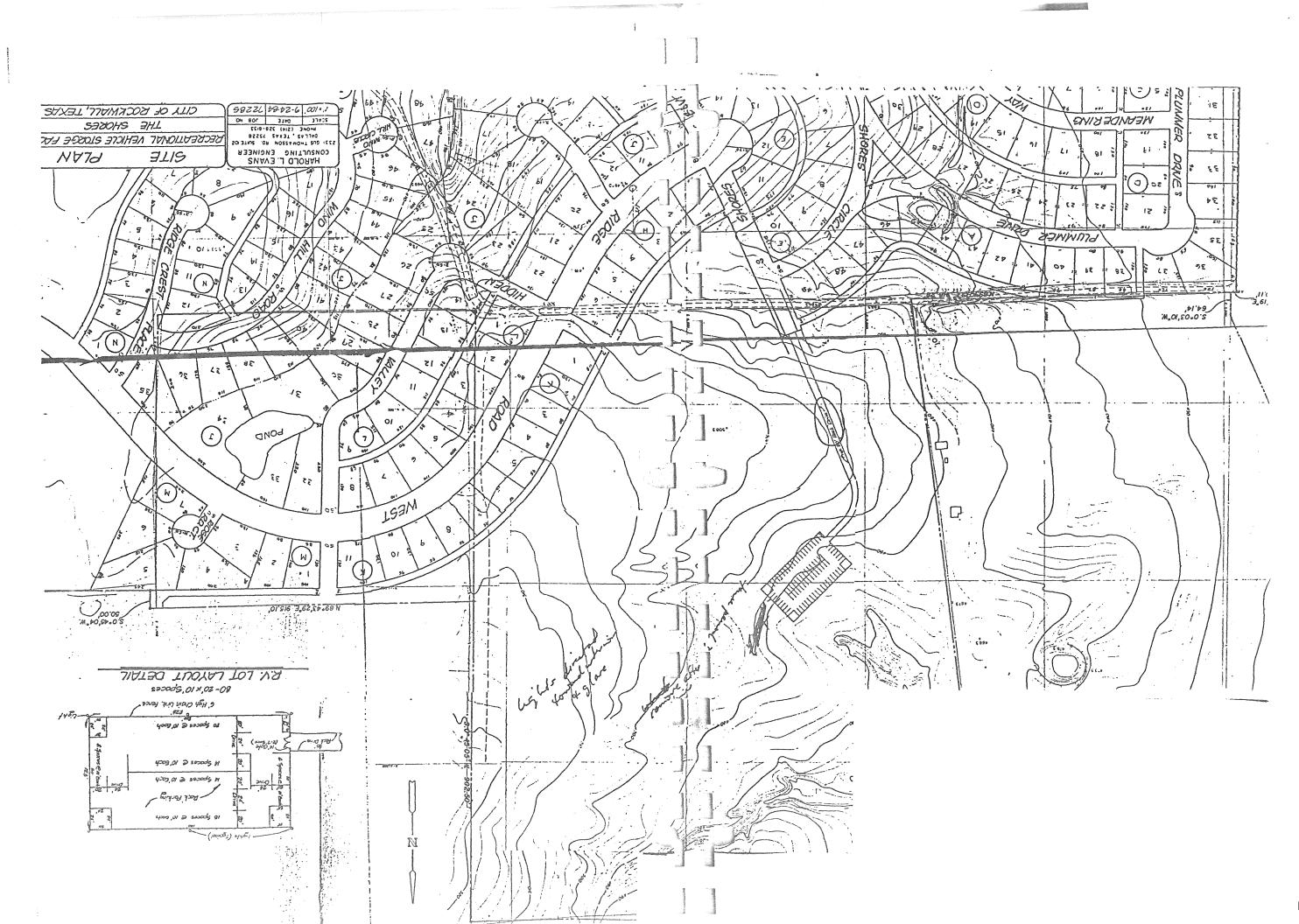
ENCE: North 0° 25' 47" East a distance of 507.31 feet along the East line of said 80.208 acre tract and the most Northerly est line of said 86.95 acre tract to an iron rod set for a corner;

ENCE: South 79° 54' 21" East a distance of 1337.24 feet traversing said 86.95 acre tract to an iron rod set for a corner or The East line of said 86.95 acre tract;

ENCE: South 0° 11' 29" West a distance of 16.42 feet along said East line to an iron rod found for a correr:

ENCE: South 0° 18' 56" West a distance of 1137.73 feet continuing along said East line and containing 1,322,202 square feet

- 30.3536 acres of land.



ORDINANCE NO. 94-35

AN ORDINANCE OF THE CITY OF ROCKWALL, TEXAS, AMENDING THE COMPREHENSIVE ZONING ORDINANCE AND ORDINANCES NO. 80-33 AND 89-4 OF THE CITY OF ROCKWALL, TEXAS, AS HERETOFORE AMENDED, SO AS TO GRANT A CHANGE IN LAND USE DESIGNATION FROM AGRICULTURAL, MULTIFAMILY AND GENERAL RETAIL TO SINGLE FAMILY DETACHED LAND USE DESIGNATION AND AMEND THE PRELIMINARY PLAN FOR A PORTION OF PD-3, MORE FULLY DESCRIBED HEREINAFTER; PROVIDING SPECIAL CONDITIONS; PROVIDING FOR AREA REQUIREMENTS; PROVIDING FOR A DEVELOPMENT PLAN; PROVIDING FOR A PENALTY OF FINE NOT TO EXCEED THE SUM OF TWO THOUSAND DOLLARS (\$2,000) FOR EACH OFFENSE; PROVIDING FOR A REPEALER CLAUSE; AND PROVIDING FOR AN EFFECTIVE DATE.

WHEREAS, a request for a change in land use designation under PD-3 and zoning change from agricultural, multifamily and general retail to single family detached residential land use designation was submitted by Homeplace Properties on a tract of land more fully described herein; and

WHEREAS, the Planning and Zoning Commission of the City of Rockwall and the governing body of the City of Rockwall in compliance with the laws of the State of Texas and the ordinances of the City of Rockwall have given the requisite notices by publication and otherwise, and have held public hearings and afforded a full and fair hearing to all property owners generally and to all persons interested in and situated in the affected area, and in the vicinity thereof, and the governing body in the exercise of its legislative discretion, has concluded that the Comprehensive Zoning Ordinance and Ordinances 80-33 and 89-4 of the City of Rockwall should be amended as follows:

NOW, THEREFORE, BE IT ORDAINED by the City Council of the City of Rockwall, Texas:

Section 1. That the Comprehensive Zoning Ordinance and Ordinances No. 80-33 and 89-4 of the City of Rockwall, Texas, as heretofore amended, be and the same are hereby amended so as to approve a change in the preliminary plan for "PD-18" Planned Development District No. 3, on the property described on Exhibit "A", attached hereto and made a part hereof.

<u>Section 2.</u> That Planned Development District No. 3 shall be used only in the manner and for the purposes authorized by the Comprehensive Zoning Ordinance of the City of Rockwall, as heretofore amended and as amended hereby, provided that the granting of Planned Development District No. 3 to the above described tract of land is subject to the following special conditions:

- A. All development of property covered by Planned Development District No. 3, shall be in accordance with the provisions of this ordinance and the finally approved comprehensive development plan and list of approved uses, and no substantial change in the development shall be permitted except after obtaining approval of the changes and amendments in accordance with the provisions of the Comprehensive Zoning Ordinance. All development of the property described on Exhibit "A", attached hereto, shall be substantially in accordance with the Development Plan, attached hereto and made a part hereof as Exhibit "B".
- Β.

The property described on Exhibit "A", attached hereto, shall be used for Single Family Detached residential development and shall be regulated by the area requirements set forth in the SF-10 zoning classification, as currently adopted and as may be amended in the future, except as provided for as follows:

1.	Minimum Lot Size -	7,800 sq. ft. as shown on concept plan 10,000 sq. ft. as shown on concept plan
2.	Minimum dwelling Size -	1,800 sq. ft.
3.	Minimum Lot Depth -	100 ft.
4.	Minimum Lot Width -	60 feet, as measured at the front building line
5.	Minimum Front Yard -	25 ft.
6.	Minimum Rear Yard -	10 ft.
7.	Minimum Side Yard - Internal Lot - Adjacent to Street -	6 ft. 15 ft.
8.	Maximum Building Height -	32 ft.
9.	Maximum Building Coverage -	35%
10.	No front entry garages will be pe	rmitted

C. All development of this tract shall be in accordance with and regulated by the

approved development plan, attached hereto and made a part hereof.

Section 3. Any person, firm, or corporation violating any of the provisions of this ordinance shall be deemed guilty of a misdemeanor and upon conviction shall be punished by

a penalty of fine not to exceed the sum of TWO THOUSAND DOLLARS (\$2,000.00) for each offense and each and every day such offense shall continue shall be deemed to constitute a separate offense.

Section 4. If any section or provision of this ordinance or the application of that section or provision to any person, firm, corporation, situation, or circumstance is for any reason judged invalid, the adjudication shall not affect any other section or provision of this ordinance or the application of any other section or provision to any other person, firm, corporation, situation, or circumstance, nor shall adjudication affect any other section or provision of the Comprehensive Zoning Ordinance No. 83-23 of the City of Rockwall, Texas, and the City Council declares that it would have adopted the valid portions and applications of the ordinance without the invalid parts and to this end the provisions of this ordinance are declared to be severable.

<u>Section 5.</u> That all ordinances of the City of Rockwall in conflict with the provisions of this be and the same are hereby repealed, and all other ordinances of the City of Rockwall not in conflict with the provisions of this ordinance shall remain in full force and effect.

<u>Section 6.</u> That this ordinance shall take effect immediately from and after its passage and the publication of the caption of said ordinance as the law in such cases provides.

DULY PASSED AND APPROVED this 17th day of October, 19924.

APPROVED:

ne K. Villian

ATTEST:

1st reading October 3, 1994

2nd reading October 17, 1994

STATE OF TEXAS COUNTY OF ROCKWALL

÷.

BEING a tract of land situated in the Samuell King Survey, Abstract No. 131, Rockwall County, Texas, and being a part of that 44.514 acre tract of land described as Parcel 2. Tract 2, in Special Warranty Deed to Shores 205 Joint Venture, recorded in Volume 239, Page 53, Deed Records, Rockwall County, Texas, and all of that tract of land as recorded in Volume 185, Page 230, Deed Records, Rockwall County, Texas, and being more particularly described as follows: BEGINNING at a 1/2" iron rod set in an existing road (Ouail Run Road) on the South line of said 44.514 acre tract, at the intersection of said road with a small branch, said Point bears South 65 degrees 15' 32" East a distance of 209.08 feet and South \$3 degrees 28' 53" East a distance of 102.38 feet along said road from the South corner of The Shores Phase Two, an addition to the City of Rockwall recorded in Slide C, Page 102, Plat Records, Rockwall County, Texas; THENCE: With the meanders of said branch, all to points for a corner, as follows: North 05 degrees 20' 52" East a distance of 169.47 feet, South 81 degrees 52' 30" East a distance of 142.20 feet, North 07 degrees 06' 30" West a distance of 98.88 feet, North 34 degrees 27' 30" West a distance of 89.00 feet; North 48 degrees 07' 30" East a distance of 99.00 feet; North 08 degrees 57 30" West a distance of 107.38 feet, North 57 degrees 47 30" East a distance of 123.96 feet, North 01 degree 29' 30" East a distance of 189.00 feet. North 54 degrees 55' 30" East a distance of 163.00 feet. North 38 degrees 27 30" West a distance of 61.00 feet. North 29 degrees 32' 30" East a distance of 128.00 feet, South 55 degrees 32" 30" East a distance of 39.00 feet, South 01 degree 07 30" West a distance of 46.00 feet; South 69 degrees 22' 30" East a distance of 14.00 feet. North 59 degrees 37' 30" East a distance of 33.00 feet. North 09 degrees 49' 30" Eat a distance of 121.00 feet, North 49 degrees 27 30" East a distance of 86.34 feet. THENCE: North 00 degrees 52' 30" West a distance of 183.33 feet to a 1/2" iron rod found for a corner on the South line of Ridge Road West,

THENCE: North 46 degrees 41' 37" East a distance of 145.67 feet with said South line to a 1/2" iron rod found at the beginning of a curve to the right having a central angle of 32 degrees 30' 00", a radius that bears South 43 degrees 28' 23" East a distance of 560.40 feet;

a 1/2" iron rod fund at the end of said curve;

THENCE: North 79 degrees 01' 37" East, passing at 32.76 feet a 1/2" iron rod found at the Southeast corner of said Ridge Road West and continuing a total distance of 44.89 feet to a 1/2" iron rod set for a corner on the West line of State Highway 205, said point being on a curve to the left having a central angle of 02 degrees 59' 01", and a radius that bears north 78 degrees 40' 24" East a distance of 5605.38 feet;

THENCE: Along said curve and with said West line an arc distance of 291.88 feet to a broken concrete right-of-way monument found at the end of said curve;

THENCE: South 14 degrees 21' 09" East a distance of 407.27 feet continuing with said West line

to a 1/2" iron rod found for a corner at a chain link fence corner post;

THENCE: South 76 degrees 42' 59" West a distance of 182.06 feet to a 1/2" iron rod set for a corner on the East line of said 44.514 acre tract and in an abandoned road;

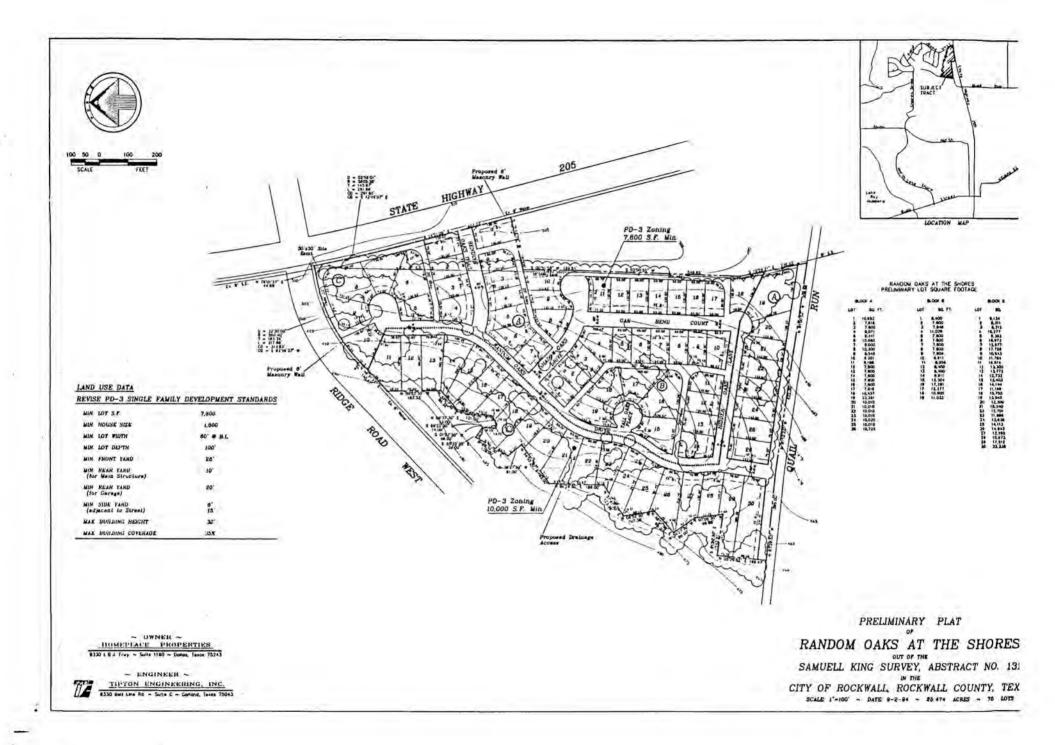
THENCE: Along the East lines of said 44.514 acre tract and with said abandoned road as follows: South 00 degrees 51' 58" West a distance of 199.84 feet to a 1/2" iron rod set for a corner, South 02 degrees 00' 55" West a distance of 548.85 feet to a 1/2" iron rod set for a corner, and South 10 degrees 59' 21" East a distance of 236.02 feet to a 1/2" iron rod found at the Southeast corner of said 44.514 acre tract and in the previously mentioned existing Quail Run Road;

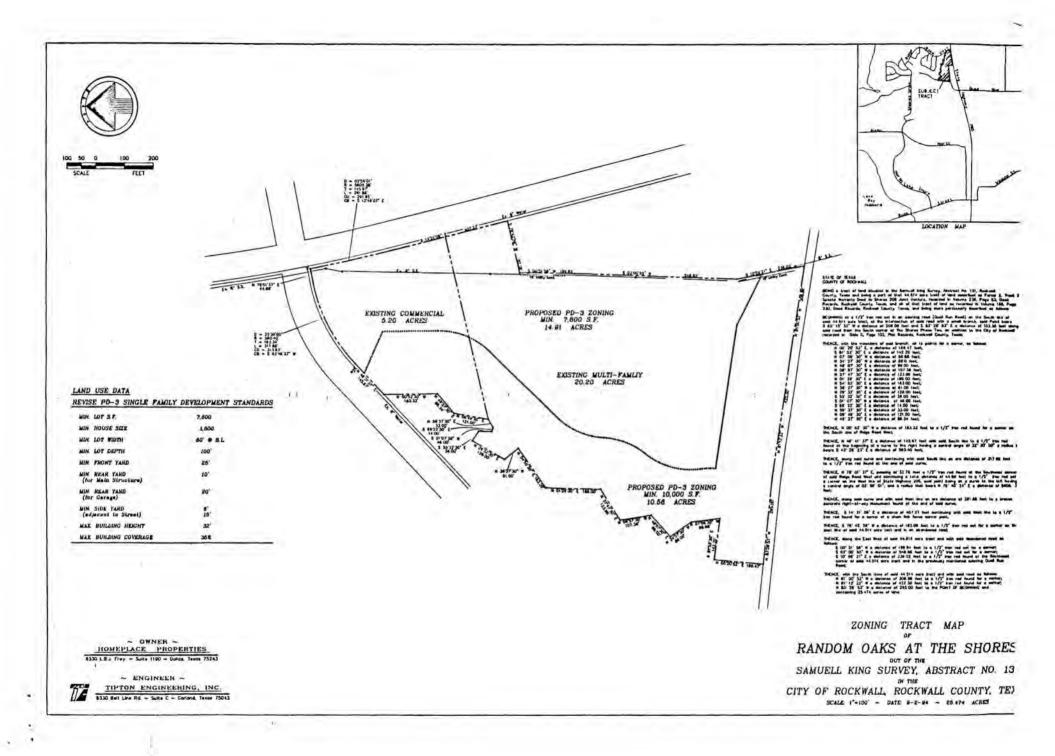
THENCE: With the South lines of said 44.514 acre tract and with said road as follows: North 81 degrees 00° 52" West a distance of 308.86 feet to a 1/2" iron rod found for a corner, North 81 degrees 12' 22" West a distance of 422.30 feet to a 1/2" iron rod found for a corner, and North 83 degrees 28' 53" West a distance of 295.00 feet to the Point of beginning and containing 25.474 acres of land.

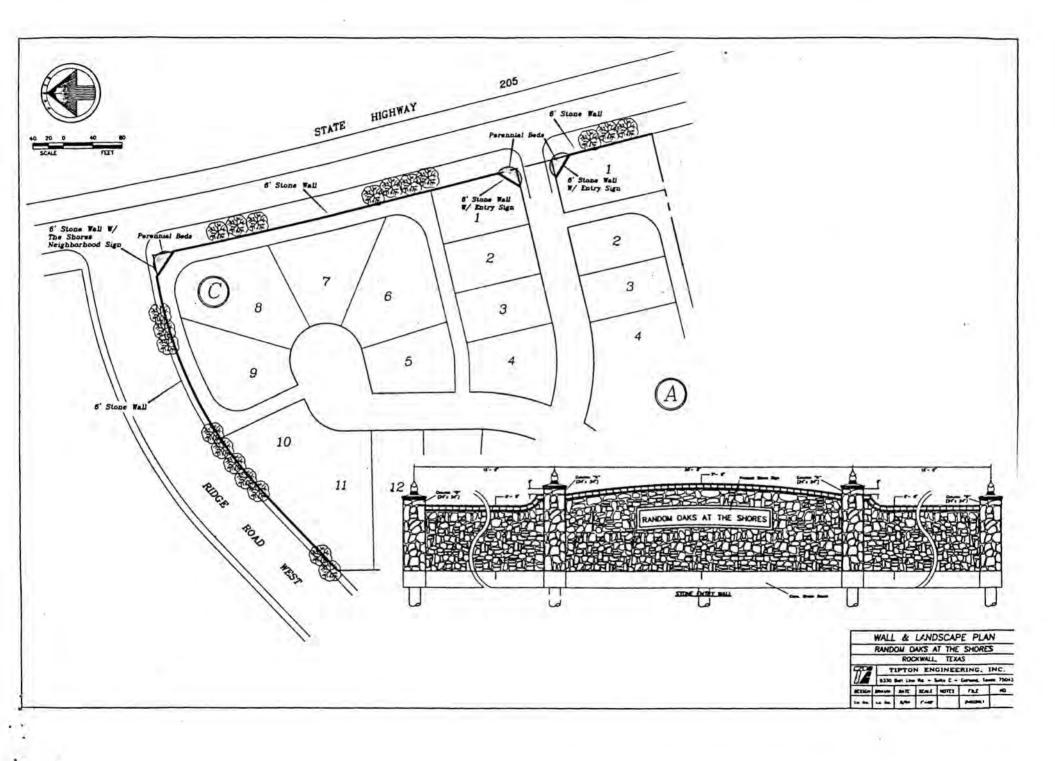
The plat hereon is a true, correct and accurate representation of the property as determined by survey, the lines and dimensions of said property being as indicated by the plat. There are no encroachments, conflicts, or protrusions, except as shown.

Harold L. Evans, P.E., Registered Professional Land Surveyor No. 2146









AN ORDINANCE OF THE CITY OF ROCKWALL, TEXAS, AMENDING THE COMPREHENSIVE ZONING ORDINANCE OF THE CITY OF ROCKWALL AND ORDINANCE NO. 89-4, AS HERETOFORE AMENDED SO AS TO CHANGE THE ZONING ON A TRACT OF LAND DESCRIBED HEREIN FROM AGRICULTURAL TO PD-3 AND TO AMEND THE APPROVED PRELIMINARY PLAN FOR PD-3 ATTACHING THE AMENDED PRELIMINARY PLAN; ADOPTING REVISED AREA REQUIREMENTS; PROVIDING FOR SPECIAL CONDITIONS; PROVIDING FOR A PENALTY OF FINE NOT TO EXCEED THE SUM OF TWO THOUSAND DOLLARS (\$2,000.00) FOR EACH OFFENSE; PROVIDING FOR A SEVERABILITY CLAUSE; PROVIDING FOR A REPEALER CLAUSE; AND PROVIDING FOR AN EFFECTIVE DATE.

WHEREAS, a change in zoning on a tract of land from Agriculture to PD-3, and a change in the Preliminary Plan for portions of PD-3, further described herein, has been initiated by the City of Rockwall; and

WHEREAS, the Planning and Zoning Commission of the City of Rockwall and the governing body of the City of Rockwall, in compliance with the laws of the state of Texas and the ordinances of the City of Rockwall, have given the requisite notices by publication and otherwise, and have held public hearings and afforded a full and fair hearing to all property owners generally and to all persons interested in and situated in the affected area and in the vicinity thereof, the governing body in the exercise of its legislative discretion has concluded that the Comprehensive Zoning Ordinance of the City of Rockwall should be amended as follows:

NOW, THEREFORE, BE IT ORDAINED by the City Council of the City of Rockwall, Texas:

SECTION 1. That the Comprehensive Zoning Ordinance and official zoning map be changed from Agricultural to PD-3 for the area described in Exhibit "A" attached hereto.

SECTION 2. With respect to the tracts shown in Exhibit "B", the Comprehensive Zoning Ordinance, this ordinance, Ordinance 86-61 and Ordinance 84-59 shall be the sole Planned Development ordinances applicable thereto, and any other Planned Development ordinances, including Ordinance 89-4, hereto applicable to such tracts shall be superseded and amended hereby. Items not specifically addressed in this ordinance shall comply with the Zoning Ordinance No. 83.23, Subdivision Ordinance, Engineering Standards of Design, Code of Ordinances, as amended or as may be amended in the future and any other development related ordinances as currently approved or as may be amended or approved in the future.

1

SECTION 3. That the Comprehensive Zoning Ordinance of the City of Rockwall, as heretofore amended, be and the same is hereby amended by amending the approved Preliminary Plan for PD-3 for those areas identified in Exhibit "B". That said amended Preliminary Plan is attached hereto as Exhibit "B" and made a part hereof for all purposes.

SECTION 4. That the tracts identified in Exhibit "B" shall be developed and used only in the manner and for the purposes and with the conditions provided in the Comprehensive Zoning Ordinance of the City of Rockwall as heretofore amended, and as amended hereby, provided that by granting this amendment to the approved Preliminary Plan for PD-3 this ordinance shall affect only the property shown in Exhibit "B".

SECTION 5. That development of areas in Exhibit "B" shall be in strict conformance to the area requirements as shown in Exhibit "C" attached hereto and made apart hereof.

SECTION 6. No substantial change in development of the areas as shown in Exhibit "B" shall be permitted other than as shown in Exhibit "B"except after obtaining approval of the change of such development through amendment of the Preliminary Plan in the manner required for changes or amendments to the Comprehensive Zoning Ordinance.

SECTION 7. Prior to or in conjunction with any plat submittal, a concept plan must be submitted for the area being developed for review and approval by the Planning and Zoning Commission and City Council. A north concept plan must be submitted when the northern tracts are developed, a south concept plan must be submitted when the southern tracts are developed, and a Ridge Road concept plan must be submitted when the Ridge Road tracts are developed. If the concept plan is submitted in conjunction with the plat, the review and approval or disapproval will occur simultaneously. The concept plan shall include the following items.

A. The north concept plan shall include the following items;

(i) Identify the general location of the 3 acre neighborhood park site in one of the northern tracts including walkway/pathways connecting the park to the adjacent villages in the northern tracts. It is the intent that the walkway/pathway design will be accomplished with the lot layout in Exhibit "D".

B. The south concept plan shall include the following items;

(i) Provide a general location and conceptual design of walkways/pathways in the southern tracts 4 and 5. It is the intent that the walkway/pathway design will be accomplished with the lot layout in Exhibit "D".

(ii) Provide a general location and conceptual design for access to the lake in the southern tract 4. The walkways/pathways required in section (i) will not be required to connect to the lake access.

C. All concept plans shall include the following items;

(i) Identify locations of any proposed restricted access/gated villages, including description of the proposed entry design, type and maintenance provisions for streets and layout of village.

(ii) A proposed street layout for each phase that shall be subject to review and approval in accordance with the City's Subdivision Regulations and Standards. Street layouts and double loaded streets as shown in Exhibit "D" are included herein in concept only provided, however, that the double loaded streets concept in Exhibit "D"shall form the basis for review and approval by the City with respect to double lot street loading.

(iii) Identify location, type and general design of screening along major roads for areas being platted.

(iv) Identify location of village entry features for each village for areas being platted. Such features shall at a minimum include typical entry features as shown on Exhibit "E".

(v) A lot layout demonstrating how average lot sizes required in Exhibit "C" are met.

Section 8. Prior to any final plat approval of the first phase of the development, the owner(s) of the property must execute and file an instrument creating a Homeowners Association for the areas included in Exhibit "B". The Homeowners Association will be responsible for the maintenance of all common areas, screening walls and features, landscape areas; deed restriction enforcement; and all other functions required to maintain the quality of the development for those areas included in Exhibit "B". To ensure compliance with these provisions the property owner will submit the covenants of the document to the City Attorney for review. The property owner will provide an opportunity for the existing homeowners to join this newly created association on terms acceptable to the property owner, but neither the joinder of the existing homeowners nor the documentation of such opportunity shall constitute a condition precedent or requirement in plat approval.

Section 9. Because review of PD-3 as contained herein has been extensive for more than (6) months prior to the adoption of this ordinance, with the result being the Preliminary Plan herein, the City Council deems that the public interest will not be served by review of this PD on the normal two (2) year cycle. The City Council hereby determines that the Preliminary Plan herein established, promotes and protects the health, safety, morals, and general welfare of the City, which merits an exception to the two year PD review cycle, for which is herein made. The City Council further determines that periodic review as required in the Comprehensive Zoning Ordinance, of the Preliminary Plan herein adopted is still necessary to ensure that the desired

3

objectives are accomplished, but that such review shall not be initiated sooner than eight years from the date of adoption of this ordinance; provided that;

(i) such review may occur if no plat application is filed with the City in any two year period or such longer time as may be provided for in the Comprehensive Zoning Ordinance, for the above mentioned eight years from the date of adoption of this ordinance. In addition, credit for each 2-year period of the above specified eight years will be earned for each subdivision which exceeds 50 lots that is platted and approved unless such lots are 10,000 square feet or larger on the average in the aggregate in which event such credit shall be earned for a subdivision which exceeds 25 lots.

(ii) that such plat application, if filed, pursuant to Chapter 481 of the Government Code shall apply to the particular phase being platted and that any subsequent phases shall not be considered regulated by said application.

Section 10. The Commercial tract six as shown in Exhibit "B" on the south side of North Lakeshore Drive shall comply with the area, use and all other requirements as set forth in the Commercial ("C") zoning district requirements of the Comprehensive Zoning Ordinance as currently adopted or as may hereafter amended.

Section 11. The General Retail tract three as shown in Exhibit "B" on the north side of Ridge Road shall be limited to the uses as shown in Exhibit "G". All other requirements for the development on this tract will be in accordance with the General Retail zoning district of the Comprehensive Zoning Ordinance and the Comprehensive Zoning Ordinance and subject to site plan review by the Planning and Zoning Commission and City Council.

SECTION 12. Any person, firm or corporation violating any of the provisions of this ordinance shall be punished by a penalty of fine not to exceed the sum of TWO THOUSAND DOLLARS (\$2,000.00) for each offense and each and every day such offense shall continue shall be deemed to constitute a separate offense.

SECTION 13. If any section or provision of this ordinance or the application of that section or provision to any person, firm, corporation, situation or circumstance is for any reason judged invalid, the adjudication shall not affect any other section or provision of this ordinance or the application of any other section or provision to any other person, firm, corporation, situation or circumstance, nor shall adjudication affect any other section or provision of the Comprehensive Zoning Ordinance of the City of Rockwall, Texas, and the City Council declares that it would have adopted the valid portions and applications of the ordinance without the invalid parts and to this end the provisions of this ordinance shall remain in full force and effect.

SECTION 14. That all ordinances of the City of Rockwall in conflict with the provisions of this ordinance be and the same are hereby repealed to the extent of that conflict.

SECTION 15. That this ordinance shall take effect immediately from and after its passage and the publication of the caption of said ordinance as the law in such case provides.

DULY PASSED AND APPROVED this <u>24th</u> day of <u>June</u>, 1996

ATTEST:

John BY

APPROVED:

Mayor

1st reading _____6/17/96 6/24/96 2nd reading _

EXHIBIT "A"

Legal Description

.

Page 213 of 510 $^{\leq}$

·

:

.

, 0-

INDEX

1.	Tract I - north of Ridge Road including retail tract
2.	Tract II, Parcel A - south of Ridge Road
3.	Tract II, Parcel B - existing lots in Phase 2, (not applicable to zoning)
4.	Tract III, Parcel A - majority of land south of Champions
5.	Tract III, Parcel B - piece bounded by Shores Blvd, Masters, N Lakeshore Blvd and Rockwall Height's Ltd. tract.
6.	Tract III, Parcel \mathbb{C} - surrounded by golf course
7.	Tract III, Parcel D - existing lots in Phase 3, (not applicable to zoning)
8.	Tract III, Parcel E - 18 acre commercial site
9.	Tract IV - bulk of northern tract including 51 acre "ag zoned"
10.	Tract V - western portion of northern tract

TRACT I:

BEING a tract of land situated in the Samuel King Survey, Abstract No. 131, Rockwall County, Texas, and being all of that 20.341 acre tract of land described as Tract I in Deed to The Shores Country Club, Inc., recorded in Volume 547, page 101, Deed Records, Rockwall County, Texas, and being more particularly described as follows:

BEGINNING at a 1/2 inch iron rod found at the intersection of the West R.O.W. line of State Hwy. 205, a 100-foot R.O.W., and the Northerly R.O.W. line of Ridge Road West, a 100 foot ROW:

THENCE: Along the Northerly R.O.W. lines of said Ridge Road West as follows: South 79 degrees 01 minutes 37 seconds West a distance of 42.96 feet to a 1/2" iron rod found at the point of curvature of a circular curve to the left having a central angle of 32 degrees 30 minutes 00 seconds, a radius of 660.40 feet, and a chord that bears South 62 degrees 46 minutes 37 seconds West a distance of 369.60 feet;

Along said curve an arc distance of 374.60 feet to a $1/2^{\mu}$ iron rod found for a corner;

South 46 degrees 31 minutes 37 seconds West a distance of 230.00 feet to a 1/2" iron rod found at the point of curvature of a circular curve to the right having a central angle of 18 degrees 06 minutes 25 seconds, a radius of 539.45 feet and a chord that bears South 55 degrees 34 minutes 50 seconds West a distance of 169.77 feet;

Along said curve an arc distance of 170,48 feet to a 1/2" iron rod found for a corner; South 25 degrees 22 minutes 01 East a distance of 20.00 feet to a 1/2" iron rod found for a corner at which point Ridge Road West becomes an 80-foot R.O.W., said iron rod being the point of curvature of a circular curve to the right having a central angle of 72 minutes 53 minutes 35 seconds, a radius of 559.45 feet, and a chord that bears North 78 degrees 55 minutes 10 seconds West a distance of 564.71 feet; Along said curve an arc distance of 711.75 feet to a 1/2" iron rod

Along said curve an arc distance of 711.75 feet to a 1/2" iron rod found for a corner; North 42 degrees 28 minutes 23 seconds West a distance of 275.00 feet to a 1/2" iron rod found at the point of curvature of a circular curve to the left having a central angle of 03 degrees 25 minutes 23 seconds, a radius of 1074.53 feet, and a chord that bears North 44 degrees 11 minutes 09 seconds West a distance of 64.24 feet;

Along said curve an arc distance of 64.25 feet to a 1/2" iron rod found at the Southeast corner of Block M of The Shores Phase One, an addition to the City of Rockwall recorded in Cabinet A, Page 299, Plat Records, Rockwall County, Texas;

THENCE: North 25 degrees 05 minutes 57 seconds East along the East line of Block M, passing at 125.00 feet the Northeast corner of Lot 7 and the Southeast corner of Lot 6, Block M, and continuing a total distance of 401.92 feet to a 1/2" iron rod found at the Northeast corner of Block M and at the Northwest corner of said 20.341 acre tract;

THENCE: North 89 degrees 37 minutes OF seconds East a distance of

Exhibit "A" - Page 1

G.F. No. 9508259MC Form No. 020

1

->

761.97 feet along said North line of said 20.341 acre tract to a 1/2" iron rod found for a corner at a fence corner;

THENCE: North 89 degrees 05 minutes 26 seconds East a distance of 575.95 feat continuing along said North line and a fence line to a 1/2" iron rod found on the West line of State Hwy. 205;

THENCE: South 08 degrees 08 minutes 41 seconds East a distance of 308.41 feet to the POINT OF REGINNING and containing 20.341 acres of land, more or less.

TRACT II:

TRACT II, PARCEL A:

BEING a tract of land situated in the Samuel King Survey, Abstract No. 131, Rockwall County, Texas, and being the remainder part of that 20.514 acre tract of land described as Tract II in Deed to The Shores Country Club, Inc., recorded in Volume 547, Page 101, Deed Records, Rockwall County, Texas, and being more particularly described as follows:

BEGINNING at a 1/2 inch iron rod found on the Southerly R.O.W. line of Ridge Road West, an 80-foot ROW at the Northeast corner of The Shores, Phase Two, an addition to the City of Rockwall recorded in Cabinet C, Page 102, Plat Records, Rockwall County, Texas, said iron rod being on a curve to the left having a central angle of 58 degrees 06 minutes 44 seconds, a radius of 639.45 feat, and a chord that bears North 75 degrees 34 minutes 59 seconds East a distance of 621.12 feet;

THENCE: Along said curve and with said Southerly line an arc distance of 648.56 feet to a 1/2" iron rod found for a corner at the Point of Tangency of said curve;

THENCE: North 46 degrees 31 minutes 37 seconds East a distance of 84.33 feet continuing with said Southerly line to a 1/2" iron rod set for a corner at the Northeast corner of said 20.514 acre tract recorded in Volume 547, Page 101, Deed Records, Rockwall County, Texas;

THENCE: South 00 degrees 52 minutes 30 seconds East a distance of 183.33 feet with the East line of said 20.514 acre tract to a $1/2^{"}$ iron rod set for a corner in a small brancy, a nameless tributary of Squabble Creek;

THENCE: In a Southerly direction with the meanders of said branch and with the Easterly lines of said 20.514 acre tract, all to 1/2" iron rods set for corners, as follows: South 49 degrees 27 minutes 30 seconds West a distance of 86.34 feet, South 09 degrees 49 minutes 30 seconds West a distance of 121.00 feet; South 59 degrees 37 minutes 30 seconds West a distance of 33.00 feet; North 69 degrees 22 minutes 30 seconds West a distance of 14.00 feet; North 01 degrees 07 minutes 30 seconds East a distance of 46.00

Exhibit "A" - Page 2

G.F. No. 9508259MC Form No. 020

Ş

feet; North 55 degrees 32 minutes 30 seconds West a distance of 39.00 feet: South 29 degrees 32 minutes 30 seconds West a distance of 128.00 feet; South 38 degrees 27 minutes 30 seconds East a distance of 61.00 feet; South 54 degrees 55 minutes 30 seconds West a distance of 163.00 feet; South 01 degrees 29 minutes 30 seconds West a distance of 189.00 feet; South 57 degrees 47 minutes 30 seconds West a distance of 123.96 feet; South 08 degrees 57 minutes 30 seconds East a distance of 107.38 feet; South 48 degrees 07 minutes 30 seconds West a distance of 99,00 feet; South 34 degrees 27 minutes 30 seconds East a distance of 89,00 feet; South 07 degrees 06 minutes 30 seconds East a distance of 98,88 feet; North 81 degrees 52 minutes 30 seconds West a distance of 142.20 feet South 05 degrees 20 minutes 52 seconds West a distance of 169.48 feet to a 172" iron rod found for a corner in the center of Quail Run Road, a public road; THENCE: North 83 degrees 28 minutes 53 seconds West a distance of 102.38 feet with said road to a 1/2" iron rod found for a corner; THENCE: North 65 degrees 15 minutes 32 seconds West a distance of 209.08 feet continuing with said road to a $1/2^{\pi}$ iron rod set for a corner on the Southeast line of a 20-foot alley at the South corner of the previously mentioned The Shores, Phase Two; THENCE: Along the Easterly lines of said The Shores, Phase Two as follows: North 24 degrees 44 minutes 28 seconds East a distance of 145.00 feet to a 172" iron rod found for a corner on the Southwest R.O.W. line of Wind Hill Road, a 50-foot ROW; South 65 degrees 15 minutes 32 seconds East a distance of 7.50 feet with said Southwest line to a 1/2" iron rod found for a corner at the South R.D.W. corner of said Wind Hill Road; North 24 degrees 44 minutes 28 seconds East a distance of 50.00 feet to a 172" iron rod found for a corner at the East R.O.W. corner of said Wind Hill Road; North 65 degrees 15 minutes 32 seconds West a distance of 43.64 Feet with the Northeast line of said Wind Hill Road to a 1/2" iron rod found for a corner on the Easterly line of a 20-foot alley; THENCE: Along the Easterly line of said 20-foot alley and continuing along the Easterly lines of said addition as follows: North 24 degrees 44 minutes 28 seconds East a distance of 113.33 feet to a 1/2" iron rod found at the beginning of a curve to the left having a central angle of 22 degrees 47 minutes D1 seconds, a radius of 465.47 feet, and a chord that bears North 13 degrees 20 minutes 58 seconds East a distance of 183.88 feet;

Exhibit "A" - Page 3

÷

Along said curve an arc distance of 185.09 feet to a 1/2" iron rod found at the Point of Tangency of said curve; North 01 degrees 57 minutes 27 seconds East a distance of 363.22

North 01 degrees 57 minutes 27 seconds East a distance of 363.22 feet to a 1/2" iron rod found at the beginning of a curve to the right having a central angle of 20 degrees 16 minutes 20 seconds, a radius of 140.00 feet, and a chord that bears North 12 degrees 05 minutes 37 seconds East a distance of 49.28 feet; Along said curve an arc distance of 49.53 feet to a 1/2" iron rod found at the Point of Tangency of said curve; and North 22 degrees 13 minutes 47 seconds East a distance of 113.88 feet to the POINT OF BEGINNING and containing 10.677 acres of land, more or less.

TRACT II, PARCEL B

All lots in The Shores Phase Two, an Addition to the City of Rockwall, Rockwall County, Texas, according to the plat thereof recorded in Cabinet C, Slide 102 of the Plat Records of Rockwall County, Texas; together with Certificate of Correction recorded in Volume 771, Page 171 of the Deed Records of Rockwall County, Texas. SAVE AND EXCEPT Lots 30 thru 36, Block J, Lots LB thru 30, Block N and Lots 2 thru 4 and 10, Block O.

TRACT III:

TRACT III, PARCEL A:

A tract of land situated in the Nathan Butler Survey, Abstract No. 21 and the A. Hanna Survey, Abstract No. 98, Rockwall County, Texas, and being more particularly described as follows:

BEING a part of that 166.635 acre tract of land described as Tract III, in Deed To The Shores Country Club, Inc., recorded in Volume 547, Page 101, Deed Records, and all of that 51.046 acre tract of land described in Warranty Deed to The Shores Country Club, Inc., recorded in Volume 556, Page 54 and a part of that 19.233 acre tract of land described as Tract One and a part of that 49.323 acre tract of land described as Tract Two in the Deed to The Shores Country Club, Inc., recorded in Volume 547, Page 133, Deed Records, Rockwall County, Texas, and being more particularly described as follows:

BEGINNING at a 1/2 inch iron rod found for a corner at the West corner of Shores Blvd., a 60-foot ROW;

THENCE: South 38 degrees 53 minutes 21 seconds East a distance of 60.00 feet to a 1/2" iron rod found for a corner at the South corner of said Shores Blvd., said point being on a curve to the right having a central angle of 00 degrees 30 minutes 04 seconds, a radius of 670.00 feet, and a chord that bears North 51 degrees 21 minutes 42 seconds East a distance of 5.86 feet;

THENCE: Along said curve and with the Southerly line of said shores Blvd, an arc distance of 5.86 feet to a 1/2" iron rod found for a corner on the Southwest line of Masters Drive, a 120 foot

G.F. No. 9508259MC Form No. 020 Exhibit "A" - Page 4

R.O.W.;

ULTER FOR UNDER STORE STORE STORE

THENCE: South 33 degrees 15 minutes 00 seconds East a distance of 218.08 feet to a 1/2" iron rod found for a corner on the Northwesterly line of North Lakeshore Drive, a 100-foot ROW, said point being on an intersecting curve to the left having a central angle of 44 degrees 46 minutes 20 seconds, a radius of 650.00 feet, and a chord that bears South 29 degrees 04 minutes 03 seconds West a distance of 495.10 feet;

__

, 0-10-20

THENCE: Along said curve and with said Northwesterly line an arc distance of 507.93 feet to a 1/2" iron rod found for a corner at the intersection of said Northwesterly line with the South line of said 166.635 acre tract and on the approximate centerline of a County Road known as Alamo a R.O.W. established by prescription;

THENCE: South 89 degrees 02 minutes 36 seconds West a distance of 735.60 feet with said approximate centerline to a 1/2" iron rod found for a corner;

THENCE: North 02 degrees 09 minutes 30 seconds West a distance of 348.23 feet to a 1/2" iron rod found for a corner;

THENCE: South 89 degrees 31 minutes 49 seconds West along a fence line, passing at 489.80 feet a 1/2" iron rod found at a fence corner post and continuing a total distance of 503.70 feet to a 1/2" iron rod found for a corner in the approximate centerline of a North-South County Road, a R.O.W. established by prescripton;

THENCE: South 01 degrees 18 minutes 26 seconds East a distance of 352.44 feet with said County Road to a 1/2" iron rod found for a corner at the intersection of said County Road with the previously mentioned approximate centerline of Alamo Road and the South line of said 166.635 acrestract;

THENCE: South 89 degrees 02 minutes 36 seconds West a distance of 1389.09 feet with said Alamo Road and said South line to a 1/2" iron rod found for a corner at the Southwest corner of said 166.635 acre tract;

THENCE: North 01 degrees 10 minutes 24 seconds West a distance of 13.71 feet to a 1/2" iron rod found at a fence corner post on the north side of said Alamo Road at the Southeast corner of said 51.046 acre tract;

THENCE: South 89 degrees 09 minutes 10 seconds West a distance of 643.51 feet along a washed out fence line on the North side of said Alamo Road to a concrete monument marked CC 32-1 on the City of Dallas Take Line for Lake Ray Hubbard;

THENCE: Along said Take Line and with the West line of said 51.046 acre tract as follows: North 29 degrees 21 minutes 29 seconds West a distance of 607.87 feet to a concrete monument found marked CC 32-2; North 22 degrees 43 minutes 49 seconds West a distance of 675.15 feet to a concrete monument found marked CC 32-3; North 06 degrees 57 minutes 38 seconds West a distance of 448.54

Exhibit "A" - Page 5

G.F. No. 9508259MC Form No. 020

fest to a concrete monument found marked CC-32-4; and North 16 degrees 54 minutes 45 seconds East a distance of 1001.32 feet to a 1/2" iron rod found for a corner at the Northwest corner of said 51.046 acre tract and the most Westerly corner of that 49.323 acre tract of land described as Tract 3 in Warranty Deed to The Shores Country Club, Inc., recorded in Volume 547, Page 133, Deed Records, Rockwall County, Texas;

THENCE: South 52 degrees 13 minutes 12 seconds East a distance of 862.15 feet to a 1/2" iron set for a corner;

THENCE: South 12 degrees 27 minutes 33 seconds East a distance of 175.63 feet to a 1/2" iron rod found for a corner on the Southerly West line of The Shores Club House Phase, an addition to the City of Rockwall recorded in Cabinet A, Page 312, Plat Records, Rockwall County, Texas;

THENCE: Along the West and the Southerly lines of said addition, all to 1/2" iron rods found for corners as follows: South 00 degrees 52 minutes 31 seconds East a distance of 89.44 feet to the beginning of a curve to the left having a central angle of 90 degrees 00 minutes 00 seconds, a radius of 83.00 feet, and a chord that bears South 45 degrees 52 minutes 31 seconds East a distance of 117.38 feet; Along said curve an arc distance of 130.38 feet; North 89 degrees 07 minutes 29 seconds East a distance of 267.00 feet to the beginning of a curve to the left having a central angle of 55 degrees 06 minutes 33 seconds, a radius of 192.00 feet and a chord that bears North 61 degrees 34 minutes 13 seconds East a distance of 177.64 feet; Along said curve an arc distance of 184.67 feet to an intersection curve to the left having a central angle of 50 degrees 13 minutes 22 seconds, a radius of 225.00 feet, and chord that bears North 83 degrees 10 minutes 52 seconds East a distance of 190.97 feet; Along said curve, passing at an arc distance of 190.97 feet; Along said curve, passing at an arc distance of 100.08 feet the Northeast corner of said 51.046 acre tract and the Northwest corner of said 166.635 acre tract and continuing a total arc distance of 197.22 feet to the Point of Reverse Curve of a curve to the right having a central angle of 19 degrees 36 minutes 21 seconds, a radius 01 75.00 feet, and a chord that bears North 67 degrees 52 minutes 21 seconds East a distance of 59.59 feet; and Along said curve an arc distance of 59.88 feet;

THENCE: North 77 degrees 40 minutes 32 seconds East, passing at 106.75 feet the Southeast corner of said Addition and the Southwest corner of Champions Drive, a 50-foot ROW, as dedicated by Plat of The Club House Tract, an addition to the City of Rockwall recorded in Cabinet C, Page 58, Plat Records, Rockwall County, Texas, and continuing with the South line of said Champions Drive a total distance of 374.90 feet to a 1/2" iron rod found for a corner at the beginning of a curve to the left having a central angle of 60 degrees 15 minutes 37 seconds, a radius of 207.01 feet, and a chord that bears North 47 degrees 32 minutes 37 seconds East a distance of 207.82 feet;

THENCE: Along the Southerly lines of said Champions Drive; all to 1/2" iron rods found for corners, as follows:

Exhibit "A" - Page 6

G.F. No. 9508259MC Form No. 020

V

7

Along said curve an arc distance of 217.72 feet to the Point of Reverse Curve of a curve to the right having central angle of 70 degrees 00 minutes 01 seconds, a radius of 200.00 feet, and a chord that bears North 52 degrees 24 minutes 49 seconds East a distance of 229.43 feet; Along said curve an arc distance 244.35 feet; North 87 degrees 24 minutes 49 seconds East a distance of 492.55 feet to the beginning of a curve to the left having a central angle of 60 degrees 00 minutes 00 seconds, a radius of 250.00 feet, and a chord that bears North 57 degrees 24 minutes 49 seconds East a distance of 250.00 feet; 250.00 feet;

Along said curve an arc distance of 261.80 feet; North 27 degrees 24 minutes 49 seconds East a distance of 42.10 feet to a 1/2" iron rod found at the point of reverse curve to the right having a central angle of 04 degrees 10 minutes 57 seconds, a radius of 300.62 feet and a chord that bears North 29 degrees 30 minutes 18 seconds East a distance of 21.94 feet and along said curve an arc distance of 21.94 feet to a 1/2" iron rod set for a corner;

THENCE: Leaving said Southerly line and traversing said 166.635 acre tract, all to 1/2" iron rods set for corners as follows: South 63 degrees 04 minutes 43 seconds East a distance of 70.22 feet; South 09 degrees 35 minutes 43 seconds West a distance of 756.17 feet; South 21 degrees 23 minutes 22 seconds East a distance of 754.41 feet; and South 68 degrees 59 minutes 27 seconds East a distance of 598.42 feet to the POINT OF BEGINNING and ontaining 152.484 acres of land, more or less.

TRACT III, PARCEL B:

Being a tract of land situated in the Nathan Butler Survey, Abstract No. 21 and the A. Hanna Survey, Abstract No. 98, Rockwall County, Texas, and being more particularly described as follow:

BEING a part of that 166.635 acre tract of land described as Tract III, in Deed to The Shores Country Club, Inc., recorded in Volume 547, Page 101, Deed Records, Rockwall County, Texas, and being more particularly described as follows:

BEGINNING at a 1/2" iron rod found at the Southeast corner of Lot 19, Block B, The Shores Phase Three, an addition to the City of Rockwall recorded in Cabinet C, Page 99, Plat Records, Rockwall County, Texas, said point also being on the West line of a 20-foot wide alley;

THENCE: South 00 degraes 11 minutes 46 seconds East a distance of 192.20 feet to a 1/2" iron rod found for a corner at the beginning of a curve to the right having a central angle of 81 degrees 19 minutes 07 seconds, a radius of 35.00 feet, and a chord that bears South 40 degrees 27 minutes 48 seconds West a distance of 45.61 feet;

THENCE: Along said curve and with the line of said alley an arc

Exhibit "A" - Page 7

3

->

distance of 49.67 feet to a 1/2" iron rod found for the most Southerly Northwest corner of said Alley;

THENCE: South 08 degrees 52 minutes 39 seconds East a distance of 20.00 feet to a 1/2" iron rod found for the most Southerly Southwest corner of said Alley;

THENCE: North 81 degrees 07 minutes 21 seconds East a distance of 47.24 feet with the South line of said Alley to a 1/2" iron rod found for a corner on the Northerly East line of said 166.635 acre tract;

THENCE: South 00 degrees 11 minutes 46 seconds East a distance of 25.29 feet with said East line to a 1/2" iron rod found for a corner on the North line of North Lakeshore Drive, a 100-foot ROW;

THENCE: South 81 degrees 07 minutes 21 seconds West a distance of 266.07 feet with said North line to a 1/2" iron rod found for a corner at the beginning of a curve to the left having a central angle of 19 degrees 04 seconds 34 minutes, a radius of 650.00 feet and a chord that bears South 71 degrees 35 minutes 04 seconds West a distance of 215.41 feet;

THENCE: Along said curve and with said North line an arc distance of 216.41 feet to a 1/2" iron rod found for a corner on the Northeast line of Masters Drive, a 120-foot ROW;

THENCE: North 33 degrees 15 minutes 00 seconds West a distance of 218.08 feet with said Northeast line to a 1/2" iron rod found for a corner on the Southerly line of Shores Blvd., a 60-foot ROW, said point being on an intersecting curve to the right having a central angle of 09 degrees 00 minutes 31 seconds, a radius of 670.00 feet, and a chord that bears North 66 degrees 23 minutes 32 seconds East a distance of 105.24 feet;

THENCE: Along said curve and with said Southerly line an arc distance of 105.35 feet to a 1/2" iron rod found for a corner;

THENCE: North 70 degrees 53 minutes 48 seconds East a distance of 104.08 feat to a 1/2" iron rod found for a corner at the beginning of a curve to the left having a central angle of 39 degrees 26 minutes 20 seconds, a radius of 378.17 feat, and chord that bears North 51 degrees 10 minutes 38 seconds East a distance of 255.20 feat;

THENCE: Along said curve and continuing with the Southeast line of said Shores Blvd. an arc distance of 260.31 feet to a 1/2" iron rod found for a corner at the Southwest corner of the previously mentioned Lot 19;

THENCE: South 75 degrees 25 minutes 30 seconds East a distance of 178.05 feet to the POINT OF BEGINNING and containing 3.099 acres of land, more or less.

TRACT III, PARCEL C:

Being a tract of land situated in the Nathan Butler Survey,

Exhibit "A" - Page 8

G.F. No. 9508259MC Form No. 020

Abstract No. 21 and the A. Hanna Survey, Abstract No. 98, Rockwall County, Texas, and being more particularly described as follows:

BEING a part of that 166.635 acre tract of land described as Tract III, in Deed to The Shores Country Club, Inc., recorded in Volume 547, Page 101, Deed Records, Rockwall County, Texas, and being a part of that 19.233 acre tracat of land described as Tract One in Deed to The Shores Country Club, Inc., recorded in Volume 547, Page 133, Deed Records, Rockwall County, Texas, and being more particularly described as follows:

BEGINNING at a 1/2" iron rod found for a corner on the West line of Shores Blvd, a 60-foot ROW, at the Southeast corner of Lot 27, Block C, of The Shores Phase Three, an addition to the City of Rockwall recorded in Cabinet C, Page 99, Plat Records, Rockwall County, Texas, said point being on an intersecting curve to the right having a central angle of 63 degrees 48 minutes 50 seconds, a radius of 318.17 and a chord that bears South 38 degrees 59 minutes 23 seconds West a distance of 336.33 feet;

THENCE: Along said curve and with said West and the Northerly line an arc distance of 354.37 feet to a 1/2" iron rod met for a corner;

THENCE: South 70 degrees 53 minutes 48 seconds West a distance of 104.08 feet to a 1/2" iron rod set for a corner;

THENCE: Leaving said West line and traversing said 165.635 acre tract and said 19.233 acre tract, all to 1/2" iron rods set for corners as follows: North 31 degrees 50 minutes 05 seconds East a distance of 161.69 feet; North 81 degrees 56 minutes 12 seconds West a distance of 454.83 feet; North 28 degrees 54 minutes 30 seconds East a distance of 114.68 feet; North 14 degrees 08 minutes 32 seconds West a distance of 91.45 feet; North 21 degrees 03 minutes 16 seconds West a distance of 438.30 feet; North 02 degrees 35 minutes 55 seconds West a distance of 735.80 feet; North 10 degrees 24 minutes 53 seconds East a distance of 94.77 feet and North 17 degrees 20 minutes 00 seconds West a distance of 90.36 feet to a 1/2" iron rod set for a corner on the South line of Champions Drive, a 50 foot R.O.W., said point being on an intersecting curve to the right having a central angle of 14 degrees 13 minutes 23 seconds, a radius of 300.62 feet and a chord that bears South 89 degrees 41 minutes 52 seconds Bast a distance of 74.43 feet;

THENCE: Along said curve and said South line an arc distance of 74.63 feet to a 1/2" iron rod set at the point of reverse curve to the left having a central angle of 26 degrees 28 minutes 47 seconds, a radius of 584.81 feet and a chord that bears North 84 degrees 10 minutes 26 seconds East a distance of 267.88 feet;

Exhibit "A" - Page 9

G.F. No. 9508259MC Form No. 020

.

THENCE: Along said curve and said south line an arc distance of 270.27 feet to a 1/2" iron rod set for a corner;

THENCE: Leaving said South line and traversing said 165.635 acre tract and said 19.233 acre tract, all to 1/2" Iron rods set for corners, as follows: South 52 degrees 50 minutes 37 seconds East a distance of 24.20 feet: South 02 degrees 52 minutes 30 seconds West a distance of 63.57 feet; South 22 degrees 25 minutes 01 seconds East a distance of 624.65 feet; South 20 degrees 42 minutes 14 seconds East a distance of 739.29 feet; South 64 degrees 25 minutes 47 eaconds East a distance of 113.41 feet to a 1/2" iron rod found at the Southwest corner of said Lot 27; and South 67 degrees 49 minutes 50 seconds East along the south line of said Lot 27 a distance of 130.00 feet to the POINT OF BEGINNING and containing 21.706 acres of land, more or less.

TRACT III, PARCEL D:

ALL Lots in THE SHORES PHASE THREE, an Addition to the City of Rockwall, Rockwall County, Texas, according to the plat thereof recorded in Cabinet C, Slide 99 of the Plat Records of Rockwall County, Texas. SAVE AND EXCEPT Lot 3, Block A, Lots 8, 9, 15, 17, 18 and 19, Block B and Lots 1, 4, 5 thru 7, 10, 13, 14, 16, 17, 18, 19, 20 thru 27, Block C of The Shores Phase Three, an Addition to the City of Rockwall, Rockwall County, Texas.

TRACT III, PARCEL E;

Being a tract of land situated in the Nathan Butler Survey, Abstract No. 21 and the A. Hanna Survey, Abstract No. 98, Rockwall County, Texas, and being more particularly described as follows:

BEING a part of that 166.635 acre tract of land described as Tract III, in Deed to The Shores Country Club, Inc., recorded in Volume 547, Page 101, Deed Records, Rockwall County, Texas and being more particularly described as follows:

BEGINNING at a 1/2 inch iron rod found at the intersection of the South line of North Lakeshore Drive, a 100-foot RON with the Northerly East line of said 166.635 acre tract,

THENCE: South 00 degrees 11 minutes 46 seconds East a distance of 129.42 feet to a $1/2^{11}$ iron rod found for a corner at a fence corner post;

THENCE: South 61 degrees 25 minutes 55 seconds East a distance of 141.05 feet along an old fence line to a fence corner post for a corner at the Northeast base of which is a 1/2" iron rod set;

THENCE: South 89 degrees 31 minutes 24 seconds East a distance of 229.10 feet along a fence line to a 1/2" iron rod found for a corner on the South side of a fence corner post;

Exhibit "A" - Page 10

G.F. No. 9508259MC Form No. 020

ڊ

THENCE: South 00 degrees 49 minutes 23 seconds East a distance of 279.38 feet along a fence line to a 1/2" iron rod found for a corner at a fence corner post;

THENCE: South 00 degrees 19 minutes 31 seconds East along a fence line passing a fence corner post at a distance of 768,4 feet and continuing a total distance of 790.63 feet to a 1/2" iron rod set for a corner in the approximate centerline of a County Road known as Alamo, a R.O.W. established by prescripton; said point being the Southeast corner of said 166.635 acre tract;

THENCE: Along the approximate center of said Road and the South lines of said 166.635 acre tract, all to 1/2" iron rods set for corners as follows: North 64 degrees 24 minutes 42 seconds West a distance of 383.27 feet; North 56 degrees 56 minutes 29 seconds West a distance of 465.30 feet; and North 43 degrees 32 minutes 27 seconds West a distance of 88.95 feet to a 1/2" iron rod set for a corner at the intersection of said Road and a branch, an unnamed tributary to an unnamed tributary of Lake Ray Hubbard;

THENCE: Up said branch in a Northeasterly direction as follows: North 44 degrees 51 minutes 38 seconds East a distance of 145.74 feet to a 1/2" iron rod found for a corner; and North 12 degrees 46 minutes 04 seconds East a distance of 188.42 feet to a 1/2" iron rod found for a corner on the Eastward extension of the approximate centerline of the previously mentioned Alamo Road;

THENCE: South 89 degrees 02 minutes 36 seconds West a distance of 416.96 feet to a 1/2" iron rod found for a corner at the intersection of said extended centerline with the Southeasterly line of the previously mentioned North Lakeshore Drive, said point being on an intersecting curve to the right having a central angle of 73 degrees 02 minutes 30 seconds, a radius of 550.00 feet and a chord that bears North 44 degrees 06 minutes 36 seconds East a distance of 654.63 feet;

THENCE: Along said curve and with said Southerly line an arc distance of 701.15 feet to a 1/2" iron rod found for a corner;

THENCE: North 81 degrees 07 minutes 21 seconds East a distance of 250.80 feet continuing with the Southerly line of North Lakeshore Drive to the Point of Beginning and containing 18.306 acres of land, more or less.

TRACT IV:

BEING a tract of land situated in the Thomas Dean Survey, Abstract No. 69, and the Samuel King Survey, Abstract No. 131, Rockwall County, Texas, and being all of that 121.267 acre tract of land described as Tract IV conveyed to The Shores Country Club, Inc., as recorded in Volume 547, Page 101, Deed Records, Rockwall

Exhibit "A" - Page 11

->

County, Texas, and being more particularly described as follows:

BEGINNING at a 1/2 inch iron rod found at the Southeast corner of said 121.267 acre tract and on the Northerly line of Lot 5, Block M, of the Shores, Phase One, an Addition to the City of Rockwall, recorded in Slide A, Page 299, Plat Records, Rockwall County, Texas;

THENCE: North 90 degrees 00 minutes 00 seconds West a distance of 497.52 feet along the North line of Block M to a 1/2" iron rod found at the point of curvature of a circular curve to the left having a central angle of 00 degrees 53 minutes 03 seconds, a radius of 697.55 feet, and a chord that bears South 89 degrees 33 minutes 29 seconds West a distance of 10.76 feet;

THENCE: Along said curve an arc distance of 10.76 feet to a 1/2" iron rod found for a corner on the East line of Hidden Valley, a 50 foot wide right-of-way;

THENCE: North 00 degrees 00 minutes 00 seconds East 20.00 feet along said East line to a 1/2" iron rod found for a corner at the Northeast corner of Hidden Valley, said iron rod being on a circular curve to the left having a central angle of 59 degrees 37 minutes 31 seconds, a radius of 717.55 feet, and a chord that bears South 59 degrees 19 minutes 40 seconds West a distance of 713.48 feet;

THENCE: Along the North end of Hidden Valley and then the North and Northwest lines of a 20 foot wide alley and the Northwest lines of said Addition as follows: Along said curve an arc distance of 746.72 feet to a 1/2" iron rod found for a corner; South 29 degrees 30 minutes 56 seconds West a distance of 531.27 feet to a 1/2" iron rod found for a corner at the point of curvature of a circular curve to the right having a central angle of 36 degrees 07 minutes 23 seconds, a radius of 558.16 feet, and a chord that bears South 47 degrees 34 minutes 38 seconds West a distance of 346.10 feet; Along said curve an arc distance of 351.90 feet to a 1/2" iron rod found for a corner on the Northeast line of Shores Blvd., a 60 foot wide right-of-way;

THENCE: North 24 degrees 21 minutes 41 seconds West a distance of 365.00 feet along said Northeast line to a 1/2" iron rod found for a corner at the North corner of Shores Blvd.;

THENCE: Along the Northerly end of Shores Blvd. and then the northerly lines of a 20 foot wide alley and the northerly lines of said Addition as follows: South 65 degrees 38 minutes 19 seconds West a distance of 75.00 feet to a 1/2" iron rod found for a corner at the point of curvature of a circular curve to the left having a central angle of 30 degrees 57 minutes 14 seconds, a radius of 555.00 feet, and a chord that bears South 50 degrees 09 minutes 42 seconds West a distance of 296.20 feet; Along said curve an arc distance of 299.84 feet to a 1/2" iron rod found for a corner at the point of reverse curvature of a circular

Exhibit "A" - Page 12

curve to the right having a central angle of 87 degrees 26 minutes 54 seconds, a radius of 50.00 feet, and a chord that bears South 78 degrees 24 minutes 32 seconds West a distance of 69.12 feet; Along said curve an arc distance of 76.31 feet to a 1/2" iron rod found for a corner at the point of reverse curvature of a circular curve to the left having a central angle of 20 degrees 47 minutes 27 seconds, a radius of 889.89 feet, and a chord that bears North 68 degrees 15 minutes 44 seconds West a distance of 321.14 feet; Along said curve an arc distance of 322.91 feat to a 1/2" iron rod found for a corner on the most Southerly North line of said 121.267 acre tract and on the South line of that 31.973 acre tract of land conveyed to The Shores Country Club, Inc., as recorded in Volume 556, Page 54, of the Deed Records, Rockwall County, Texas;

THENCE: North 89 degrees 10 minutes 19 seconds East a distance of 314.12 feet along said line to a 1/2* iron rod found for a corner at the Southeast corner of said 31.973 acre tract and a corner of said 121.267 acre tract;

THENCE: North 07 degrees 14 minutes 19 seconds West along the East line of said 31.973 acre tract and the most Southerly West line of said 121.267 acre tract 1748.98 feet to a 1/2" iron rod found for the Northeast corner of said 31.973 acre tract and the most Westerly Northwest corner of said 121.267 acre tract and on the South line of that 67.296 acre tract conveyed to Coper Hill Corp., as recorded in Volume 878, Page 248 of the Deed Records of Rockwall County, Texas;

THENCE: North 89 degrees 31 minutes 49 seconds East a distance of 1044.04 feet along the South line of said 67.296 acre tract and the most Westerly North line of said 121.267 acre tract to a $1/2^{\mu}$ iron rod found for the Southeast corner of said 67.296 acre tract and an "ell" corner of said 121.267 acre tract;

THENCE: North 00 degrees 25 minutes 47 seconds East along the East line of said 67.296 acre tract and the East line of the David Hodgdon tract described in deed recorded in Volume 132, Page 605, Deed Records, Rockwall County, Texas, and along the most Northerly West line of said 121.267 acre tract, passing at 1688.04 feet a 1/2" iron rod found at a fence corner post and continuing a total distance of 1703;12 feet to a 1/2" iron rod set in the center of Dalton Road at the Northeast corner of said Hodgdon tract and the Northwest corner of said 121.267 acre tract;

THENCE: South 89 degrees 35 minutes 31 minutes East with Dalton Road, passing at 334.54 feet and 40.00 feet South of a 1/2" iron rod found at the Southwest corner of Lot 1, Block C, of Heritage Heights Addition, an addition to the County of Rockwall, recorded in Slide A, Page 112, Plat Records, Rockwall County, Texas, and passing at 1311.21 feet and 40.00 feet South of a 1/2" iron rod found at the Southeast corner of Lot 4, Block A, of said Heritage Heights Addition and continuing a total distance of 1312.36 feet to a 1/2" iron rod Set at the Northeast corner of said 121.267 acre tract;

THENCE: South 0 degrees 11 minutes 29 seconds West passing at 21.28 feet a 1/2" iron rod found at a fence corner post and

Exhibit "A" - Page 13

⇒

continuing a total distance of 1437.24 feet along the East line of said 121.267 acre tract to a 1/2" iron rod found for a corner;

THENCE: South 00 degrees 18 minutes 56 seconds West a distance of 1181.67 feet continuing along the East line of said 121.267 acre tract to the POINT OF BEGINNING and containing 121.267 acres of land, more or less.

TRACT V:

BEING a tract of land situated in the Thomas Dean Survey, Abstract No. 69, Rockwall County, Texas, and being all of that 31.973 acre tract of land known as Tract I conveyed to The Shores Country Club, Inc., by Deed recorded in Volume 556, Page 54, Deed Records, Rockwall County, Texas, and being more particularly described as follows:

BEGINNING at a 1/2" iron rod found for the Southeast corner of said Tract I and the most Southerly "ell" corner of that 121.267 acre tract of land described as Tract IV conveyed to The Shores Country Club, Inc., recorded in Volume 547, Page 101, Deed Records, Rockwall County, Texas;

THENCE: South 89 degrees 10 minutes 19 seconds West a distance of 314.12 feet with the South line of said Tract I and the most Westerly line of said Tract IV to a 1/2" iron rod found for a corner on the North line of a 20 foot alley and the North line of The Shores, Phase One, an addition to the City of Rockwall recorded in Slide A, Page 299, Plat Records, Rockwall County, Texas, said iron rod being on a curve to the left having a central angle of 12 degrees 10 minutes 13 seconds, a radius of 889.89 feet, and a chord that bears North 84 degrees 44 minutes 33 seconds West a distance of 188.67 feet;

THENCE: Along the North lines of said Alley and said Addition as follows: Along said curve an arc distance of 189.02 feet to a 1/2" iron rod set for a corner; South 89 degrees 10 minutes 19 seconds West a distance of 107.69 feet to a 1/2" iron rod set for a corner; and South 00 degrees 49 minutes 41 seconds East a distance of 20.00 feet to a cross cut in concrete for a corner at the Northeast of Lot 34, Block A, of said Addition;

THENCE: South 89 degrees 10 minutes 19 seconds West a distance of 288.72 feet continuing with the North line of said Addition to a 1/2" iron rod set for the Northwest corner of said Addition and the Southwest corner of said Tract I, said iron rod being on the City of Dallas Take Line for Lake Ray Hubbard;

THENCE: Along said Take Line and the West lines of said Tract I as follows: North 0 degrees 14 minutes 23 seconds East, passing at 15.71 feet a concrete monument found marked CC56-1 and continuing a total distance of 59.92 feet to a concrete monument marked CC56-2 found for a corner;

Exhibit "A" - Page 14

-)

North 13 degrees 25 minutes 24 seconds West a distance of 275.70 feet to a concrete monument marked CC56-3 found for a corner; North 02 degrees 09 minutes 47 seconds East a distance of 330,23 feet to a concrete monument marked CC56-4 found for a corner; North 9 degrees 57 minutes 50 seconds East a distance of 354.66 feet to a concrete monument marked CC56-5 found for a corner; and North 00 degrees 23 minutes 13 seconds East a distance of 738.36 feet to a concrete monument marked CC56-6 and CC58-1 found at a fence corner for the northwest corner of said Tract I;

THENCE: North 89 degrees 48 minutes 06 seconds East a distance of 662.61 feet with the North Line of said Tract I to a 1/2" iron rod found for the Northeast corner of said tract and the most Westerly Northwest corner of the previously mentioned 121.267 acre Tract IV;

THENCE: South 07 degrees 14 minutes 19 seconds East a distance of 1748.98 feet with the East line of said Tract I and the West line of said Tract IV to the POINT OF BEGINNING and containing 31.973 acres of land, more or less.

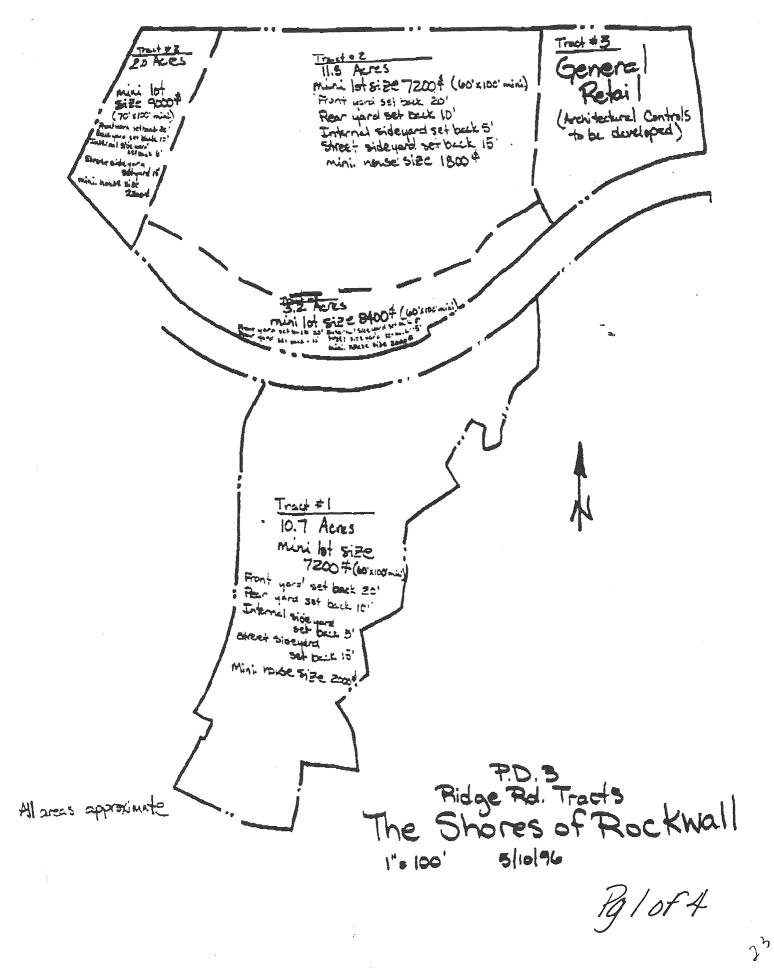
Exhibit "A" - Page 15

EXHIBIT "B"

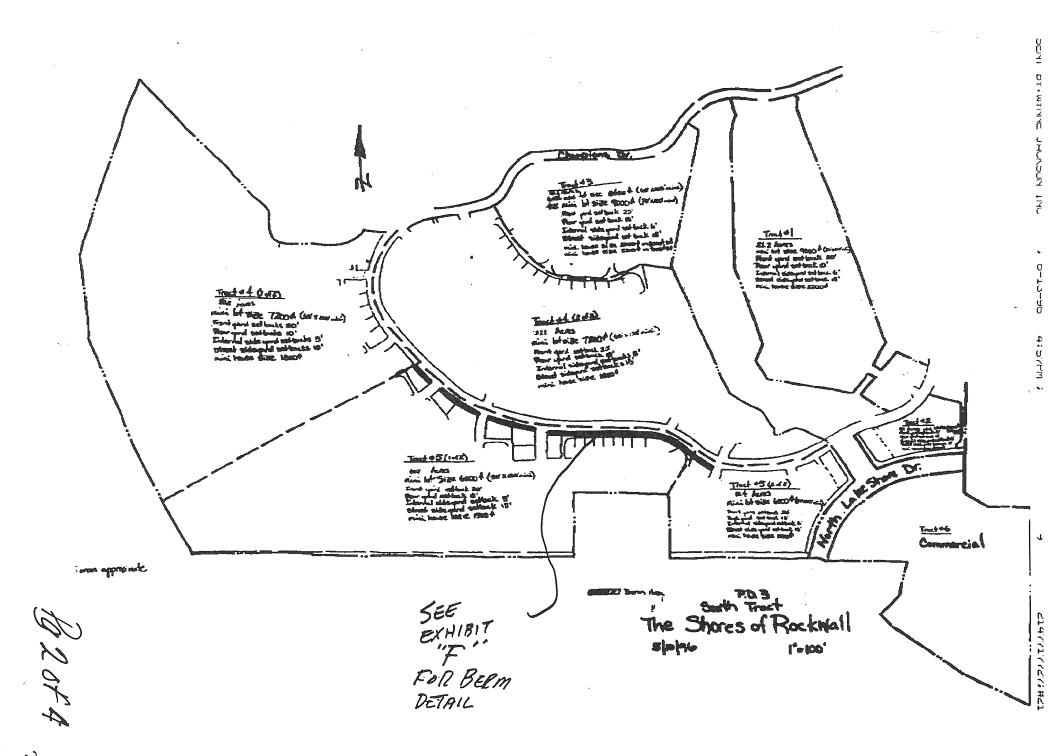
Tract Maps Showing Acreage, Locations of Tracts, Etc. (4 Maps)

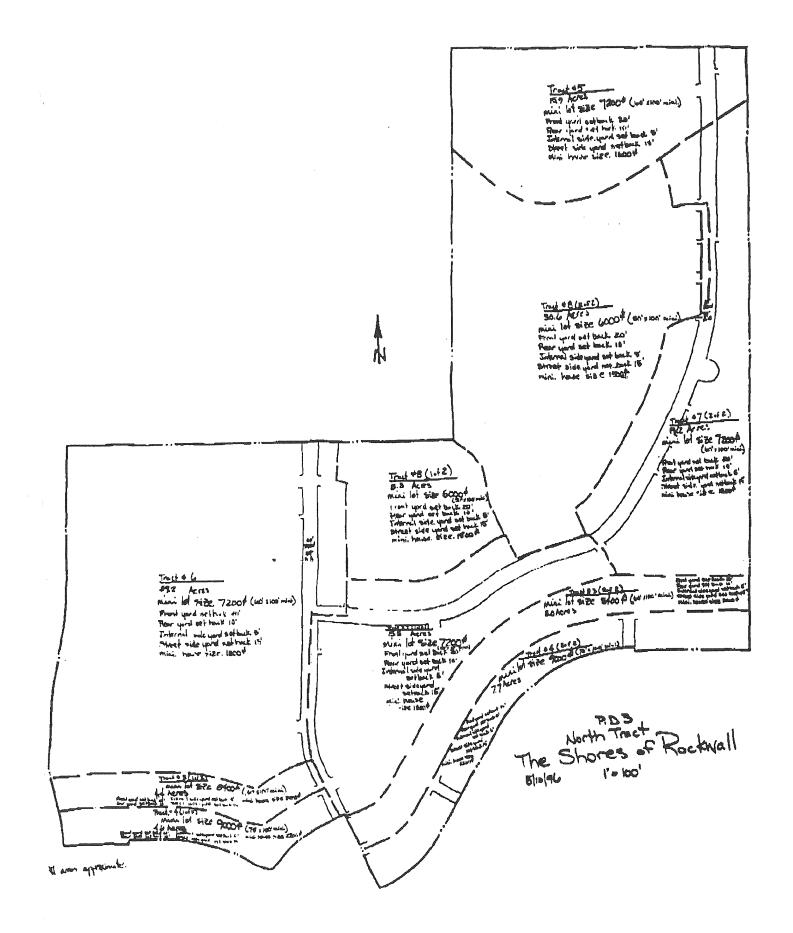
.

⇒



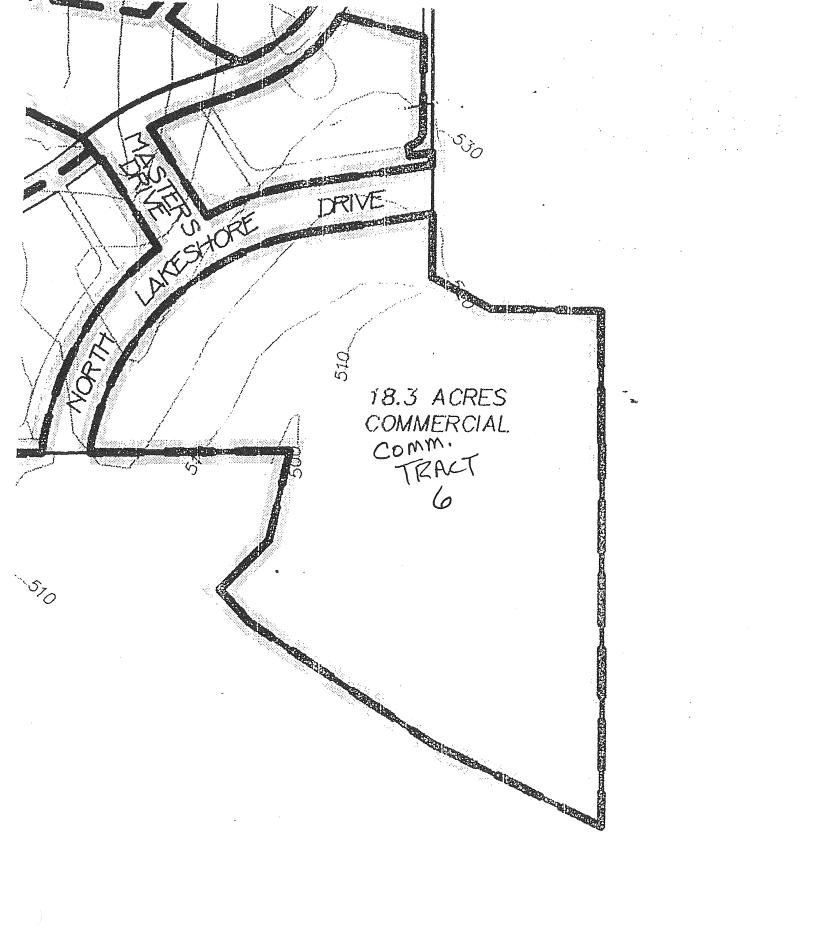
Page 231 of 510





Pg 30F4

ر Page 233 of 510



Pg 4 of 4 Page 234 of \$10

EXHIBIT "C"

Revised Area Requirements (17 pages)

EXHIBIT "C"	
AREA REQUIREMENTS	
PD-3 (The Shores)	•
Tract #1(10.7 +/- Acres) Ridge Road Tract	
Minimum Lot Area	7,200 Sq. ft.
Average Minimum Lot Area for Tract 1	8,500 Sq. ft.
Single Family Dwelling Unit Per Lot	1
Minimum Floor Area per Dwelling Unit	≥,000 Sq. ft.
Minimum Lot Frontage	60 Feet on a Public Street
Minimum Lot Depth	100 Feet
Minimum Front Set Back	20 ft.
Minimum Rear Set Back	10 ft.
Minimum Side Yard (internal lot)	5 ft.
Minimum Side Yard (adjacent to a side street)	15 ft.
Minimum Building Separation	10 ft.
Maximum Building Coverage	45%
Maximum Building Height	35 ft.
Minimum Off-Street Parking (excluding garage)	2 sps./ unit
Minimum Garage Space	2 vehicles

Pg / of /7 Page 236 of 510

ORDINANCE	E NO.
-----------	-------

EXHIBIT "C"

AREA REQUIREMENTS

PD-3 (The Shores)

Tract #2 (3.2+/- Acres) Ridge Road Tract

Minimum Lot Area	8,400 Sq. ft.
Single Family Dwelling Unit Per Lot	1
Minimum Floor Area per Dwelling Unit	2,000 Sq. ft.
Minimum Lot Frontage	60 Feet on a Public Street
Minimum Lot Depth	100 Feet
Minimum Front Set Back	20 ft.
Minimum Rear Set Back	10 ft.
Minimum Side Yard (internal lot)	5 ft.
Minimum Side Yard (adjacent to a side street)	15 ft.
Minimum Building Separation	10 ft.
Maximum Building Coverage	45%
Maximum Building Height	35 ft.
Minimum Off-Street Parking (excluding garage)	2 sps./ unit
Minimum Garage Space	2 vehicles

Page 237 of 540

0	RDINANCE NO.					
	EXHIBIT "C"					
	AREA REQUIREMENTS					
	PD-3 (The Shores)	,				
	Tract #2 (11.8 +/- Acres) Ridge Road Tract					
Minimum Lot Area		7,200 Sq. ft.				
Average Minimum Lot S	ize for Tract 2	8,500 Sq. ft.				
Single Family Dwelling U	1					
Minimum Floor Area per	1,800 Sq. ft.					
Minimum Lot Frontage	60 Feet on A Public Street					
Minimum Lot Depth	100 Feet					
Minimum Front Set Back	< compared with the second sec	20 ft.				
Minimum Rear Set Back		10 ft.				
Minimum Side Yard (inte	ernal lot)	5 ft.				
Minimum Side Yard (adj	acent to a side street)	15 ft.				
Minimum Building Separ	10 ft.					
Maximum Building Cove	45%					
Maximum Building Heigl	35 ft.					
Minimum Off-Street Park	king (excluding garage)	2 sps./ unit				
Minimum Garage Space	2 vehicles					

Page 238 of 510

EXHIBIT "C"

AREA REQUIREMENTS

PD-3 (The Shores)

Tract #2 (2.0 +/- Acres) **Ridge Road Tract**

Minimum Lot Area	9,000 Sq. ft.
Single Family Dwelling Unit Per Lot	1
Minimum Floor Area per Dwelling Unit	2,200 Sq. ft.
Minimum Lot Frontage	70 Feet
Minimum Lot Depth	100 Feet
Minimum Front Set Back	20 ft.
Minimum Rear Set Back	10 ft.
Minimum Side Yard (internal lot)	. 6 ft.
Minimum Side Yard (adjacent to a side street)	15 ft.
Minimum Building Separation	10 ft.
Maximum Building Coverage	45%
Maximum Building Height	35 ft.
Minimum Off-Street Parking (excluding garage)	2 sps./ unit
Minimum Garage Space	2 vehicles

Page 239 of 570

0	R	D	N	A	P	J	С	E	and the second	V	0	6	

EXHIBIT "C"

AREA REQUIREMENTS

PD-3 (The Shores)

Tract #4 (1 of 2) (50.2 +/- Acres) South Tract

Minimum Lot Area	7,200 Sq. ft.
Average Minimum Lot Area for Tract 4	8,500 Sq. ft.
Single Family Dwelling Unit Per Lot	1
Minimum Floor Area per Dwelling Unit	1,800 Sq. ft.
Minimum Lot Frontage	60 ft on a Public Street
Minimum Lot Depth	100 Feet
Minimum Front Set Back	20 ft.
Minimum Rear Set Back	10 ft.
Minimum Side Yard (internal lot)	5 ft.
Minimum Side Yard (adjacent to a side street)	15 ft.
Minimum Building Separation	10 ft.
Maximum Building Coverage	45%
Maximum Building Height	35 ft.
Minimum Off-Street Parking (excluding garage)	2 sps./ unit
Minimum Garage Space	2 vehicles

Pg 5 of 17

 $\mathcal{Y}_{\mathcal{Y}}$ Page 240 of 510

ORDINANCE NO. _____

EXHIBIT "C"

AREA REQUIREMENTS

PD-3 (The Shores)

Tract #4 (2 of 2) (37.1 +/- Acres) South Tract

Minimum Lot Area	7,200 Sq. ft.
Average Minimum Lot Area for Tract 4	8,500 Sq. ft.
Single Family Dwelling Unit Per Lot	1 -
Minimum Floor Area per Dwelling Unit	1,800 Sq. ft.
Minimum Lot Frontage	60 Ft on a Public Street
Minimum Lot Depth	100 Feet
Minimum Front Set Back	20 ft.
Minimum Rear Set Back	10 ft.
Minimum Side Yard (internal lot)	5 ft.
Minimum Side Yard (adjacent to a side street)	15 ft.
Minimum Building Separation	10 ft.
Maximum Building Coverage	45%
Maximum Building Height	35 ft.
Minimum Off-Street Parking (excluding garage)	2 sps./ unit
Minimum Garage Space	2 vehicles

Pg 6 of 17

1 Page 241 of 510

0	R	D	Succession of the local division of the loca	N	A	Ν	С	E	N	1(C	

EXHIBIT "C"

AREA REQUIREMENTS

PD-3 (The Shores)

Tract #5 (1 of 2) (40.7 +/- Acres) South Tract

Minimum Lot Area	6,000 Sq. ft.
Average Minimum Lot Area for Tract 5	7,200 Sq. ft.
Single Family Dwelling Unit Per Lot	1
Minimum Floor Area per Dwelling Unit	1,500 Sq. ft.
Minimum Lot Frontage	50 ft on a Public Street
Minimum Lot Depth	100 Feet
Minimum Front Set Back	20 ft.
Minimum Rear Set Back	10 ft.
Minimum Side Yard (internal lot)	5 ft.
Minimum Side Yard (adjacent to a side street)	15 ft.
Minimum Building Separation	10 ft.
Maximum Building Coverage	50%
Maximum Building Height	35 ft.
Minimum Off-Street Parking (excluding garage)	2 sps./ unit
Minimum Garage Space	2 vehicles

70f 17

رې Page 242 of 510

0	R	D	N	A	N	С	E	Ν	0	

EXHIBIT "C"

AREA REQUIREMENTS

PD-3 (The Shores)

Tract #5 (2 of 2) (10.4 +/- Acres) South Tract

Minimum Lot Area	6,000 Sq. ft.
Average Minimum Lot Area for Tract 5	7,200 Sq. ft.
Single Family Dwelling Unit Per Lot	1 - au
Minimum Floor Area per Dwelling Unit	1,500 Sq. ft.
Minimum Lot Frontage	50 ft on a Public Street
Minimum Lot Depth	100 Feet
Minimum Front Set Back	20 ft.
Minimum Rear Set Back	10 ft.
Minimum Side Yard (internal lot)	5 ft.
Minimum Side Yard (adjacent to a side street)	15 ft.
Minimum Building Separation	10 ft.
Maximum Building Coverage	50%
Maximum Building Height	35 ft.
Minimum Off-Street Parking (excluding garage)	2 sps./ unit
Minimum Garage Space	2 vehicles

Pg 8 of 17 Page 243 of 510

EXHIBIT "C"

AREA REQUIREMENTS

PD-3 (The Shores)

Tract #3 (1 of 2) (4.4 +/- Acres) Tract #3 (2 of 2) 8.0 +/- Acres) North Tract

Minimum Lot Area	8,400 Sq. ft.
Single Family Dwelling Unit Per Lot	1
Minimum Floor Area per Dwelling Unit	²,000 Sq. ft.
Minimum Lot Frontage	60 ft on a Public Street
Minimum Lot Depth	100 Ft.
Minimum Front Set Back	20 ft.
Minimum Rear Set Back	10 ft.
Minimum Side Yard (internal lot)	.5 ft.
Minimum Side Yard (adjacent to a side street)	15 ft.
Minimum Building Separation	10 ft.
Maximum Building Coverage	45%
Maximum Building Height	35 ft.
Minimum Off-Street Parking (excluding garage)	2 sps./ unit
Minimum Garage Space	2 vehicles

Pg 90F17 Page 244 of 510

EXHIBIT "C"

AREA REQUIREMENTS

PD-3 (The Shores)

Tract #4 (1 of 2) (4.6 +/- Acres) Tract #4(2 of 2) (7.7 +/- Acres) North Tract

Minimum Lot Area	9,000 Sq. ft.
Single Family Dwelling Unit Per Lot	1
Minimum Floor Area per Dwelling Unit	2,200 Sq. ft 🚬
Minimum Lot Frontage	70 ft on a Public Street
Minimum Lot Depth	100 ft.
Minimum Front Set Back	20 ft.
Minimum Rear Set Back	10 ft.
Minimum Side Yard (internal lot)	5 ft.
Minimum Side Yard (adjacent to a side street)	15 ft.
Minimum Building Separation	10 ft.
Maximum Building Coverage	45%
Maximum Building Height	35 ft.
Minimum Off-Street Parking (excluding garage)	2 sps./ unit
Minimum Garage Space	2 vehicles

Pg 10 of 17 Page 245 of 510

0	RDINANCE NO	
	EXHIBIT "C"	
	AREA REQUIREMENTS	
	PD-3 (The Shores)	
-	Гract #5 (15.9 +/- Acres) North Tract	
Minimum Lot Area		7,200 Sq. ft.
Average Minimum Lot Ar	ea for Tract 5	10,000 Sq. ft.
Single Family Dwelling U	nit Per Lot	1
Minimum Floor Area per	Dwelling Unit	[™] 1,600 Sq. ft.
Minimum Lot Frontage		60 ft on a Public Street
Minimum Lot Depth		100 Ft.
Minimum Front Set Back		20 ft.
Minimum Rear Set Back		10 ft.
Minimum Side Yard (inte	rnal lot)	5 ft.
Minimum Side Yard (adja	acent to a side street)	15 ft.
Minimum Building Separ	ation	10 ft.
Maximum Building Cove	rage	45%
Maximum Building Heigh	ıt	35 ft.
Minimum Off-Street Park	ing (excluding garage)	2 sps./ unit
Minimum Garage Space		2 vehicles

All other area requirements of SF-7 Single Family zoning classification not specifically addressed above are hereby incorporated as area requirements

Pq 11 of 17 Page 246 of 510

í

ORDINANCE NO.	
EXHIBIT "C"	
AREA REQUIREMENTS	
PD-3 (The Shores)	
Tract #6(39.2 +/- Acres) North Tract	
Minimum Lot Area	7,200 Sq. ft.
Average Min. Lot Area for Tracts 6 &7 (2 Tracts)	8,000 Sq. ft.
Single Family Dwelling Unit Per Lot	1
Minimum Floor Area per Dwelling Unit	a,800 Sq. ft. [™]
Minimum Lot Frontage	60 ft on a Public Street
Minimum Lot Depth	100 Feet
Minimum Front Set Back	20 ft.
Minimum Rear Set Back	10 ft.
Minimum Side Yard (internal lot)	.5 ft.
Minimum Side Yard (adjacent to a side street)	15 ft.
Minimum Building Separation	10 ft.
Maximum Building Coverage	45%
Maximum Building Height	35 ft.
Minimum Off-Street Parking (excluding garage)	2 sps./ unit
Minimum Garage Space	2 vehicles

.

Pg 12 of 17 Page 247 of 510

EXHIBIT "C"

AREA REQUIREMENTS

PD-3 (The Shores)

.

Tract #7 (1 of 2) (15.8 +/- Acres) Tract #7 (2 of 2) (19.2 +/- Acres) North Tract

Minimum Lot Area	7,200 Sq. ft.
Average Min. Lot Area for Tract 6 and 7(2 Tracts)	8,000 Sq. ft.
Single Family Dwelling Unit Per Lot	_{24,0}
Minimum Floor Area per Dwelling Unit	1,800 Sq. ft.
Minimum Lot Frontage	60 Feet on A Public Street
Minimum Lot Depth	100 ft
Minimum Front Set Back	20 ft.
Minimum Rear Set Back	. 10 ft.
Minimum Side Yard (internal lot)	5 ft.
Minimum Side Yard (adjacent to a side street)	15 ft.
Minimum Building Separation	10 ft.
Maximum Building Coverage	45%
Maximum Building Height	35 ft.
Minimum Off-Street Parking (excluding garage)	2 sps./ unit
Minimum Garage Space	2 vehicles

Bg 13 of 17 Page 248 of 510

EXHIBIT "C"

AREA REQUIREMENTS

PD-3 (The Shores)

Tract #8 (1 of 2) (8.3 +/- Acres) North Tract

Minimum Lot Area	6,000 Sq. ft.
Average Minimum Lot Area for Tract 8	7,000 Sq. ft.
Single Family Dwelling Unit Per Lot	1 -
Minimum Floor Area per Dwelling Unit	1,500 Sq. ft.
Minimum Lot Frontage	50 ft on a Public Street
Minimum Lot Depth	100 Ft.
Minimum Front Set Back	20 ft.
Minimum Rear Set Back	10 ft.
Minimum Side Yard (internal lot)	5 ft.
Minimum Side Yard (adjacent to a side street)	15 ft.
Minimum Building Separation	10 ft.
Maximum Building Coverage	50%
Maximum Building Height	35 ft.
Minimum Off-Street Parking (excluding garage)	2 sps./ unit
Minimum Garage Space	2 vehicles

Page 249 of 510

EXHIBIT "C"

AREA REQUIREMENTS

PD-3 (The Shores)

Tract #8 (2 of 2) (30.6 +/- Acres) North Tract

Minimum Lot Area	6,000 Sq. ft.
Average Minimum Lot Area for Tract 8	7,000 Sq. ft.
Single Family Dwelling Unit Per Lot	1
Minimum Floor Area per Dwelling Unit	1,500 Sq. ft.
Minimum Lot Frontage	50 ft on a Public Street
Minimum Lot Depth	100 Ft.
Minimum Front Set Back	20 ft.
Minimum Rear Set Back	10 ft.
Minimum Side Yard (internal lot)	5 ft.
Minimum Side Yard (adjacent to a side street)	15 ft.
Minimum Building Separation	10 ft.
Maximum Building Coverage	50%
Maximum Building Height	35 ft.
Minimum Off-Street Parking (excluding garage)	2 sps./ unit
Minimum Garage Space	2 vehicles

Pg 15 of 17 Page 250 of 510

ORDINANCE NO.____

EXHIBIT "C" **AREA REQUIREMENTS** PD-3 (The Shores)

Tract # 1 (21.2 +/- Acres) Tract # 2 (3.1 +/- Acres) SOUTH TRACT

Minimum Lot Area `	9,000 Sq. ft.
Average Minimum Lot Area for Tracts 1 & 2	10,000 Sq. ft.
Single Family Dwelling Unit Per Lot	1
Minimum Floor Area per Dwelling Unit	2,200 Sq. ft 🚬
Minimum Lot Frontage	70 ft on a Pubic Street
Minimum Lot Depth	100 Ft.
Minimum Front Set Back	20 ft.
Minimum Rear Set Back	10 ft.
Minimum Side Yard (internal lot)	6 ft.
Minimum Side Yard (adjacent to a side street)	15 ft.
Minimum Building Separation	10 ft.
Maximum Building Coverage	45%
Maximum Building Height	35 ft.
Minimum Off-Street Parking (excluding garage)	2 sps./ unit
Minimum Garage Space	2 vehicles

Pg 16 07 17 Page 251 of 510

ORDINANCE NO. EXHIBIT "C" AREA REQUIREMENTS PD-3 (The Shores)

Tract # 3 (13.1 +/- Acres) SOUTH TRACT

Minimum Lot Area 60% of Tract 3	8,400 Sq. ft.
Minimum Lot Area 40% of Tract 3	9,000 Sq. ft.
Average Minimum Lot Area for Tract 3	10,000 Sq. ft.
Single Family Dwelling Unit Per Lot	1
Minimum Floor Area per Dwelling Unit	2,000 Sq. ft. (8,400 Sq. ft) 2,200 Sq. ft. (9,000 Sq.ft)
Minimum Lot Frontage (8400) (9000)	60 ft on a Public Street 70 ft on a Pubic Street
Minimum Lot Depth	100 Ft.
Minimum Front Set Back	20 ft.
Minimum Rear Set Back	10 ft.
Minimum Side Yard (internal lot)	5 ft.
Minimum Side Yard (adjacent to a side street)	15 ft.
Minimum Building Separation	10 ft.
Maximum Building Coverage	45%
Maximum Building Height	35 ft.
Minimum Off-Street Parking (excluding garage)	2 sps./ unit
Minimum Garage Space	2 vehicles

All other area requirements of SF-10 Single Family zoning classification not specifically addressed above are hereby incorporated as area requirements

Pg 17 of 17

Page 252 of 510

Exhibit "G" Uses For General Retail Tract 3

Permitted Uses:

- 1. Any retail businesses, personal services, professional service, or business service conducted within a completely enclosed building, except the following: lumberyards or contractor yards, farm equipment or other heavy equipment sales or service, farm products warehousing and storage or stockyards, general warehousing or storage.
- 2. Banks, including drive through facilities.
- 3. Planned shopping centers of less than 10 acres and neighborhood convenience centers.
- 4. Office buildings.
- 5. Paved parking lots, not including commercial parking lots.
- 6. Other uses similar to the above.
- 7. Telephone, telegraph, television, radio or similar media stations, centers, studios, but not including public microwave, radio, and television towers.
- 8. Institutional uses.
- 9. Municipally owned or controlled facilities, utilities, and uses.
- 10. Restaurants, including accessory outdoor seating, without drive-in or drive-through facilities.
- 11. Retail outlets where gasoline products are sold as an accessory use limited to 2 dispensers which can service no more than 4 vehicles at one time.
- 12. An accessory use customarily related to a principal use authorized in this district.

Pglof 3

Page 253 of 510

- 13. Temporary indoor and outdoor fund raising events sponsored by nonprofit organizations with permit and approval of the Building Official.
- 14. Temporary on-site construction offices limited to the period of construction upon approval of the Building Official.

<u>Conditional Uses</u>: (Require Conditional Use Permits)

- 1. A mobile home on an unsubdivided tract of five acres or more used as a construction office.
- 2. Automotive repair, as an accessory to a retail use, provided all work is conducted wholly within a completely enclosed building.
- 3. Funeral Homes.
- 4. Non-open bay car wash.
- 5. Facilities for railroads or those utilities holding a franchise under the City of Rockwall not allowed as permitted uses.
- 6. Semi-public uses.
- 7. Commercial amusements, as defined herein, including amusement parks, circus or carnival grounds, recreation developments, or tents for other amusements, in accordance with all other applicable ordinances, and more than 300 feet from residentially zoned land unless such setback is reduced or waived by the Planning and Zoning Commission and City Council. Temporary uses not exceeding 14 days meeting all other requirements of the City may be permitted by the Building Official. (Ord. 88-32)
- Drive-through window as an accessory to a restaurant. 8.
- 9. Private club as an accessory to a general restaurant.
- 10. New buildings with over 5,000 square feet of floor area, or additions of over 40% of existing floor area or over 5,000 square feet with combustible structural construction materials.
- 11. Buildings with less than 90% masonry exterior walls.
- Any structure over 36 feet in height. 12.
- Veterinary clinics for treatment of small animals, with no outdoor pens or 13. runs. (Ord. 90-5)

Hg 2 of 3 Page 254 of 5th

14. Temporary concrete batching plant limited to the period of construction, upon approval of location and operation by the Building Official.

,

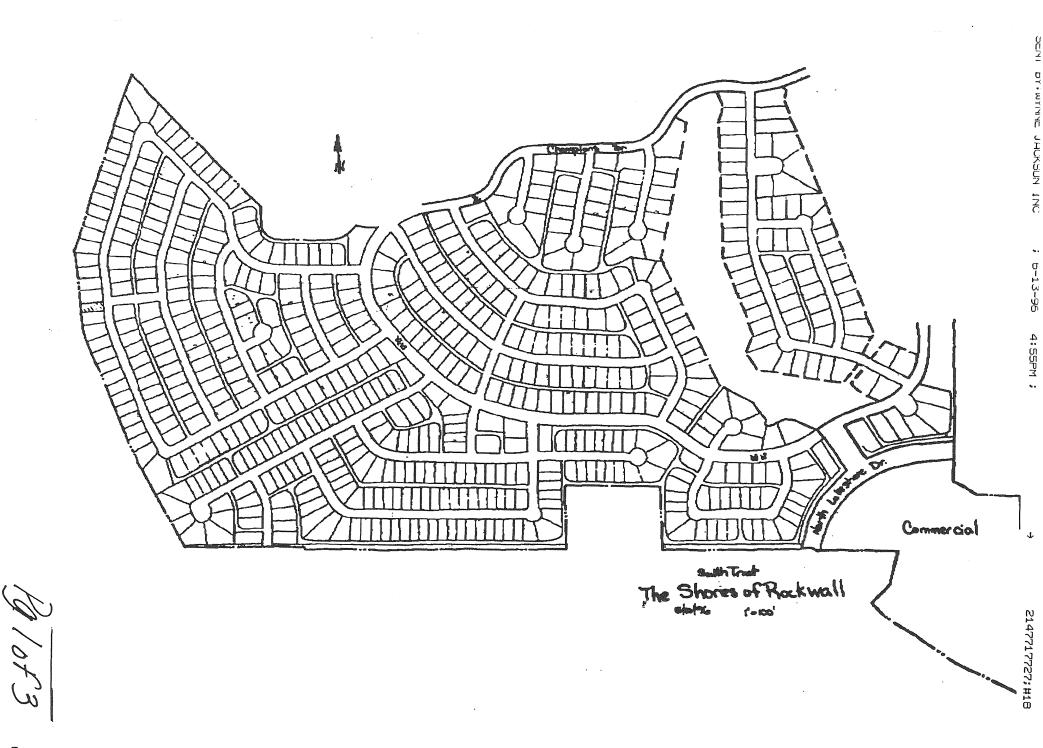
w.

.

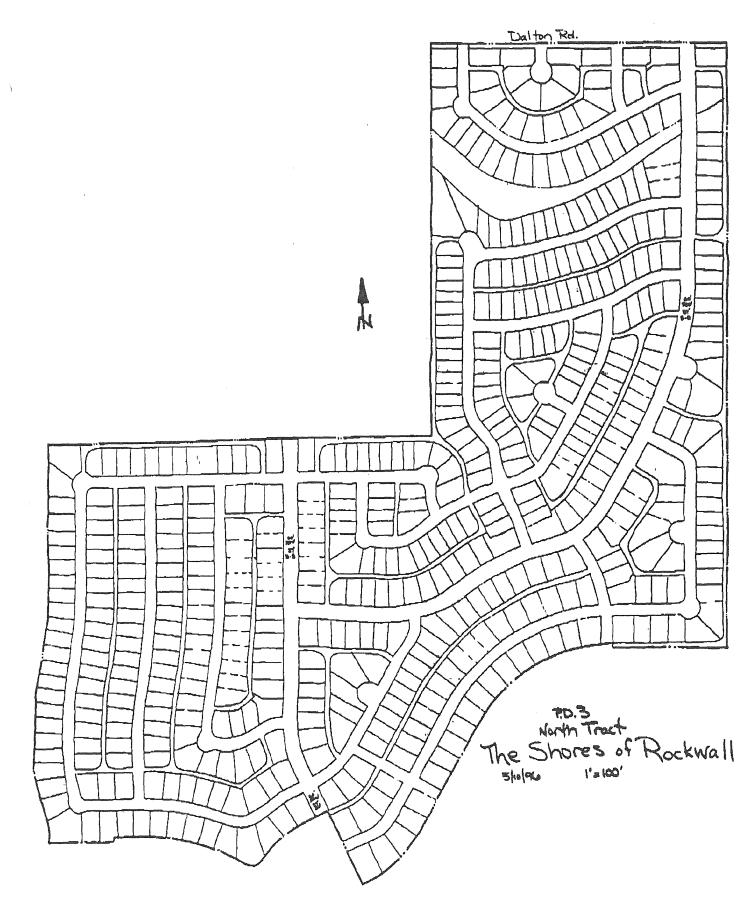
Page 255 of 510

EXHIBIT "D"

Street Layouts (3 Maps)



 $\sqrt{2}$

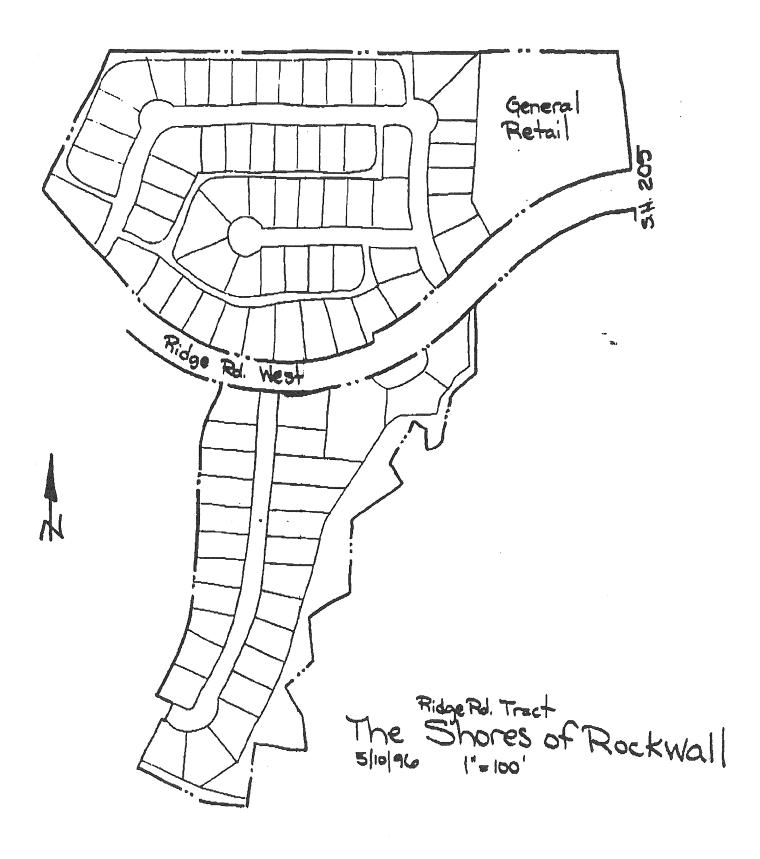


Pg Lof 3

→

2147717727;#19

→



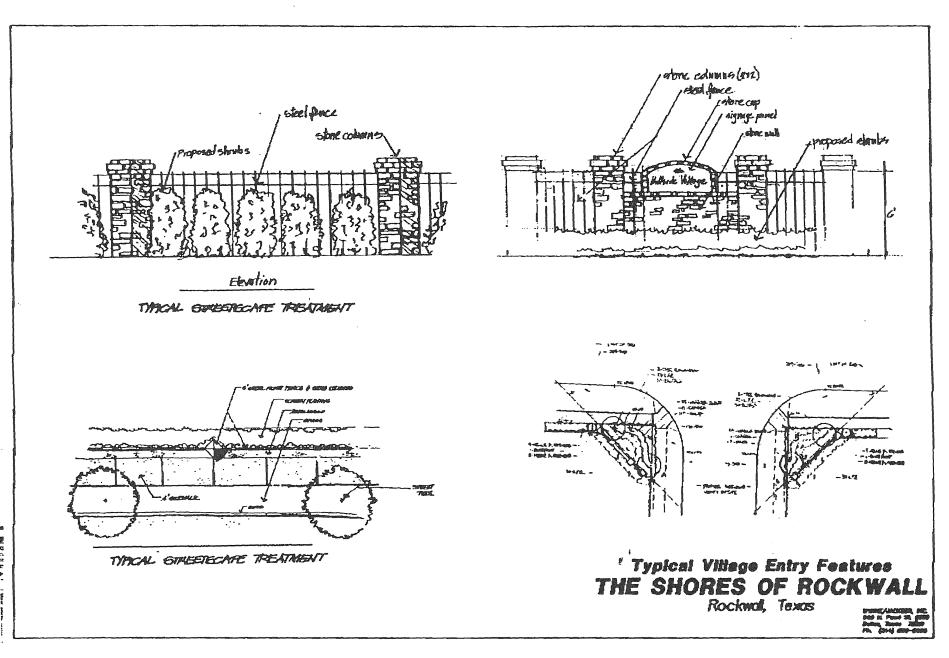
Pg 3of 3

Page 259 of 510

EXHIBIT "E"

Village Entry Features

Page 260 of 510



6-13-96 4:58PM

• •

• •

SENT BY: WYNNE JACKSON INC

(È

EXHIBIT "F"

Berm Detail For Southern Section Tract 5

Page 262 of 510

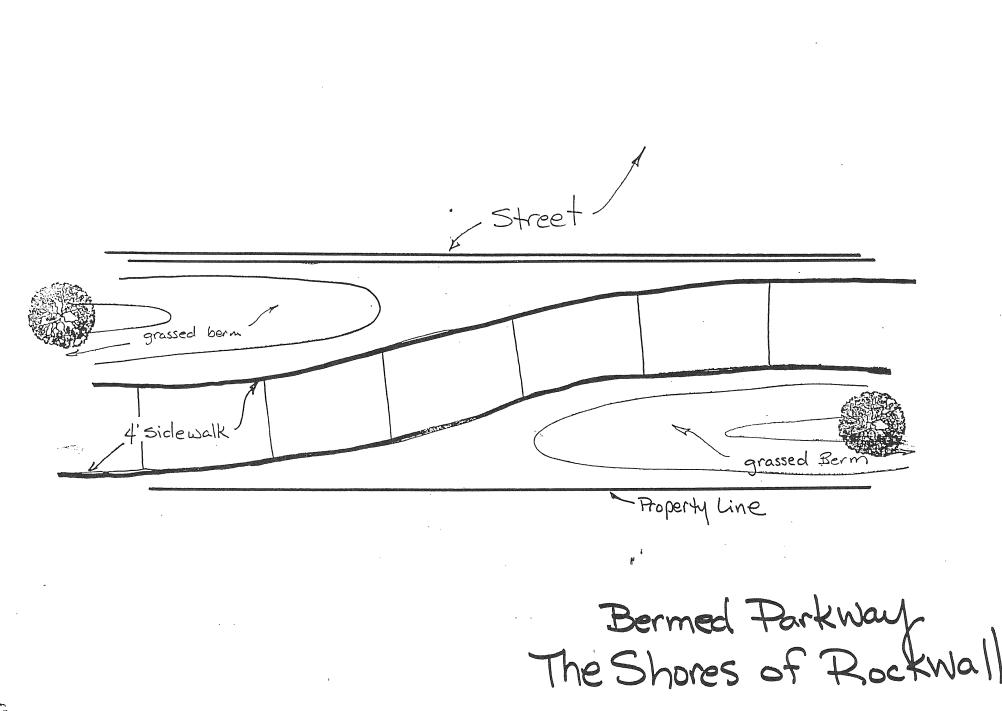


Exhibit "G" Uses For General Retail Tract 3

Permitted Uses:

1. Any retail businesses, personal services, professional service, or business service conducted within a completely enclosed building, except the following: lumberyards or contractor yards, farm equipment or other heavy equipment sales or service, farm products warehousing and storage or stockyards, general warehousing or storage.

- 2. Banks, including drive through facilities.
- 3. Planned shopping centers of less than 10 acres and neighborhood convenience centers.
- 4. Office buildings.
- 5. Paved parking lots, not including commercial parking lots.
- 6. Other uses similar to the above.
- 7. Telephone, telegraph, television, radio or similar media stations, centers, studios, but not including public microwave, radio, and television towers.
- 8. Institutional uses.
- 9. Municipally owned or controlled facilities, utilities, and uses.
- 10. Restaurants, including accessory outdoor seating, without drive-in or drive-through facilities.
- 11. Retail outlets where gasoline products are sold as an accessory use limited to 2 dispensers which can service no more than 4 vehicles at one time.
- 12. An accessory use customarily related to a principal use authorized in this district.

Hglof 3

age 264 of 510

- 13. Temporary indoor and outdoor fund raising events sponsored by nonprofit organizations with permit and approval of the Building Official.
- 14. Temporary on-site construction offices limited to the period of construction upon approval of the Building Official.

Conditional Uses: (Require Conditional Use Permits)

- 1. A mobile home on an unsubdivided tract of five acres or more used as a construction office.
- 2. Automotive repair, as an accessory to a retail use, provided all work is conducted wholly within a completely enclosed building.
- 3. Funeral Homes.
- 4. Non-open bay car wash.
- 5. Facilities for railroads or those utilities holding a franchise under the City of Rockwall not allowed as permitted uses.
- 6. Semi-public uses.
- 7. Commercial amusements, as defined herein, including amusement parks, circus or carnival grounds, recreation developments, or tents for other amusements, in accordance with all other applicable ordinances, and more than 300 feet from residentially zoned land unless such setback is reduced or waived by the Planning and Zoning Commission and City Council. Temporary uses not exceeding 14 days meeting all other requirements of the City may be permitted by the Building Official. (Ord. 88-32)
- 8. Drive-through window as an accessory to a restaurant.
- 9. Private club as an accessory to a general restaurant.
- 10. New buildings with over 5,000 square feet of floor area, or additions of over 40% of existing floor area or over 5,000 square feet with combustible structural construction materials.
- 11. Buildings with less than 90% masonry exterior walls.
- 12. Any structure over 36 feet in height.
- 13. Veterinary clinics for treatment of small animals, with no outdoor pens or runs. (Ord. 90-5)

19 2 of 3

Page 265 of 510

14. Temporary concrete batching plant limited to the period of construction, upon approval of location and operation by the Building Official.

Rg 3ot ۲-3 رم Page 266 of 510

CITY OF ROCKWALL

ORDINANCE NO. 11-44

AN ORDINANCE OF THE CITY COUNCIL OF THE CITY OF ROCKWALL, TEXAS, AMENDING THE UNIFIED DEVELOPMENT CODE OF THE CITY OF ROCKWALL, TEXAS, AS PREVIOUSLY AMENDED, SO AS TO GRANT A SPECIFIC USE PERMIT (SUP) TO ALLOW FOR AN "URBAN FARM" WITHIN (PD-3) PLANNED DEVELOPMENT NO. 3 DISTRICT, ON A 13.3-ACRE TRACT OF LAND KNOWN AS TRACT 11-3, ABSTRACT 21, N. BUTLER SURVEY AND TRACT 11-3, ABSTRACT 98, A. HANNA SURVEY, AND MORE SPECIFICALLY SHOWN IN EXHIBIT "A"; PROVIDING FOR SPECIAL CONDITIONS; PROVIDING FOR A PENALTY OF FINE NOT TO EXCEED THE SUM OF TWO THOUSAND DOLLARS (\$2,000.00) FOR EACH OFFENSE; PROVIDING FOR A SEVERABILITY CLAUSE; PROVIDING FOR A REPEALER CLAUSE; PROVIDING FOR AN EFFECTIVE DATE.

WHEREAS, a Specific Use Permit for an "Urban Farm" within the (PD-3) Planned Development No. 3 district has been requested by Chris and Jill Blase for a proposed blueberry and pumpkin farm on a 13.3-acre tract of land known as Tract 11-3, Abstract 21, N. Butler Survey and Tract 11-3, Abstract 98, A. Hanna Survey, and more specifically described in Exhibit "A"; and

WHEREAS, the Planning and Zoning Commission of the City of Rockwall and the governing body of the City of Rockwall, in compliance with the laws of the State of Texas and the ordinances of the City of Rockwall, have given the requisite notices by publication and otherwise, and have held public hearings and afforded a full and fair hearing to all property owners generally, and to all persons interested in and situated in the affected area and in the vicinity thereof, the governing body in the exercise of its legislative discretion has concluded that the Unified Development Code of the City of Rockwall should be amended as follows:

NOW, THEREFORE, BE IT ORDAINED BY THE CITY COUNCIL OF THE CITY OF ROCKWALL, TEXAS:

Section 1. That the Unified Development Code of the City of Rockwall, as heretofore amended, be and the same is hereby amended so as to grant a Specific Use Permit for an "Urban Farm" within the (PD-3) Planned Development No. 3 district, for a proposed blueberry and pumpkin farm on a 13.3-acre tract of land known as Tract 11-3, Abstract 21, N. Butler Survey and Tract 11-3, Abstract 98, A. Hanna Survey, and more specifically described in Exhibit "A"; and

Section 2. That the Specific Use Permit shall be subject to the conditions set forth in Ordinance No. 96-23 (i.e. PD-3) and Article V, Section 4.5, Commercial District of the City of Rockwall Unified Development Code (Ord. No. 04-38), as heretofore amended and as may be amended in the future, and shall be subject to the additional following additions:

- The urban farm use shall comply with the definitions and standards of "urban agriculture - urban farm" set out in Article IV of the Unified Development Code, except as otherwise noted in this ordinance.
- 2. The urban farm shall comply with the site plan attached hereto as Exhibit "A."

- A parking plan shall be submitted and approved by staff prior to public use of the farm.
- 4. Retail sales and all other public use of the farm shall be limited to 7am and 7pm; however, permission for special events outside of these times (e.g. Halloweenthemed "Haunted Forest" hayride) may be granted on a case-by-case basis by the City Manager and/or his/her designee.
- 5. Animals shall not be kept on the premises on a permanent basis, and the petting zoo shall operate only in conjunction with the seasonal sales of farm products. Furthermore, the petting zoo may also be operate in conjunction with "one-day" special events (e.g. children's birthday party) outside of the typical period(s) for seasonal sales of farm products, in which case the animals shall not be kept overnight.
- Other activities such as hayrides and farm train shall be operated in the areas shown on the site plan.
- One (1) temporary, 4-ft x 8-ft wooden sign shall be allowed in conjunction with the seasonal sales of farm products.
- The SUP shall allow for one, 16'x20' building as shown on the site plan (Exhibit A). Any additional building(s) shall require an amendment to the SUP, and may require compliance with other development-related ordinances of the City of Rockwall including, but not limited to, the following:
 - a. Platting of the property, including the dedication of the remainder of East Fork Drive.
 - Construction and/or escrow of proportionate share of East Fork Drive, sidewalks, utility lines, etc.
 - c. Adherence to all engineering and fire department requirements such as paving, drainage/detention, fire lane(s) and hydrant(s), etc.
- The City Council reserves the right to future review of this Specific Use Permit for compliance with all conditions of approval and any other changed conditions that may occur on this property that would affect the Specific Use Permit as granted.

Section 3. That the official zoning map of the City be corrected to reflect the changes in zoning described herein.

Section 4. That all ordinances of the City of Rockwall in conflict with the provisions of this ordinance be, and the same are hereby repealed to the extent of that conflict.

Section 5. Any person, firm, or corporation violating any of the provisions of this ordinance shall be deemed guilty of a misdemeanor and upon conviction shall be punished by a penalty of fine not to exceed the sum of TWO THOUSAND DOLLARS (\$2,000.00) for each offence and each and every day such offense shall continue shall be deemed to constitute a separate offense.

Section 6. If any section, paragraph, or provision of this ordinance or the application of that section, paragraph, or provision to any person, firm, corporation or situation is for any reason judged invalid, the adjudication shall not affect any other section, paragraph, or provision of this ordinance or the application of any other section, paragraph or provision to any other person, firm, corporation or situation, nor shall adjudication affect any other section, paragraph, or provision of the Unified Development Code No. 04-38 of the City of Rockwall, Texas, and the City Council declares that it would have adopted the valid portions and applications of the ordinance without the invalid parts and to this end the provisions for this ordinance are declared to be severable.

Section 7. That this ordinance shall take effect immediately from and after its passage and the publication of the caption of said ordinance as the law in such cases provides.

PASSED AND APPROVED BY THE CITY COUNCIL OF THE CITY OF ROCKWALL, TEXAS, this 7th day of November, 2011.

David Sweet, Mayor

ATTEST:

shberry, City Secretary

APPROVED AS TO FORM:

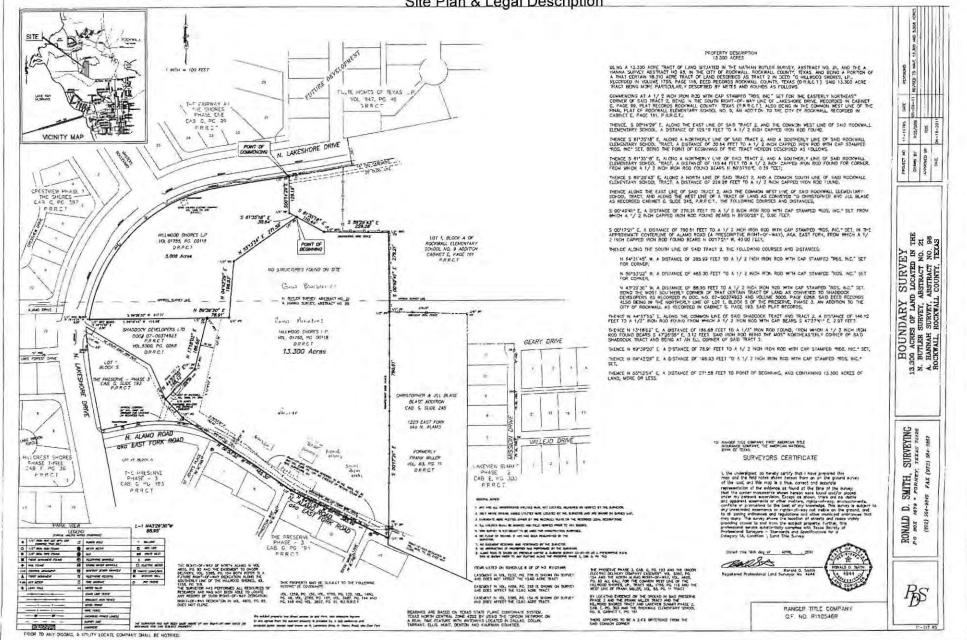
Pete Eckert, City Attorney

1st Reading: 10-17-11

2nd Reading: 11-07-11



EXHIBIT "A" Ord. # 11-44 Blase Family Farm Site Plan & Legal Description



CITY OF ROCKWALL

ORDINANCE NO. 23-XX

AN ORDINANCE OF THE CITY COUNCIL OF THE CITY OF ROCKWALL, TEXAS, AMENDING PLANNED DEVELOPMENT DISTRICT 3 (PD-3) AND THE UNIFIED DEVELOPMENT CODE [ORDINANCE NO. 20-02] OF THE CITY OF ROCKWALL, AS HERETOFORE AMENDED, SO AS TO CONSOLIDATE THE **REGULATING ORDINANCES OF THE PLANNED DEVELOPMENT** DISTRICT, BEING A 639.264-ACRE TRACT OF LAND SITUATED WITHIN THE T. DEAN SURVEY, ABSTRACT NO. 69; S. KING SURVEY, ABSTRACT NO. 131; N. BUTLER SURVEY, ABSTRACT NO. 21; AND, A. HANNA SURVEY, ABSTRACT NO. 98, CITY OF ROCKWALL, ROCKWALL COUNTY, TEXAS AND MORE FULLY DESCRIBED HEREIN BY EXHIBIT 'A' AND DEPICTED HEREIN BY EXHIBIT 'B'; PROVIDING FOR SPECIAL CONDITIONS; PROVIDING FOR A PENALTY OF FINE NOT TO EXCEED THE SUM OF TWO THOUSAND DOLLARS (\$2,000.00) FOR EACH OFFENSE: PROVIDING FOR A SEVERABILITY CLAUSE; PROVIDING FOR A **REPEALER CLAUSE; PROVIDING FOR AN EFFECTIVE DATE.**

WHEREAS, the City of Rockwall has initiated an amendment to the Planned Development District 3 (PD-3) for the purpose of consolidating the regulating ordinances [*Ordinance No.'s* 72-02, 77-19A, 80-33, 84-59, 86-23, 86-39, 86-61, 89-04, 94-35, & 96-23].

WHEREAS, Planned Development District 3 (PD-3) is a 639.264-acre tract of land situated within the T. Dean Survey, Abstract No. 69; S. King Survey, Abstract No. 131; N. Butler Survey, Abstract No. 21; and, A. Hanna Survey, Abstract No. 98, City of Rockwall, Rockwall County, Texas and which is more fully described in *Exhibit 'A'* of this ordinance, which hereinafter shall be referred to as the *Subject Property* and incorporated by reference herein; and

WHEREAS, the Planning and Zoning Commission of the City of Rockwall and the governing body of the City of Rockwall in compliance with the laws of the State of Texas and the ordinances of the City of Rockwall have given the requisite notices by publication and otherwise, and have held public hearings and afforded a full and fair hearing to all property owners generally and to all persons interested in and situated in the affected area, and in the vicinity thereof, and the governing body in the exercise of its legislative discretion, has concluded that Planned Development District 3 (PD-3) [Ordinance No.'s 72-02, 77-19A, 80-33, 84-59, 86-23, 86-39, 86-61, 89-04, 94-35, 96-23 & 11-44] and the Unified Development Code [Ordinance No. 20-02] should be amended as follows:

NOW, THEREFORE, BE IT ORDAINED BY THE CITY COUNCIL OF THE CITY OF ROCKWALL, TEXAS:

SECTION 1. That the approval of this ordinance shall supersede all requirements stipulated in *Ordinance No.'s* 72-02, 77-19A, 80-33, 84-59, 86-23, 86-39, 86-61, 89-04, 94-35, & 96-23;

SECTION 2. That the *Subject Property* shall be used only in the manner and for the purposes authorized by this Planned Development District Ordinance and the Unified Development Code [*Ordinance No. 20-02*] of the City of Rockwall as heretofore amended, as amended herein by granting this zoning change, and as maybe amended in the future;

SECTION 3. That development of the *Subject Property* shall generally be in accordance with the *Concept Plan*, depicted in *Exhibit 'C'* of this ordinance, attached hereto and incorporated herein by reference as *Exhibit 'C'*, which is deemed hereby to be a condition of approval of the amended zoning classification for the *Subject Property*;

SECTION 4. That development of the *Subject Property* shall generally be in accordance with the *Density and Development Standards*, outlined in *Exhibit 'D'* of this ordinance, attached hereto and incorporated herein by reference as *Exhibit 'D'*, which is deemed hereby to be a condition of approval of the amended zoning classification for the *Subject Property*;

SECTION 5. The Homeowner's Association (HOA) shall be responsible for the maintenance of all common areas, screening walls and features, landscape areas, deed restriction enforcement, and all other functions required to maintain the quality of the development.

SECTION 6. That any person, firm, or corporation violating any of the provisions of this ordinance shall be deemed guilty of a misdemeanor and upon conviction shall be punished by a penalty of fine not to exceed the sum of *Two Thousand Dollars* (\$2,000.00) for each offense and each and every day such offense shall continue shall be deemed to constitute a separate offense;

SECTION 7. That if any section, paragraph, or provision of this ordinance or the application of that section, paragraph, or provision to any person, firm, corporation or situation is for any reason judged invalid, the adjudication shall not affect any other section, paragraph, or provision of this ordinance or the application of any other section, paragraph or provision to any other person, firm, corporation or situation, nor shall adjudication affect any other section, paragraph, or provision of the Unified Development Code, and the City Council declares that it would have adopted the valid portions and applications of the ordinance without the invalid parts and to this end the provisions for this ordinance are declared to be severable;

SECTION 8. The standards in this ordinance shall control in the event of a conflict between this ordinance and any provision of the Unified Development Code or any provision of the City Code, ordinance, resolution, rule, regulation, or procedure that provides a specific standard that is different from and inconsistent with this ordinance. References to zoning district regulations or other standards in the Unified Development Code (including references to the *Unified Development Code*), and references to overlay districts, in this ordinance or any of the Exhibits hereto are those in effect on the date this ordinance was passed and approved by the City Council of the City of Rockwall, Texas;

SECTION 9. That this ordinance shall take effect immediately from and after its passage;

PASSED AND APPROVED BY THE CITY COUNCIL OF THE CITY OF ROCKWALL, TEXAS, THIS THE 2ND DAY OF OCTOBER, 2023.

	Trace J	ohannesen, <i>Mayor</i>
ATTEST:		
Kristy Teague, City Secretary		
APPROVED AS TO FORM:		
Z2023-038: Amendment to PD-3 Ordinance No. 23- <mark>XX</mark> ; PD-3	Page 2	City of Rockwall, Texas

Frank J. Garza, City Attorne	У	
1 st Reading: <u>September 18, 2</u>	<u>023</u>	
2 nd Reading: <u>October 2, 2023</u>		
Z2023-038: Amendment to PD-3	Page 3	City of Rockwall, Texas
Ordinance No. 23- <mark>XX</mark> ; PD-3		

Exhibit 'A':

Legal Description

BEING 639.264 acres of land situated in Abstract 69, T. Dean Survey; Abstract 131, S. King Survey; Abstract 21, N. Butler Survey; and Abstract 98, A. Hanna Survey in the County of Rockwall, Texas and being more particularly described by metes and bounds as follows:

COMMENCING at a point in the North Right of Way of North Lakeshore Dr. at the City of Rockwall Geodetic Control Monument #13. (NAD83 Texas State Plane GPS Coordinate (Grid): E 2,590,432.919, N 7,032,885.954 Feet) bearing North 10°-01'-31" East, a distance of 4,838.978 feet to the POINT OF BEGINNING;

BEGINNING at a Southwestern corner of Abstract 71, W. T. Deweese Survey, Tract 5, also known as 3051 North Goliad Street, (NAD83 Texas State Plane GPS Coordinate (Grid): E 2,591,205.473, N 7,037,644.958 Feet);

- **THENCE** South 88°-09'-30" East, a distance of 174.421 feet to a point;
- **THENCE** South 89°-18'-00" East, along the Northern boundary of the Creekside Village Phase 2 Addition, a distance of 807.443 feet to a point;
- **THENCE** North 89°-50'-27" East, a distance of 574.25 feet to a point in the Right of Way of State Highway 205 (North Goliad Street) also being a beginning of a curve;
- **THENCE** along said curve to the left having an angle of 07°-09'-14" and a radius of 8,822.954 feet with a chord distance of 1,100.909 feet and a chord bearing of South 11°-10'-59" East, for a corner;
- **THENCE** South 78°-44'-38" West, along the Southeastern boundary of the Random Oaks Addition, a distance of 131.806 feet to a point;
- **THENCE** South 77°-32'-26" West, continuing along said boundary a distance of 104.85 feet for a corner;
- **THENCE** South 02°-01'-44" West, a distance of 199.631 feet to a point;
- **THENCE** South 03°-01'-38" West, a distance of 549.228 feet to a point;
- **THENCE** South 09°-42'-57" East, a distance of 234.514 for a corner;
- **THENCE** North 80°-11'-17" West, along the Southern boundary of the Random Oaks Addition, a distance of 730.471 feet to a point;
- **THENCE** North 82°-37'-24" West, a distance of 185.747 feet to the beginning of a curve;
- **THENCE** along said curve to the left having an angle of 04°-07'-30" and a radius of 2,056.937 feet with a chord distance of 148.058 feet and a chord bearing of North 84°-08'-37" West, to the beginning of a reverse curve;
- **THENCE** along said curve to the right having an angle of 19°-31'-59" and a radius of 513.44 feet with a chord distance of 174.193 feet and a chord bearing of North 72°-20'-57" West, a point;
- **THENCE** North 62°-41'-51" West, a distance of 96.467 feet to a point;
- **THENCE** North 23°-56'-24" East, a distance of 10.376 feet to the beginning of a curve;
- **THENCE** along said curve to the right having an angle of 04°-10'-41" and a radius of 4,343.413 feet with a chord distance of 316.73 feet and a chord bearing of North 62°-52'-52" West, to the beginning of a curve;
- **THENCE** along said curve to the right having an angle of 00°-26'-05" and a radius of 32,477.593 feet with a chord distance of 246.45 feet and a chord bearing of North 54°-34'-4" West, to the beginning of a curve;
- **THENCE** along said curve to the left having an angle of 06°-44'-13" and a radius of 5,575.459 feet with a chord distance of 655.568 feet and a chord bearing of North 79°-07'-52" West, a point;
- **THENCE** North 87°-52'-21" West, a distance of 39.207 feet for a corner;
- **THENCE** South 00°-40'-53" East, along the Eastern boundary of The Shores Addition, a distance of 342.584 feet to a point;
- **THENCE** South 00°-59'-46" West, a distance of 254.457 feet to a point;
- **THENCE** South 00°-03'-57" West, a distance of 9.989 feet for a corner;
- **THENCE** South 45°-28'-05" West, a distance of 202.51 feet for a corner;
- **THENCE** South 04°-46'-24" West, a distance of 519.313 feet for a corner;
- **THENCE** North 89°-44'-36" East, a distance of 96.721 feet for a corner;
- **THENCE** South 01°-21'-55" East, along the Eastern boundary of The Shores Phase 3 Addition, a distance of 433.694 feet to a point;
- **THENCE** South 00°-53'-02" West, a distance of 1,723.961 feet to a point;

Exhibit 'A':

Legal Description

- **THENCE** South 82°-27'-37" West, a distance of 6.603 feet for a corner;
- **THENCE** South 01°-15'-03" West, a distance of 121.92 feet to a point;
- **THENCE** South 42°-45'-29" East, a distance of 55.379 feet to a point;
- **THENCE** South 60°-28'-27" East, a distance of 110.47 feet to a point;
- **THENCE** South 88°-22'-52" East, a distance of 229.342 feet for a corner;
- 33 THENCE South 00°-56'-40" West, continue around the area known as the Blase Family Farm, a distance of 800.823 feet for a corner;
- 34 THENCE North 89°-08'-02" West, a distance of 100.012 feet for a corner;
- **THENCE** South 00°-51'-58" West, a distance of 120.015 feet for a corner;
- **THENCE** South 89°-08'-02" East, a distance of 100.012 feet for a corner;
- **THENCE** South 00°-51'-58" West, a distance of 108.014 feet to a point;
- 38 THENCE South 00°-51'-58" West, continuing a distance of 45.768 feet to a point in the Right of Way of East Fork Road for a corner;
- **THENCE** North 63°-36'-29" West, a distance of 141.47 feet to a point;
- **THENCE** North 61°-55'-58" West, a distance of 245.277 feet to a point;
- **THENCE** North 55°-50'-09" West, a distance of 465.358 feet to a point;
- **THENCE** North 42°-26'-08" West, a distance of 88.961 feet for a corner;
- 43 THENCE North 46°-41'-33" East, a distance of 148.35 feet to a point;
- **THENCE** North 14°-28'-50" East, a distance of 186.703 feet for a corner;
- **THENCE** North 89°-15'-27" West, a distance of 436.763 feet to a point;
- **THENCE** North 74°-56'-00" West, crossing North Lakeshore Drive, a distance of 83.869 feet to a point;
- **THENCE** North 89°-25'-39" West, along the Southern boundary of the Crestview Phase 1 Addition, a distance of 737.795 feet for a corner;
- **THENCE** North 01°-10'-48" West, a distance of 312.433 feet for a corner;
- **THENCE** North 89°-14'-21" West, a distance of 503.944 feet for a corner;
- **THENCE** South 00°-23'-22" East, a distance of 318.21 feet for a corner;
- **THENCE** North 89°-19'-25" West, along the Southern boundary of the Crestview Phase 3 Addition, a distance of 181.831 feet to a point;
- **THENCE** South 80°-24'-05" West, a distance of 15.253 feet to a point;
- **THENCE** North 89°-47'-20" West, a distance of 565.495 feet to a point;
- **THENCE** North 73°-29'-07" West, a distance of 15.698 feet to a point;
- **THENCE** South 87°-34'-56" West, a distance of 80.08 feet to a point;
- **THENCE** North 89°-30'-59" West, a distance of 570.754 feet for a corner;
- **THENCE** South 00°-12'-51" West, a distance of 15.459 feet for a corner;
- **THENCE** North 89°-46'-14" West, a distance of 309.468 feet to a point;
- 59 THENCE South 89°-34'-27" West, a distance of 296.789 for a corner;
- **THENCE** North 06°-17'-47" East, along the City of Dallas Take Line of Lake Ray Hubbard and adjacent residential lots, a distance of 2.096 feet to a point;
- **THENCE** North 27°-55'-11" West, continuing along said Take Line, a distance of 322.756 feet to a point;
- **THENCE** North 28°-28'-37" West, a distance of 276.945 feet to a point;
- **THENCE** North 21°-37'-19" West, a distance of 678.581 feet to a point;
- **THENCE** North 05°-55'-34" West, a distance of 449.668 feet to a point;
- **THENCE** North 17°-42'-55" East, a distance of 980.368 feet to a point;
- **THENCE** North 19°-36'-38" East, a distance of 21.013 feet to a point;
- **THENCE** North 53°-26'-39" East, crossing the Rockwall Golf and Athletic Club Golf Course, a distance of 679.516 feet to a point;
- **THENCE** South 84°-07'-20" East, a distance of 603.751 feet to a point;
- 69 THENCE South 71°-02'-28" East, a distance of 770.226 feet to a point;
- **THENCE** South 88°-36'-41" East, a distance of 445.095 feet for a corner;
- **THENCE** North 01°-07'-35" East, along the Western boundary of The Shores Addition, a distance of 1,687.816 feet to a point;
- **THENCE** North 01°-41'-23" East, a distance of 195.033 feet to a point;
- **THENCE** North 00°-17'-09" East, a distance of 60.183 feet to a point;
- **THENCE** North 12°-28'-00" West, a distance of 165.262 feet to a point;

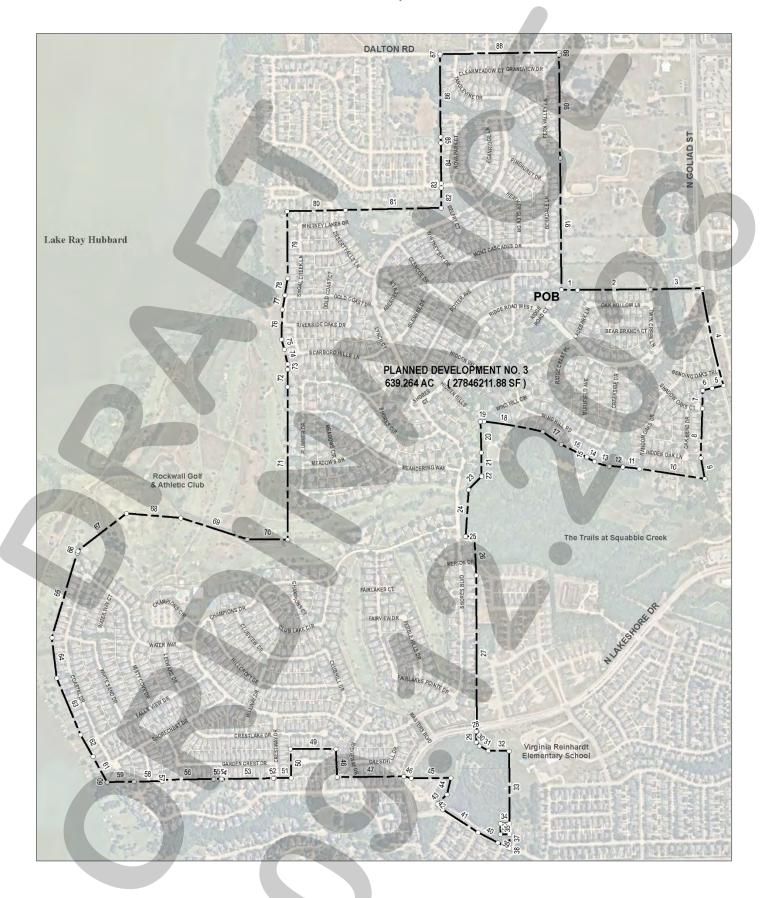
Exhibit 'A':

Legal Description

- **THENCE** North 13°-24'-39" West, a distance of 112.025 feet to a point;
- 76 THENCE North 02°-20'-39" East, a distance of 330.71 feet to the beginning of a curve;
- **THENCE** along said point being the beginning of a curve to the left having an angle of 05°-05'-40" and a radius of 1,829.031 feet with a chord distance of 162.577 feet and a chord bearing of North 11°-21'-39" East, a point;
- **THENCE** North 10°-06'-17" East, a distance of 190.56 feet to a point;
- **THENCE** North 00°-43'-21" East, a distance of 737.697 feet for a corner;
- **THENCE** North 89°-55'-30" East, along the Northern boundary of the Shores Phase 4B Addition, a distance of 644.247 feet to a point;
- **THENCE** North 89°-42'-06" East, along the Northern boundary of the City of Rockwall Shores Park, a distance of 1,060.108 feet for a corner;
- **THENCE** North 00°-46'-08" East, a distance of 223.527 feet to a point;
- **THENCE** North 03°-16'-35" East, a distance of 50.034 feet to a point;
- **THENCE** North 00°-24'-45" East, along the Western boundary of the Shores Phase 5 Addition, a distance of 443.593 feet to a point;
- **THENCE** North 01°-29'-10" West, continuing along said boundary, a distance of 65.666 feet to a point;
- **THENCE** North 00°-37'-36" East, a distance of 900.321 feet to a point;
- **THENCE** North 03°-37'-13" East, to a point in the Right of Way of Dalton Road, a distance of 16.021 feet for a corner;
- **THENCE** South 89°-40'-13" East, a distance of 1,314.588 feet for a corner;
- 89 THENCE South 00°-32'-35" West, a distance of 26.441 feet to a point;
- **THENCE** South 00°-32'-35" West, continuing along the Eastern boundary of the Shores North Phase 6 Addition, a distance of 1,143.321 feet to a point;
- **THENCE** South 00°-28'-51" West, continuing along said boundary, a distance of 1,453.759 feet, to the **POINT OF BEGINNING AND CONTAINING** 639.264 acres of land (27,846,211.88 square feet) more or less.

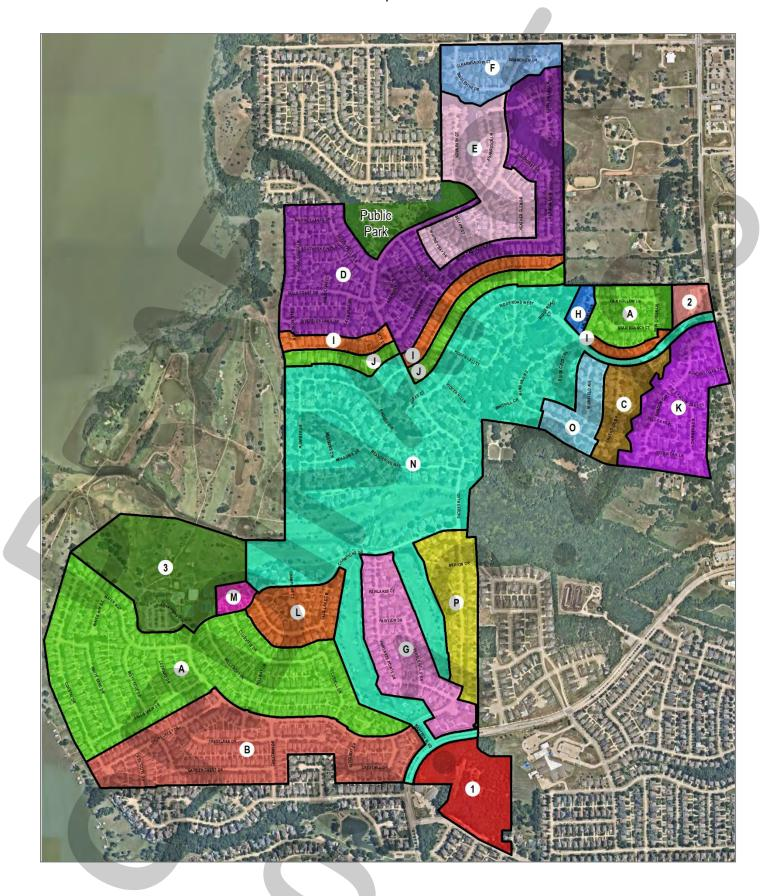
Z2023-038: Amendment to PD-3 Ordinance No. 23-XX; PD-3 Page 6

Exhibit 'B': Survey



Z2023-038: Amendment to PD-3 Ordinance No. 23-XX; PD-3 Page 7

Exhibit 'C': Concept Plan



Z2023-038: Amendment to PD-3 Ordinance No. 23-XX; PD-3

Page 8

Exhibit 'D': Density and Development Standards

(1) NON-RESIDENTIAL.

- (A) <u>TRACT 1</u>. (Unplatted)
 - (1) <u>Permitted Land Uses</u>. Unless specifically provided by this Planned Development District ordinance, Tract 1 -- as depicted in Exhibit 'C' of this ordinance -- shall be subject to the land uses permitted within the Commercial (C) District, as stipulated by the Permissible Use Charts contained in Article 04, Permissible Uses, of the Unified Development Code (UDC), as heretofore amended, as amended herein by granting this zoning change, and as maybe amended in the future.
 - (2) <u>Density and Development Standards</u>. The development of Tract 1 -- as depicted in Exhibit 'C' of this ordinance -- shall be subject to the density and dimensional standards stipulated for properties in a Commercial (C) District as required by Subsection 04.05, Commercial (C) District, of Article 05, District Development Standards, of the Unified Development Code [Ordinance No. 20-02] of the City of Rockwall as heretofore amended, as amended herein by granting this zoning change, and as maybe amended in the future.
- (B) <u>TRACT 2</u>. (The Shops at Ridge Creek Subdivision)
 - (1) <u>Permitted Land Uses</u>. Unless specifically provided by this Planned Development District ordinance, Tract 2 -- as depicted in Exhibit 'C' of this ordinance -- shall be subject to the land uses permitted within the General (GR) District, as stipulated by the Permissible Use Charts contained in Article 04, Permissible Uses, of the Unified Development Code (UDC), as heretofore amended, as amended herein by granting this zoning change, and as maybe amended in the future; however, the following amendments shall apply to Tract 2:

(A) The following land uses shall be permitted *by-right*:

- Any retail business, personal services, professional services, or business service conducted within a completely enclosed building, except the following: [1] lumber yards, [2] contractor yards, [3] farm equipment, [4] heavy equipment sales or service, [5] farm products warehousing or storage, [6] stockyards, and/or [7] general warehousing or storage.
- Banks (with or without drive-through facilities).
- Planned Shopping Centers of less than ten (10) acres and neighborhood convenience centers.
- Office Buildings.
- Paved Parking Lots (not including commercial parking lots).
- Other uses similar to the above.
- Telephone, telegraph, television, radio or similar media stations, centers, studios, but not including public microwave, radio, and television towers.
- Institutional Uses.
- Municipally owned or controlled facilities, utilities, and uses.
- Restaurants, including accessory outdoor seating, without drive-in or drive-through facilities.
- Retail outlets where gasoline products are sold as an accessory use limited to two (2) dispensers which can service no more than four (4) vehicles at a time.
- An accessory use customarily related to a principal use authorized in this zoning district.
- Temporary indoor and outdoor fund-raising events sponsored by nonprofit organizations with permit and approval from the Building Official.
- Temporary on-site construction offices limited to the period of construction upon approval of the Building Official.

Page 9

Exhibit 'D':

Density and Development Standards

- (B) The following land uses shall be permitted by Specific Use Permit (SUP):
 - A mobile home on an un-subdivided tract of five (5) acres or more used as a construction office.
 - Automotive repair, as an accessory to a retail use, provided all work is conducted wholly within a completely enclosed building.
 - Funeral Homes.
 - Non-Open Bay Carwash.
 - Facilities for railroads or those utilities holding a franchise under the City of Rockwall not allowed as permitted uses.
 - Semi-Public Uses.
 - Commercial amusements, as defined herein, including amusements parks, circus or carnival grounds, recreation developments, or tents for amusements, in accordance with all other applicable ordinances, and more than 300-feet from residentially zoned land unless such setback is reduced or waived by the Planning and Zoning Commission and City Council. Temporary uses not exceeding 14-days meeting all other requirements of the City may be permitted by the Building Official.
 - Drive-through window as an accessory to a restaurant.
 - Private club as an accessory to a general restaurant.
 - New buildings with over 5,000 SF of floor area, or additions of over 40% of existing floor area or over 5,000 SF with combustible structural construction materials.
 - Buildings with less than 90% masonry exterior walls.
 - Any structure over 36-feet in height.
 - Veterinary clinics for treatment of small animals, with no outdoor pens or runs.
 - Temporary concrete batching plant limited to the period of construction, upon approval of location and operation by the Building Official.
- (2) <u>Density and Development Standards</u>. The development of Tract 2 -- as depicted in Exhibit 'C' of this ordinance -- shall be subject to the density and dimensional standards stipulated for properties in a General Retail (GR) District as required by Subsection 04.04, General Retail (GR) District, of Article 05, District Development Standards, of the Unified Development Code [Ordinance No. 20-02] of the City of Rockwall as heretofore amended, as amended herein by granting this zoning change, and as maybe amended in the future.

(C) <u>TRACT 3</u>. (A portion of The Shores Club House Subdivision)

- (1) <u>Permitted Land Uses</u>. Unless specifically provided by this Planned Development District ordinance, Tract 1 -- as depicted in Exhibit 'C' of this ordinance -- shall be subject to the land uses permitted within the General Retail (GR) District, as stipulated by the Permissible Use Charts contained in Article 04, Permissible Uses, of the Unified Development Code (UDC), as heretofore amended, as amended herein by granting this zoning change, and as maybe amended in the future; however, only the following land uses shall be permitted within Tract 3:
 - (A) Community Center and Golf Course with pertinent accessory land uses (*i.e. swimming pool, restaurant, tennis courts, pickleball courts, pro-shop, etc.*)
- (2) <u>Density and Development Standards</u>. The development of *Tract 1 -- as depicted in Exhibit 'C' of this ordinance --* shall be subject to the density and dimensional standards stipulated for properties in a General Retail (GR) District as required by Subsection 04.04, *General Retail (GR) District*, of Article

Page 10

Exhibit 'D':

Density and Development Standards

05, *District Development Standards*, of the Unified Development Code [*Ordinance No. 20-02*] of the City of Rockwall as heretofore amended, as amended herein by granting this zoning change, and as maybe amended in the future.

(2) <u>RESIDENTIAL.</u>

(A) <u>TRACTS A, B, C, D, E, & F</u>.

- (1) <u>Tracts</u>. The tracts in this section correspond with the following phases of the Shores Subdivision:
 - (A) Tract A. Hillside at the Shores, Phases 1-5 & a portion of Creekside Village, Phase 2.
 - (B) <u>Tract B</u>. Crestview at the Shores, Phases 1-3.
 - (C) <u>Tract C</u>. Creekside at the Shores.
 - (D) <u>Tract D</u>. The Shores North, Phase 4B and portions of The Shores North, Phases 2A & 4A.
 - (E) Tract E. The Shores North, Phases 3A, 3B, & 5.
 - (F) Tract F. A portion of The Shores North, Phase 6.
- (2) <u>Permitted Land Uses</u>. Unless specifically provided by this Planned Development District ordinance, Tracts A, B, C, D, E, & F -- as depicted in Exhibit 'C' of this ordinance -- shall be subject to the land uses permitted within the Single-Family 7 (SF-7) District, as stipulated by the Permissible Use Charts contained in Article 04, Permissible Uses, of the Unified Development Code (UDC), as heretofore amended, as amended herein by granting this zoning change, and as maybe amended in the future.
- (3) <u>Density and Development Standards</u>. The development of Tracts A, B, C, D, E, & F -- as depicted in Exhibit 'C' of this ordinance -- shall be subject to the density and dimensional standards stipulated for properties in a Single-Family 7 (SF-7) District as required by Subsection 03.09, Single-Family 7 (SF-7) District, of Article 05, District Development Standards, of the Unified Development Code [Ordinance No. 20-02] of the City of Rockwall as heretofore amended, as amended herein by granting this zoning change, and as maybe amended in the future. In addition, all lots in Tracts A, B, C, D, E, & F shall conform to the standards depicted in Table 1, which are as follows:

TABLE 1: LOT DIMENSIONAL REQUIREMEN TS

Lot Type (see Concept Plan) ►	Α	в	с	D	Е	F
MINIMUM LOT AREA	7,200 SF	6,000 SF	7,200 SF	7,200 SF	6,000 SF	7,200 SF
AVERAGE LOT AREA FOR TRACT	8,500 SF	7,200 SF	8,500 SF	8,000 SF	7,000 SF	10,000 SF
SINGLE-FAMILY DWELLING UNITS PER LOT	1	1	1	1	1	1
MINIMUM FLOOR AREA PER DWELLING UNIT	1,800 SF	1,500 SF	2,000 SF	1,800 SF	1,500 SF	1,600 SF
MINIMUM LOT FRONTAGE ⁽¹⁾	60'	50'	60'	60'	50'	60'
MINIMUM LOT DEPTH	100'	100'	100'	100'	100'	100'
MINIMUM FRONT YARD SETBACK	20'	20'	20'	20'	20'	20'
MINIMUM REAR YARD SETBACK	10'	10'	10'	10'	10'	10'
MINIMUM SIDE YARD SETBACK	5'	5'	5'	5'	5'	5'
MINIMUM SIDE YARD SETBACK ADJACENT TO A STREET	15'	15'	15'	15'	15'	15'
MINIMUM BUILDING SEPERATION	10'	10'	10'	10'	10'	10'
MAXIMUM BUILDING COVERAGE	45%	50%	45%	45%	50%	45%
MAXIMUM BUILDING HEIGHT	35'	35	35'	35'	35'	35'
MINIMUM OFF-STREET PARKING (SPACES/UNIT) ⁽²⁾	2	2	2	2	2	2
MINIMUM GARAGE SPACE (VEHICLES SPACES)	2	2	2	2	2	2

GENERAL NOTES:

- : Lot frontage shall be measured on a public street.
- ²: Excluding the required garage spaces.

Page 11

Exhibit 'D': Density and Development Standards

(B) <u>TRACTS G, H, I, & J.</u>

- (1) <u>Tracts</u>. The tracts in this section correspond with the following phases of the Shores Subdivision:
 - (A) Tract G. Fairway Pointe at the Shores, Phases 1 & 2.
 - (B) <u>Tract H</u>. A portion of Creekside Village, Phase 2.
 - (C) <u>*Tract I*</u>. A portion of Creekside Village, Phase 2 and potions of The Shores North, Phases 2A, 2B, & 4A.
 - (D) Tract J. A portion of The Shores North, Phase 2A, 2B, & 4A.
- (2) <u>Permitted Land Uses</u>. Unless specifically provided by this Planned Development District ordinance, Tracts G, H, I, & J -- as depicted in Exhibit 'C' of this ordinance -- shall be subject to the land uses permitted within the Single-Family 10 (SF-10) District, as stipulated by the Permissible Use Charts contained in Article 04, Permissible Uses, of the Unified Development Code (UDC), as heretofore amended, as amended herein by granting this zoning change, and as maybe amended in the future.
- (3) <u>Density and Development Standards</u>. The development of Tracts G, H, I, & J -- as depicted in Exhibit 'C' of this ordinance -- shall be subject to the density and dimensional standards stipulated for properties in a Single-Family 10 (SF-10) District as required by Subsection 03.07, Single-Family 10 (SF-10) District, of Article 05, District Development Standards, of the Unified Development Code [Ordinance No. 20-02] of the City of Rockwall as heretofore amended, as amended herein by granting this zoning change, and as maybe amended in the future. In addition, all lots in Tracts G, H, I, & J shall conform to the standards depicted in Table 2, which are as follows:

TABLE 2: LOT DIMENSIONAL REQUIREMENTS

MINIMUM LOT AREA 9,000 SF 9,000 SF 8,400 SF 9,000 SF AVERAGE LOT AREA FOR TRACT 10,000 SF N/A N/A N/A SINGLE-FAMILY DWELLING UNITS PER LOT 1 1 1 1 1		Lot Type (see Concept Plan) ►	G	Н	1	J
AVERAGE LOT AREA FOR TRACT 10,000 SF N/A N/A N/A SINGLE-FAMILY DWELLING UNITS PER LOT 1 1 1 1 1 MINIMUM FLOOR AREA PER DWELLING UNIT 2,200 SF 2,200 SF 2,000 SF 2,200 SF 2,200 SF MINIMUM LOT FRONTAGE (1) 70' 70' 60' 70' MINIMUM LOT DEPTH 100' 100' 100' 100'	MINIMUM LOT AREA		9.000 SF		8.400 SF	9.000 SF
MINIMUM FLOOR AREA PER DWELLING UNIT 2,200 SF 2,200 SF 2,000 SF 2,200 SF MINIMUM LOT FRONTAGE (1) 70' 70' 60' 70' MINIMUM LOT FRONTAGE (1) 100' 100' 100' 100'	AVERAGE LOT AREA	FOR TRACT	10,000 SF	N/A	N/A	,
MINIMUM LOT FRONTAGE (1) 70' 70' 60' 70' MINIMUM LOT FRONTAGE (1) 100' 100' 100' 100' 100'	SINGLE-FAMILY DWE	ELLING UNITS PER LOT	1	1	1	1
MINIMUM LOT DEPTH 100' 100' 100'	MINIMUM FLOOR ARI	EA PER DWELLING UNIT	2,200 SF	2,200 SF	2,000 SF	2,200 SF
	MINIMUM LOT FRONT	TAGE ⁽¹⁾	70'	70'	60'	70'
MINIMUM FRONT YARD SETBACK 20' 20' 20' 20'	MINIMUM LOT DEPTH	+	100'	100'	100'	100'
	MINIMUM FRONT YAR	RD SETBACK	20'	20'	20'	20'
MINIMUM REAR YARD SETBACK 10' 10' 10' 10'	MINIMUM REAR YARI	D SETBACK	10'	10'	10'	10'
MINIMUM SIDE YARD SETBACK 6' 6' 5' 5'	MINIMUM SIDE YARD) SETBACK	6'	6'	5'	5'
MINIMUM SIDE YARD SETBACK ADJACENT TO A STREET 15' 15' 15' 15'	MINIMUM SIDE YARD	SETBACK ADJACENT TO A STREET	15'	15'	15'	15'
MINIMUM BUILDING SEPERATION 10' 10' 10' 10'	MINIMUM BUILDING S	SEPERATION	10'	10'	10'	10'
MAXIMUM BUILDING COVERAGE 45% 45% 45% 45%	MAXIMUM BUILDING	COVERAGE	45%	45%	45%	45%
MAXIMUM BUILDING HEIGHT 35' 35' 35' 35'	MAXIMUM BUILDING	HEIGHT	35'	35'	35'	35'
MINIMUM OFF-STREET PARKING (SPACES/UNIT) ⁽²⁾ 2 2 2 2 2	MINIMUM OFF-STREE	ET PARKING (SPACES/UNIT) ⁽²⁾	2	2	2	2
MINIMUM GARAGE SPACE (VEHICLES SPACES) 2 2 2 2	MINIMUM GARAGE S	PACE (VEHICLES SPACES)	2	2	2	2

GENERAL NOTES:

- 1: Lot frontage shall be measured on a public street.
- ²: Excluding the required garage spaces.

Z2023-038: Amendment to PD-3 Ordinance No. 23-XX; PD-3 Page 12

Exhibit 'D': Density and Development Standards

- (C) <u>TRACT K</u>. (Random Oaks at the Shores Subdivision)
 - (1) <u>Concept Plan</u>. All development of *Tract K* shall conform with the Concept Plan depicted in Figure 1. <u>FIGURE 1</u>. CONCEPT PLAN FOR TRACT K



- (2) <u>Permitted Land Uses</u>. Unless specifically provided by this Planned Development District ordinance, Tract K -- as depicted in Exhibit 'C' of this ordinance -- shall be subject to the land uses permitted within the Single-Family 10 (SF-10) District, as stipulated by the Permissible Use Charts contained in Article 04, Permissible Uses, of the Unified Development Code (UDC), as heretofore amended, as amended herein by granting this zoning change, and as maybe amended in the future.
- (3) <u>Density and Development Standards</u>. The development of Tract K -- as depicted in Exhibit 'C' of this ordinance -- shall be subject to the density and dimensional standards stipulated for properties in a Single-Family 10 (SF-10) District as required by Subsection 03.07, Single-Family 10 (SF-10) District, of Article 05, District Development Standards, of the Unified Development Code [Ordinance No. 20-02] of the City of Rockwall as heretofore amended, as amended herein by granting this zoning change, and as maybe amended in the future. In addition, all lots in Tract K shall conform to the standards depicted in Table 3, which are as follows:

Page 13

Exhibit 'D': Density and Development Standards

TABLE 3: LOT DIMENSIONAL REQUIREMENTS

	Lot Type (see Concept Plan) 🕨	К
MINIMUM LOT AREA ⁽¹⁾		7,800 SF & 10,000 SF
MINIMUM FLOOR AREA PER DWELLING UNIT		1,800 SF
MINIMUM LOT FRONTAGE ⁽²⁾		100'
MINIMUM LOT DEPTH		60'
MINIMUM FRONT YARD SETBACK		25'
MINIMUM REAR YARD SETBACK		10'
MINIMUM SIDE YARD SETBACK		6'
MINIMUM SIDE YARD SETBACK ADJACENT TO A STREET		15'
MAXIMUM BUILDING COVERAGE		35%
MAXIMUM BUILDING HEIGHT		32'
<u>GENERAL NOTES</u> : 1: As shown in the concept plan for <i>Tract K</i> above.		
2: As measured at the front building line.		

- ²: As measured at the front building line.
- (4) Garage Orientation. Front-Entry Garages shall be prohibited.
- (5) <u>Landscaping and Entry Monumentation Signage</u>. The proposed development shall incorporate landscaping and entry monumentation signage that conforms to the Landscaping and Entry Monumentation Signage exhibit depicted in Figure 2.

FIGURE 2. LANDSCAPE AND ENTRY MONUMENTATION SIGNAGE

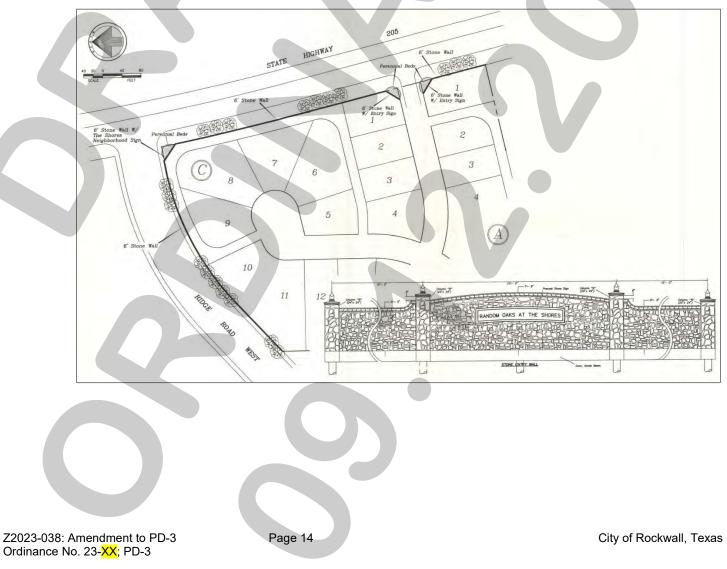


Exhibit 'D':

Density and Development Standards

(D) TRACT L. (Fairway Pointe at the Shores, Phase 3)

- (1) <u>Permitted Land Uses</u>. Unless specifically provided by this Planned Development District ordinance, Tract L -- as depicted in Exhibit 'C' of this ordinance -- shall be subject to the land uses permitted within the Single-Family 10 (SF-10) District, as stipulated by the Permissible Use Charts contained in Article 04, Permissible Uses, of the Unified Development Code (UDC), as heretofore amended, as amended herein by granting this zoning change, and as maybe amended in the future.
- (2) <u>Density and Development Standards</u>. The development of Tract L -- as depicted in Exhibit 'C' of this ordinance -- shall be subject to the density and dimensional standards stipulated for properties in a Single-Family 10 (SF-10) District as required by Subsection 03.07, Single-Family 10 (SF-10) District, of Article 05, District Development Standards, of the Unified Development Code [Ordinance No. 20-02] of the City of Rockwall as heretofore amended, as amended herein by granting this zoning change, and as maybe amended in the future. In addition, all lots in Tract L shall conform to the standards depicted in Table 4, which are as follows:

TABLE 4: LOT DIMENSIONAL REQUIREMENTS

	Lot Type (see Concept Plan) 🕨	L
MINIMUM LOT AREA	60% OF THE LOTS	8,400 SF
	40% OF THE LOTS	9,000 SF
AVERAGE LOT AREA FOR TRACT		10,000 SF
SINGLE-FAMILY DWELLING UNIT PER LOT		1
MINIMUM FLOOR AREA PER DWELLING UNIT	8,400 SF LOTS	2,000 SF
	9,000 SF LOTS	2,200 SF
MINIMUM LOT FRONTAGE ⁽¹⁾	8,400 SF LOTS	60'
	9,000 SF LOTS	70'
MINIMUM LOT DEPTH		100'
MINIMUM FRONT YARD SETBACK		20'
MINIMUM REAR YARD SETBACK		10'
MINIMUM SIDE YARD SETBACK		5'
MINIMUM SIDE YARD SETBACK ADJACENT TO A STREET		15'
MINIMUM BUILDING SEPERATION		10'
MAXIMUM BUILDING COVERAGE		45%
MAXIMUM BUILDING HEIGHT		35'
MINIMUM OFF-STREET PARKING (SPACES/UNIT) ⁽²⁾		2
MINIMUM GARAGE SPACE (VEHICLES SPACES)		2

GENERAL NOTES:

- : Lot frontage shall be measured on a public street.
- ²: Excluding the required garage spaces.

Z2023-038: Amendment to PD-3 Ordinance No. 23-XX; PD-3 Page 15

Exhibit 'D': Density and Development Standards

- (E) <u>TRACT M</u>. (A portion of The Shores Club House Subdivision)
 - (1) <u>Concept Plan</u>. All development of *Tract M* shall conform with the *Concept Plan* depicted in *Figure 3*. FIGURE 3. CONCEPT PLAN FOR TRACT M



- (2) <u>Permitted Land Uses</u>. Unless specifically provided by this Planned Development District ordinance, Tract M -- as depicted in Exhibit 'C' of this ordinance -- shall be subject to the land uses permitted within the Single-Family 7 (SF-7) District, as stipulated by the Permissible Use Charts contained in Article 04, Permissible Uses, of the Unified Development Code (UDC), as heretofore amended, as amended herein by granting this zoning change, and as maybe amended in the future.
- (3) <u>Density and Development Standards</u>. The development of Tract M -- as depicted in Exhibit 'C' of this ordinance -- shall be subject to the density and dimensional standards stipulated for properties in a Single-Family 7 (SF-7) District as required by Subsection 03.09, Single-Family 7 (SF-7) District, of Article 05, District Development Standards, of the Unified Development Code [Ordinance No. 20-02] of the City of Rockwall as heretofore amended, as amended herein by granting this zoning change, and as maybe amended in the future. In addition, all lots in Tract M shall conform to the standards depicted in Table 5, which are as follows:

TABLE 5: LOT DIMENSIONAL REQUIREMENTS

Page 16

Exhibit 'D': Density and Development Standards

	Lot Type (see Concept Plan) 🕨	м
MINIMUM LOT AREA ⁽¹⁾ SINGLE-FAMILY DWELLING UNITS PER LOT		SEE (1) BELOW
SINGLE-FAMILY DWELLING UNITS PER LOT MINIMUM FLOOR AREA PER DWELLING UNIT	LOT 17, BLOCK H	1 2,200 SF
	LOTS 18-21, BLOCK H	2,000 SF
MINIMUM LOT FRONTAGE ⁽¹⁾ MINIMUM LOT DEPTH ⁽¹⁾		SEE (1) BELOW SEE (1) BELOW
MINIMUM FRONT YARD SETBACK		30'
MINIMUM REAR YARD SETBACK MINIMUM SIDE YARD SETBACK		25' 10'
MINIMUM BUILDING SEPERATION		10'
MAXIMUM BUILDING COVERAGE MAXIMUM BUILDING HEIGHT		35%
MINIMUM OFF-STREET PARKING (SPACES/UNIT) ⁽²⁾		30' 2
GENERAL NOTES: ¹ : As shown in the concept plan for <i>Tract J</i> above. ² : Excluding the required garage spaces.		22
(4) <u>Garage Orientation</u> . No Garage shall open onto	Champions Drive.	
	PC	

Page 17

Z2023-038: Amendment to PD-3 Ordinance No. 23-XX; PD-3

Exhibit 'D': Density and Development Standards

- (F) TRACT N. (The Shores, Phase 1)
 - (1) <u>Concept Plan</u>. All development of Tract N shall conform with the Concept Plan depicted in Figure 4.

FIGURE 4. CONCEPT PLAN FOR TRACT N



- (2) <u>Permitted Land Uses</u>. Unless specifically provided by this Planned Development District ordinance, Tract N -- as depicted in Exhibit 'C' of this ordinance -- shall be subject to the land uses permitted within the Single-Family 10 (SF-10) District, as stipulated by the Permissible Use Charts contained in Article 04, Permissible Uses, of the Unified Development Code (UDC), as heretofore amended, as amended herein by granting this zoning change, and as maybe amended in the future.
- (3) <u>Density and Development Standards</u>. The development of Tract N -- as depicted in Exhibit 'C' of this ordinance -- shall be subject to the density and dimensional standards stipulated for properties in a Single-Family 10 (SF-10) District as required by Subsection 03.07, Single-Family 10 (SF-10) District, of Article 05, District Development Standards, of the Unified Development Code [Ordinance No. 20-02] of the City of Rockwall as heretofore amended, as amended herein by granting this zoning change, and as maybe amended in the future; however, all lots in Tract N shall conform to the standards depicted in Table 6, which are as follows:

Page 18

TABLE 6: LOT DIMENSIONAL REQUIREMENTS

	Lot Type (see Concept Plan) 🕨	Ν
MINIMUM LOT AREA		9,000 SF
SINGLE-FAMILY DWELLING UNITS PER LOT		1
MINIMUM LOT FRONTAGE ⁽¹⁾		75'
MINIMUM LOT DEPTH		120'
MINIMUM FRONT YARD SETBACK ⁽¹⁾		25'
MINIMUM REAR YARD SETBACK ⁽²⁾		10'
MINIMUM SIDE YARD SETBACK ⁽³⁾		6'
MINIMUM SIDE YARD SETBACK ADJACENT TO A STREET		SEE (<mark>1</mark>) BELOW
MAXIMUM BUILDING COVERAGE		35%
MAXIMUM BUILDING HEIGHT ⁽⁴⁾		2 ¹ / ₂ STORIES

GENERAL NOTES:

- 1: (OR) As depicted on the approved subdivision plat that was filed with Rockwall County on March 9, 1978.
- ²: Section 9-701 of the 1972 City of Rockwall Zoning Ordinance [Single-Family 3 (SF-3) District].
- ³: Section 9-601 of the 1972 City of Rockwall Zoning Ordinance [Single-Family 3 (SF-3) District].
- 4: <u>Section 11-102 of the 1972 City of Rockwall Zoning Ordinance</u>: In the districts where the height of buildings is restricted to two and one-half (2½) or three (3) stories, cooling towers, roof gables, chimneys and vent stacks may extend for an additional height not to exceed 40-feet above the average grade line of the building. Water stand pipes and tanks, church steeples, domes and spires and school buildings and institutional buildings may be erected to exceed three (3) stories in height, provided that one (1) additional foot shall be added to the width and depth of front, side and rear yards for each foot that such structures exceed three (3) stories.

Page 19

- (G) TRACT O. (The Shores, Phase 2)
 - (1) <u>Concept Plan</u>. All development of *Tract O* shall conform with the *Concept Plan* depicted in *Figure 5*. <u>FIGURE 5</u>. CONCEPT PLAN FOR TRACT O



- (2) <u>Permitted Land Uses</u>. Unless specifically provided by this Planned Development District ordinance, Tract O -- as depicted in Exhibit 'C' of this ordinance -- shall be subject to the land uses permitted within the Single-Family 10 (SF-10) District, as stipulated by the Permissible Use Charts contained in Article 04, Permissible Uses, of the Unified Development Code (UDC), as heretofore amended, as amended herein by granting this zoning change, and as maybe amended in the future.
- (3) <u>Density and Development Standards</u>. The development of Tract O -- as depicted in Exhibit 'C' of this ordinance -- shall be subject to the density and dimensional standards stipulated for properties in a Single-Family 10 (SF-10) District as required by Subsection 03.07, Single-Family 10 (SF-10) District, of Article 05, District Development Standards, of the Unified Development Code [Ordinance No. 20-02] of the City of Rockwall as heretofore amended, as amended herein by granting this zoning change, and as maybe amended in the future; however, all lots in Tract O shall conform to the standards depicted in Table 7, which are as follows:

TABLE 7: LOT DIMENSIONAL REQUIREMENTS

Page 20

	Lot Type (see Concept Plan) 🕨	0
MINIMUM LOT AREA ⁽¹⁾		9,000 SF
SINGLE-FAMILY DWELLING UNIT PER LOT		1
MINIMUM FLOOR AREA PER DWELLING UNIT		2,000 SF
MINIMUM LOT FRONTAGE ^{(1) & (2)}		75'
MINIMUM LOT DEPTH		120'
MINIMUM FRONT YARD SETBACK ⁽¹⁾		25'
MINIMUM REAR YARD SETBACK		10'
MINIMUM SIDE YARD SETBACK		6'
MINIMUM SIDE YARD SETBACK ADJACENT TO A STREET (1)		15'
MINIMUM BUILDING SEPERATION		10'
MAXIMUM BUILDING COVERAGE		35%
MAXIMUM BUILDING HEIGHT		2½ STORIES
MINIMUM OFF-STREET PARKING (SPACES/UNIT) (3)		2
MINIMUM GARAGE SPACE (VEHICLES SPACES)		2

<u>GENERAL NOTES</u>:
1: (OR) As depicted on the approved subdivision plat that was filed with Rockwall County on February 22, 1991.
2: Lot frontage shall be measured on a public street.
3: Excluding the required garage spaces.

Z2023-038: Amendment to PD-3 Ordinance No. 23-XX; PD-3

Page 21

- (H) <u>TRACT P</u>. (The Shores, Phase 3)
 - (1) <u>Concept Plan</u>. All development of *Tract P* shall conform with the *Concept Plan* depicted in *Figure 6*. FIGURE 6. CONCEPT PLAN FOR TRACT P



- (2) <u>Permitted Land Uses</u>. Unless specifically provided by this Planned Development District ordinance, Tract P -- as depicted in Exhibit 'C' of this ordinance -- shall be subject to the land uses permitted within the Single-Family 10 (SF-10) District, as stipulated by the Permissible Use Charts contained in Article 04, Permissible Uses, of the Unified Development Code (UDC), as heretofore amended, as amended herein by granting this zoning change, and as maybe amended in the future.
- (3) <u>Density and Development Standards</u>. The development of Tract P -- as depicted in Exhibit 'C' of this ordinance -- shall be subject to the density and dimensional standards stipulated for properties in a Single-Family 10 (SF-10) District as required by Subsection 03.07, Single-Family 10 (SF-10) District, of Article 05, District Development Standards, of the Unified Development Code [Ordinance No. 20-02] of the City of Rockwall as heretofore amended, as amended herein by granting this zoning change, and as maybe amended in the future; however, all lots in Tract P shall conform to the standards depicted in Table 8, which are as follows:

TABLE 8: LOT DIMENSIONAL REQUIREMENTS

Page 22

	Lot Type (see Concept Plan) 🕨	Р
MINIMUM LOT AREA ⁽¹⁾		8,400 SF
SINGLE-FAMILY DWELLING UNIT PER LOT		1
MINIMUM FLOOR AREA PER DWELLING UNIT		2,000 SF
MINIMUM LOT FRONTAGE ^{(1) & (2)}		75'
MINIMUM LOT DEPTH		120'
MINIMUM FRONT YARD SETBACK ⁽¹⁾		25'
MINIMUM REAR YARD SETBACK		10'
MINIMUM SIDE YARD SETBACK		6'
MINIMUM SIDE YARD SETBACK ADJACENT TO A STREET (1)		15'
MINIMUM BUILDING SEPERATION		10'
MAXIMUM BUILDING COVERAGE		35%
MAXIMUM BUILDING HEIGHT		21/2 STORIES
MINIMUM OFF-STREET PARKING (SPACES/UNIT) (3)		2
MINIMUM GARAGE SPACE (VEHICLES SPACES)		2

<u>GENERAL NOTES</u>:
1: (OR) As depicted on the approved subdivision plat that was filed with Rockwall County on February 22, 1991.
2: Lot frontage shall be measured on a public street.
3: Excluding the required garage spaces.

Z2023-038: Amendment to PD-3 Ordinance No. 23-XX; PD-3

Page 23



CITY OF ROCKWALL CITY COUNCIL MEMORANDUM

PLANNING AND ZONING DEPARTMENT 385 S. GOLIAD STREET • ROCKWALL, TX 75087 PHONE: (972) 771-7745 • EMAIL: PLANNING@ROCKWALL.COM

TO:	Mayor and City Council
CC:	Mary Smith, <i>City Manager</i> Joey Boyd, <i>Assistant City Manager</i>
FROM:	Ryan Miller, Director of Planning and Zoning
DATE:	September 18, 2023
SUBJECT:	Z2023-039; Amendment to Subsection 06.16, Lake Ray Hubbard Takeline Overlay (TL OV) District, of Article 05, District Development Standards, of the UDC to Allow Homeowner's Associations (HOA's) the Ability to Lease the Lake Ray Hubbard Takeline

On August 7, 2023, the City Council directed staff to amend Subsection 06.16, *Lake Ray Hubbard Takeline Overlay (TL OV) District*, of Article 05, *District Development Standards*, of the Unified Development Code (UDC) to add language that would allow certain Homeowner's Associations (HOA's) the ability to lease non-leasable areas adjacent to their jurisdictional boundaries. The purpose of this proposal is to allow certain Homeowner's Associations (HOA's) the ability to make improvements in the takeline area in exchange for the necessary erosion control improvements needed to prevent or fix erosion on non-leasable areas without subjugating the City to the maintenance of these structures moving forward. In researching this amendment, staff identified four (4) Homeowner's Associations (HOA's) that could be eligible to lease areas of the takeline that are currently unleasable. These include: [1] the Chandler's Landing Subdivision (*i.e. adjacent to Blocks B & C, Chandler's Landing, Phase 17*), [2] the Signal Ridge Subdivision (*i.e. adjacent to Signal Ridge, Phase 4*), [3] the Water's Edge Subdivision at Lake Ray Hubbard (*aka Villas De Portofino*), and [4] the Lakeside Village Subdivision. If approved, the amendment prepared by staff -- *contained in the attached packet* -- would create the following requirements for the lease of the takeline for these Homeowner's Associations (HOA's):

- (1) A site plan would be required to be approved by the Planning and Zoning Commission that will be incorporated into the *Sublease Agreement*. This site plan will show all proposed improvements within the leased takeline area -- *which are required to be located within Activity Areas* -- and the required seawalls necessary to make these improvements.
- (2) All Activity Areas are permitted to be a maximum of 50-feet by 50-feet in size and be spaced a minimum of 200-feet apart.
- (3) Seawalls are required to be installed a minimum of 100-feet on either side of an Activity Area.
- (4) Fixed Piers and Dock Decks are required to be spaced a minimum of 200-feet apart along the leased area.
- (5) *Boathouses* are prohibited to be constructed in the takeline in these leased areas.
- (6) The Homeowner's Association (HOA) would be required to assume the responsibility for any existing improvements in the leased area.
- (7) Fees for a new lease, annual renewal of a lease, and reinstatement of an expired lease are the same as the fees established for a standard takeline sublease agreement.

In addition to the proposed amendment, staff has included an updated *Sublease Agreement* that allows Homeowner's Associations (HOA's) to sublease the takeline area. Staff should note that the City Attorney has reviewed the proposed text amendment and *Sublease Agreement*, and has provided staff with comments that have been incorporated into these documents. In accordance with Section 02.04(B) of Article 11, *Development Applications and Review Procedures*, of the Unified Development Code (UDC), the Director of Planning and Zoning brought the proposed text amendment forward to the Planning and Zoning Commission for a recommendation to the City Council. On September 12, 2023, the Planning and Zoning Commission approved a motion to recommend approval of the text amendment as written by a vote of 6-0, with Commissioner Womble absent. In addition, staff has sent out a 15-day notice to the Rockwall Herald Banner in accordance with all applicable state laws and Section 02.03(A)(3) of Article 11, *Development Applications and Review Procedures*, of the Unified Development Code (UDC). Should the City Council have any questions staff will be available at the meeting on <u>September 18, 2023</u>.



CITY OF ROCKWALL CITY COUNCIL MEMORANDUM

PLANNING AND ZONING DEPARTMENT 385 S. GOLIAD STREET • ROCKWALL, TX 75087 PHONE: (972) 771-7745 • EMAIL: PLANNING@ROCKWALL.COM

TO:	Mayor and City Council
CC:	Mary Smith, <i>City Manager</i> Joey Boyd, <i>Assistant City Manager</i>
FROM:	Ryan Miller, Director of Planning and Zoning
DATE:	August 7, 2023
SUBJECT:	Text Amendment to Article 05, District Development Standards, of the UDC to Allow Homeowner's Associations (HOA's) the Ability to Lease the Lake Ray Hubbard Takeline

On January 4, 2020, the City Council adopted changes to the Lake Ray Hubbard Takeline Overlay (TL OV) District [Case No. Z2020-041 for the purpose of [1] providing clearer requirements with regard to the land uses, building materials, and construction standards permitted within the takeline, [2] providing a process that incentivizes property owners to construct erosion control measures (*i.e. seawalls*) by allowing additional land uses when such measures are provided, and [3] providing for a process to try and facilitate more property owners to pursue takeline leases. Prior to the adoption of these changes, staff met with several citizens who owned property that backed up to areas of the takeline that were not leasable. These citizens were interested in creating a process that would allow Homeowner's Associations (HOA's) the ability to lease these areas of the takeline; however, this was ultimately not pursued in the changes that were brought forward to the City Council in January 2020. More recently, several residents of the Lakeside Village Subdivision have met with staff to express concern about erosion that is occurring along the banks of the takeline adjacent to this subdivision. Specifically, these residents were inquiring about constructing seawalls to correct the erosion issues. The problem that City staff encounter in considering this, is tied to the issue of allowing private property owners to make improvements on public land, and the fact that these improvements -- after construction -- would become the City's responsibility to maintain (i.e. since these areas of the takeline were not leasable there is no way to tie the improvements in the takeline to the private property owner's property after construction). To facilitate a solution to this issue, staff is proposing to amend the Lake Ray Hubbard Takeline Overlay (TL OV) District to allow Homeowner's Associations (HOA's) the ability to lease non-leasable areas adjacent to their jurisdictional boundaries. This would allow these property owners the ability to work with the Homeowner's Associations (HOA's) to make the necessary erosion control improvements without subjugating the City to the maintenance of these structures moving forward.

In researching this proposal, staff identified four (4) Homeowner's Associations (HOA's) that could be eligible to lease areas of the takeline that are currently unleasable. These include: [1] the Chandler's Landing Subdivision (*i.e. adjacent to Blocks B & C, Chandler's Landing, Phase 17*), [2] the Signal Ridge Subdivision (*i.e. adjacent to Signal Ridge, Phase 4*), [3] the Water's Edge Subdivision at Lake Ray Hubbard (*aka Villas De Portofino*), and [4] the Lakeside Village Subdivision. If approved, the amendment prepared by staff -- *contained in the attached packet* -- would create the following requirements for the lease of the takeline for these Homeowner's Associations (HOA's):

- (1) A site plan would be required to be approved by the Planning and Zoning Commission that will be incorporated into the *Sublease Agreement*. This site plan will show all proposed improvements within the leased takeline area -- *which are required to be located within Activity Areas* -- and the required seawalls necessary to make these improvements.
- (2) All Activity Areas are permitted to be a maximum of 50-feet by 50-feet in size and be spaced a minimum of 200-feet apart.
- (3) Seawalls are required to be installed a minimum of 100-feet on either side of an *Activity Area*.
- (4) Fixed Piers and Dock Decks are required to be spaced a minimum of 200-feet apart along the leased area.
- (5) *Boathouses* are prohibited to be constructed in the takeline in these leased areas.
- (6) The Homeowner's Association (HOA) would be required to assume the responsibility for any existing improvements in the leased area.
- (7) Fees for a new lease, annual renewal of a lease, and reinstatement of an expired lease are the same as the fees established for a standard takeline sublease agreement.

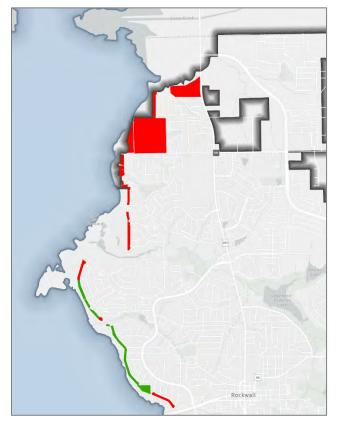
In addition to the proposed amendment, staff has included an updated *Sublease Agreement* that allows Homeowner's Associations (HOA's) to sublease the takeline area. Staff should note that the City Attorney has reviewed the proposed text amendment and *Sublease Agreement*, and has provided staff with comments that have been incorporated into these documents. Should the City Council choose to direct staff to proceed with this text amendment, the proposed amendment would be subject to the following schedule:

Planning and Zoning Commission Work Session: August 29, 2023 Planning and Zoning Commission Public Hearing: September 12, 2023 City Council Public Hearing/First Reading: September 18, 2023 City Council Second Reading: October 2, 2023

Should the City Council have any questions concerning the proposed text amendment, staff will be available at the meeting on <u>August 7, 2023</u>.

CITY OF ROCKWALL | UNIFIED DEVELOPMENT CODE

FIGURE 32: LAKE RAY HUBBARD TAKELINE OVERLAY (TL OV) DISTRICT MAP



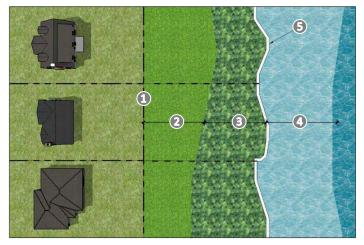


<u>RED</u>: NON-LEASEABLE PROPERTY <u>GREEN</u>: LEASABLE PROPERTY ORANGE: HOA LEASABLE AREA

SUBSECTION 06.16: LAKE RAY HUBBARD TAKELINE OVERLAY (TL OV) DISTRICT

- (A) <u>Purpose</u>. The purpose of the Lake Ray Hubbard Takeline Overlay (TL OV) District is to permit the development of property along the shoreline of Lake Ray Hubbard under certain regulatory conditions governing permitted uses and development standards, setting forth the procedures for the development of said property, and establishing an appeal process for the development standards of the district. This zoning district has its basis in and is intended to serve as an implementation tool for the Lake Ray Hubbard Master Plan (adopted by the City of Dallas), the Lake Ray Hubbard Interlocal Agreement as approved by those municipalities comprising the Lake Cities Coalition (i.e. Garland, Rockwall, and Rowlett) and the City of Dallas, and the OURHometown Vision 2040 Comprehensive Plan. The adoption of this zoning district is intended to provide a means for the protection of water quality.
- (B) <u>Boundaries</u>. The Lake Ray Hubbard Takeline (TL OV) District includes all property that is located between the City of Dallas *Takeline* as shown on the boundary map for Lake Ray Hubbard (*i.e. File 612D-1 on file in the City of Dallas Records Vault and depicted below in Figure 2632, Lake Ray Hubbard Takeline [TL OV] District Map*) and the meandering of the contour line 435.5-feet sea level elevation. In addition, <u>Figure 2733</u>: Elevation Contours, shows the elevation zones used to delineate where certain land uses are permitted.

FIGURE 33: ELEVATION CONTOUR ZONES



(1): REAR PROPERTY LINE/TAKE LINE; (2): 438.0 ELEVATION ZONE; (3): 435.5 ELEVATION ZONE; (3): 425.5 ELEVATION ZONE; (5): SEAWALL;

(C) Applicability.

(1) <u>Applicable Lots</u>. The standards set forth within Subsection 06.1516, Lake Ray Hubbard Takeline Overlay (TL OV) District, shall apply only to those lots within the takeline that are zoned and used for detached, single-family residential land uses, and that either have a minimum lot width of 45-feet when measured at the front building line or a minimum width of 35-feet at the front building line when located on a curved street or cul-desac or Homeowner's Association (HOA) that are eligible to lease. The properties and Homeowner's Associations (HOA's) that are eligible to lease the takeline area are depicted in Figure

<u>2632</u>: Lake Ray Hubbard Takeline Overlay (TL OV) District Map above.

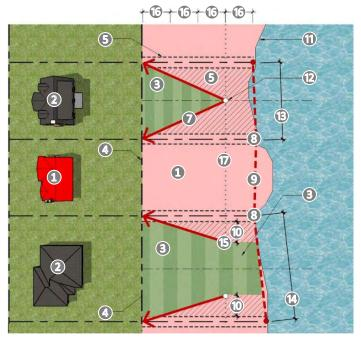
- (2) <u>Exceptions for Lots Not Meeting the Applicability Standards</u>. The City Council shall have the authority to consider special exceptions to the eligibility standards set forth within this section that apply to those lots within the Lake Ray Hubbard Takeline Overlay (TL OV) District that are zoned and used for detached, attached, or zero-lot-line single-family residential land uses and meet the minimum lot width requirements as prescribed in <u>Subsection 06.15(C)(1)</u> above.
- (D) <u>Definitions</u>. The terms used in this section shall be as defined in this Unified Development Code (UDC), the Lake Ray Hubbard Interlocal Agreement, and the sublease agreements prepared by the City of Rockwall. For specific land use definitions refer to <u>Subsection (JK)</u>, <u>Specifications for Permitted Land Uses</u>. In addition, the following terms shall be defined as follows:
 - (1) <u>*Catwalk.*</u> The narrow walkway of a dock providing people access to moored watercraft.
 - (2) <u>Centerline</u>. An established line that is equidistant from the surface or sides of something (*e.g. parcel boundaries*).
 - (3) <u>*Cleat.*</u> A metal fitting with two (2) projecting pieces used to wrap a rope around to secure a watercraft in position.
 - (4) <u>Dredging</u>. The process of deepening a waterway for the sale and efficient movement of watercraft by the removal of dirt either by digging or by suction.
 - (5) <u>Habitable Structure</u>. A structure fit for human habitation usually containing amenities (*e.g. fireplace, furniture, plumbing, bathing facilities, and cooking facilities*). Structures allowed by this section shall <u>not</u> be habitable structures and may not contain such amenities.
 - (6) Lake. Refers to Lake Ray Hubbard.
 - (7) <u>Lake Area</u>. The City of Dallas property, known as Lake Ray Hubbard, that is normally submerged by the lake at a normal lake pool elevation (*i.e. property at or below an elevation of* 435.5-feet mean sea level).
 - (8) <u>Leased Area</u>. Means the take area that is within the corporate limits of the City of Rockwall, or where the takeline is directly adjacent to the corporate limits of the City of Rockwall.
 - (9) <u>*Lift.*</u> A temporary means of elevating a watercraft out of the water by use of a hoist.
 - (10) <u>Locker Box</u>. A secured chest fixed onto a dock used for storage of watercraft equipment.
 - (11) <u>Moor</u>. Securing a watercraft to a fixed object such as a fixed cleat on a seawall while the watercraft is still in the water.
 - (12) <u>Mooring</u>. A place where a watercraft can be tied up and secured while in the water (*e.g. a slip*) for not more than 156-consecutive hours.
 - (13) <u>*Power Source Station*</u>. Used as a power supply for lighting a dock just below watercraft level.

- (14) <u>Shoreline</u>. Refers to the line along the shore of the lake, established by the normal lake pool elevations (*i.e. 435.5-feet mean sea level*).
- (15) <u>Slip</u>. A watercraft's berth between two (2) piers or between finger piers.
- (16) <u>Take or Takeline Area</u>. Refers to the land owned by Dallas between the takeline and the normal lake pool elevations (*i.e.* 435.5-feet mean sea level).
- (17) <u>Treated Wood</u>. Wood treated by the impregnation or application of chemical solutions or chemical mixtures for the purpose of retarding or preventing deterioration or destruction cause by insects, fungi, bacteria, or other wood destroying organisms.
- (18) <u>View Clear Zone</u>. The area within the view preservation angle where no new structures or plantings shall exceed six (6) feet above the existing grade to maintain neighboring views.
- (19) <u>View Corridor</u>. A sight passage recognized as holding an intangible asset for a property owner and for a community due to the unique visual qualities of distant terrain, woodlands, wetlands, grasslands, skylines, and manmade lakes expressed through a view preservation angle from either a generally recognized center point or various center points along a road corridor or public view area (see Figure 28: Visual Measurements for View Corridors of Subsection (E)).
- (20) <u>View Preservation Angle</u>. The angle determined as the line extending from the center point -- or 30-foot point depending on lot size -- along the quarter distance line of the leased area extending back toward the opposite corner where the takeline area crosses the lease area's side yard (see Figure 28: Visual Measurements for View Corridors).
- (21) <u>Watercraft (or Boat)</u>. A craft for water transport. Examples of watercrafts are as follows:
 - (a) <u>Motorized Boat</u>. A boat propelled by an internal combustion engine.
 - (b) <u>Sail Boat</u>. A boat with a mast and sail propelled by the wind.
- (E) <u>Visual Measurements for View Corridors</u>.
 - (1) <u>View Corridors</u>. View clear zones are established to protect a property owner's views of the lake and to maintain the aesthetic value of the lake's shoreline. The view clear zones for the takeline areas are established by the shoreline frontage of the takeline lease area. This measurement is determined by projecting the lease areas side yards to the normal pool elevation (*i.e.* 435.5-feet mean sea level), and connecting these two (2) points in a straight line (see Figure 2834: Visual Measurements for View Corridors). Based on this linear measurement, the view clear zones are determined by the following:
 - (a) Lots That Have Less Than 100-Feet of Shoreline <u>Frontage</u>. The view corridor for lots that have less than 100-feet of shoreline frontage is defined by the view preservation angle determined as the quarter distance (*i.e. 25%*) center point from the shoreline frontage line

along the centerline of the leasing property owner's side yard with the angle running from the quarter distance center point to the opposite corners where the takeline area crosses the lease area's side yard. Those areas that fall inside of the view clear zones will be restricted from any type of new improvements or plantings exceeding six (6) feet in height with the exception of boat-related uses, which will be allowed by an administrative exception in accordance with <u>Subsection (F)(2)(d)</u>.

(b) Lots That Have More 100-Feet or More Shoreline Frontage. The view corridor for lots that have 100-feet or more shoreline frontage are defined by the view preservation angle determined as the guarter distance (i.e. 25%) line projected from the shoreline frontage line extending from the leasing property owner's side yard 30feet along the guarter distance line and running from this point to the opposite corners where the takeline area crosses the lease area's side yard, and in a straight line from the 30-foot point on the guarter distance line to the shoreline frontage line. Those areas that fall inside of the view clear zones will be restricted from any type of new improvements or plantings exceeding six (6) feet in height with the exception of boat-related uses, which will be allowed by an administrative exception in accordance with Subsection (F)(2)(d).

FIGURE 34: VISUAL MEASUREMENTS FOR VIEW CORRIDORS

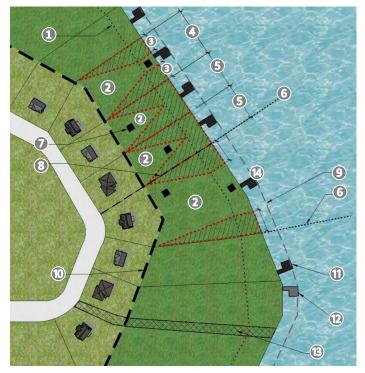


(1): SUBJECT PROPERTY'S AND ITS VIEW CORRIDOR (*PINK AREA*); (2): NEIGHBORING PROPERTY'S BUILDABLE AREA (*GREEN LINED AREA*); (3): REAR PROPERTY LINE/TAKELINE; (5): VIEW CLEAR ZONE (*LINED AREA*); (5): LEASE AREA SIDE YARD SETBACK; (7): VIEW PRESERVATION ANGLE; (3): THE INTERSECTION OF THE 435.5 ELEVATION LINE AND THE LEASE AREA'S SIDE YARD; (2): SHORELINE FRONTAGE LINE (*ESTABLISHED BY CONNECTING THE TWO* [2] (3) *POINTS IN A STRAIGHT LINE*); (1): 30-FOOT; (1): SHORELINE; (2): CENTER POINT AT THE QUARTER DISTANCE LINE; (3): A LOT WITH A SHORELINE FRONTAGE LESS THAN 100-FEET; (2): A LOT WITH A SHORELINE FRONTAGE 100-FEET OR MORE; (5): 30-FOOT POINT ON THE



QUARTER DISTANCE LINE; (5: 25% OF THE TAKELINE AREA; (7): QUARTER DISTANCE LINE.

FIGURE 35 EXAMPLES OF VISUAL MEASUREMENTS FOR VIEW CORRIDORS AND STRUCTURE PLACEMENT



(1): QUARTER DISTANCE LINE; (2): BUILDABLE AREA; (3): 30-FEET; (4): A LOT WITH A SHORELINE FRONTAGE LINE 100-FEET OR MORE; (5): A LOT WITH A SHORELINE FRONTAGE LINE LESS THAN 100-FEET; (5): LEASE AREA'S PROJECTED SIDE YARD; (7): STRUCTURE BUILT IN THE 438.0 ELEVATION ZONE; (3): LEASE AREA'S SIDE YARD; (2): 40-FOOT BUILDING LINE; (1): REAR PROPERTY LINE/TAKELINE ; (1): EXISTING BOATHOUSE; (2): BOATHOUSE LOCATION APPROVED ADMINISTRATIVELY BECAUSE OF DRAINAGE EASEMENT AND CLUSTERED WITH AN EXISTING BOATHOUSE; (2): DRAINAGE EASEMENT; (2): BOATHOUSE AND STRUCTURE IN THE 435.5 ELEVATION ZONE GENERALLY CENTERED IN THE LEASE AREA BEHIND THE PRIMARY STRUCTURE.

- (F) <u>General Requirements</u>. The following general requirements shall apply for all property in the takeline area.
 - <u>Number of Permitted Structures</u>. The following is the maximum number of structures that shall be permitted in each elevation zone (<u>NOTE</u>: in this case a structure is defined as any of the permitted uses specified in <u>Subsection (JK)</u>, <u>Specifications for</u> <u>Permitted Land Uses that exceeds six [6] feet in height</u>):
 - (a) <u>438.0 Elevation Zone</u>: Two (2) structures shall be permitted in the 438.0 Elevation Zone.
 - (b) <u>435.5 Elevation Zone</u>. One (1) structure shall be permitted in the 435.5 Elevation Zone.
 - (2) <u>General Location of Permitted Structures</u>. The following requirements relate to where structures should be generally located in each elevation zone (<u>NOTE</u>: in this case a structure is defined as any of the permitted uses specified in <u>Subsection</u> (<u>JK</u>), <u>Specifications for Permitted Land Uses</u> that exceeds six [6] feet in height):

- (a) <u>438.0 Elevation Zone</u>: Structures in the 438.0 Elevation Zone should be located outside of the view clear zones unless specifically permitted to be in the view clear zone by <u>Subsection (JK)</u>, <u>Specifications for Permitted Land</u> <u>Uses</u>.
- (b) <u>435.5 Elevation Zone</u>: Structures in the 435.5 Elevation Zone should be generally centered in the lease area -equal distance from both leased side yard boundary lines -- behind the primary structure on the leasing property and outside of the view clear zones unless specifically permitted to be in the view clear zone by <u>Subsection (JK)</u>, <u>Specifications for Permitted Land Uses</u>.
- (c) <u>425.5 Elevation Zone</u>: Structures located in the 425.5 Elevation Zone should be generally centered along the shoreline -- equal distance from both the leased side yard boundary lines -- behind the primary structure of the leasing property.
- (d) <u>Administrative Exception for the 435.5 & 425.5 Elevation</u> <u>Zone</u>. In cases where it is [1] not feasible to construct a structure in the center of the lease area or along the shoreline, [2] will increase the view corridor or benefit the surrounding properties by not centering a structure in the lease area, or [3] where centering the structure will create an undue hardship to the property owner leasing the lease area, the Director of Planning and Zoning or his/her designee may approve an administrative exception to allow an alternate location that is not generally centered in the lease area as long as the location for the proposed structure is outside of the view clear zone. In approving these requests, the Director of Planning and Zoning or his/her designee shall consider the impact of the proposed structure on the adjacent property owners.
- (3) <u>Building Materials</u>. The permitted building materials shall be as stipulated in <u>Subsection (JK)</u>, <u>Specifications for Permitted Land</u> <u>Uses</u>, and as permitted by the City Council through a Specific Use Permit (SUP); however, the use of canvas, cloth, or like materials shall be prohibited within the takeline area. In addition, loose ground materials (*e.g. sand, fill, pea gravel*) that could be used for trails, paths, play areas, active sports activities, or as exposed landscape bedding material are prohibited.
- (4) <u>Trees</u>. In order to plant or remove a tree in the takeline area, a <u>Treescape Plan</u> showing the exact location, size (*i.e. trunk* diameter and height), and common name of the tree to be planted or removed will be required to be submitted to the Parks and Recreation Department. A permit to plant or remove a tree may be approved administratively by the Director of Parks and Recreation or his/her designee, or forwarded to the Parks and Recreation Board for approval. In reviewing a request to plant or remove a tree, the following criteria shall apply:
 - (a) <u>Planting Trees</u>. Trees are permitted to be planted within the 438.0 Elevation Zone pending they are [1] not a variety specifically listed in the prohibited tree list contained in <u>Section 03</u>, <u>Tree Planting Guidelines and</u> <u>Requirements</u>, of Appendix C, <u>Landscaping Guidelines</u>

and Requirements, and [2] they are not located within the view clear zone outlined Subsection (E), Visual Measurements. The Director of Parks and Recreation or his/her designee may grant an exception to allow a tree to be planted in the view clear zone where it is determined that the tree will not decrease the visibility of the lake or shoreline for the adjacent properties. In making this determination, the Director of Parks and Recreation shall consider the size of the proposed tree at maturity.

- (b) <u>Removing Trees</u>. Trees are permitted to be removed only if they are determined to be damaged or diseased, or if they create a hazardous or dangerous condition that could endanger the public health, safety or welfare of the general public.
- (5) <u>Temporary Structures on Lease Property in the Takeline Area.</u> Temporary structures (e.g. portable residential barbecue grills and ranges, trampolines, etc.) are permitted to be brought out into the takeline area providing that they are not allowed to remain in any part of the takeline area for more than 72 consecutive hours unless completely enclosed within a fenced area constructed in accordance with <u>Subsection 06.15(JK)(6)</u>. For temporary structures on unleased property in the takeline area see <u>Article III</u>, <u>Offenses Regarding the Use of the Lake</u> <u>Ray Hubbard Takeline</u>, of Chapter 22, <u>Miscellaneous Offenses</u> of the Municipal Code of Ordinances.
- (G) Residential Sublease Agreement. A Residential Sublease Agreement is an agreement between a property owner and the City of Rockwall that grants the property owner certain rights to the exclusive use of the takeline area. A Residential Sublease Agreement shall be required to build certain structures within the takeline area. The area to be leased by a single-family property owner shall be directly contiguous to the boundaries of the property and are only permitted in the areas depicted in GREEN on Figure 32, Lake Ray Hubbard Takeline (TL OV) District Map. It shall be a violation of the zoning code to build or maintain a structure in the takeline area without a valid Residential Sublease Agreement. An owner in violation of this section shall be subject to the requirements of Section 01, Penalties, of Article 12, Enforcement, of the Unified Development Code (UDC). The following shall be the costs associated with a Residential Sublease Agreement:

Lease	Fees
New Lease (i.e. New Never Leased by Current Owner) ²	\$200.00
Annual Renewal of a Lease	\$100.00
Change of Ownership of a Valid Lease	\$50.00
Reinstatement of an Expired Lease (<i>i.e. Same Property Owner</i>) ³	\$500.00

NOTES:

- To be subject to these new fees, a lease entered into after <u>January 1,</u> <u>2021</u> will be required (*i.e. the effective date of the amendment adopting these fees*).
- ²: A lease is considered to be new under the following circumstances: [1] the property has never had a valid lease agreement, or [2] the property had a valid lease under different ownership but that lease agreement expired prior to the current owner taking possession of the property.

- CITY OF ROCKWALL | UNIFIED DEVELOPMENT CODE
- *3*: A lease is considered to be a reinstatement when it lapses or expires under the current ownership, and then the same owner requests a new lease.
- (H) Homeowner's Association (HOA) Sublease Agreement. A Homeowner's Association (HOA) Sublease Agreement is an agreement between a Homeowner's Association (HOA) and the City of Rockwall that grants the HOA certain rights to the exclusive use of the takeline area for their members. The area to be leased by the Homeowner's Association (HOA) shall be directly contiguous to the boundaries of the HOA and are only permitted in the areas depicted in ORANGE on Figure 32, Lake Ray Hubbard Takeline [TL OV] District Map. It shall be a violation of the zoning code to build or maintain a structure in the takeline area without a valid Homeowner's Association (HOA) Sublease Agreement. Homeowner's Association (HOA) in violation of this section shall be subject to the requirements of Section 01, Penalties, of Article 12, Enforcement, of the Unified Development Code (UDC). The requirements for a Homeowner's Association (HOA) Sublease Agreement are as follows:
 - (1) Site Plan. Prior to the execution of a Homeowner's Association (HOA) Sublease Agreement, the Homeowner's Association (HOA) shall submit a Site Plan to the Director of Planning and Zoning in accordance with the procedures outlined in Subsection 01.02, Submission of an Application, of Article 11, Development Applications and Review Procedures, of the Unified Development Code (UDC). The Site Plan shall show all of the Activity Areas [see Subsection (H)(2) below], the proposed improvements for these areas, the required seawalls, fixed piers and/or dock decks, private walkways, and any landscaping for the leased area. The Planning and Zoning Commission shall review the Site Plan in accordance with the procedures contained in Section 03, Site Plans, of Article 11, Development Applications and Review Procedures, of the Unified Development Code (UDC). Upon approval of a Site Plan, the approved Site Plan shall be incorporated into the Homeowner's Association (HOA) Sublease Agreement. Should the Homeowner's Association (HOA) choose to amend the Site Plan, the Site Plan shall be amended in accordance with the procedures of Subsection 03.06, Amended Site Plan, of Article 11, Development Applications and Review Procedures, of the Unified Development Code (UDC). Upon approval of an amendment to the Site Plan, a new Homeowner's Association (HOA) Sublease Agreement shall be drafted containing the Amended Site Plan and superseding the original Homeowner's Association (HOA) Sublease Agreement.
 - (2) <u>Activity Areas.</u> In lieu of the requirements of <u>Subsections</u> (F)(1), <u>Number of Permitted Structures</u>, and (F)(2), <u>General</u> <u>Location of Permitted Structures</u>, -- and as part of the required <u>Site Plan outlined in Subsection (H)(1)</u> above -- the Homeowner's Association (HOA) shall identify Activity Areas where improvements can/will be made within the leased area. Improvements outside of the Activity Areas -- with the exception of landscaping and private walkways -- shall be prohibited for the purpose of preserving the view corridors of the existing residential properties. The Activity Areas shall generally adhere to the following requirements:

- (a) <u>Size</u>. Activity Areas should not be larger than 50-feet by 50-feet, unless otherwise approved by the Planning and Zoning Commission. In reviewing the Activity Areas, the Planning and Zoning Commission shall consider how the proposed size affects the view corridors of the adjacent residential properties.
- (b) <u>Location</u>. Activity Areas shall be spaced so that they are a minimum of 200-feet apart, and be setback a minimum of 25-feet from the rear or side yard property line of any residential property. In addition, the Activity Areas shall be located in a manner that will create the least amount of impact to the adjacent property owners and their view corridors.
- (c) <u>Seawalls</u>. Prior to the construction of an Activity Area, a seawall, conforming to <u>Subsection (K)</u>, <u>Specifications for</u> <u>Permitted Land Uses</u>, and extending 100-feet on either side of the Activity Area, shall be required to be constructed.
- (3) <u>Fixed Piers and Dock Decks</u>. Fixed piers and dock decks, conforming to <u>Subsection (K)</u>, <u>Specifications for Permitted Land Uses</u> and spaced a minimum of 200-feet apart, are permitted along the leased area; however, a seawall, conforming to <u>Subsection (K)</u>, <u>Specifications for Permitted Land Uses</u> and extending 100-feet on either side of the fixed pier or dock deck, shall be required with the proposed improvements.
- (4) <u>Prohibited Land Uses</u>. Boathouses, as defined in <u>Subsection</u> (K), <u>Specifications for Permitted Land Uses</u>, shall be prohibited in the leased area associated with any <u>Homeowner's</u> Association (HOA) Sublease Agreement; however, in the event a boathouse existed in the leased area prior to the execution of the <u>Homeowner's</u> Association (HOA) Sublease Agreement, the HOA shall assume responsibility for the existing improvement in accordance with Subsection (H)(5) below.
- (5) <u>Existing Improvements</u>. As part of the Homeowner's Association (HOA) Sublease Agreement, the HOA shall be required to assume responsibility for any existing improvements and the maintenance of these improvements in the leased area.
- (6) <u>Fees</u>. The following shall be the costs associated with a *Homeowner's Association (HOA) Sublease Agreement:*

Lease	Fees
New Lease (i.e. New Never Leased by HOA) ¹	\$200.00
Annual Renewal of a Lease	\$100.00
Reinstatement of an Expired Lease (<i>i.e. Same HOA</i>) ²	\$500.00

NOTES:

- A lease is considered to be new if the property has never had a valid lease agreement or if a site plan has been amended in accordance with the procedures of Subsection (H)(1).
- ²: A lease is considered to be a reinstatement when it lapses or expires, and then the Homeowner's Association (HOA) requests a new lease.
- (H)(I) <u>Permitted Uses</u>. All of the uses permitted within the Lake Ray Hubbard Takline Overlay (TL OV) District shall adhere to all other


CITY OF ROCKWALL | UNIFIED DEVELOPMENT CODE

applicable codes and **the** permitting requirements of the City of Rockwall. For a list of permitted land uses see <u>Subsection (JL)</u>, <u>Specifications for Permitted Land Uses</u>, or <u>Subsection 07.05</u>, <u>Lake</u> <u>Ray Hubbard Takeline Overlay (TL OV) District Development</u> <u>Standards</u>.

- (I)(J) Specific Use Permits (SUPs). A Specific Use Permit (SUP) may be requested for: [7] any use that is not listed in Subsection (JK), Specifications for Permitted Land Uses or [2] any structure that does not adhere to the requirements stipulated for that use or structure as required by Subsection (JK), Specifications for Permitted Land Uses; however, a request for a Specific Use Permit (SUP) cannot be requested if a dimensional, material, size, or location standard stipulated in Subsection (JK), Specifications for Permitted Land Uses, or Subsection (F), General Requirements, is expressly prohibited. In addition, no requests can be made that violate the view corridor requirements stipulated in Subsection (E), Visual Measurements. A Specific Use Permit (SUP) may be requested for water related land uses that are not specifically addressed in Subsection (JK), Specifications for Permitted Land Uses, (e.g. jet ski lift) pending the applicant provides a letter of consent from the City of Dallas prior to making the application. In considering a Specific Use Permit (SUP) request, the City Council shall consider how the proposed request [1] impacts adjacent properties, and [2] adheres to the intent of the Lake Ray Hubbard Takeline Overlay (TL OV) District.
- (J)(K) <u>Specifications for Permitted Land Uses</u>. See <u>Subsection 07.05</u>, <u>Lake Ray Hubbard Takeline Overlay (TL OV) District Development</u> <u>Standards</u>, for a summary of the development standards for each of the following conditional uses.
 - (1) <u>Barbecue Pit</u>.
 - (a) <u>Definition</u>. A <u>barbecue pit</u> is a permanent fireplace structure over which meat, poultry and other foods are roasted (for <u>Fire Pit</u> see <u>Subsection 06.15(JK)(9)</u>).
 - (b) <u>Prerequisites</u>. A barbecue pit may only be constructed on a property that has a valid *Residential Sublease* Agreement from the City of Rockwall.
 - (c) <u>Elevation Zone</u>. A barbecue pit shall be allowed in the following zones:
 - (1) 438.0: Permitted.
 - (2) 435.5: Not Permitted.
 - (3) <u>425.5</u>: Not Permitted.
 - (d) <u>Conditional Use Standards</u>. A barbecue pit can only be fueled by charcoal and wood products, and shall not be fueled by any permanently buried gas products (*i.e. natural gas or propane*).
 - (e) Construction Standards.
 - <u>Building Materials</u>. A barbecue pit must be constructed utilizing a combination of natural stone, brick, concrete, and/or iron grating.
 - (2) <u>Height</u>. A barbecue pit shall not exceed a maximum of six (6) feet in height.
 - (3) <u>Size</u>. A barbecue pit shall not be smaller than a minimum size of three (3) feet in length by three (3)

feet in width; however, a *barbecue pit* should not exceed a maximum size of eight (8) feet in length by three (3) feet in width.

- (f) <u>Setback Requirements</u>. A barbecue pit must adhere to the following setbacks:
 - (1) <u>Takeline Setback</u>: 0-Feet
 - (2) Leased Side Yard Setback: 6-Feet
- (g) Additional Requirements.
 - (1) <u>Earth Work</u>. Earth work required for the construction of a barbecue pit must comply with the erosion control standards set forth in the Interlocal Lease Agreement.
 - <u>Compliance with Applicable Codes</u>. A barbecue pit must comply with all other applicable City of Rockwall codes.
- (h) Visual Representation.



(2): A MINIMUM AND MAXIMUM OF THREE (3) FEET IN LENGTH; (2): A MINIMUM OF THREE (3) FEET AND A MAXIMUM OF EIGHT (8) FEET IN WIDTH; (3): A MAXIMUM OF SIX (6) FEET;

- (2) Boathouse.
 - (a) <u>Definition</u>. A <u>boathouse</u> is a roofed structure affixed to the end of an adjoining *fixed pier*, with a main waterside opening, containing an operating boatlift, and which is built to house and protect a watercraft and boat related equipment.
 - (b) <u>Prerequisites</u>. A boathouse may only be constructed on a property that has a valid Residential Sublease Agreement from the City of Rockwall, has constructed a seawall along the entire length of the shoreline within the leased area, and has constructed a fixed pier.
 - (c) <u>Conditional Use Standards</u>. Boathouses are used for storing boats that have a fuel efficiency rating greater than 95%; however, boathouses may also be used to store

sailboats. *Boathouses* will not be used for storing any other type of items except boats and boat-related equipment. In addition, *Boathouses* shall not be used as a habitable dwelling structure, or shelter for domestic or wild animals. All *boathouses* shall be designed to discourage swimming, be durable, and have a base foundation construction of approved piling piers placed to a depth decided by a structural engineer; however, a *boathouse* shall not be designed to prevent public access to an area of water. Accessories placed on the flat surface of a *boathouse* or catwalk must be placed in an orderly manner that allows for the safe movement of people.

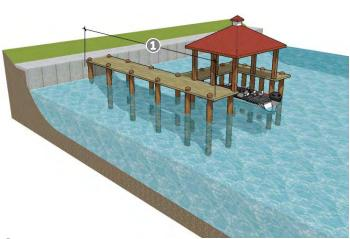
- (d) <u>Elevation Zone</u>. A boathouse shall be allowed in the following zones:
 - (1) <u>438.0</u>: Not Permitted.
 - (2) <u>435.5</u>: Not Permitted.
 - (3) <u>425.5</u>: Permitted.
- (e) Construction Standards.
 - (1) *Building Materials*. All *boathouse* constructed below the 437.0-foot mean sea level contour shall use only pilings and materials approved by the City of Rockwall and the City of Dallas. Boathouses shall be constructed utilizing composite materials (e.g. wood composite or synthetic wood where natural timber fibers are mixed with high-tech plastic materials) -- products equivalent to Trex brand are preferred -- for decking, galvanized metal/iron/steel or aluminum (with a minimum color rating of AAMA 2604) for the support posts, all aforementioned materials and cedar or iron wood for the roof beams, and standing seam metal for the roof with a prefinished color. Support posts may be wrapped in composite material. Water repellant sealants shall not be used to treat any cedar or ironwood used for roof beams. All fasteners binding materials together must be made out of stainless steel.
 - (2) <u>Height</u>. A boathouse shall be a minimum of 16-feet and a maximum of 21-feet in height as measured from the top of the fixed pier's catwalk to the vertex of the *boathouse's* cupola; however, in no case should a *boathouse* exceed one (1) story in height.
 - (3) <u>Size</u>. The footprint of the exterior sides of a *boathouse* will measure a minimum of eight (8) feet in width by 30-feet in length and a maximum of 12-feet in width and 30-feet in length. *Boathouses* shall not extend more that 40-linear feet into the water as measured from the normal pool elevation of the shoreline (*i.e.* 435.5).
 - (4) <u>Roof.</u> A boathouse will have a hip roof with either: [1] one (1) cupola with a hip roof centered at the top of the main hip roof, or [2] two (2) cupolas each with hip roofs at either end of the top of the main hip roof. Cupolas will be designed to allow updraft air and winds to vent outward, and shall measure three (3)

feet by four (4) feet. All *boathouse* roofs shall be built with a minimum of a 2:1 roof pitch and will not have an overhang greater than 18-inches. *Boathouses* shall not incorporate a deck or platform.

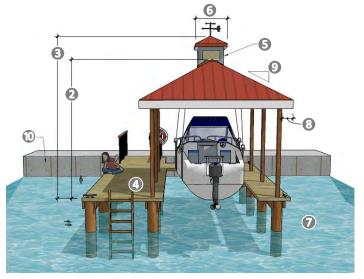
- (5) <u>Lighting</u>. Interior lighting for a *boathouse* will be directed downward from the ceiling of the structure and at the stored watercraft. Exterior lighting for a *boathouse* will be directed downwards toward the fixed pier with light fixtures incorporated either into the roof's overhang or the structure's columns. Lighting shall not hinder an adjacent property owner's lake views, negatively impact surrounding residents with unwanted brightness or glare, or interfere with the safety of the traveling public.
- (6) <u>Additional Construction Standards</u>.
 - (a) <u>Deck Ladder</u>. A deck ladder is permitted to be constructed inside a *boathouse*.
 - (b) <u>Storage Unit</u>. A boathouse can incorporate one (1) storage unit measuring 72-inches in length by 20-inches in depth by 20-inches in height. Storage units shall be placed on the outer dockside, and shall only be used for storing boat-related equipment. The storage of fossil fuels and/or hazardous materials is prohibited.
 - (c) <u>Boat or Watercraft Lift(s)</u>. A boathouse must incorporate either one (1) regular boat lift or two (2) personal watercraft boat lifts. All boat or watercraft lifts must be able to hoist a watercraft above the 438.0-foot mean sea level contour, and be maintained in good operating condition. All watercrafts must be stored under the roof of the *boathouse*.
 - (d) <u>Pilings</u>. The approved pilings used to support a boathouse must be built up to at least 17-inches above the normal pool elevation of 435.5-feet mean sea level. Vertical rub rails are required on all concrete piers and pilings.
 - (e) <u>Catwalks</u>. The flat floor surface or catwalk for all structures must be no more and no less than 18-inches above the normal pool elevation of 435.5-feet mean sea level.
 - (f) <u>Safety Reflectors</u>. All structures shall be designed with safety reflectors to be clearly visible on three (3) sides on the main waterside of the end of the structure. Safety reflectors are required on either side of the main waterside end and the two (2) sides at a minimum increment of ten (10) feet starting at the structure's main waterside end and working back to the shoreline. Safety reflectors will be white, blue, or red and no less than three (3) inches in diameter or square in size, kept clean, firmly attached to the structure, and maintained in good condition.

- (7) <u>Location</u>. All boathouses are required to be located in the water of the Lake. View corridor restrictions do not apply to boathouses; however, a boathouse should generally be located in line with the primary structure on the leasing property (*i.e. generally* centered on the lot). Boathouses shall not be designed to prevent or restrict public access to any portion of water within the Lake.
- (f) <u>Setback Requirements</u>. A boathouse must adhere to the following setbacks:
 - (1) <u>Takeline Setback</u>: 0-feet
 - (2) Leased Side Yard Setback: 10-feet
 - (3) Maximum Distance from Seawall: 40-feet
- (g) Additional Requirements.
 - (1) *Dredging*. Dredging of the lake area is allowed for the berthing of a motorized boat into a boathouse provided that the dredging does not exacerbate shoreline erosion, lake siltation, water quality degradation, wetlands instability, or the integrity of any built structure, and the dredged channel is maintained for boating maneuverability to a depth of 425.0-feet mean sea level and a width area allowable for safe boating maneuverability. Property authorization to dredge must be obtained from the City of Rockwall, City of Dallas, US Army Corps of Engineers, and the Texas Parks and Wildlife Department. Disposal of dredging materials must be handled by a licensed establishment, properly treated and disposed of at an offsite location or disposed onsite only as part of land reclamation working under the City of Dallas guidelines and supervision.
 - (2) <u>Compliance with Applicable Codes</u>. A boathouse must comply with all other applicable City of Rockwall codes.
 - (3) <u>Address</u>. All boathouses shall have a residential street address sign with six (6) inch black letters on a white background displayed outwards towards the main body of the Lake to be recognizable for waterside public safety and emergency personnel.
 - (4) <u>Easement Protection</u>. No boathouse shall encroach into an existing or identified future easement, rightof-way, access road, or path.
- (h) Visual Representation.

Continued on Next Page ...



1: 40-FOOT MAXIMUM



(2): 40-FOOT MAXIMUM; (2): 13-FOOT MINIMUM TO 18-FOOT MAXIMUM; (2): 16-FOOT MINIMUM TO 21-FOOT MAXIMUM; (2): CATWALK (UNDERSTRUCTURE TO BE ABOVE THE 437.0-FOOT ELEVATION); (3): CUPOLA; (3): THREE (3) FEET BY FOUR (4) FEET; (2): 435.5-FOOT NORMAL POOL ELEVATION; (3): 1.5-FOOT MAXIMUM OVERHANG; (5): 2:1 ROOF PITCH (HIP ROOF ONLY); (1): SEAWALL

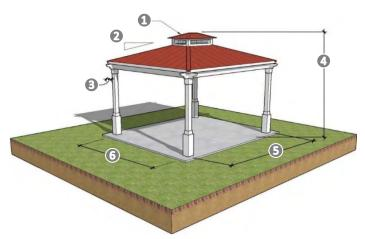
- (3) <u>Covered Patio</u>.
 - (a) <u>Definition</u>. A <u>covered patio</u> is a standalone structure that provides shade and/or rain coverage for a patio or deck. Covered patios have a solid roof.
 - (b) <u>Prerequisites</u>. A covered patio may only be constructed on a property that has a valid *Residential Sublease* Agreement from the City of Rockwall and -- when constructing in the 435.5 Elevation Zone -- that has constructed a seawall along the entire length of the shoreline within the leased area.
 - (c) <u>Elevation Zone</u>. A covered patio shall be allowed in the following zones:
 - (1) <u>438.0</u>: Permitted.
 - (2) <u>435.5</u>: Permitted (*if a Seawall has been constructed*).
 - (3) <u>425.5</u>: Not Permitted.

CITY OF ROCKWALL | UNIFIED DEVELOPMENT CODE

- (d) <u>Conditional Use Standards</u>. A covered patio shall not be used as a habitable dwelling structure, storage facility, or shelter for domestic or wild animals.
- (e) Construction Standards.
 - (1) <u>Building Materials</u>. A covered patio must be constructed utilizing cedar, redwood, ironwood, composite materials (e.g. wood composite or synthetic wood where natural timber fibers are mixed with a high-tech plastic material), or metal. The roof of the structure should generally match the color of the roof on the primary structure, and be constructed using clay tiles, standing seam metal, slate shingles, concrete shingles, or ceramic shingles. Canvas, cloth, or mesh attachments to the structure shall be prohibited.
 - (2) <u>Height</u>. A covered patio shall not exceed a maximum height of 15-feet or one (1) story, and the roof shall not be used as a deck or lookout. The height shall be measured from grade to the mid-point of the pitched roof.
 - (3) <u>Size</u>. A covered patio shall not exceed a maximum size of 12-feet by 20-feet or 240 SF.
 - (4) <u>Roof.</u> A covered patio will have a hip or gable roof with either: [1] one (1) cupola with a hip roof centered at the top of the main hip roof, or [2] a clerestory built into the center of the main hip roof. Cupolas and clerestories will be designed to allow updraft air and winds to vent outward, and shall be proportional to the main roof. All covered patios should be built with a minimum of a 4:1 roof pitch. The roof shall not have an overhang greater than 18-inches.
 - (5) <u>Location</u>. A covered patio located within the 435.5 Elevation Zone shall generally be located in line with the primary structure on the leasing property. Covered patios shall not be placed in the view clear zone of a neighbor's view corridor.
- (f) <u>Setback Requirements</u>. A covered patio must adhere to the following setbacks:
 - (1) <u>Takeline Setback</u>: 6-Feet (from the Concrete Cap of the Seawall)
 - (2) Leased Side Yard Setback: 20-Feet
- (g) Additional Requirements.
 - (1) <u>Earth Work</u>. Earth work required for the construction of a covered patio must comply with the erosion control standards set forth in the Interlocal Lease Agreement.
 - <u>Compliance with Applicable Codes</u>. A covered patio must comply with all other applicable City of Rockwall codes.
 - (3) <u>Emergency Response</u>. The covered patio shall not be located in an area where it would block public safety personnel and their vehicles from accessing

or responding to emergencies or clearing the shoreline.

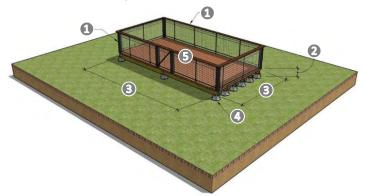
(h) Visual Representation.



(1): CUPOLA OR CLERESTORY; (2): 4:1 MINIMUM ROOF PITCH; (3): 18-INCHES MAXIMUM OVERHANG; (3): 15-FEET MAXIMUM HEIGHT; (5): 20-FEET MAXIMUM; (6): 12-FEET MAXIMUM;

- (4) <u>Deck</u>.
 - (a) <u>Definition</u>. A <u>deck</u> is a roofless structure anchored to the ground that consists of planks running in a horizontal pattern and creating a flat surface area.
 - (b) <u>Prerequisites</u>. A deck may only be constructed on a property that has a valid Residential Sublease Agreement from the City of Rockwall and -- when constructing in the 435.5 Elevation Zone -- that has constructed a seawall along the entire length of the shoreline within the leased area.
 - (c) <u>*Elevation Zone.*</u> A *deck* shall be allowed in the following zones:
 - (1) <u>438.0</u>: Permitted.
 - (2) <u>435.5</u>: Permitted (*if a Seawall has been constructed*).
 - (3) <u>425.5</u>: Not Permitted (see Dock Deck in <u>Subsection</u> 06.15(<u>JK</u>)(5)).
 - (d) <u>Conditional Use Standards</u>. A deck shall not incorporate walls or other none transparent structures to function as handrails or counter space.
 - (e) Construction Standards.
 - <u>Building Materials</u>. A deck must be constructed of composite materials (e.g. wood composite or synthetic wood where natural timber fibers are mixed with a high-tech plastic material). Handrails incorporated into a deck in the 438.0 Elevation Zone shall be made of wrought iron or decorative metal. Handrails are <u>not</u> permitted in the 435.5 Elevation Zone.
 - (2) <u>Height</u>. A deck shall not exceed a maximum height of 24-inches above grade.
 - (3) <u>Size</u>. A deck shall not exceed a maximum area of 1,000 SF.

- (4) <u>Location</u>. A deck located within the 435.5 Elevation Zone shall generally be located in line with the primary structure on the leasing property. Decks shall not be placed in the view clear zone of a neighbor's view corridor.
- (5) *Foundation*. A *deck* shall be anchored into the ground using concrete posts and footings as a foundation appropriate for the load and size of the proposed *deck*.
- (f) <u>Setback Requirements</u>. A deck must adhere to the following setbacks:
 - (1) Takeline Setback: 0-Feet
 - (2) Leased Side Yard Setback: 20-Feet
- (g) Additional Requirements.
 - (1) <u>Earth Work</u>. Earth work required for the construction of a *deck* must comply with the erosion control standards set forth in the *Interlocal Lease* Agreement.
 - (2) <u>Compliance with Applicable Codes</u>. A deck must comply with all other applicable City of Rockwall codes.
 - (3) <u>Emergency Response</u>. The deck shall not be located in an area where it would block public safety personnel and their vehicles from accessing or responding to emergencies or clearing the shoreline.
- (h) Visual Representation.



(2): WROUGHT IRON OR DECORATIVE METAL; (2): MAXIMUM OF 24-INCHES OR TWO (2) FEET ABOVE GRADE; (3): (L) X (W) SHALL NOT BE GREATER THAN 1,000 SF; (4): CONCRETE POSTS AND FOOTINGS FOR FOUNDATION; (5): COMPOSITE DECKING MATERIALS.

- (5) <u>Dock Deck</u>.
 - (a) <u>Definition</u>. A <u>dock deck</u> is a flat floor surface area built over the water adjoining the end of a *fixed pier*.
 - (b) <u>Prerequisites</u>. A dock deck may only be constructed on a property that has a valid Residential Sublease Agreement from the City of Rockwall, has constructed a seawall along the entire length of the shoreline within the leased area, and has constructed fixed pier.
 - (c) <u>Elevation Zone</u>. A dock deck shall be allowed in the following zones:

- (1) <u>438.0</u>: Not Permitted.
- (2) <u>435.5</u>: Not Permitted.
- (3) <u>425.5</u>: Permitted.
- (d) <u>Conditional Use Standards</u>. Items that can be securely attached to the edge of a *dock deck* include the following: [1] a personal watercraft swing lift, [2] benches, [3] dock deck lighting that is either embedded in or on a pole, [4] locker box, and/or [5] power source station. A table may also be placed on the edge or in the center of a *dock deck*. A watercraft is only allowed to moor at any portion of a dock deck for no more that 156-consecutive hours during any given week. All dock decks shall be designed to discourage swimming, be durable, and have a base foundation construction of approved piling piers placed to a depth decided by a structural engineer; however, a dock *deck* shall not be designed to prevent public access to an area of water. Dock decks shall also be designed to be clearly visible during all seasons of the year and fluctuations in pool elevation of the Lake. Accessories placed on the flat surface of a *dock deck* or catwalk must be placed in an orderly manner that allows for the safe movement of people.
- (e) Construction Standards.
 - (1) Building Materials. The catwalk and/or dock deck and any benches built on these structures shall utilize only composite materials (e.g. wood composite or synthetic wood where natural timber fibers are mixed with a high-tech plastic material). Any railings built on a dock deck shall be constructed of composite materials (e.g. wood composite or synthetic wood where natural timber fibers are mixed with a high-tech plastic material) or steel tubing railings. Dock decks above 437.0 feet mean sea level are required to be constructed of metal pilings, concrete pilings, or plastic PVC pilings. Dock decks constructed below 437.0 feet mean sea level must use only pilings and materials approved by the City of Dallas as specified in the City of Dallas' Construction Permit Application Lake Structures Lake Ray Hubbard. All pilings shall be engineered and approved to handle the pressures, stresses, and loads applicable to lakefront conditions. The exterior color of all *dock decks* shall be a neutral or earth tone color and be subject to approval by the Planning and Zoning Department at the time of building permit. All fasteners binding materials together must be made of stainless steel. Water repellant sealants shall not be used.
 - (2) <u>Height</u>. No pole structures incorporated into a *dock deck* shall be higher than eight (8) feet above the flat floor surface with no more than four (4) pole structures allowed.
 - (3) <u>Size</u>. The footprint of the exterior sides of a *dock deck* adjoining a fixed pier shall be a minimum of eight (8) feet by ten (10) feet (*i.e.* 80 SF) and a maximum of 12-feet by 30-feet (*i.e.* 360 SF). Dock

decks shall not extend more that 40-linear feet into the water as measured from the normal pool elevation of the shoreline (*i.e.* 435.5).

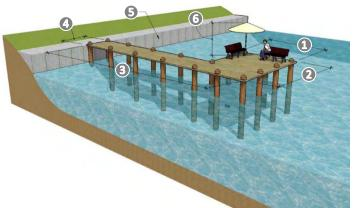
- (4) <u>Lighting</u>. Lighting shall not hinder an adjacent property owner's lake views, negatively impact surrounding residents with unwanted brightness or glare, or interfere with the safety of the traveling public. Safety lighting may be placed onto the interior edges of the flat floor surface of a *dock deck* at ten (10) foot increments, with the cover housing the lighting source no higher than six (6) inches. Two (2) light post structures with a maximum height of eight (8) feet can be placed along the periphery of a *dock deck*.
- (5) Additional Construction Standards.
 - (a) <u>Pilings</u>. The approved pilings used to support a boathouse must be built up to at least 17-inches above the normal pool elevation of 435.5-feet mean sea level. Vertical rub rails are required on all concrete piers and pilings.
 - (b) <u>Catwalks</u>. The flat floor surface or catwalk for all structures must be no more and no less than 18-inches above the normal pool elevation of 435.5-feet mean sea level.
 - (c) <u>Safety Reflectors</u>. All structures shall be designed with safety reflectors to be clearly visible on three (3) sides on the main waterside of the end of the structure. Safety reflectors are required on either side of the main waterside end and the two (2) sides at a minimum increment of ten (10) feet starting at the structure's main waterside end and working back to the shoreline. Safety reflectors will be white, blue, or red and no less than three (3) inches in diameter or square in size, kept clean, firmly attached to the structure, and maintained in good condition.
- (6) <u>Location</u>. View corridor restrictions do not apply to dock decks. Dock decks shall not be allowed on land.
- (f) <u>Setback Requirements</u>. A dock deck must adhere to the following setbacks:
 - (1) Takeline Setback: 0-feet
 - (2) Leased Side Yard Setback: 10-feet
 - (3) Maximum Distance from Seawall: 40-feet
- (g) Additional Requirements.
 - (1) <u>Dredging</u>. Dredging of the lake area is allowed for the berthing of a motorized boat into a *dock deck* provided that the dredging does not exacerbate shoreline erosion, lake siltation, water quality degradation, wetlands instability, or the integrity of any built structure, and the dredged channel is maintained for boating maneuverability to a depth of 425.0-feet mean sea level and a width area



CITY OF ROCKWALL | UNIFIED DEVELOPMENT CODE

allowable for safe boating maneuverability. Property authorization to dredge must be obtained from the City of Rockwall, City of Dallas, US Army Corps of Engineers, and the Texas Parks and Wildlife Department. Disposal of dredging materials must be handled by a licensed establishment, properly treated and disposed of at an offsite location or disposed onsite only as part of land reclamation working under the City of Dallas guidelines and supervision.

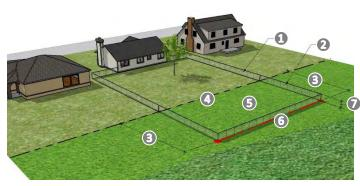
- (2) <u>Compliance with Applicable Codes</u>. A dock deck must comply with all other applicable City of Rockwall codes.
- (3) <u>Address</u>. All dock decks shall have a residential street address sign with six (6) inch black letters on a white background displayed outwards towards the main body of the *Lake* to be recognizable for waterside public safety and emergency personnel.
- (4) <u>Easement Protection</u>. No dock deck shall encroach into an existing or identified future easement, rightof-way, access road, or path.
- (h) Visual Representation.



(1): MINIMUM OF TEN (10) FEET AND A MAXIMUM OF 30-FEET; (2): MINIMUM OF EIGHT (8) FEET AND A MAXIMUM OF 12-FEET; (3): 40-FOOT MAXIMUM; (3): SIX (6) FOOT MAXIMUM; (3): SEAWALL; (5): EIGHT (8) FOOT MAXIMUM;


- (6) <u>Fence</u>.
 - (a) <u>Definition</u>. A <u>fence</u> is a barrier, railing, or other upright structure, enclosing a specific area to mark a boundary or control access.
 - (b) <u>Prerequisites</u>. A fence may only be constructed on a property that has a valid *Residential Sublease Agreement* from the City of Rockwall.
 - (c) <u>*Elevation Zone.*</u> A *fence* shall be allowed in the following zones:
 - (1) <u>438.0</u>: Permitted.
 - (2) <u>435.5</u>: Not Permitted.
 - (3) <u>425.5</u>: Not Permitted.
 - (d) <u>Conditional Use Standards</u>. A fence shall only be allowed to enclose an area beginning at the Takeline corners (*i.e.* the rear property line corners of the property leasing the

take area), extending 45-feet along the lease line, and connecting the two (2) points in a straight line (*see example below*).



(2): EXISTING RESIDENTIAL FENCE ON THE LEASING PROPERTY; (2): WROUGHT IRON OR BLACK TUBLAR STEEL FENCE; (3): MAXIMUM OF 45-FEET ALONG THE LEASE LINE OF THE TAKELINE; (3): REAR PROPERTY LINE/BEGINNING OF THE TAKELINE; (5): 438.0 ELEVATION ZONE; (5): THE STRAIGHT-LINE CONNECTION BETWEEN THE TWO (2), 45-FOOT POINTS; (2): MAXIMUM OF 48-INCHES OR FOUR (4) FEET.


- (e) Construction Standards.
 - (1) <u>Building Materials</u>. A fence shall <u>only</u> be constructed of wrought iron or black tubular steel.
 - (2) <u>Height</u>. A fence shall not exceed a maximum height of 48-inches from grade.
 - (3) <u>Location</u>. A fence shall not be placed in the view clear zone of a neighbor's view corridor.
- (f) <u>Setback Requirements</u>. A fence must adhere to the following setbacks:
 - (1) Takeline Setback: 0-Feet
 - (2) Leased Side Yard Setback: 0-Feet
- (g) Additional Requirements.
 - (1) <u>Earth Work</u>. Earth work required for the construction of a *fence* must comply with the erosion control standards set forth in the *Interlocal Lease Agreement*.
 - (2) <u>Compliance with Applicable Codes</u>. A fence must comply with all other applicable City of Rockwall codes.
- (h) Visual Representation.



- **()**: FOUR (4) FOOT WROUGHT IRON FENCE
- (7) <u>Flagpole</u>.
 - (a) <u>Definition</u>. A <u>flagpole</u> is an upright pole or staff, constructed at a 90-degree angle to the finished grade, which is used to raise a flag.
 - (b) <u>Prerequisites</u>. A flagpole may only be constructed on a property that has a valid Residential Sublease Agreement from the City of Rockwall and -- when constructing in the 435.5 Elevation Zone -- that has constructed a seawall along the entire length of the shoreline within the leased area.
 - (c) <u>Elevation Zone</u>. A flagpole shall be allowed in the following zones:
 - (1) <u>438.0</u>: Permitted.
 - (2) <u>435.5</u>: Permitted (*if a Seawall has been constructed*).
 - (3) <u>425.5</u>: Not Permitted.
 - (d) <u>Conditional Use Standards</u>. A maximum of two (2) flagpoles, with one (1) flag on each pole shall be permitted within a lease area. The United States of America and State of Texas flags measuring a maximum of six (6) feet by four (4) feet will be the only flags permitted to be flown along the takeline. Lighting in association with a flagpole shall be prohibited.
 - (e) <u>Construction Standards</u>.
 - (1) <u>Building Materials</u>. A flagpole shall <u>only</u> be constructed of either stainless steel or aluminum.
 - (2) <u>*Height*</u>. A *flagpole* shall not exceed a maximum height of 20-feet from grade.
 - (3) <u>Size</u>. At the ground base a *flagpole* shall measure a minimum size of five (5) inches and a maximum size of eight (8) inches.
 - (4) <u>Location</u>. A flagpole located within the 435.5 Elevation Zone shall generally be located in line with the primary structure on the leasing property. Flagpoles shall not be placed in the view clear zone of a neighbor's view corridor.
 - (f) <u>Setback Requirements</u>. A flagpole must adhere to the following setbacks:
 - (1) Takeline Setback: 0-Feet
 - (2) Leased Side Yard Setback: 6-Feet
 - (g) Additional Requirements.
 - (1) <u>Earth Work</u>. Earth work required for the construction of a *flagpole* must comply with the erosion control standards set forth in the *Interlocal Lease Agreement*.
 - (2) <u>Compliance with Applicable Codes</u>. A flagpole must comply with all other applicable City of Rockwall codes.
 - (3) <u>Emergency Response</u>. The flagpole shall not be located in an area where it would block public safety

personnel and their vehicles from accessing or responding to emergencies or clearing the shoreline.

(h) Visual Representation.



(2): MAXIMUM OF 20-FEET FROM GRADE; (2): AT THE BASE THE FLAGPOLE CAN BE A MINIMUM OF FIVE (5) INCEHS AND A MAXIMUM OF EIGHT (8) INCHES; (3): MAINTAINED TO BE 90-DEGREES FROM GRADE; (3): FLAGPOLES ARE PERMITTED ONE (1) FLAG A MAXIMUM OF FOUR (4) FEET BY SIX (6) FEET;

- (8) Fixed Pier.
 - (a) <u>Definition</u>. A <u>fixed pier</u> is a structure with a catwalk that extends from the shoreline out into the body of water with the structure being used to moor and land watercraft.
 - (b) <u>Prerequisites</u>. A fixed pier may only be constructed on a property that has a valid *Residential Sublease Agreement* from the City of Rockwall, and has constructed a *seawall* along the entire length of the shoreline within the leased area.
 - (c) <u>Elevation Zone</u>. A fixed pier shall be allowed in the following zones:
 - (1) *438.0*: Not Permitted.
 - (2) <u>435.5</u>: Not Permitted.
 - (3) 425.5: Permitted.
 - (d) <u>Conditional Use Standards</u>. Each eligible property adjacent to the takeline will be permitted one (1) fixed pier with an adjoining dock deck and/or boathouse. Fixed piers can be designed to be in an 'I', 'T', 'L' or 'U' shape (see <u>Subsection 06.15(JK)(8)(h)</u>). Items that can be securely attached to the edge of a dock deck include the following: [1] a personal watercraft swing lift, [2] benches, [3] cleats, [4] dock lighting, [5] locker box, and/or [6] power source station. A watercraft is only allowed to moor at any portion of a fixed pier for no more that 156-consecutive hours during any given week. All fixed pier shall be designed to discourage swimming, be durable, and have a base foundation construction of approved piling piers

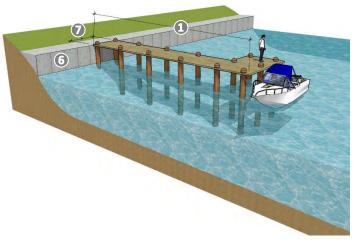
placed to a depth decided by a structural engineer; however, a *fixed pier* shall not be designed to prevent public access to an area of water. *Fixed piers* shall also be designed to be clearly visible during all seasons of the year and fluctuations in pool elevation of the *Lake*. Accessories placed on the flat surface of a catwalk of a *fixed pier* must be placed in an orderly manner that allows for the safe movement of people.

- (e) Construction Standards.
 - (1) Building Materials. The catwalk and any benches built on these structures shall utilize only composite materials (e.g. wood composite or synthetic wood where natural timber fibers are mixed with a hightech plastic material). Any railings built on a fixed pier shall be constructed of composite materials (e.g. wood composite or synthetic wood where natural timber fibers are mixed with a high-tech plastic material) or steel tubing railings. Fixed piers above 437.0 feet mean sea level are required to be constructed of metal pilings, concrete pilings, or plastic PVC pilings. Fixed piers constructed below 437.0 feet mean sea level must use only pilings and materials approved by the City of Dallas as specified in the City of Dallas' Construction Permit Application Lake Structures Lake Ray Hubbard. All pilings shall be engineered and approved to handle the pressures, stresses, and loads applicable to lakefront conditions. The exterior color of all fixed piers shall be a neutral or earth tone color and be subject to approval by the Planning and Zoning Department at the time of building permit. All fasteners binding materials together must be made of stainless steel. Water repellant sealants shall not be used.
 - (2) <u>Height</u>. No pole structures incorporated into a *fixed pier* shall be higher than eight (8) feet above the flat floor surface with no more than two (2) pole structures allowed.
 - (3) <u>Size</u>. The catwalk of a *fixed pier* will be a maximum of six (6) feet in width, as measured at a 90-degree angle to the main *fixed pier's* length, and will not enclose any portion of the water to allow the free movement of water underneath. *Fixed piers* shall not extend more than 40-linear feet into the water as measured from the normal pool elevation of the shoreline (*i.e. 435.5*).
 - (4) <u>Lighting</u>. Lighting shall not hinder an adjacent property owner's lake views, negatively impact surrounding residents with unwanted brightness or glare, or interfere with the safety of the traveling public. Safety lighting may be placed onto the interior edges of the flat floor surface of the catwalk of a *fixed pier* at ten (10) foot increments, with the cover housing the lighting source no higher than six (6) inches. Two (2) light post structures with a

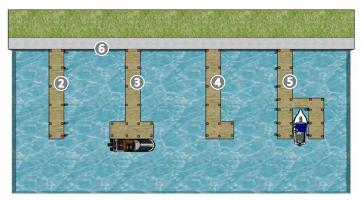
maximum height of eight (8) feet can be placed at the end of a *fixed pier*.

- (5) Additional Construction Standards.
 - (a) <u>Pilings</u>. The approved pilings used to support a boathouse must be built up to at least 17-inches above the normal pool elevation of 435.5-feet mean sea level. Vertical rub rails are required on all concrete piers and pilings.
 - (b) <u>Catwalks</u>. The catwalk of a fixed pier will be allowed within nine (9) feet of the normal pool elevation of 435.5-feet mean sea level. The flat floor surface or catwalk for all structures must be no more and no less than 18-inches above the normal pool elevation of 435.5-feet mean sea level.
 - (c) <u>Safety Reflectors</u>. All structures shall be designed with safety reflectors to be clearly visible on three (3) sides on the main waterside end of the end of the structure. Safety reflectors are required on either side of the main waterside end and the two (2) sides at a minimum increment of ten (10) feet starting at the structure's main waterside end and working back to the shoreline. Safety reflectors will be white, blue, or red and no less than three (3) inches in diameter or square in size, kept clean, firmly attached to the structure, and maintained in good condition.
- (6) *Location*. View corridor restrictions do not apply to *fixed piers*.
- (f) <u>Setback Requirements</u>. A fixed pier must adhere to the following setbacks:
 - (1) Takeline Setback: 0-feet
 - (2) Leased Side Yard Setback: 10-feet
 - (3) Maximum Distance from Seawall: 40-feet
- (g) Additional Requirements.
 - (1) *Dredging*. Dredging of the lake area is allowed for the berthing of a motorized boat into a *fixed pier* provided that the dredging does not exacerbate shoreline erosion, lake siltation, water quality degradation, wetlands instability, or the integrity of any built structure, and the dredged channel is maintained for boating maneuverability to a depth of 425.0-feet mean sea level and a width area allowable for safe boating maneuverability. Property authorization to dredge must be obtained from the City of Rockwall, City of Dallas, US Army Corps of Engineers, and the Texas Parks and Wildlife Department. Disposal of dredging materials must be handled by a licensed establishment, properly treated and disposed of at an offsite location or disposed onsite only as part of land reclamation working under the City of Dallas quidelines and supervision.

- (2) <u>Compliance with Applicable Codes</u>. A fixed pier must comply with all other applicable City of Rockwall codes.
- (3) <u>Address</u>. All fixed pier shall have a residential street address sign with six (6) inch black letters on a white background displayed outwards towards the main body of the *Lake* to be recognizable for waterside public safety and emergency personnel.
- (4) <u>Easement Protection</u>. No fixed pier shall encroach into an existing or identified future easement, rightof-way, access road, or path.
- (h) Visual Representation.

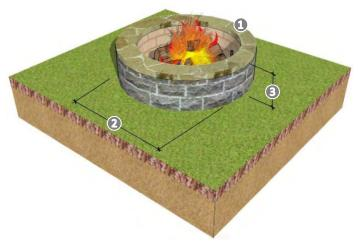


(1): 40-FOOT MAXIMUM; (2): PIER IN AN 'I' SHAPE; (3): PIER IN 'T' SHAPE; (4): PIER IN A 'L' SHAPE; (5): PIER IN A 'L' SHAPE; (5): SEAWALL; (7): SIX (6) FOOT MAXIMUM



- (9) <u>Fire Pit</u>.
 - (a) <u>Definition</u>. A <u>fire pit</u> is a permanent fireplace that is dug into the ground or is in a freestanding structure in which a contained fire is made.
 - (b) <u>Prerequisites</u>. A fire pit may only be constructed on a property that has a valid *Residential Sublease Agreement* from the City of Rockwall.
 - (c) <u>Elevation Zone</u>. A fire pit shall be allowed in the following zones:
 - (1) <u>438.0</u>: Permitted.
 - (2) <u>435.5</u>: Permitted (*if a Seawall has been constructed*).
 - (3) <u>425.5</u>: Not Permitted.

- (d) <u>Conditional Use Standards</u>. A fire pit can only be fueled by charcoal and wood products, and shall not be fueled by any permanently buried gas products (*i.e. natural gas* or propane).
- (e) <u>Construction Standards</u>.
 - <u>Building Materials</u>. The surround (*i.e. the area used to contain the fire*) for a *fire pit* must be constructed utilizing a combination of natural stone, brick, and/or concrete.
 - (2) <u>Height</u>. A fire pit shall not exceed a maximum of 36inches in height.
 - (3) <u>Size</u>. A fire pit shall not be smaller than a minimum size of three (3) feet in length by three (3) feet in width; however, a fire pit should not exceed a maximum size of five (5) feet in length by five (5) feet in width.
- (f) <u>Setback Requirements</u>. A fire pit must adhere to the following setbacks:
 - (1) <u>Takeline Setback</u>: 0-Feet
 - (2) Leased Side Yard Setback: 6-Feet
- (g) Additional Requirements.
 - (1) <u>Earth Work</u>. Earth work required for the construction of a *fire pit* must comply with the erosion control standards set forth in the *Interlocal Lease Agreement*.
 - (2) <u>Compliance with Applicable Codes</u>. A fire pit must comply with all other applicable City of Rockwall codes.
- (h) Visual Representation.



(1): NATURAL STONE, BRICK, AND/OR CONCRETE; (2): MINIMUM SIZE OF THREE (3) FEET BY THREE (3) FEET AND A MAXIMUM SIZE OF FIVE (5) FEET BY FIVE (5) FEET; (3): MAXIMUM HIEGHT OF 36-INCHES OR THREE (3) FEET.

- (10) Gazebo.
 - (a) <u>Definition</u>. A <u>gazebo</u> is a permanent stand-alone structure with a roof and trellis structure open on all sides with places for sitting.

- (b) <u>Prerequisites</u>. A gazebo may only be constructed on a property that has a valid Residential Sublease Agreement from the City of Rockwall and -- when constructing in the 435.5 Elevation Zone -- that has constructed a seawall along the entire length of the shoreline within the leased area.
- (c) <u>*Elevation Zone.*</u> A *gazebo* shall be allowed in the following zones:
 - (1) <u>438.0</u>: Permitted.
 - (2) $\overline{435.5}$: Permitted (*if a Seawall has been constructed*).
 - (3) <u>425.5</u>: Not Permitted.
- (d) <u>Conditional Use Standards</u>. A gazebo shall not be used as a habitable dwelling structure, storage facility, deck, or shelter for domestic or wild animals.
- (e) Construction Standards.
 - (1) <u>Building Materials</u>. A gazebo built in the 438.0 Elevation Zone must be constructed utilizing cedar, redwood, ironwood, composite materials (e.g. wood composite or synthetic wood where natural timber fibers are mixed with a high-tech plastic material), or metal. The side trellis of the gazebo may be built using wood; however, canvas, cloth, or mesh attachments to the structure shall be prohibited. A gazebo built in the 435.5 Elevation Zone shall only be built out of composite materials (e.g. wood composite or synthetic wood where natural timber fibers are mixed with a high-tech plastic material), or metal. A gazebo will be constructed using steel reinforced concrete piers.
 - (2) <u>Height</u>. A gazebo shall not exceed a maximum height of 15-feet without a clerestory and 18-feet with a clerestory/cupola. The height of the gazebo shall be measured from grade to the vertex of the gazebo's main roof or clerestory/cupola roof. In either case a gazebo shall not be larger than one (1) story or incorporate a balcony.
 - (3) <u>Size</u>. A gazebo shall not exceed a maximum size of 12-feet by 12-feet or 144 SF.
 - (4) <u>Roof.</u> The roof of the gazebo shall be a hipped roof, gable roof, or hip and/or gable roof with or without a clerestory/cupola, and have a slope of 2:1. The roof shall not have an overhang greater than 18-inches. In addition, the roof of the gazebo can match the roof of the primary structure on the leasing property; otherwise, the roof shall be built out of a prefinished standing seam galvanized metal roof. If a clerestory/cupola is incorporated it shall be centered at the top of the main hip roof.
 - (5) <u>Location</u>. A gazebo located within the 435.5 Elevation Zone shall generally be located in line with the primary structure on the leasing property. Gazebos shall not be placed in the view clear zone of a neighbor's view corridor.

- (f) <u>Setback Requirements</u>. A gazebo must adhere to the following setbacks:
 - (1) <u>Takeline Setback</u>: 0-Feet
 - (2) Leased Side Yard Setback: 20-Feet
- (g) Additional Requirements.
 - (1) <u>Earth Work</u>. Earth work required for the construction of a gazebo must comply with the erosion control standards set forth in the Interlocal Lease Agreement.
 - (2) <u>Compliance with Applicable Codes</u>. A gazebo must comply with all other applicable City of Rockwall codes.
 - (3) <u>Emergency Response</u>. The gazebo shall not be located in an area where it would block public safety personnel and their vehicles from accessing or responding to emergencies or clearing the shoreline.
- (h) Visual Representation.



(1): CUPOLA OR CLERESTORY; (2): 2:1 MINIMUM ROOF PITCH; (3): 1.5-FOOT MAXIMUM OVERHANG; (2): 18-FEET MAXIMUM HEIGHT WITH A CUPOLA OR CLERESTORY AND 15-FEET WITHOUT A CUPOLA OR CLERESTORY; (3): 12-FEET MAXIMUM; (3): ROOF CAN MATCH THE PRIMARY STRUCTURE OTHERWISE THE ROOF SHALL BE STANDING SEAM METAL.

- (11) Landing and Stairs.
 - (a) <u>Definition</u>. A <u>landing</u> is the area of a floor near the top or bottom step of a stair. A <u>stair</u> is a set of steps leading from one floor of an area to another.
 - (b) <u>Prerequisites</u>. A landing and stairs may only be constructed on a property that has a valid Residential Sublease Agreement from the City of Rockwall and -when constructing in the 435.5 or 425.5 Elevation Zones -- that has constructed a seawall along the entire length of the shoreline within the leased area.
 - (c) <u>Elevation Zone</u>. A landing and stairs shall be allowed in the following zones:
 - (1) <u>438.0</u>: Permitted.
 - (2) <u>435.5</u>: Permitted (*if a Seawall has been constructed*).
 - (3) <u>425.5</u>: Permitted (*if a Seawall has been constructed*).

<u>NOTE</u>: A landing and stairs located in the 425.5 Elevation Zone is permitted beside the lake but not upon or over the lake.

- (d) <u>Conditional Use Standards</u>. A landing and stairs shall be allowed to be constructed in conjunction with a retaining wall if the retaining wall exceeds three (3) feet in height measured from the adjacent grade to the top of the wall.
- (e) <u>Construction Standards</u>.
 - (1) <u>Building Materials</u>. A landing and stairs shall be constructed of wrought iron or black tubular steel, natural stone, brick, and/or concrete.
 - (2) <u>Height</u>. A landing and stairs shall not exceed the height of the adjacent retaining wall.
 - (3) <u>Size</u>. A landing and stairs shall be limited to eight (8) feet by eight (8) feet measured at the top of the adjacent retaining wall and the staircase shall be parallel to the retaining wall with a maximum width of a six (6) foot projection from the wall.
 - (4) <u>Location</u>. A landing and stairs shall not be placed in the view clear zone of a neighbor's view corridor.
- (f) <u>Setback Requirements</u>. A landing and stairs must adhere to the following setbacks:
 - (1) <u>Takeline Setback</u>: 0-Feet
 - (2) Leased Side Yard Setback: 5-Feet
- (g) Additional Requirements.
 - (1) <u>Earth Work</u>. Earth work required for the construction of a landing and stairs must comply with the erosion control standards set forth in the Interlocal Lease Agreement.
 - (2) <u>Compliance with Applicable Codes</u>. A landing and stairs must comply with all other applicable City of Rockwall codes.
- (h) Visual Representation.

PERSPECTIVE VIEW.



TOP VIEW.



(2): MINIMUM OF EIGHT (8) FOOT BY EIGHT (8) FOOT LANDING; (2): VARIABLE LENGTH STAIRCASE; (2): WROUGHT IRON OR BLACK TUBLAR STEEL; (4): NATURAL STONE, BRICK, OR CONCRETE MATCHING THE RETAINING WALL; (5): VARIABLE HEIGHT BUT A MINIMUM OF THREE (3) FEET; (5): MAXIMUM OF SIX (6) FEET.

(12) Landscaping and Retaining Walls.

- (a) <u>Definition</u>. <u>Landscaping</u> is the minor modification or altering of the surrounding takeline area terrain and shoreline with trees, shrubs, ground cover, and native stone or interlocking retaining walls.
- (b) <u>Prerequisites</u>. Landscaping and retaining walls may only be constructed on a property that has a valid Residential Sublease Agreement from the City of Rockwall.
- (c) <u>Elevation Zone</u>. Landscaping and retaining walls shall be allowed in the following zones:
 - (1) <u>438.0</u>: Permitted.
 - (2) <u>435.5</u>: Permitted.
 - (3) <u>425.5</u>: Not Permitted.

<u>NOTE</u>: Remedial *landscaping* in the 425.5 Zone is permitted when the intent is to maintain the integrity of the shoreline. This will require the approval of the Director of Parks and Recreation.

- (d) <u>Conditional Use Standards</u>. Landscaping and retaining walls shall compliment and be integrated into the existing woodlands, wetlands, and general aesthetic of the takeline area. Landscaping shall not consist of hedge or shrub rows, or any plantings that may restrict views or lead to the siltation and/or erosion of the shoreline. The use of pesticides, herbicides, fungicides, or preservatives is <u>strictly prohibited</u>. All landscaping must comply with the requirements of <u>Article 08</u>, <u>Landscaping and Fence Standards</u>, of the Unified Development Code (UDC). For information regarding planting or removing trees see <u>Subsection (F)(4)</u> above.
- (e) Construction Standards.
 - (1) <u>Building Materials</u>. Retaining walls shall be finished in native stone and will only be allowed in the 438.0 *Elevation Zone* and the 435.5 *Elevation Zone*. The use of mulch is prohibited in all zones with the exception of the 438.0 *Elevation Zone*. The use of

railroad ties, treated wood, pea gravel -- with the exception of using it as a base --, and brick shall be prohibited.

- (2) <u>Height</u>. Retaining walls as part of landscaping will be limited to less than three (3) feet.
- (3) <u>Location</u>. Landscaping and retaining walls shall not hinder the view clear zone of an adjacent neighbor's view corridor. Landscaping shall not exceed six (6) feet in height in the view clear zone.
- (f) <u>Setback Requirements</u>. Retaining walls must adhere to the following setbacks:
 - (1) Takeline Setback: 0-Feet
 - (2) Leased Side Yard Setback: 6-Feet
- (g) Additional Requirements.
 - (1) <u>Earth Work</u>. Earth work required for the construction of landscaping and retaining walls must comply with the erosion control standards set forth in the Interlocal Lease Agreement.
 - (2) <u>Compliance with Applicable Codes</u>. Landscaping and retaining walls must comply with all other applicable City of Rockwall codes.
 - (3) <u>Emergency Response</u>. Landscaping and retaining walls shall not be located in an area where it would block public safety personnel and their vehicles from accessing or responding to emergencies or clearing the shoreline.
- (13) Municipal Utilities.
 - (a) <u>Definition</u>. <u>Municipal utilities</u> represent all local utilities that consist of cable lines, pipelines, and wiring already existing and planned running through the take area used by both the local community and the region's communities to facilitate the distribution and collection of communications, water, electricity, natural gas, and waste byproducts.
 - (b) <u>Elevation Zone</u>. Municipal utilities shall be allowed in the following zones:
 - (1) <u>438.0</u>: Permitted.
 - (2) <u>435.5</u>: Permitted.
 - (3) <u>425.5</u>: Permitted.
 - (c) <u>Conditional Use Standards</u>. All municipal utilities' infrastructure is permitted within the take area. *Municipal utilities* shall be placed underground.
 - (d) <u>Setback Requirements</u>. Municipal utilities must adhere to the following setbacks:
 - (1) Takeline Setback: 0-Feet
 - (2) Leased Side Yard Setback: 0-Feet
 - (e) Additional Requirements.
 - <u>Compliance with Applicable Codes</u>. Municipal utilities must comply with all other applicable City of Rockwall codes.



- (a) <u>Definition</u>. <u>Outdoor lighting</u> is a structure or system of structures, fixtures, and/or devices used to provide artificial nighttime lighting over a defined broad area, on buildings and monuments, on docks for safety, and to emphasize landscaping but not directed to the detriment of the traveling public or surrounding residents in the light's path.
- (b) <u>Prerequisites</u>. Outdoor lighting may only be constructed on a property that has a valid *Residential Sublease Agreement* from the City of Rockwall.
- (c) <u>*Elevation Zone.*</u> Outdoor lighting shall be allowed in the following zones:
 - (1) *438.0*: Permitted.
 - (2) 435.5: Not Permitted.
 - (3) <u>425.5</u>: Not Permitted.

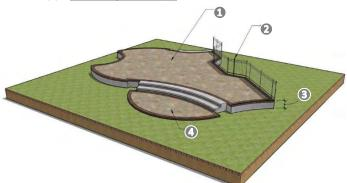
<u>NOTE</u>: Catwalk lighting in the 425.5 Elevation Zone is the only permitted outdoor lighting allowed below the 438.0 Elevation Zone.

- (d) <u>Conditional Use Standards</u>. Systems and structures associated with outdoor lighting include artificial landscape lighting, dock lighting, monument lighting, and flood lights. Cobra and florescent light fixtures are <u>not</u> allowed on poled structures. All lights are to have shields which deflect light downward. The operation of search or spot lighting shall be prohibited.
- (e) *Photometric Plan.* A photometric plan describing compliance with the provisions of Article 07, Performance Standards, of the Unified Development Code (UDC) shall be submitted to the Director of Planning and Zoning or his/her designee prior to the issuance of a building permit for outdoor lighting. This plan shall be prepared by an appropriate lighting professional (e.g. lighting engineer, architect, or other qualified lighting designer). Upon installation of the lighting, the lighting professional shall provide a letter certifying that the lighting is installed in accordance with the approved photometric plan. The Director of Planning and Zoning, or his/her designee, shall have the authority to interpret and determine compliance with the photometric plan and the Unified Development Code (UDC). The Planning and Zoning Commission may grant an exception to the provisions of the Unified Development Code (UDC) when strict compliance with the requirements of this section will result in substantial financial hardship or inequity, so long as such exception is without harm to the public. Decisions of the Planning and Zoning Commission may be appealed to the City Council in accordance with the procedures outline in Section 09, Exceptions and Variances, of Article 11, Development Applications and Review Procedures, of the Unified Development Code (UDC).
- (f) <u>Construction Standards</u>.

- (1) <u>Building Materials</u>. Outdoor lighting poles must be constructed of aluminum or steel. Wood and/or concrete poles are prohibited.
- (2) <u>Height</u>. The height of outdoor lighting shall range from light fixtures embedded into a catwalk periphery to a 12-foot maximum for post structures on land for broader illumination. Poled outdoor light fixtures within the 438.0 Elevation Zone should be no taller than one-third (1/3) the distance to a neighboring property and should not exceed 12-feet.
- (3) <u>Location</u>. Outdoor lighting fixtures shall not be placed in the view clear zone of a neighbor's view corridor; however, view corridor restrictions do not apply for outdoor lighting associated with boathouses, dock decks, or fixed piers except as described for each use due to brightness and glare to surrounding neighbors and the traveling public.
- (g) <u>Setback Requirements</u>. Outdoor lighting must adhere to the following setbacks:
 - (1) <u>Takeline Setback</u>: 0-Feet
 - (2) Leased Side Yard Setback: 20-Feet
- (h) Additional Requirements.
 - (1) <u>Earth Work</u>. Earth work required for the construction of *outdoor lighting* must comply with the erosion control standards set forth in the *Interlocal Lease* Agreement.
 - <u>Compliance with Applicable Codes</u>. Outdoor lighting must comply with all other applicable City of Rockwall codes.
 - (3) <u>Municipal or Government Installed Lighting</u>. Outdoor lighting installed by and/or for a governmental agency for a public benefit that is used for activities for the public benefit (*e.g. rights-of-way*, ball fields, airports, and/or parks) shall be exempted from the requirements of this section; however, parking lot lighting for these activities shall meet the requirements of the Unified Development Code (UDC).
- (15) <u>Patio</u>.
 - (a) <u>Definition</u>. A <u>patio</u> is a paved, tiled, or rocked outdoor area that is generally used for dining or recreation.
 - (b) <u>Prerequisites</u>. A patio may only be constructed on a property that has a valid *Residential Sublease Agreement* from the City of Rockwall.
 - (c) <u>Elevation Zone</u>. A patio shall be allowed in the following zones:
 - (1) <u>438.0</u>: Permitted.
 - (2) <u>435.5</u>: Permitted.
 - (3) <u>425.5</u>: Not Permitted.
 - (d) <u>Conditional Use Standards</u>. A patio shall not incorporate walls or other none transparent structures to function as handrails or counter space.

(e) Construction Standards.

- <u>Building Materials</u>. A patio must be constructed with natural stone. Handrails incorporated into a patio in the 438.0 Elevation Zone shall be made of wrought iron or decorative metal. Handrails are <u>not</u> permitted in the 435.5 Elevation Zone.
- (2) <u>Height</u>. A patio shall not exceed a maximum height of 12-inches above grade.
- (3) <u>Size</u>. A patio shall not exceed a maximum area of 1,000 SF.
- (4) <u>Location</u>. Patios shall not be placed in the view clear zone of a neighbor's view corridor.
- (f) <u>Setback Requirements</u>. A patio must adhere to the following setbacks:
 - (1) Takeline Setback: 0-Feet
 - (2) Leased Side Yard Setback: 20-Feet
- (g) Additional Requirements.
 - (1) <u>Earth Work</u>. Earth work required for the construction of a patio must comply with the erosion control standards set forth in the Interlocal Lease Agreement.
 - (2) <u>Compliance with Applicable Codes</u>. A patio must comply with all other applicable City of Rockwall codes.
 - (3) <u>Emergency Response</u>. The patio shall not be located in an area where it would block public safety personnel and their vehicles from accessing or responding to emergencies or clearing the shoreline.
- (h) Visual Representation.



(●: NATURAL STONE; ②: WROUGHT IRON OR BLACK TUBLAR STEEL; ③: MAXIMUM OF 12-INCHES OR ONE (1) FOOT; ④: PATIO AREA SHALL NOT BE GREATER THAN 1,000 SF

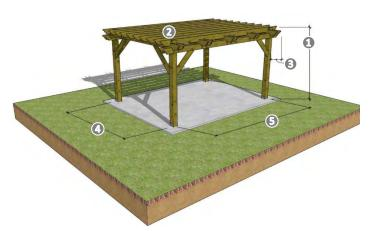
- (16) Pergola.
 - (a) <u>Definition</u>. A <u>pergola</u> is a stand along structure consisting of parallel columns supporting an open roof of girders and cross rafters.
 - (b) <u>Prerequisites</u>. A pergola may only be constructed on a property that has a valid Residential Sublease Agreement from the City of Rockwall and -- when constructing in the

CITY OF ROCKWALL | UNIFIED DEVELOPMENT CODE

435.5 Elevation Zone -- that has constructed a *seawall* along the entire length of the shoreline within the leased area.

- (c) <u>*Elevation Zone.*</u> A *pergola* shall be allowed in the following zones:
 - (1) <u>438.0</u>: Permitted.
 - (2) <u>435.5</u>: Permitted (*if a Seawall has been constructed*).
 - (3) <u>425.5</u>: Not Permitted.
- (d) <u>Conditional Use Standards</u>. A pergola shall not be used as a habitable dwelling structure, storage facility, or shelter for domestic or wild animals.
- (e) Construction Standards.
 - (1) <u>Building Materials</u>. A pergola constructed within the 438.0 Elevation Zone must be constructed utilizing cedar, redwood, ironwood, composite materials (e.g. wood composite or synthetic wood where natural timber fibers are mixed with a high-tech plastic material), or metal. A pergola constructed within the 435.5 Elevation Zone must be constructed using composite materials (e.g. wood composite or synthetic wood where natural timber fibers are mixed with a high-tech plastic or synthetic wood where natural timber fibers are mixed with a high-tech plastic material) or metal. Canvas, cloth, or mesh attachments to the structure shall be prohibited.
 - (2) <u>Height</u>. A pergola shall not exceed a maximum height of 12-feet or one (1) story, and the roof shall not be used as a deck or lookout. The height shall be measured from grade to the highest point of the structure.
 - (3) <u>Size</u>. A pergola shall not exceed a maximum size of 12-feet by 20-feet or 240 SF.
 - (4) <u>*Roof.*</u> The roof of the *pergola* shall not have an overhang greater than 18-inches.
 - (5) <u>Location</u>. A pergola located within the 435.5 Elevation Zone shall generally be located in line with the primary structure on the leasing property. Pergolas shall not be placed in the view clear zone of a neighbor's view corridor.
- (f) <u>Setback Requirements</u>. A pergola must adhere to the following setbacks:
 - (1) Takeline Setback: 0-Feet
 - (2) Leased Side Yard Setback: 20-Feet
- (g) Additional Requirements.
 - (1) <u>Earth Work</u>. Earth work required for the construction of a *pergola* must comply with the erosion control standards set forth in the *Interlocal Lease Agreement*.
 - (2) <u>Compliance with Applicable Codes</u>. A pergola must comply with all other applicable City of Rockwall codes.

- (3) <u>Emergency Response</u>. The pergola shall not be located in an area where it would block public safety personnel and their vehicles from accessing or responding to emergencies or clearing the shoreline.
- (h) Visual Representation.



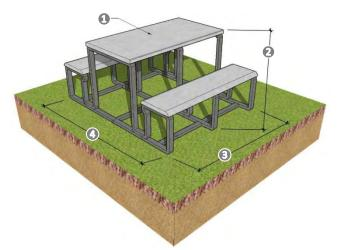
12-FOOT MAXIMUM HEIGHT; 2: OPEN ROOF OF GIRDERS OR RAFTERS; 3:
 1.5-FOOT MAXIMUM OVERHANG; 12-FOOT MAXIMUM; 3: 20-FOOT MAXIMUM;
 ROOF CAN MATCH THE PRIMARY STRUCTURE OTHERWISE THE ROOF SHALL BE STANDING SEAM METAL.

(17) Picnic Table.

- (a) <u>Definition</u>. A <u>picnic table</u> is a permanent outdoor structure used for outdoor dining.
- (b) <u>Prerequisites</u>. A picnic table may only be constructed on a property that has a valid *Residential Sublease* Agreement from the City of Rockwall.
- (c) <u>Elevation Zone</u>. A picnic table shall be allowed in the following zones:
 - (1) 438.0: Permitted.
 - (2) <u>435.5</u>: Permitted.
 - (3) <u>425.5</u>: Not Permitted.
- (d) <u>Conditional Use Standards</u>. A picnic table must be a minimum of 12-feet from a barbecue pit or fire pit, and shall be open to the air (*i.e. no roof covering*) unless combined with a covered patio or pergola. A picnic table shall be built on level terrain.
- (e) Construction Standards.
 - <u>Building Materials</u>. The surface area of the *picnic* table shall be constructed out of concrete, brick, or native stone. *Picnic tables* constructed with wood shall be prohibited.
 - (2) <u>Height</u>. A picnic table shall not exceed a maximum of 36-inches in height.
 - (3) <u>Size</u>. A picnic table shall not exceed a maximum size of ten (10) feet in length by eight (8) feet in width.
 - (4) <u>Location</u>. A picnic table located within the 435.5 Elevation Zone shall generally be located in line with the primary structure on the leasing property. Picnic

tables shall not be placed in the view clear zone of a neighbor's view corridor.

- (f) <u>Setback Requirements</u>. A picnic table must adhere to the following setbacks:
 - (1) <u>Takeline Setback</u>: 0-Feet
 - (2) Leased Side Yard Setback: 6-Feet
- (g) Additional Requirements.
 - (1) <u>Earth Work</u>. Earth work required for the construction of a *picnic table* must comply with the erosion control standards set forth in the *Interlocal Lease* Agreement.
 - (2) <u>Compliance with Applicable Codes</u>. A picnic table must comply with all other applicable City of Rockwall codes.
 - (3) <u>Emergency Response</u>. The picnic table shall not be located in an area where it would block public safety personnel and their vehicles from accessing or responding to emergencies or clearing the shoreline.
- (h) Visual Representation.



(1): SURFACE OF THE PICNIC TABLE SHALL BE CONCRETE, BRICK, OR NATIVE STONE; (2): NOT TO EXCEED 36-INCHES OR THREE (3) FEET; (3): EIGHT (8) FOOT MAXIMUM; (4): TEN (10) FOOT MAXIMUM.


- (18) Private Play Structure.
 - (a) <u>Definition</u>. A <u>private play structure</u> is a permanent outdoor structure used by children for play, which is installed by the private property owner.
 - (b) <u>Prerequisites</u>. A private play structure may only be constructed on a property that has a valid Residential Sublease Agreement from the City of Rockwall.
 - (c) <u>*Elevation Zone.*</u> A private play structure shall be allowed in the following zones:
 - (1) <u>438.0</u>: Permitted.
 - (2) <u>435.5</u>: Not Permitted.
 - (3) <u>425.5</u>: Not Permitted.
 - (d) <u>Conditional Use Standards</u>. A private play structure can consist of arched ladders, vertical ladders, horizontal

CITY OF ROCKWALL | UNIFIED DEVELOPMENT CODE

ladders, clatter bridge, timber structures, slides, fort and slide playset, climbers, play walls, play climbers, play pods, moon houses, jungle gyms, see-saws, merry-gorounds, domes, rocket riders, tire swings, buoy balls, monkey bars, drums, chin-up bars, trampoline and rock walls; however, sandboxes and/or sand play areas shall <u>not</u> be permitted.

- (e) Construction Standards.
 - (1) <u>Building Materials</u>. A private play structure shall be built out of aluminum, galvanized steel, rubber, and/or water-resistant wood; however, railroad ties and treated lumber are prohibited. The exterior color of a private play structure should blend and incorporate the same hues and tones of the surrounding landscaping.
 - (2) <u>Height</u>. A private play structure shall not exceed a maximum of eight (8) feet in height.
 - (3) <u>Size</u>. All *private play structures* will be situated in a collected area that is a maximum of 1,000 SF in area.
 - (4) <u>Location</u>. Private play structures shall not be placed in the view clear zone of a neighbor's view corridor.
- (f) <u>Setback Requirements</u>. A private play structures must adhere to the following setbacks:
 - (1) <u>Takeline Setback</u>: 0-Feet
 - (2) *Leased Side Yard Setback*: 20-Feet
- (g) Additional Requirements.
 - (1) <u>Earth Work</u>. Earth work required for the construction of a *private play structures* must comply with the erosion control standards set forth in the *Interlocal Lease Agreement*.
 - (2) <u>Compliance with Applicable Codes</u>. A private play structure must comply with all other applicable City of Rockwall codes.
 - (3) <u>Emergency Response</u>. The private play structure shall not be located in an area where it would block public safety personnel and their vehicles from accessing or responding to emergencies or clearing the shoreline.
- (h) Visual Representation.

Continued on Next Page



(2): MAXIMUM OF EIGHT (8) FEET IN HEIGHT; (2): TOTAL SQUARE FOOTAGE SHALL NOT EXCEED A MAXIMUM OF 1,000 SF; (3): EXTERIOR COLOR SHOULD BLEND WITH THE SURROUNDING LANDSCAPING.

(19) Private Utilities.

- (a) <u>Definition</u>. <u>Private utilities</u> are a system of underground cable line, pipelines, and wiring installed by the leasing property owner to maintain and operate improvements in the take area.
- (b) <u>Prerequisites</u>. Private utilities may only be constructed on a property that has a valid *Residential Sublease* Agreement from the City of Rockwall.
- (c) <u>Elevation Zone</u>. Private utilities shall be allowed in the following zones:
 - (1) *438.0*: Permitted.
 - (2) 435.5: Permitted.
 - (3) *425.5*: Not Permitted.
- (d) <u>Conditional Use Standards</u>. Private utilities are required to be buried in accordance with Chapter 38, Subdivisions, of the City of Rockwall's Municipal Code of Ordinances. <u>No</u> overhead private utility lines are permitted in the lease area. Private utilities containing natural gas, propane, gasoline, oil, diesel, or similar types of compounds shall not be permitted within the lease area. No part of any On-Site Sanitary Sewer System (OSSF) or any other private wastewater system or appurtenances shall be permitted within the lease area.
- (e) Construction Standards.
 - <u>Building Materials</u>. Private utilities shall <u>only</u> be constructed out of materials permitted by the City's Engineering Department.
 - (2) <u>Location</u>. Private utilities within 20-feet of the normal pool elevation shoreline (*i.e.* 435.5) shall be built to handle load factors associated with emergency and service vehicles. Private utilities containing electricity and communication lines built into structures over the water shall not be allowed below the 436.5-foot mean sea level elevation.

- (f) <u>Setback Requirements</u>. Private utilities must adhere to the following setbacks:
 - (1) <u>Takeline Setback</u>: 0-Feet
 - (2) Leased Side Yard Setback: 0-Feet
- (g) Additional Requirements.
 - (1) <u>Earth Work</u>. Earth work required for the construction of private utilities must comply with the erosion control standards set forth in the Interlocal Lease Agreement.
 - (2) <u>Compliance with Applicable Codes</u>. A private utility must comply with all other applicable City of Rockwall codes.
 - (3) <u>Damage to the System</u>. Any damage or destruction to any private utility by public safety, utility, maintenance, or inspection personnel and/or their vehicles will be the responsibility of the leasing property owner.
- (20) Private Walkways.
 - (a) <u>Definition</u>. <u>Private walkways</u> can be a single path or a network of paths installed by the leasing property owner in the takeline area.
 - (b) <u>Prerequisites</u>. Private walkways may only be constructed on a property that has a valid Residential Sublease Agreement from the City of Rockwall and -- when constructing in the 435.5 Elevation Zone -- that has constructed a seawall along the entire length of the shoreline within the leased area.
 - (c) <u>*Elevation Zone. Private walkways*</u> shall be allowed in the following zones:
 - (1) <u>438.0</u>: Permitted.
 - (2) <u>435.5</u>: Permitted (*if a Seawall has been constructed*).
 - (3) <u>425.5</u>: Not Permitted.
 - (d) <u>Conditional Use Standards</u>. Private walkways with steps are permitted (see Landing and Stairs in <u>Subsection</u> <u>06.15(J)(11)</u>).
 - (e) <u>Construction Standards</u>.
 - (1) <u>Building Materials</u>. Private walkways shall be constructed using native stone, brick, concrete and/or rectangle pavers; however, private walks shall not consist of loose stone, gravel, sand, or asphalt.
 - (2) <u>Height</u>. Private walkways shall be flush with the surrounding grade, or work within the gradient present of the surrounding grade.
 - (3) <u>Size</u>. *Private walkways* shall be no greater than 48-inches in width.
 - (4) <u>Location</u>. Private walkways may encroach into an existing easement or right-of-way, encroach into an identified future easement or right-of-way, or encroach into an identified or set aside access path, provided that the property owner or sublease is

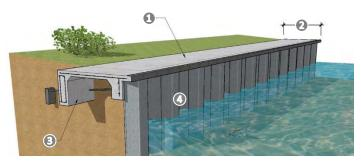
responsible for repair and/or replacement of the walks in the event they are damaged or removed by the City or other public entity as a result of the necessary use of, or work within or around, said easements. An existing and future easement running through a lease property will be allowed to substitute for the 12-foot wide primary access right-of-way path provided it is 12-feet wide, suitable for access, and will connect to adjacent access paths.

- (f) <u>Setback Requirements</u>. Private walkways must adhere to the following setbacks:
 - (1) <u>Takeline Setback</u>: 0-Feet
 - (2) Leased Side Yard Setback: 10-Feet
- (g) Additional Requirements.
 - (1) <u>Earth Work</u>. Earth work required for the construction of *private walkways* must comply with the erosion control standards set forth in the *Interlocal Lease Agreement*.
 - (2) <u>Compliance with Applicable Codes</u>. A private walkway must comply with all other applicable City of Rockwall codes.
 - (3) <u>Damage to the System</u>. Any damage or destruction to any private walkway by public safety, utility, maintenance, or inspection personnel and/or their vehicles will be the responsibility of the leasing property owner.
- (21) <u>Seawall</u>.
 - (a) <u>Definition</u>. A <u>seawall</u> is an engineered concrete or steel structure at the water's edge that is typically designed to curb shoreline erosion where it is installed.
 - (b) <u>Prerequisites</u>. A seawall may only be constructed on a property that has a valid *Residential Sublease Agreement* from the City of Rockwall.
 - (c) <u>*Elevation Zone.*</u> A *seawall* shall be allowed in the following zones:
 - (1) <u>438.0</u>: Not Permitted.
 - (2) <u>435.5</u>: Not Permitted.
 - (3) <u>425.5</u>: Permitted.

NOTE: Seawalls are only permitted along the shoreline.

- (d) Construction Standards.
 - (1) <u>Concrete Cap</u>. A six (6) foot wide concrete cap must be constructed along the entire length of the erosion control structure. In order to allow the backfill material to properly settle, the construction of the concrete cap may be delayed for several weeks/months after the construction of the erosion control structure; however, in no case should the construction of the concrete cap be delayed for a time period exceeding one (1) year from the date of construction of the erosion control structure.

- (e) Additional Requirements.
 - (1) <u>Earth Work</u>. Earth work required for the construction of a seawalls must comply with the erosion control standards set forth in the *Interlocal Lease* Agreement.
 - (2) <u>Compliance with Applicable Codes</u>. A seawall must comply with all other applicable City of Rockwall codes.
- (f) Visual Representation.



(1): CONCRETE WALKWAY; (2): SIX (6) FOOT MINIMUM; (3): 24-INCH BY TEN (10) INCH BEAM WITH #3 REBAR ON 18-INCH CENTERS; (4): RETAINING WALL.

(22) Sprinkler/Irrigation System.

- (a) <u>Definition</u>. A <u>sprinkler/irrigation system</u> is an underground irrigation network used to water and maintain trees, shrubs, grounds, and the foundations of improvements.
- (b) <u>Prerequisites</u>. A sprinkler/irrigation system may only be constructed on a property that has a valid *Residential* Sublease Agreement from the City of Rockwall.
- (c) <u>Elevation Zone</u>. A sprinkler/irrigation system shall be allowed in the following zones:
 - (1) <u>438.0</u>: Permitted.
 - (2) <u>435.5</u>: Permitted.
 - (3) <u>425.5</u>: Not Permitted.

<u>Note</u>: The prohibition of sprinkler/irrigation systems in the 425.5 Elevation Zone does not include the pumps or lines necessary to pump raw water, when a property owner has been granted permission to do so from the City of Dallas.

- (d) <u>Conditional Use Standards</u>. A sprinkler/irrigation system must be connected to the leasing property owner's existing water supply source with approved backflow prevention devices.
- (e) Construction Standards.
 - (1) <u>Building Materials</u>. A sprinkler/irrigation system shall <u>only</u> be constructed utilizing Schedule 40 PVC pipe.
 - (2) <u>Height</u>. The heads of a sprinkler/irrigation system used for shrubs shall extend no higher than three (3) feet from the average base of the surrounding terrain within a three (3) foot radius of the head.
 - (3) <u>Location</u>. A sprinkler/irrigation system shall be allowed up to one (1) foot of the normal pool elevation shoreline (*i.e.* 435.5) provided no part of

the system could potentially result in lake siltation erosion.

- (f) <u>Setback Requirements</u>. A sprinkler/irrigation system must adhere to the following setbacks:
 - (1) <u>Takeline Setback</u>: 0-Feet
 - (2) Leased Side Yard Setback: 0-Feet
- (g) Additional Requirements.
 - (1) <u>Earth Work</u>. Earth work required for the construction of a sprinkler/irrigation system must comply with the erosion control standards set forth in the Interlocal Lease Agreement.
 - (2) <u>Compliance with Applicable Codes</u>. A sprinkler/irrigation system must comply with all other applicable City of Rockwall codes.
 - (3) <u>Damage to the System</u>. Any damage or destruction to any part of a *sprinkler/irrigation system* by public safety, utility, maintenance, or inspection personnel and/or their vehicles will be the responsibility of the leasing property owner.

SUBSECTION 06.16: VARIANCES TO THE GENERAL OVERLAY DISTRICT STANDARDS

See <u>Subsection 09.02</u>, <u>Variances to the General Overlay Districts</u> <u>Standards</u>, of <u>Article 11</u>, <u>Development Applications and Review</u> <u>Procedures</u>.

SECTION 07 | DISTRICT DEVELOPMENT STANDARDS

See next page.

HOMEOWNER'S ASSOCIATION (HOA) SUBLEASE AGREEMENT

This Sublease Agreement (hereinafter referred to as the "Sublease") is made and entered into this _____ day of ______ by and between the City of Rockwall, Texas, a political subdivision of the State of Texas herein called "Sublessor," and the ______ Homeowner's Association (HOA), herein called "Sublessee."

RECITALS

- (A) On or about the 16th day of January, 2001, Sublessor (as lessee) and the City of Dallas, Texas (as Lessor) entered into an Interlocal Agreement and Lease (hereinafter defined and described as the "Base Lease") covering the lease of the Lake Ray Hubbard take line area, which encompasses the Leased Area as hereinafter defined. Said Interlocal Agreement and Lease is incorporated herein by reference and said Lease shall expire on January 16, 2041.
- (B) Sublessor is a municipal corporation, which has leased from the City of Dallas the land adjacent to Lake Ray Hubbard, which encompasses the perimeter boundary of Dallas' property at the lake for the purposes as set out in the Base Lease.
- (C) Sublessor desires to sublease to Sublessee the leased area adjacent to Sublessee's jurisdictional boundary being depicted and described by the hereto attached *Exhibit 'A'* survey of the sublease property, during the term hereof, so as to permit use and enjoyment of same by said Sublessee.

NOW, **THEREFORE**, for good and valuable consideration, the receipt and sufficiency of which are mutually acknowledged, the parties hereby agree as follows:

ARTICLE 1. DEFINITIONS

- (A) "Interlocal Agreement" means the Base Lease, or Master Lease, covering the lease of the Lake Ray Hubbard take line area by the City of Dallas to the City of Rockwall, dated January 16, 2001, which encompasses the Leased Area as defined herein.
- (B) "Lake" means Lake Ray Hubbard.
- (C) "Take Line" means the perimeter boundary of Dallas' property at the Lake.
- (D) "Take Area" means the land owned by Dallas between the Take Line and the normal Lake pool elevation (435.5 mean sea level).
- (E) **"Lake Area"** means the City of Dallas property, known as Lake Ray Hubbard, that is normally submerged by the Lake at normal Lake pool elevation (property at or below elevation 435.5 mean sea level).
- (F) **"Lake Ray Hubbard Overlay District Ordinance"** means Subsection 06.16 of the City of Rockwall Unified Development Code, known as the Lake Ray Hubbard Take line Overlay District.

- (G) "Leased Area" means the Take Area that is within the City Limits of Rockwall, or where the Take Line is directly adjacent to the City Limits of Rockwall.
- (H) "Maintenance Responsibilities" shall mean keeping the erosion control structure(s) in good condition throughout the term hereof so that such structures remain capable of proper protection against erosion.
- (I) "Subleased Premises" means the area hereby subleased and more particularly described in <u>Article 3</u> herein.
- (J) "HOA Area" means the Leased Area where the Take Line is adjacent to the boundaries of the Homeowner's Association (HOA) and where no commercial activity exists, or is proposed to exist, on Dallas property. If commercial activity occurs in a HOA Area, that portion of the Leased Area will be considered a Commercial Area.
- (K) "Sublessee" means a person or entity subleasing Dallas property in the Leased Area from City of Rockwall. Sublessee shall be an adjacent property owner.
- (L) "Shoreline" means the line along the shore of the Lake, established by the normal Lake pool elevation (435.5 mean sea level).
- (M) "New Immediate Action Area" means any section of the Leased Area where any of the following has occurred:
 - (1) The shoreline is within 30 feet or less of the Take Line;
 - (2) A public hazard exists or can be expected to be created by erosion within a short period of time;
 - (3) Structures are at risk of structural damage due to erosion; or,
 - (4) Existing adjacent erosion protection is impeded if erosion is allowed to continue.
- (N) "Critical Areas" mean areas determined to be immediate action erosion control areas, as defined in the 1987 "Lake Ray Hubbard Erosion Control Study" by Bernard Johnson Incorporated (*the Bernard Johnson Report*), a copy of which is available for review at the City of Rockwall Parks and Recreation Department.

ARTICLE 2. PURPOSE AND INTENT

The purpose of this sublease agreement is to permit the use of property along the take area of Lake Ray Hubbard under certain regulatory conditions governing permitted uses and development standards, setting forth procedures for the development of said property and establishing an appeal process for the terms of Lake Ray Hubbard Overlay District Ordinance adopted by the City of Rockwall. The zoning overlay district has its basis in and is intended to serve as one implementation tool for the Lake Ray Hubbard Master Plan, adopted by the City of Dallas; the Lake Ray Hubbard Interlocal Agreement as approved by those municipalities comprising the Lake Cities Coalition (Garland, Rockwall, and Rowlett, Texas) and the City of Dallas, Texas; and the Comprehensive Plan for the City of Rockwall, adopted on December 17, 2001. The adoption of the zoning district is intended to provide a means for the protection of water quality, water supply, and the preservation of the natural environment and to enhance the quality of the Lake Ray Hubbard shoreline through regulation of manmade facilities. For those properties that take part in the City of Rockwall Residential Sublease Agreement the overlay zoning ordinance is to be used in conjunction and in addition to the erosion control and engineering standards as well as other development related ordinances, such as but not limited to, landscaping ordinance, tree preservation ordinance and outdoor lighting.

ARTICLE 3. SUBLEASED AREA

- (A) Sublessor, for and in consideration of the rents, covenants and promises herein contained to be kept, performed and observed by Sublessee has subleased to Sublessee, for and in consideration of the covenants and agreements herein does hereby accept from Sublessor, the Subleased Area as more specifically described by the hereto attached *Exhibit 'A'* (survey of the Take Area) and subsequent to the terms and conditions as hereafter described. Sublessee acknowledges that it has inspected the Subleased Area to their satisfaction and accepts the Subleased Area "As Is" and with all faults and defects, whether known or unknown to either Sublessor or Sublessee and without representation or warranty of any kind from Sublessor as to the status or condition thereof.
- (B) All structure and/or improvements that exist in the Take Area at the time this agreement is executed shall be the responsibility of the Sublessee, and shall be maintained in accordance with the requirements of the City of Rockwall.
- (C) All structures and/or improvements in the Take Area <u>shall require a building permit</u> issued by the City of Rockwall consistent with applicable ordinances and regulations of Takeline Area Overlay District allowed uses, and shall be constructed in accordance with the approved site plan depicted in *Exhibit 'B'* of this sublease agreement.
- (D) Sublessee acknowledges that the decision to lease the Subleased Area is based solely upon the Sublessee's comprehensive inspection of the Subleased Area and not upon any warranty or representation of Sublessor, or of Sublessor's employees, agents or representatives with regard thereto. Without limiting the foregoing, THERE IS NO WARRANTY, EXPRESSED OR IMPLIED, OF SUITABILITY, MERCHANT ABILITY, HABITABILITY, OR FITNESS FOR ANY PARTICULAR PURPOSE GIVEN IN CONNECTION WITH THIS LEASE.
- (E) IT IS UNDERSTOOD BY BOTH THE CITY OF ROCKWALL AND SUBLESSEE THAT THE WATER LEVEL IN THE LAKE WILL NOT REMAIN CONSTANT AND THAT ALL LAND IN THE SUBLEASED PREMISES IS SUBJECT TO FLOODING. THE PARTIES AGREE THAT NEITHER THE CITY OF DALLAS NOR THE CITY OF ROCKWALL SHALL BE RESPONSIBLE FOR DAMAGES TO ANY STRUCTURES, FACILITIES, LANDSCAPING, OR OTHER PROPERTY DAMAGE ON THE SUBLEASED AREA DUE TO WIND, WATER, EROSION, FLUCTUATING WATER LEVELS, OR FLOATING DEBRIS.

ARTICLE 4. SUBLEASE TERM

- (A) Subject to the terms and conditions of this Sublease, the demise set forth in Article 3 above shall be for the Sublease Term, which shall expire on January 16, 2041, unless otherwise terminated. <u>HOA Area subleases</u> <u>cannot be further subleased</u>.
- (B) This sublease shall terminate and become null and void no later than January 16, 2041, unless extended by the parties hereto in writing subject to the provisions of the Base Lease or the Master Lease by and between the City of Dallas and the City of Rockwall. Any holding over or use and occupancy by Sublessee after the termination of this Sublease shall not constitute a renewal hereof or give Sublessee any rights hereunder in or to the Subleased Area upon termination. Upon termination of this Sublease, all improvements to the Subleased Area (whether or not constructed by Sublessee) shall be and become the property of Sublessor or its successors in interest; provided, however, Sublessee shall be entitled to remove from the Subleased Area removable equipment, provided that such removal can be accomplished without unreasonable injury to the Subleased Area or the removing improvements on the Subleased Premises.

- (C) This Sublease shall be terminated or canceled by the City of Rockwall in the event that the Interlocal Agreement between the City of Rockwall and the City of Dallas is terminated or canceled by agreement or operation of law. Sublessee shall be entitled to no compensation of any kind from the City of Rockwall or the City of Dallas if this Agreement is so canceled or terminated.
- (D) The annual sublease payment shall not exceed the estimated annual expenses of the City of Rockwall in administering all subleases and sublease areas, pursuant to the base lease, divided by the number of properties within the boundaries of the City of Rockwall within the Takeline area, and subleases or legally available for sublease.
- (E) Sublessee shall have the right to terminate this sublease if, at any time during this sublease, a material and substantial change in circumstances existing at the time of this sublease should occur. For the purpose of this paragraph, a "material and substantial change in circumstances" shall include but not be limited to a collective increase in the sublease payment of more than 100% over any ten (10) year period or less, or the elimination by the City Council of an authorized use for which the sublessee has in place.
- (F) Sublessor shall have the right to terminate this sublease if, at any time during this sublease, Sublessee breaches any provision of the sublease and fails to remedy the breach in accordance with Article VI. Sublessor shall not terminate sublease if Sublessee cures such breach within the cure period in Article VI.

ARTICLE 5. SUBLEASE PAYMENT

- (A) In accordance with Section III (C) of the Base Lease, Sublessee shall pay an initial payment of <u>\$200.00</u> to Sublessor and an annual payment of <u>\$100.00</u> due annually based on contract date. Said payment may be adjusted annually by the City during the term of the Sublease by majority vote of the City Council of the City of Rockwall.
- (B) Failure of sublessee to pay the annual payment as provided for in Section A shall be considered as an event of default. If Sublessee fails to pay the annual payment within thirty (30) days of receipt of notice, Sublessor may terminate this lease and take possession of any improvements on the leased premises subject to Article 6, Section N herein.

ARTICLE 6. USE OF SUBLEASED AREA

- (A) Sublessee agrees to use and maintain the Subleased Area in accordance with all City codes and regulations established by Sublessor for the Take Line area. Any violation of such regulations shall be considered a breach by Sublessee of this Agreement, for which Sublessor shall be entitled to take appropriate action if such violation is not cured. Sublessee specifically recognizes that the City of Dallas, as a third-party beneficiary, has the right to enforce the terms of this Agreement in the event of the Sublessee' breach of any of the terms contained herein.
- (B) Structures or appurtenances that shall be **prohibited** within the Subleased Area, without prior approval by Sublessor and the City of Dallas are as follows but not limited to:
 - (1) Propane tanks.
 - (2) Storage of gasoline, oils, diesel, or similar types of compounds.
 - (3) Storage of pesticides, herbicides, fungicides, or preservatives.

- (4) Use of pesticides, herbicides, fungicides, or preservatives that are not approved by the Texas Commission on Environmental Quality or US Environmental Protection Agency for use around water supplies, and on a listing approved provided by Dallas.
- (5) Storage of any hazardous materials, regardless of its nature.
- (6) Septic tanks and lateral lines (with the exception of city utilities).
- (7) Toilets.
- (8) Habitable structures.
- (9) Diving boards and slides over and/or into the lake.
- (10) Pets living quarters, livestock, maintenance of livestock or any such structure that houses or shelters livestock and/or pets, including but not limited to cattle, horses, swine, poultry.
- (11) Water wells.
- (12) Chemically preserved wood (e.g. railroad ties and telephone poles) in the water.
- (C) Prohibited activities on the lake and shore area:
 - (1) Shoreline (bank of the lake) will not be tapered, cut, smoothed, or altered in any way without a permit.
 - (2) Leased shore area will not be excavated, channeled, cut, bored, dug, filled, smoothed, or altered in any manner unless specifically permitted.
 - (3) Wheeled vehicles and all other motorized equipment are prohibited from operating on the lake bottom unless specifically authorized.
 - (4) The construction of sandy beaches on the lake bottom at the shoreline are prohibited.
 - (5) Removal of vegetation from the lake bottom at the shoreline is prohibited unless specifically authorized.
 - (6) Railroad ties on the shoreline and Take Area are prohibited.
 - (7) No dumping on the shoreline (bank of the lake) and take area of brush, leaves, bricks, logs, concrete rubble, asphalt rubble, soil, sand, gravel, rock, or any other material.
 - (8) Garbage cans and waste receptacles are prohibited anywhere in the leased area.
 - (9) No signage in the leased area unless specifically authorized.
 - (10) No business activity will be performed from within the leased area.
 - (11) No storage of personal items on the Take Area and shoreline unless specifically authorized by the City of Rockwall. Personal items includes but is not limited to boats, jet skis, rafts, watercraft, boat trailers, vehicles, campers, RVs, wood piles, lawn equipment, appliances, storage facilities, construction material, and storage of miscellaneous materials.
 - (12) Drawing lake water for personal usage such as for irrigation is prohibited without a permit issued by Dallas Water Utilities.

Additional Requirements:

- (1) All tree removals will comply with the City of Rockwall Tree Preservation Ordinance.
- (2) A permit is required for any and all types of lake dredging and lake bottom earthwork.

- (3) Sublessee will immediately remove personal items littering the lake, particularly after a storm.
- (4) No permit is required for <u>minor</u> repair or general maintenance of an authorized existing erosion control structure unless the repair or general maintenance will include different material than what was originally approved. A permit is required for modifications and alterations to existing <u>erosion control</u> structures.
- (5) All boats on the shoreline must comply with the mooring time limit as specified in the Rockwall Takeline Overlay District Zoning Ordinance.
- (6) Boats will in no way pollute lake waters from, but not limited to; bilge discharges, septic waste, fueling, cleaning, maintenance, and painting.
- (7) Sublessee must first install an approved method of erosion control before the construction of lake structures. Lake structures will not be permitted without the placement of erosion control the entire length of the subleased shoreline.
- (D) Sublessee agrees that he/she will not make nor allow to be made, any unlawful, improper or offensive use of the premises, which would be injurious to any person or property, or which would violate the laws of the United States or the State of Texas, or any ordinance(s) of the City of Rockwall or the City of Dallas that may pertain to the demised premises. In the event of a conflict between the respective ordinances and/or the provisions of the lease the most restrictive shall apply. Sublessee shall be subject to the terms and penalties associated with ordinance and regulations violations in addition to the provisions of this Sublease.
- (E) The City of Rockwall and the City of Dallas retain the right to make regular or special inspections of the Subleased Premises to ensure that it is being maintained and used in accordance with the terms of this Sublease and the Base Lease and that all terms of this Sublease and the Base Lease are being upheld. The City of Rockwall will provide written notice of a breach or violation, or noncompliance with the terms of this Sublease or the Base Lease to Sublessee. Sublessee will have ten (10) days to correct and/or abate all violations, unless otherwise agreed by the City of Rockwall. If Sublessee has commenced and is pursuing the cure of the same, then after first advising the City Council of Rockwall or its designated representatives of Sublessee's effort to cure, Sublessee may utilize an additional ten (10) days, if approved by the City of Rockwall. Failure to correct all violations in the allotted time constitutes a material breach of this Sublease.
- (F) In the event of the default after the expiration of the applicable notice and cure periods (except for the non-payment of agreed sublease), the City of Rockwall shall be entitled in addition to any other penalties or fines to assess and receive from Sublessee as liquidated damages the sum of \$500.00 per day for each day the breach remains uncured.
- (G) Failure by the City to provide the ten (10) day notice described above shall not constitute a waiver of any breach of this Sublease. Waiver of any breach of any provision of this Sublease shall not be considered as a waiver of any subsequent breach of the same or any other provision of the Sublease.
- (H) The City of Rockwall has adopted the Takeline Area Overlay District Zoning Ordinance and policies for the construction of structures and/or other improvements in the Subleased Premises. A detailed site plan for construction of structures in accordance with the Take Area Zoning Ordinance adopted June 21, 2004, must be approved by the City of Rockwall and the City of Dallas prior to construction. If improvements or structures have been constructed in the Takeline area or the shoreline prior to the execution of this Sublease, all existing noncompliance items or encroachments that are not approved must be abated prior to the execution of this sublease agreement. No structures or improvements that are in noncompliance or are encroaching will be grandfathered.

- (I) Sublessee recognizes and consents to the City of Rockwall and the City of Dallas having the right of ingress and egress to the Subleased premises for any operational or maintenance purposes upon twenty-four (24) hours advance notification to Sublessee; except that no advance notice will be required in case of an emergency or possible health and/or safety hazards.
- (J) Sublessee understands that pursuant to the Base Lease Dallas will make a reasonable effort to repair any damage resulting from Dallas accessing the Take Area for utility maintenance and/or public safety vehicles, and will restore the damaged property as nearly as possible to its condition prior to the damage created by the City of Dallas accessing the Take Area; however, if the damage is located within a dedicated easement the requirements of that easement shall govern and no additional obligations are assumed by the City of Rockwall or the City of Dallas as a result of the execution of this Sublease. Likewise, the City of Rockwall will make a reasonable effort to repair any damage resulting from the City of Rockwall accessing the Take Area for utility maintenance and/or public safety vehicles, and will restore the damaged property as nearly as possible to its condition prior to the damage created by the City of Rockwall accessing the Take Area for utility maintenance and/or public safety vehicles, and will restore the damaged property as nearly as possible to its condition prior to the damage created by the City of Rockwall accessing the Take Intervention of the additional obligations are assumed by the City of Rockwall accessing the Take Intervention of this Sublease.
- (K) Sublessee recognizes that the City of Rockwall may require easements in the future in the Subleased Area. Sublessee hereby agrees to approve future easements with the understanding that the Sublessor will make all reasonable efforts to avoid damage to existing improvements. If damage results from the use of a future easement, Sublessor will restore the damaged property as nearly as possible to its condition prior to the damage created by the Sublessor.
- (L) Sublessee recognizes that Sublessor has established specific setbacks, reservation of future easements or other development requirements unique to this Sublease. Such specific requirements are set forth in the Take Area Zoning Ordinance adopted June 21, 2004. Sublessee agrees to abide by all requirements during the term of the Sublease.
- (M) Sublessee recognizes that prior to placement of any structures and/or personal items, improvements, including, but not limited to: landscaping, construction or subgrade alterations on the Subleased Premises a construction alteration permit must first be obtained from the City of Rockwall. Such construction alteration permit will be in addition to any other permit or approval required by the City of Dallas. Time limits for completion of construction will be established at the issuance of the construction alteration permit. No construction will be considered complete and/or approved until a final inspection is conducted by the City of Rockwall and/or the City of Dallas or their appointed representatives.
- (N) If this lease is terminated for any reason stated within this agreement any structures and/or any improvements must be removed within 30 days.

ARTICLE 7. EROSION PROTECTION

(A) For all subleases, the City of Rockwall will require sublessee of HOA Areas to either completely install, or pay for the installation of, Shoreline erosion protection in accordance with Section VI of the Base Lease or Master Lease in Critical Areas, whenever such Critical Areas may arise (as defined in Section VI (A) Base Lease), before execution of the sublease. Erosion protection required under the sublease must be completed no later than twelve (12) months from the date of execution of the sublease, but prior to, or concurrent with, a sublessee's commencement of construction of any improvements. If a Critical Area arises after execution of the sublease, the City of Dallas or the City of Rockwall are not responsible for any erosion control measures required and the sublessee shall not look to the City of Dallas or the City of Rockwall for action. If any part of the subleased area becomes a Critical Area after execution of the sublease, the sublessee of a residential area may, at sublessee's option, install erosion protection in accordance with this sublease agreement and Base Lease. Erosion protection required under the sublease must be completed prior to a sublessee's commencement of construction of any improvements of any kind on the leased area, subject to the City of Rockwall's permitting process.

- (B) In areas determined to be Critical Areas or New Immediate Action Areas, as defined above (collectively referred to as "Critical Areas"), the Sublessee will be responsible for installation and maintenance of erosion control. Such required erosion protection must be completed no later than twelve (12) months from the date of execution of this Sublease, but prior to, or concurrent with, the Sublessee's commencement of construction of any improvement. If the City of Dallas has installed or performed maintenance or erosion control in any Critical Area, the Sublessee will reimburse the City of Dallas for the cost of installation and maintenance from the date of execution of the Base Lease to the later of, the date of execution of the Sublessee's sublease with the City of Rockwall, or the date of installation of the erosion control. If Dallas installed or performed maintenance or erosion control in any area that is not a Critical Area, the Sublessee will reimburse Dallas for the cost of installation and maintenance from the date of execution of the Base Lease to the date of execution of the Sublessee's sublease with the City of Rockwall (i.e. there will be no retroactive reimbursement obligations of the Sublessee in a non-Critical Area: the full extent of the erosion reimbursement obligations of the Sublessee in a non-Critical Area will be known at the time of execution of the sublease). Reimbursements can be paid in a lump sum or over a term to be determined by Dallas. Term payments will include interest charges and the term will not exceed the life of the asset. Sublessee shall assume maintenance responsibility for existing or proposed erosion control.
- (C) Sublessee may install erosion control subject to the written approval of the City of Dallas and the City of Rockwall. Sublessee will be responsible for maintenance of the installed erosion control in the same manner as set out above.
- (D) The City of Dallas and the City of Rockwall will establish a listing of types of erosion control approved for use around the Lake, based on the Bernard Johnson Report or engineering data or criteria list. The list may be expanded jointly by Dallas and the City of Rockwall should new and approved technology become available for such erosion control. If the City of Dallas or the City of Rockwall installs erosion control, it can install any type listed in the Bernard Johnson Report, or on the updated/approved listing, as it deems economically and/or environmentally feasible.
- (E) The Sublessee may reclaim lost Shoreline with the approval of the City of Rockwall and prior written approval of the City of Dallas, as determined on a case-by-case basis. Any reclamation or cut and fill in the Lake or at the Shoreline shall not reduce the usable water storage capacity or flood storage capacity of the Lake, as determined by the City of Dallas. Sublessee, or the parties performing the reclamation, will be responsible for obtaining all related permits for the reclamation, such as the U.S. Army Corps of Engineer permits.
- (F) No activities will be allowed which will increase the erosion of the Shoreline property, including any alteration of vegetation or property, as determined by the City of Dallas as described by the Bernard Johnson report.
- (G) Erosion control installations must comply with all local, state, and federal laws, regulations and requirements and shall be designed by a licensed professional engineer <u>and installed by a competent contractor with</u> <u>demonstrated experience in the installation of that system.</u>
- (H) Sublessee agrees to allow abutting Sublessee(s) to connect to the erosion protection mechanism so installed, so as not to create gaps between abutting properties in said erosion protection.

ARTICLE 8. HOLD HARMLESS

Sublessee hereby agrees to defend, indemnify and hold the City of Dallas and City of Rockwall, their respective officers, agents and employees, fully harmless from any claims, lawsuits or expenses for personal injury (including death), property damage or other harm for which damages may be recovered under law, suffered by any person or persons (including but not limited to Sublessee), that may arise out of or be occasioned by Sublessee's fault or negligence in the use, occupancy, maintenance or operation of the Subleased Premises for any purpose, or that arises out of or is occasioned by erosion control improvements installed, used or maintained by Sublessee, or by Sublessee's failure to install erosion control devices as required under the Sublease, **REGARDLESS OF WHETHER OR NOT THE NEGLIGENCE OR FAULT OF THE CITY OF DALLAS OR THE CITY OF ROCKWALL IN OPERATING OR MAINTAINING THE LAKE AREA, OR ORIGINALLY INSTALLING OR MAINTAINING ANY EXISTING EROSION CONTROL IMPROVEMENTS ASSUMED BY SUBLESSEE, OR IN DETERMINING WHAT EROSION CONTROL IMPROVEMENTS WERE APPROPRIATE, CONTRIBUTED TO THE DAMAGE OR INJURY. ARTICLE 9. COVENANT RUNNING WITH THE LAND**

- (A) This Sublessee cannot be further subleased by Sublessee. Sublessee agrees to notify in writing, Sublessor of any change in ownership of the property within five (5) days prior to closing but no later than ten (10) days of closing. This covenant shall be considered as a covenant running with the land and shall be filed for record in the deed records of Rockwall County, Texas.
- (B) It is the understanding of the parties that this Sublease contains the entire understanding of the Sublessor and Sublessee and that any change, alteration, or modification of this Sublease shall only be effective if in writing approved by both parties.
- (C) Sublessee further asserts that the Homeowner's Association (HOA) has received a summary of the Base Lease and the Takeline Area Overlay District Zoning Ordinance which is incorporated herein by reference and that he/she has read said Base Lease and understands its terms and provisions.
- (D) Sublessee will endeavor to provide Sublessor with a certificate that extends coverage under Sublessee's Homeowners Insurance Policy to the leased premises.

ARTICLE 10. SEVERABILITY

In case any one or more of the provisions contained in this Sublease shall for any reason be held to be invalid, illegal, or unenforceable in any respect, such invalidity, illegality, or unenforceability shall not affect any other provision thereof and this Sublease shall be considered as if such invalid, illegal, unenforceable provision had never been contained in this Sublease.

ARTICLE 11. MISCELLANEOUS

- (A) This sublease, its exhibits, addenda, and riders are the entire agreement of the parties concerning the sublease of the Subleased Area by Sublessor to Sublessee. There are no representations, warranties, agreements, or promises pertaining to the Subleased Area or the sublease of the Subleased Area by Sublessor to Sublessee, and Sublessee is not relying on any statements or representations of any agent of the Sublessor, that are not in this Sublease and any exhibits, addenda, and riders. This Sublease may be amended only by an instrument in writing signed by Sublessor and Sublessee.
- (B) <u>Alternative Dispute Resolution</u>. The parties agree that, prior to instituting any lawsuit or other proceeding arising from a dispute under this agreement, the parties shall first attempt to resolve the dispute by taking the steps

described in this Section. First, the dissatisfied party shall deliver to the other party a written notice substantially describing the nature of the dispute, which notice shall request a written response to be delivered to the dissatisfied party not less than five (5) days after receipt of the notice of dispute. Second, if those persons cannot or do not resolve the dispute, then the parties shall each appoint a person within each respective party, who shall then promptly meet, in person, in an effort to resolve the dispute. Third, if the dispute is not resolved after such effort, the Sublessor and Sublessee agree to mediate in good faith before filing a suit for damages.

- (C) <u>Governing Law; Venue</u>. This Agreement and all of the transactions contemplated herein shall be governed by and construed in accordance with the laws of the State of Texas. The provisions and obligations of this Agreement are performable in Rockwall County, Texas such that exclusive venue for any action arising out of this Agreement shall be in Rockwall County, Texas.
- (D) <u>Exhibits</u>. All exhibits to this Agreement are incorporated herein by reference for all purposes wherever reference is made to the same.
- (E) <u>Notices</u>. Any notice or other communication required or permitted to be given under this Agreement shall be in writing and shall be deemed to have been duly given if (i) delivered to the party at the address set forth below, (ii) deposited in the U.S. Mail, registered or certified, return receipt requested, to the address set forth below, or (iii) given to a recognized and reputable overnight delivery service, to the address set forth below:

IF TO SUBLESSEE:

City of Rockwall City Manager 385 S. Goliad Rockwall, TX 75987

WITH COPY TO:

City of Dallas ATTN: ADDRESS

IF TO SUBLESSEE

NAME OF HOA ADDRESS **EXECUTED** this the ____ day of _____, 2021.

SUBLESSOR:

CITY OF ROCKWALL

CITY MANAGER OF THE CITY OF ROCKWALL, TEXAS

<u>ACKNOWLEDGMENT</u>

THE STATE OF TEXAS§COUNTY OF DALLAS/ROCKWALL§

BEFORE ME, the, undersigned, a Notary Public in and for said County and State, on this day personally appeared ______, known to me to be the persons whose names are subscribed to the foregoing instrument and acknowledged to me that they executed the same for the purposes and consideration therein expressed.

GIVEN UNDER MY HAND AND SEAL OF OFFICE, this ____ day of _____, 202_.

NOTARY PUBLIC IN AND FOR THE STATE OF TEXAS

MY COMMISSION EXPIRES

SUBLESSEE:

HOMEOWNER'S ASSOCIATION REPRESENTATIVE

HOMEOWNER'S ASSOCIATION

ADDRESS

PHONE NUMBER

EMAIL ADDRESS

SIGNATURE

ACKNOWLEDGMENT

THE STATE OF TEXAS	§
COUNTY OF DALLAS/ROCKWALL	§

BEFORE ME, the, undersigned, a Notary Public in and for said County and State, on this day personally appeared ______, known to me to be the persons whose names are subscribed to the foregoing instrument and acknowledged to me that they executed the same for the purposes and consideration therein expressed.

GIVEN UNDER MY HAND AND SEAL OF OFFICE, this ____ day of _____, 202_.

NOTARY PUBLIC IN AND FOR THE STATE OF TEXAS

MY COMMISSION EXPIRES

EXHIBIT 'A': SURVEY OF SUBLEASED AREA

EXHIBIT 'B': APPROVED SITE PLAN

CITY OF ROCKWALL

ORDINANCE NO. <u>23-XX</u>

AN ORDINANCE OF THE CITY COUNCIL OF THE CITY OF ROCKWALL, TEXAS, AMENDING THE UNIFIED DEVELOPMENT CODE [ORDINANCE NO. 20-02] OF THE CITY OF ROCKWALL, AS HERETOFORE AMENDED, BY AMENDING ARTICLE 05, DISTRICT DEVELOPMENT STANDARDS, AS DEPCITED IN EXHIBIT 'A' OF THIS ORDINANCE; PROVIDING FOR A PENALTY OF FINE NOT TO EXCEED THE SUM OF TWO THOUSAND DOLLARS (\$2,000.00) FOR EACH OFFENSE; PROVIDING FOR A SEVERABILITY CLAUSE; PROVIDING FOR A REPEALER CLAUSE; PROVIDING FOR AN EFFECTIVE DATE.

WHEREAS, an amendment to the City of Rockwall's Unified Development Code [Ordinance No. 20-02] has been initiated by the City Council of the City of Rockwall to amend Article 05, District Development Standards, of the Unified Development Code [Ordinance No. 20-02] to allow certain Homeowner's Associations (HOA's) the ability to lease the Lake Ray Hubbard Takeline; and,

WHEREAS, the Planning and Zoning Commission of the City of Rockwall and the governing body of the City of Rockwall in compliance with the laws of the State of Texas and the ordinances of the City of Rockwall have given the requisite notices by publication and otherwise, and have held public hearings and afforded a full and fair hearing to all property owners generally and to all persons interested in and situated in the city's corporate boundaries, and the governing body in the exercise of its legislative discretion, has concluded that the Unified Development Code [Ordinance No. 20-02] should be amended as follows:

NOW, THEREFORE, BE IT ORDAINED BY THE CITY COUNCIL OF THE CITY OF ROCKWALL, TEXAS:

SECTION 1. That Article 05, *District Development Standards*, of the Unified Development Code [*Ordinance No. 20-02*] of the City of Rockwall, as heretofore amended, be and the same is hereby amended as specifically described in *Exhibit 'A'* of this ordinance;

SECTION 2. That any person, firm, or corporation violating any of the provisions of this ordinance shall be deemed guilty of a misdemeanor and upon conviction shall be punished by a penalty of fine not to exceed the sum of *Two Thousand Dollars (\$2,000.00)* for each offense and each and every day such offense shall continue shall be deemed to constitute a separate offense;

SECTION 3. That if any section, paragraph, or provision of this ordinance or the application of that section, paragraph, or provision to any person, firm, corporation or situation is for any reason judged invalid, the adjudication shall not affect any other section, paragraph, or provision of this ordinance or the application of any other section, paragraph or provision to any other person, firm, corporation or situation, nor shall adjudication affect any other section, paragraph, or provision of the Unified Development Code [Ordinance No. 20-02], and the City Council declares that it would have adopted the valid portions and applications of the ordinance without the invalid parts and to this end the provisions for this ordinance are declared to be severable;

SECTION 4. That this ordinance shall take effect immediately from and after its passage.

PASSED AND APPROVED BY THE CITY COUNCIL OF THE CITY OF ROCKWALL, TEXAS, THIS THE 2ND DAY OF OCTOBER, 2023.

Z2023-039: Articles 05; UDC Ordinance No. 23-XX; Trace Johannesen, Mayor

City of Rockwall, Texas

ATTEST:

Kristy Teague, City Secretary

APPROVED AS TO FORM:

Frank J. Garza, City Attorney

1st Reading: <u>September 18, 2023</u>

2nd Reading: <u>October 2, 2023</u>

City of Rockwall, Texas

1

Exhibit 'A' Article 05, District Development Standards, of the Unified Development Code (UDC)

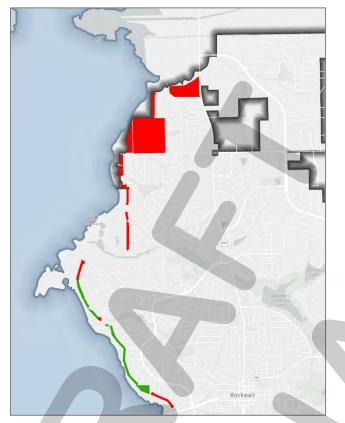
Continued on Next Page ...

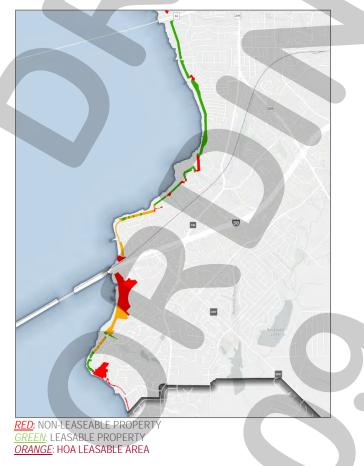
Page | 3

City of Rockwall, Texas

CITY OF ROCKWALL | UNIFIED DEVELOPMENT CODE

FIGURE 32: LAKE RAY HUBBARD TAKELINE OVERLAY (TL OV) DISTRICT MAP

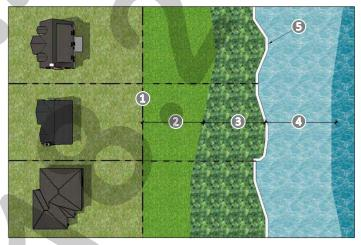




SUBSECTION 06.16: LAKE RAY HUBBARD TAKELINE OVERLAY (TL OV) DISTRICT

- (A) <u>Purpose</u>. The purpose of the Lake Ray Hubbard Takeline Overlay (TL OV) District is to permit the development of property along the shoreline of Lake Ray Hubbard under certain regulatory conditions governing permitted uses and development standards, setting forth the procedures for the development of said property, and establishing an appeal process for the development standards of the district. This zoning district has its basis in and is intended to serve as an implementation tool for the Lake Ray Hubbard Master Plan (adopted by the City of Dallas), the Lake Ray Hubbard Interlocal Agreement as approved by those municipalities comprising the Lake Cities Coalition (i.e. Garland, Rockwall, and Rowlett) and the City of Dallas, and the OURHometown Vision 2040 Comprehensive Plan. The adoption of this zoning district is intended to provide a means for the protection of water quality.
- (B) <u>Boundaries</u>. The Lake Ray Hubbard Takeline (TL OV) District includes all property that is located between the City of Dallas Takeline as shown on the boundary map for Lake Ray Hubbard (*i.e.* File 612D-1 on file in the City of Dallas Records Vault and depicted below in Figure 2632, Lake Ray Hubbard Takeline [TL OV] District Map) and the meandering of the contour line 435.5-feet sea level elevation. In addition, <u>Figure 2733</u>: Elevation Contours, shows the elevation zones used to delineate where certain land uses are permitted.

FIGURE 33: ELEVATION CONTOUR ZONES



(1); REAR PROPERTY LINE/TAKE LINE; (2): 438.0 ELEVATION ZONE; (3): 435.5 ELEVATION ZONE; (4): 425.5 ELEVATION ZONE; (5): SEAWALL;

(C) Applicability.

(1) <u>Applicable Lots</u>. The standards set forth within Subsection 06.1516, Lake Ray Hubbard Takeline Overlay (TL OV) District, shall apply only to those lots within the takeline that are zoned and used for detached, single-family residential land uses, and that either have a minimum lot width of 45-feet when measured at the front building line or a minimum width of 35-feet at the front building line when located on a curved street or cul-desac or Homeowner's Association (HOA) that are eligible to lease. The properties and Homeowner's Associations (HOA's) that are eligible to lease the takeline area are depicted in Figure

<u>2632</u>: Lake Ray Hubbard Takeline Overlay (TL OV) District Map above.

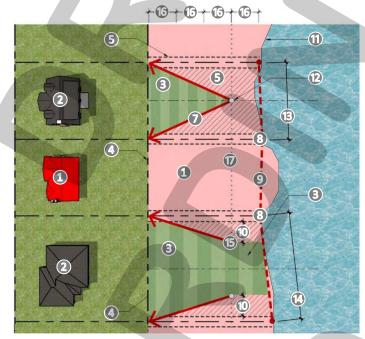
- (2) <u>Exceptions for Lots Not Meeting the Applicability Standards</u>. The City Council shall have the authority to consider special exceptions to the eligibility standards set forth within this section that apply to those lots within the Lake Ray Hubbard Takeline Overlay (TL OV) District that are zoned and used for detached, attached, or zero-lot-line single-family residential land uses and meet the minimum lot width requirements as prescribed in <u>Subsection 06.15(C)(1)</u> above.
- (D) <u>Definitions</u>. The terms used in this section shall be as defined in this Unified Development Code (UDC), the Lake Ray Hubbard Interlocal Agreement, and the sublease agreements prepared by the City of Rockwall. For specific land use definitions refer to <u>Subsection (JK)</u>, <u>Specifications for Permitted Land Uses</u>. In addition, the following terms shall be defined as follows:
 - <u>Catwalk</u>. The narrow walkway of a dock providing people access to moored watercraft.
 - (2) <u>Centerline</u>. An established line that is equidistant from the surface or sides of something (*e.g. parcel boundaries*).
 - (3) <u>*Cleat.*</u> A metal fitting with two (2) projecting pieces used to wrap a rope around to secure a watercraft in position.
 - (4) <u>Dredging</u>. The process of deepening a waterway for the sale and efficient movement of watercraft by the removal of dirt either by digging or by suction.
 - (5) <u>Habitable Structure</u>. A structure fit for human habitation usually containing amenities (*e.g. fireplace, furniture, plumbing, bathing facilities, and cooking facilities*). Structures allowed by this section shall <u>not</u> be habitable structures and may not contain such amenities.
 - (6) *Lake*. Refers to Lake Ray Hubbard.
 - (7) <u>Lake Area</u>. The City of Dallas property, known as Lake Ray Hubbard, that is normally submerged by the lake at a normal lake pool elevation (*i.e. property at or below an elevation of* 435.5-feet mean sea level).
 - (8) <u>Leased Area</u>. Means the take area that is within the corporate limits of the City of Rockwall, or where the takeline is directly adjacent to the corporate limits of the City of Rockwall.
 - (9) <u>*Lift.*</u> A temporary means of elevating a watercraft out of the water by use of a hoist.
 - (10) <u>Locker Box</u>. A secured chest fixed onto a dock used for storage of watercraft equipment.
 - (11) <u>Moor</u>. Securing a watercraft to a fixed object such as a fixed cleat on a seawall while the watercraft is still in the water.
 - (12) <u>Mooring</u>. A place where a watercraft can be tied up and secured while in the water (*e.g. a slip*) for not more than 156-consecutive hours.
 - (13) <u>Power Source Station</u>. Used as a power supply for lighting a dock just below watercraft level.

- (14) <u>Shoreline</u>. Refers to the line along the shore of the lake, established by the normal lake pool elevations (*i.e. 435.5-feet mean sea level*).
- (15) <u>Slip</u>. A watercraft's berth between two (2) piers or between finger piers.
- (16) <u>Take or Takeline Area</u>. Refers to the land owned by Dallas between the takeline and the normal lake pool elevations (*i.e.* 435.5-feet mean sea level).
- (17) <u>Treated Wood</u>. Wood treated by the impregnation or application of chemical solutions or chemical mixtures for the purpose of retarding or preventing deterioration or destruction cause by insects, fungi, bacteria, or other wood destroying organisms.
- (18) <u>View Clear Zone</u>. The area within the view preservation angle where no new structures or plantings shall exceed six (6) feet above the existing grade to maintain neighboring views.
- (19) <u>View Corridor</u>. A sight passage recognized as holding an intangible asset for a property owner and for a community due to the unique visual qualities of distant terrain, woodlands, wetlands, grasslands, skylines, and manmade lakes expressed through a view preservation angle from either a generally recognized center point or various center points along a road corridor or public view area (see Figure 28: Visual Measurements for View Corridors of Subsection (E)).
- (20) <u>View Preservation Angle</u>. The angle determined as the line extending from the center point -- or 30-foot point depending on lot size -- along the quarter distance line of the leased area extending back toward the opposite corner where the takeline area crosses the lease area's side yard (see Figure 28: Visual Measurements for View Corridors).
- (21) <u>Watercraft (or Boat)</u>. A craft for water transport. Examples of watercrafts are as follows:
 - a) <u>Motorized Boat</u>. A boat propelled by an internal combustion engine.
 - (b) <u>Sail Boat</u>. A boat with a mast and sail propelled by the wind.
- (E) Visual Measurements for View Corridors.
 - (1) <u>View Corridors</u>. View clear zones are established to protect a property owner's views of the lake and to maintain the aesthetic value of the lake's shoreline. The view clear zones for the takeline areas are established by the shoreline frontage of the takeline lease area. This measurement is determined by projecting the lease areas side yards to the normal pool elevation (*i.e. 435.5-feet mean sea level*), and connecting these two (2) points in a straight line (see Figure 2834: Visual Measurements for View Corridors). Based on this linear measurement, the view clear zones are determined by the following:
 - (a) <u>Lots That Have Less Than 100-Feet of Shoreline</u> <u>Frontage</u>. The view corridor for lots that have less than 100-feet of shoreline frontage is defined by the view preservation angle determined as the quarter distance (*i.e. 25%*) center point from the shoreline frontage line

along the centerline of the leasing property owner's side yard with the angle running from the quarter distance center point to the opposite corners where the takeline area crosses the lease area's side yard. Those areas that fall inside of the view clear zones will be restricted from any type of new improvements or plantings exceeding six (6) feet in height with the exception of boat-related uses, which will be allowed by an administrative exception in accordance with <u>Subsection (F)(2)(d)</u>.

(b) Lots That Have More 100-Feet or More Shoreline Frontage. The view corridor for lots that have 100-feet or more shoreline frontage are defined by the view preservation angle determined as the guarter distance (i.e. 25%) line projected from the shoreline frontage line extending from the leasing property owner's side yard 30feet along the quarter distance line and running from this point to the opposite corners where the takeline area crosses the lease area's side yard, and in a straight line from the 30-foot point on the guarter distance line to the shoreline frontage line. Those areas that fall inside of the view clear zones will be restricted from any type of new improvements or plantings exceeding six (6) feet in height with the exception of boat-related uses, which will be allowed by an administrative exception in accordance with Subsection (F)(2)(d).

FIGURE 34: VISUAL MEASUREMENTS FOR VIEW CORRIDORS

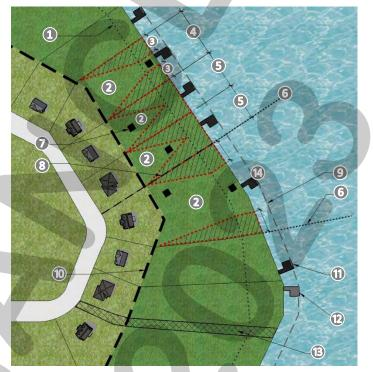


(1): SUBJECT PROPERTY'S AND ITS VIEW CORRIDOR (*PINK AREA*); (2): NEIGHBORING PROPERTY'S BUILDABLE AREA (*GREEN LINED AREA*); (3): REAR PROPERTY LINE/TAKELINE; (5): VIEW CLEAR ZONE (*LINED AREA*); (5): LEASE AREA SIDE YARD SETBACK; (7): VIEW PRESERVATION ANGLE; (3): THE INTERSECTION OF THE 435.5 ELEVATION LINE AND THE LEASE AREA'S SIDE YARD; (9): SHORELINE FRONTAGE LINE (*ESTABLISHED BY CONNECTING THE TWO* [2] (3) *POINTS IN A STRAIGHT LINE*); (0): 30-FOOT; (1): SHORELINE; (2): CENTER POINT AT THE QUARTER DISTANCE LINE; (3): A LOT WITH A SHORELINE FRONTAGE LESS THAN 100-FEET; (2): A LOT WITH A SHORELINE FRONTAGE 100-FEET OR MORE; (5): 30-FOOT POINT ON THE



QUARTER DISTANCE LINE; (5: 25% OF THE TAKELINE AREA; (7): QUARTER DISTANCE LINE.

FIGURE 35 EXAMPLES OF VISUAL MEASUREMENTS FOR VIEW CORRIDORS AND STRUCTURE PLACEMENT



(1): QUARTER DISTANCE LINE;
(2): BUILDABLE AREA;
(3): 30-FEET;
(4): A LOT WITH A SHORELINE FRONTAGE LINE 100-FEET OR MORE;
(5): A LOT WITH A SHORELINE FRONTAGE LINE LESS THAN 100-FEET;
(6): LEASE AREA'S SIDE YARD;
(7): STRUCTURE BUILT IN THE 438.0 ELEVATION ZONE;
(8): LEASE AREA'S SIDE YARD;
(9): 40-FOOT BUILDING LINE;
(9): REAR PROPERTY LINE/TAKELINE;
(10): EXISTING BOATHOUSE;
(11): BOATHOUSE ADMINISTRATIVELY BECAUSE OF DRAINAGE EASEMENT AND CLUSTERED WITH AN EXISTING BOATHOUSE;
(12): BOATHOUSE AND STRUCTURE IN THE 435.5 ELEVATION ZONE GENERALLY CENTERED IN THE LEASE AREA BEHIND THE PRIMARY STRUCTURE.

- (F) <u>General Requirements</u>. The following general requirements shall apply for all property in the takeline area.
 - <u>Number of Permitted Structures</u>. The following is the maximum number of structures that shall be permitted in each elevation zone (<u>NOTE</u>: in this case a structure is defined as any of the permitted uses specified in <u>Subsection (JK)</u>, <u>Specifications for</u> <u>Permitted Land Uses that exceeds six [6] feet in height</u>):
 - (a) <u>438.0 Elevation Zone</u>: Two (2) structures shall be permitted in the 438.0 Elevation Zone.
 - (b) <u>435.5 Elevation Zone</u>. One (1) structure shall be permitted in the 435.5 Elevation Zone.
 - (2) <u>General Location of Permitted Structures</u>. The following requirements relate to where structures should be generally located in each elevation zone (<u>NOTE</u>: in this case a structure is defined as any of the permitted uses specified in <u>Subsection</u> (<u>JK</u>), <u>Specifications for Permitted Land Uses</u> that exceeds six [6] feet in height):

- (a) <u>438.0 Elevation Zone</u>: Structures in the 438.0 Elevation Zone should be located outside of the view clear zones unless specifically permitted to be in the view clear zone by <u>Subsection (JK)</u>, <u>Specifications for Permitted Land</u> <u>Uses</u>.
- (b) <u>435.5 Elevation Zone</u>: Structures in the 435.5 Elevation Zone should be generally centered in the lease area -equal distance from both leased side yard boundary lines -- behind the primary structure on the leasing property and outside of the view clear zones unless specifically permitted to be in the view clear zone by <u>Subsection (JK)</u>, <u>Specifications for Permitted Land Uses</u>.
- (c) <u>425.5 Elevation Zone</u>: Structures located in the 425.5 Elevation Zone should be generally centered along the shoreline -- equal distance from both the leased side yard boundary lines -- behind the primary structure of the leasing property.
- (d) <u>Administrative Exception for the 435.5 & 425.5 Elevation</u> <u>Zone</u>. In cases where it is [1] not feasible to construct a structure in the center of the lease area or along the shoreline, [2] will increase the view corridor or benefit the surrounding properties by not centering a structure in the lease area, or [3] where centering the structure will create an undue hardship to the property owner leasing the lease area, the Director of Planning and Zoning or his/her designee may approve an administrative exception to allow an alternate location that is not generally centered in the lease area as long as the location for the proposed structure is outside of the view clear zone. In approving these requests, the Director of Planning and Zoning or his/her designee shall consider the impact of the proposed structure on the adjacent property owners.
- (3) <u>Building Materials</u>. The permitted building materials shall be as stipulated in <u>Subsection (JK)</u>, <u>Specifications for Permitted Land Uses</u>, and as permitted by the City Council through a Specific Use Permit (SUP); however, the use of canvas, cloth, or like materials shall be prohibited within the takeline area. In addition, loose ground materials (*e.g. sand, fill, pea gravel*) that could be used for trails, paths, play areas, active sports activities, or as exposed landscape bedding material are prohibited.
- (4) <u>Trees.</u> In order to plant or remove a tree in the takeline area, a <u>Treescape Plan</u> showing the exact location, size (*i.e. trunk* diameter and height), and common name of the tree to be planted or removed will be required to be submitted to the Parks and Recreation Department. A permit to plant or remove a tree may be approved administratively by the Director of Parks and Recreation or his/her designee, or forwarded to the Parks and Recreation Board for approval. In reviewing a request to plant or remove a tree, the following criteria shall apply:
 - (a) <u>Planting Trees</u>. Trees are permitted to be planted within the 438.0 Elevation Zone pending they are [1] not a variety specifically listed in the prohibited tree list contained in <u>Section 03</u>, <u>Tree Planting Guidelines and Requirements</u>, of Appendix C, <u>Landscaping Guidelines</u>

and Requirements, and [2] they are not located within the view clear zone outlined <u>Subsection (E)</u>, *Visual Measurements*. The Director of Parks and Recreation or his/her designee may grant an exception to allow a tree to be planted in the view clear zone where it is determined that the tree will not decrease the visibility of the lake or shoreline for the adjacent properties. In making this determination, the Director of Parks and Recreation shall consider the size of the proposed tree at maturity.

- (b) <u>Removing Trees</u>. Trees are permitted to be removed only if they are determined to be damaged or diseased, or if they create a hazardous or dangerous condition that could endanger the public health, safety or welfare of the general public.
- (5) <u>Temporary Structures on Lease Property in the Takeline Area</u>. Temporary structures (e.g. portable residential barbecue grills and ranges, trampolines, etc.) are permitted to be brought out into the takeline area providing that they are not allowed to remain in any part of the takeline area for more than 72 consecutive hours unless completely enclosed within a fenced area constructed in accordance with <u>Subsection 06.15(JK)(6)</u>. For temporary structures on unleased property in the takeline area see <u>Article III</u>, <u>Offenses Regarding the Use of the Lake Ray Hubbard Takeline</u>, of Chapter 22, <u>Miscellaneous Offenses</u> of the Municipal Code of Ordinances.

(G) Residential Sublease Agreement. A Residential Sublease Agreement is an agreement between a property owner and the City of Rockwall that grants the property owner certain rights to the exclusive use of the takeline area. A Residential Sublease Agreement shall be required to build certain structures within the takeline area. The area to be leased by a single-family property owner shall be directly contiguous to the boundaries of the property and are only permitted in the areas depicted in GREEN on Figure 32, Lake Ray Hubbard Takeline (TL OV) District Map. It shall be a violation of the zoning code to build or maintain a structure in the takeline area without a valid Residential Sublease Agreement. An owner in violation of this section shall be subject to the requirements of Section 01, Penalties, of Article 12, Enforcement, of the Unified Development Code (UDC). The following shall be the costs associated with a Residential Sublease Agreement:

Lease	Fees
New Lease (i.e. New Never Leased by Current Owner) ²	\$200.00
Annual Renewal of a Lease	\$100.00
Change of Ownership of a Valid Lease	\$50.00
Reinstatement of an Expired Lease (<i>i.e. Same</i> Property Owner) ³	\$500.00

NOTES:

- To be subject to these new fees, a lease entered into after <u>January 1,</u> <u>2021</u> will be required (*i.e. the effective date of the amendment adopting these fees*).
- A lease is considered to be new under the following circumstances: [1] the property has never had a valid lease agreement, or [2] the property had a valid lease under different ownership but that lease agreement expired prior to the current owner taking possession of the property.

- CITY OF ROCKWALL | UNIFIED DEVELOPMENT CODE
- 3: A lease is considered to be a reinstatement when it lapses or expires under the current ownership, and then the same owner requests a new lease.
- (H) Homeowner's Association (HOA) Sublease Agreement. A Homeowner's Association (HOA) Sublease Agreement is an agreement between a Homeowner's Association (HOA) and the City of Rockwall that grants the HOA certain rights to the exclusive use of the takeline area for their members. The area to be leased by the Homeowner's Association (HOA) shall be directly contiguous to the boundaries of the HOA and are only permitted in the areas depicted in ORANGE on Figure 32, Lake Ray Hubbard Takeline [TL OV] District Map. It shall be a violation of the zoning code to build or maintain a structure in the takeline area without a valid Homeowner's Association (HOA) Sublease Agreement. Homeowner's Association (HOA) in violation of this section shall be subject to the requirements of Section 01, Penalties, of Article 12, Enforcement, of the Unified Development Code (UDC). The requirements for a Homeowner's Association (HOA) Sublease Agreement are as follows:
 - (1) Site Plan. Prior to the execution of a Homeowner's Association (HOA) Sublease Agreement, the Homeowner's Association (HOA) shall submit a Site Plan to the Director of Planning and Zoning in accordance with the procedures outlined in Subsection 01.02, Submission of an Application, of Article 11, Development Applications and Review Procedures, of the Unified Development Code (UDC). The Site Plan shall show all of the Activity Areas [see Subsection (H)(2) below], the proposed improvements for these areas, the required seawalls, fixed piers and/or dock decks, private walkways, and any landscaping for the leased area. The Planning and Zoning Commission shall review the Site Plan in accordance with the procedures contained in Section 03, Site Plans, of Article 11, Development Applications and Review Procedures, of the Unified Development Code (UDC). Upon approval of a Site Plan, the approved Site Plan shall be incorporated into the Homeowner's Association (HOA) Sublease Agreement. Should the Homeowner's Association (HOA) choose to amend the Site Plan, the Site Plan shall be amended in accordance with the procedures of Subsection 03.06, Amended Site Plan, of Article 11, Development Applications and Review Procedures, of the Unified Development Code (UDC). Upon approval of an amendment to the Site Plan, a new Homeowner's Association (HOA) Sublease Agreement shall be drafted containing the Amended Site Plan and superseding the original Homeowner's Association (HOA) Sublease Agreement.
 - (2) <u>Activity Areas</u>. In lieu of the requirements of <u>Subsections</u> (F)(1), <u>Number of Permitted Structures</u>, and (F)(2), <u>General</u> <u>Location of Permitted Structures</u>, -- and as part of the required Site Plan outlined in Subsection (H)(1) above -- the Homeowner's Association (HOA) shall identify Activity Areas where improvements can/will be made within the leased area. Improvements outside of the Activity Areas -- with the exception of landscaping and private walkways -- shall be prohibited for the purpose of preserving the view corridors of the existing residential properties. The Activity Areas shall generally adhere to the following requirements:

- (a) <u>Size</u>. Activity Areas should not be larger than 50-feet by 50-feet, unless otherwise approved by the Planning and Zoning Commission. In reviewing the Activity Areas, the Planning and Zoning Commission shall consider how the proposed size affects the view corridors of the adjacent residential properties.
- (b) <u>Location</u>. Activity Areas shall be spaced so that they are a minimum of 200-feet apart, and be setback a minimum of 25-feet from the rear or side yard property line of any residential property. In addition, the Activity Areas shall be located in a manner that will create the least amount of impact to the adjacent property owners and their view corridors.
- (c) <u>Seawalls</u>. Prior to the construction of an Activity Area, a seawall, conforming to <u>Subsection (K)</u>, <u>Specifications for</u> <u>Permitted Land Uses</u>, and extending 100-feet on either side of the Activity Area, shall be required to be constructed.
- (3) <u>Fixed Piers and Dock Decks</u>. Fixed piers and dock decks, conforming to <u>Subsection (K)</u>, <u>Specifications for Permitted Land Uses</u> and spaced a minimum of 200-feet apart, are permitted along the leased area; however, a seawall, conforming to <u>Subsection (K)</u>, <u>Specifications for Permitted Land Uses</u> and extending 100-feet on either side of the fixed pier or dock deck, shall be required with the proposed improvements.
- (4) <u>Prohibited Land Uses</u>. Boathouses, as defined in <u>Subsection</u> (K), <u>Specifications for Permitted Land Uses</u>, shall be prohibited in the leased area associated with any <u>Homeowner's</u> Association (HOA) Sublease Agreement; however, in the event a boathouse existed in the leased area prior to the execution of the <u>Homeowner's</u> Association (HOA) Sublease Agreement, the HOA shall assume responsibility for the existing improvement in accordance with Subsection (H)(5) below.
- (5) <u>Existing Improvements</u>. As part of the Homeowner's Association (HOA) Sublease Agreement, the HOA shall be required to assume responsibility for any existing improvements and the maintenance of these improvements in the leased area.
- (6) <u>Fees</u>. The following shall be the costs associated with a Homeowner's Association (HOA) Sublease Agreement:

Lease	Fees
New Lease (i.e. New Never Leased by HOA) ¹	\$200.00
Annual Renewal of a Lease	\$100.00
Reinstatement of an Expired Lease (<i>i.e. Same</i> HOA) ²	\$500.00

- NOTES:
 - : A lease is considered to be new if the property has never had a valid lease agreement or if a site plan has been amended in accordance with the procedures of Subsection (H)(1).
- ²: A lease is considered to be a reinstatement when it lapses or expires, and then the Homeowner's Association (HOA) requests a new lease.
- (H)(I) <u>Permitted Uses</u>. All of the uses permitted within the Lake Ray Hubbard Takline Overlay (TL OV) District shall adhere to all other

CITY OF ROCKWALL | UNIFIED DEVELOPMENT CODE

applicable codes and **the** permitting requirements of the City of Rockwall. For a list of permitted land uses see <u>Subsection (JL)</u>, <u>Specifications for Permitted Land Uses</u>, or <u>Subsection 07.05</u>, <u>Lake</u> <u>Ray Hubbard Takeline Overlay (TL OV) District Development</u> <u>Standards</u>.

- (I)(J) Specific Use Permits (SUPs). A Specific Use Permit (SUP) may be requested for: [1] any use that is not listed in Subsection (JK), Specifications for Permitted Land Uses or [2] any structure that does not adhere to the requirements stipulated for that use or structure as required by Subsection (JK), Specifications for Permitted Land Uses; however, a request for a Specific Use Permit (SUP) cannot be requested if a dimensional, material, size, or location standard stipulated in Subsection (JK), Specifications for Permitted Land Uses, or Subsection (F), General Requirements, is expressly prohibited. In addition, no requests can be made that violate the view corridor requirements stipulated in Subsection (E), Visual Measurements. A Specific Use Permit (SUP) may be requested for water related land uses that are not specifically addressed in Subsection (JK), Specifications for Permitted Land Uses, (e.g. jet ski lift) pending the applicant provides a letter of consent from the City of Dallas prior to making the application. In considering a Specific Use Permit (SUP) request, the City Council shall consider how the proposed request [1] impacts adjacent properties, and [2] adheres to the intent of the Lake Ray Hubbard Takeline Overlay (TL OV) District.
- (J)(K) <u>Specifications for Permitted Land Uses</u>. See <u>Subsection 07.05</u>, <u>Lake Ray Hubbard Takeline Overlay (TL OV) District Development</u> <u>Standards</u>, for a summary of the development standards for each of the following conditional uses.
 - (1) Barbecue Pit.
 - (a) <u>Definition</u>. A <u>barbecue pit</u> is a permanent fireplace structure over which meat, poultry and other foods are roasted (for <u>Fire Pit</u> see <u>Subsection 06.15(JK)(9)</u>).
 - (b) <u>Prerequisites</u>. A barbecue pit may only be constructed on a property that has a valid *Residential Sublease* Agreement from the City of Rockwall.
 - (c) <u>Elevation Zone</u>. A barbecue pit shall be allowed in the following zones:
 - (1) <u>438.0</u>: Permitted.
 - (2) <u>435.5</u>: Not Permitted.
 - (3) <u>425.5</u>: Not Permitted.
 - (d) <u>Conditional Use Standards</u>. A barbecue pit can only be fueled by charcoal and wood products, and shall not be fueled by any permanently buried gas products (*i.e. natural gas or propane*).
 - (e) <u>Construction Standards</u>.
 - (1) <u>Building Materials</u>. A barbecue pit must be constructed utilizing a combination of natural stone, brick, concrete, and/or iron grating.
 - (2) <u>Height</u>. A barbecue pit shall not exceed a maximum of six (6) feet in height.
 - (3) <u>Size</u>. A barbecue pit shall not be smaller than a minimum size of three (3) feet in length by three (3)

feet in width; however, a *barbecue pit* should not exceed a maximum size of eight (8) feet in length by three (3) feet in width.

- (f) <u>Setback Requirements</u>. A barbecue pit must adhere to the following setbacks:
 - (1) Takeline Setback: 0-Feet
 - (2) Leased Side Yard Setback: 6-Feet
- (g) Additional Requirements.
 - (1) <u>Earth Work</u>. Earth work required for the construction of a barbecue pit must comply with the erosion control standards set forth in the *Interlocal Lease* Agreement.
 - (2) <u>Compliance with Applicable Codes</u>. A barbecue pit must comply with all other applicable City of Rockwall codes.
- (h) Visual Representation.



③: A MINIMUM AND MAXIMUM OF THREE (3) FEET IN LENGTH; ②: A MINIMUM OF THREE (3) FEET AND A MAXIMUM OF EIGHT (8) FEET IN WIDTH; ③: A MAXIMUM OF SIX (6) FEET;

- (2) <u>Boathouse</u>.
 - (a) <u>Definition</u>. A <u>boathouse</u> is a roofed structure affixed to the end of an adjoining *fixed pier*, with a main waterside opening, containing an operating boatlift, and which is built to house and protect a watercraft and boat related equipment.
 - (b) <u>Prerequisites</u>. A boathouse may only be constructed on a property that has a valid Residential Sublease Agreement from the City of Rockwall, has constructed a seawall along the entire length of the shoreline within the leased area, and has constructed a fixed pier.
 - (c) <u>Conditional Use Standards</u>. Boathouses are used for storing boats that have a fuel efficiency rating greater than 95%; however, boathouses may also be used to store

sailboats. *Boathouses* will not be used for storing any other type of items except boats and boat-related equipment. In addition, *Boathouses* shall not be used as a habitable dwelling structure, or shelter for domestic or wild animals. All *boathouses* shall be designed to discourage swimming, be durable, and have a base foundation construction of approved piling piers placed to a depth decided by a structural engineer; however, a *boathouse* shall not be designed to prevent public access to an area of water. Accessories placed on the flat surface of a *boathouse* or catwalk must be placed in an orderly manner that allows for the safe movement of people.

- (d) <u>Elevation Zone</u>. A boathouse shall be allowed in the following zones:
 - (1) <u>438.0</u>: Not Permitted.
 - (2) <u>435.5</u>: Not Permitted.
 - (3) <u>425.5</u>: Permitted.
- (e) Construction Standards.
 - (1) Building Materials. All boathouse constructed below the 437.0-foot mean sea level contour shall use only pilings and materials approved by the City of Rockwall and the City of Dallas. *Boathouses* shall be constructed utilizing composite materials (e.g. wood composite or synthetic wood where natural timber fibers are mixed with high-tech plastic materials) -- products equivalent to Trex brand are preferred -- for decking, galvanized metal/iron/steel or aluminum (with a minimum color rating of AAMA 2604) for the support posts, all aforementioned materials and cedar or iron wood for the roof beams, and standing seam metal for the roof with a prefinished color. Support posts may be wrapped in composite material. Water repellant sealants shall not be used to treat any cedar or ironwood used for roof beams. All fasteners binding materials together must be made out of stainless steel.
 - (2) <u>Height</u>. A boathouse shall be a minimum of 16-feet and a maximum of 21-feet in height as measured from the top of the fixed pier's catwalk to the vertex of the *boathouse's* cupola; however, in no case should a *boathouse* exceed one (1) story in height.
 - (3) <u>Size</u>. The footprint of the exterior sides of a *boathouse* will measure a minimum of eight (8) feet in width by 30-feet in length and a maximum of 12-feet in width and 30-feet in length. *Boathouses* shall not extend more that 40-linear feet into the water as measured from the normal pool elevation of the shoreline (*i.e.* 435.5).
 - (4) <u>Roof.</u> A boathouse will have a hip roof with either: [1] one (1) cupola with a hip roof centered at the top of the main hip roof, or [2] two (2) cupolas each with hip roofs at either end of the top of the main hip roof. Cupolas will be designed to allow updraft air and winds to vent outward, and shall measure three (3)



feet by four (4) feet. All *boathouse* roofs shall be built with a minimum of a 2:1 roof pitch and will not have an overhang greater than 18-inches. *Boathouses* shall not incorporate a deck or platform.

(5) <u>Lighting</u>. Interior lighting for a *boathouse* will be directed downward from the ceiling of the structure and at the stored watercraft. Exterior lighting for a *boathouse* will be directed downwards toward the fixed pier with light fixtures incorporated either into the roof's overhang or the structure's columns. Lighting shall not hinder an adjacent property owner's lake views, negatively impact surrounding residents with unwanted brightness or glare, or interfere with the safety of the traveling public.

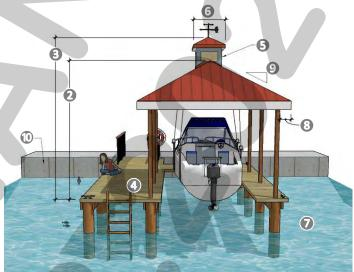
(6) Additional Construction Standards.

- (a) <u>Deck Ladder</u>. A deck ladder is permitted to be constructed inside a *boathouse*.
- (b) <u>Storage Unit</u>. A boathouse can incorporate one (1) storage unit measuring 72-inches in length by 20-inches in depth by 20-inches in height. Storage units shall be placed on the outer dockside, and shall only be used for storing boat-related equipment. The storage of fossil fuels and/or hazardous materials is prohibited.
- (c) <u>Boat or Watercraft Lift(s)</u>. A boathouse must incorporate either one (1) regular boat lift or two (2) personal watercraft boat lifts. All boat or watercraft lifts must be able to hoist a watercraft above the 438.0-foot mean sea level contour, and be maintained in good operating condition. All watercrafts must be stored under the roof of the *boathouse*.
- (d) <u>Pilings</u>. The approved pilings used to support a boathouse must be built up to at least 17-inches above the normal pool elevation of 435.5-feet mean sea level. Vertical rub rails are required on all concrete piers and pilings.
- (e) <u>Catwalks</u>. The flat floor surface or catwalk for all structures must be no more and no less than 18-inches above the normal pool elevation of 435.5-feet mean sea level.
- (f) <u>Safety Reflectors</u>. All structures shall be designed with safety reflectors to be clearly visible on three (3) sides on the main waterside of the end of the structure. Safety reflectors are required on either side of the main waterside end and the two (2) sides at a minimum increment of ten (10) feet starting at the structure's main waterside end and working back to the shoreline. Safety reflectors will be white, blue, or red and no less than three (3) inches in diameter or square in size, kept clean, firmly attached to the structure, and maintained in good condition.

- (7) <u>Location</u>. All boathouses are required to be located in the water of the Lake. View corridor restrictions do not apply to boathouses; however, a boathouse should generally be located in line with the primary structure on the leasing property (*i.e. generally* centered on the lot). Boathouses shall not be designed to prevent or restrict public access to any portion of water within the Lake.
- (f) <u>Setback Requirements</u>. A boathouse must adhere to the following setbacks:
 - (1) Takeline Setback: 0-feet
 - (2) Leased Side Yard Setback: 10-feet
 - (3) Maximum Distance from Seawall: 40-feet
- (g) Additional Requirements.
 - (1) Dredging. Dredging of the lake area is allowed for the berthing of a motorized boat into a boathouse provided that the dredging does not exacerbate shoreline erosion, lake siltation, water quality degradation, wetlands instability, or the integrity of any built structure, and the dredged channel is maintained for boating maneuverability to a depth of 425.0-feet mean sea level and a width area allowable for safe boating maneuverability. Property authorization to dredge must be obtained from the City of Rockwall, City of Dallas, US Army Corps of Engineers, and the Texas Parks and Wildlife Department. Disposal of dredging materials must be handled by a licensed establishment, properly treated and disposed of at an offsite location or disposed onsite only as part of land reclamation working under the City of Dallas guidelines and supervision.
 - (2) <u>Compliance with Applicable Codes</u>. A boathouse must comply with all other applicable City of Rockwall codes.
 - (3) <u>Address</u>. All *boathouses* shall have a residential street address sign with six (6) inch black letters on a white background displayed outwards towards the main body of the *Lake* to be recognizable for waterside public safety and emergency personnel.
 - (4) <u>Easement Protection</u>. No boathouse shall encroach into an existing or identified future easement, rightof-way, access road, or path.
- (h) Visual Representation.

Continued on Next Page ...





(2): 40-FOOT MAXIMUM; (2): 13-FOOT MINIMUM TO 18-FOOT MAXIMUM; (2): 16-FOOT MINIMUM TO 21-FOOT MAXIMUM; (2): CATWALK (UNDERSTRUCTURE TO BE ABOVE THE 437.0-FOOT ELEVATION); (3): CUPOLA; (3): THREE (3) FEET BY FOUR (4) FEET; (2): 435.5-FOOT NORMAL POOL ELEVATION; (3): 1.5-FOOT MAXIMUM OVERHANG; (3): 2:1 ROOF PITCH (HIP ROOF ONLY); (1): SEAWALL

(3) Covered Patio.

- (a) <u>Definition</u>. A <u>covered patio</u> is a standalone structure that provides shade and/or rain coverage for a patio or deck. Covered patios have a solid roof.
- (b) <u>Prerequisites</u>. A covered patio may only be constructed on a property that has a valid *Residential Sublease* Agreement from the City of Rockwall and -- when constructing in the 435.5 Elevation Zone -- that has constructed a seawall along the entire length of the shoreline within the leased area.
- (c) <u>*Elevation Zone.*</u> A *covered patio* shall be allowed in the following zones:
 - (1) <u>438.0</u>: Permitted.
 - (2) <u>435.5</u>: Permitted (*if a Seawall has been constructed*).
 - (3) 425.5: Not Permitted.

- CITY OF ROCKWALL | UNIFIED DEVELOPMENT CODE
- (d) <u>Conditional Use Standards</u>. A covered patio shall not be used as a habitable dwelling structure, storage facility, or shelter for domestic or wild animals.
- (e) Construction Standards.
 - (1) <u>Building Materials</u>. A covered patio must be constructed utilizing cedar, redwood, ironwood, composite materials (e.g. wood composite or synthetic wood where natural timber fibers are mixed with a high-tech plastic material), or metal. The roof of the structure should generally match the color of the roof on the primary structure, and be constructed using clay tiles, standing seam metal, slate shingles, concrete shingles, or ceramic shingles. Canvas, cloth, or mesh attachments to the structure shall be prohibited.
 - (2) <u>Height</u>. A covered patio shall not exceed a maximum height of 15-feet or one (1) story, and the roof shall not be used as a deck or lookout. The height shall be measured from grade to the mid-point of the pitched roof.
 - (3) <u>Size</u>. A covered patio shall not exceed a maximum size of 12-feet by 20-feet or 240 SF.
 - (4) <u>Roof.</u> A covered patio will have a hip or gable roof with either: [1] one (1) cupola with a hip roof centered at the top of the main hip roof, or [2] a clerestory built into the center of the main hip roof. Cupolas and clerestories will be designed to allow updraft air and winds to vent outward, and shall be proportional to the main roof. All covered patios should be built with a minimum of a 4:1 roof pitch. The roof shall not have an overhang greater than 18-inches.
 - (5) <u>Location</u>. A covered patio located within the 435.5 Elevation Zone shall generally be located in line with the primary structure on the leasing property. Covered patios shall not be placed in the view clear zone of a neighbor's view corridor.
- (f) <u>Setback Requirements</u>. A covered patio must adhere to the following setbacks:
 - (1) <u>Takeline Setback</u>: 6-Feet (from the Concrete Cap of the Seawall)
 - (2) Leased Side Yard Setback: 20-Feet
- (g) Additional Requirements.
 - (1) <u>Earth Work</u>. Earth work required for the construction of a *covered patio* must comply with the erosion control standards set forth in the *Interlocal Lease* Agreement.
 - (2) <u>Compliance with Applicable Codes</u>. A covered patio must comply with all other applicable City of Rockwall codes.
 - (3) <u>Emergency Response</u>. The covered patio shall not be located in an area where it would block public safety personnel and their vehicles from accessing

or responding to emergencies or clearing the shoreline.

(h) Visual Representation.



 1: CUPOLA OR CLERESTORY;
 2: 4:1 MINIMUM ROOF PITCH;
 3: 18-INCHES MAXIMUM OVERHANG;
 15-FEET MAXIMUM HEIGHT;
 20-FEET MAXIMUM;

(4) <u>Deck</u>.

- (a) <u>Definition</u>. A <u>deck</u> is a roofless structure anchored to the ground that consists of planks running in a horizontal pattern and creating a flat surface area.
- (b) <u>Prerequisites</u>. A deck may only be constructed on a property that has a valid Residential Sublease Agreement from the City of Rockwall and -- when constructing in the 435.5 Elevation Zone -- that has constructed a seawall along the entire length of the shoreline within the leased area.
- (c) <u>Elevation Zone</u>. A deck shall be allowed in the following zones:
 - (1) <u>438.0</u>: Permitted.
 - (2) $\overline{\underline{435.5}}$: Permitted (if a Seawall has been constructed).
 - (3) <u>425.5</u>: Not Permitted (see Dock Deck in <u>Subsection</u> 06.15(JK)(5)).
- (d) <u>Conditional Use Standards</u>. A deck shall not incorporate walls or other none transparent structures to function as handrails or counter space.
- (e) Construction Standards.
 - <u>Building Materials</u>. A deck must be constructed of composite materials (e.g. wood composite or synthetic wood where natural timber fibers are mixed with a high-tech plastic material). Handrails incorporated into a deck in the 438.0 Elevation Zone shall be made of wrought iron or decorative metal. Handrails are <u>not</u> permitted in the 435.5 Elevation Zone.
 - (2) <u>Height</u>. A deck shall not exceed a maximum height of 24-inches above grade.
 - (3) <u>Size</u>. A deck shall not exceed a maximum area of 1,000 SF.

- (4) <u>Location</u>. A deck located within the 435.5 Elevation Zone shall generally be located in line with the primary structure on the leasing property. Decks shall not be placed in the view clear zone of a neighbor's view corridor.
- (5) *Foundation*. A *deck* shall be anchored into the ground using concrete posts and footings as a foundation appropriate for the load and size of the proposed *deck*.
- (f) <u>Setback Requirements</u>. A deck must adhere to the following setbacks:
 - (1) Takeline Setback: 0-Feet
 - (2) Leased Side Yard Setback: 20-Feet
- (g) Additional Requirements.
 - (1) <u>Earth Work</u>. Earth work required for the construction of a *deck* must comply with the erosion control standards set forth in the *Interlocal Lease* Agreement.
 - (2) <u>Compliance with Applicable Codes</u>. A deck must comply with all other applicable City of Rockwall codes.
 - (3) <u>Emergency Response</u>. The deck shall not be located in an area where it would block public safety personnel and their vehicles from accessing or responding to emergencies or clearing the shoreline.
- (h) Visual Representation.

3

ค

(2): WROUGHT IRON OR DECORATIVE METAL; (2): MAXIMUM OF 24-INCHES OR TWO (2) FEET ABOVE GRADE; (3): (L) X (W) SHALL NOT BE GREATER THAN 1,000 SF; (3): CONCRETE POSTS AND FOOTINGS FOR FOUNDATION; (5): COMPOSITE DECKING MATERIALS.

- (5) <u>Dock Deck</u>.
 - (a) <u>Definition</u>. A <u>dock deck</u> is a flat floor surface area built over the water adjoining the end of a *fixed pier*.
 - (b) <u>Prerequisites</u>. A dock deck may only be constructed on a property that has a valid Residential Sublease Agreement from the City of Rockwall, has constructed a seawall along the entire length of the shoreline within the leased area, and has constructed fixed pier.
 - (c) <u>Elevation Zone</u>. A dock deck shall be allowed in the following zones:

- (1) <u>438.0</u>: Not Permitted.
- (2) <u>435.5</u>: Not Permitted.
- (3) <u>425.5</u>: Permitted.
- (d) Conditional Use Standards. Items that can be securely attached to the edge of a *dock deck* include the following: [1] a personal watercraft swing lift, [2] benches, [3] dock deck lighting that is either embedded in or on a pole, [4] locker box, and/or [5] power source station. A table may also be placed on the edge or in the center of a *dock deck*. A watercraft is only allowed to moor at any portion of a dock deck for no more that 156-consecutive hours during any given week. All dock decks shall be designed to discourage swimming, be durable, and have a base foundation construction of approved piling piers placed to a depth decided by a structural engineer; however, a dock deck shall not be designed to prevent public access to an area of water. Dock decks shall also be designed to be clearly visible during all seasons of the year and fluctuations in pool elevation of the Lake. Accessories placed on the flat surface of a *dock deck* or catwalk must be placed in an orderly manner that allows for the safe movement of people.
- (e) Construction Standards.
 - (1) Building Materials. The catwalk and/or dock deck and any benches built on these structures shall utilize only composite materials (e.g. wood composite or synthetic wood where natural timber fibers are mixed with a high-tech plastic material). Any railings built on a dock deck shall be constructed of composite materials (e.g. wood composite or synthetic wood where natural timber fibers are mixed with a high-tech plastic material) or steel tubing railings. Dock decks above 437.0 feet mean sea level are required to be constructed of metal pilings, concrete pilings, or plastic PVC pilings. Dock decks constructed below 437.0 feet mean sea level must use only pilings and materials approved by the City of Dallas as specified in the City of Dallas' Construction Permit Application Lake Structures Lake Ray Hubbard. All pilings shall be engineered and approved to handle the pressures, stresses, and loads applicable to lakefront conditions. The exterior color of all *dock decks* shall be a neutral or earth tone color and be subject to approval by the Planning and Zoning Department at the time of building permit. All fasteners binding materials together must be made of stainless steel. Water repellant sealants shall not be used.
 - (2) <u>Height</u>. No pole structures incorporated into a *dock deck* shall be higher than eight (8) feet above the flat floor surface with no more than four (4) pole structures allowed.
 - (3) <u>Size</u>. The footprint of the exterior sides of a *dock deck* adjoining a fixed pier shall be a minimum of eight (8) feet by ten (10) feet (*i.e. 80 SF*) and a maximum of 12-feet by 30-feet (*i.e. 360 SF*). *Dock*

decks shall not extend more that 40-linear feet into the water as measured from the normal pool elevation of the shoreline (*i.e.* 435.5).

- (4) <u>Lighting</u>. Lighting shall not hinder an adjacent property owner's lake views, negatively impact surrounding residents with unwanted brightness or glare, or interfere with the safety of the traveling public. Safety lighting may be placed onto the interior edges of the flat floor surface of a *dock deck* at ten (10) foot increments, with the cover housing the lighting source no higher than six (6) inches. Two (2) light post structures with a maximum height of eight (8) feet can be placed along the periphery of a *dock deck*.
- (5) Additional Construction Standards.
 - (a) <u>Pilings</u>. The approved pilings used to support a boathouse must be built up to at least 17-inches above the normal pool elevation of 435.5-feet mean sea level. Vertical rub rails are required on all concrete piers and pilings.
 - (b) <u>Catwalks</u>. The flat floor surface or catwalk for all structures must be no more and no less than 18-inches above the normal pool elevation of 435.5-feet mean sea level.
 - (c) <u>Safety Reflectors</u>. All structures shall be designed with safety reflectors to be clearly visible on three (3) sides on the main waterside of the end of the structure. Safety reflectors are required on either side of the main waterside end and the two (2) sides at a minimum increment of ten (10) feet starting at the structure's main waterside end and working back to the shoreline. Safety reflectors will be white, blue, or red and no less than three (3) inches in diameter or square in size, kept clean, firmly attached to the structure, and maintained in good condition.
- (6) <u>Location</u>. View corridor restrictions do not apply to dock decks. Dock decks shall not be allowed on land.
- (f) <u>Setback Requirements</u>. A dock deck must adhere to the following setbacks:
 - (1) Takeline Setback: 0-feet
 - (2) Leased Side Yard Setback: 10-feet
 - (3) Maximum Distance from Seawall: 40-feet
- (g) Additional Requirements.
 - (1) <u>Dredging</u>. Dredging of the lake area is allowed for the berthing of a motorized boat into a dock deck provided that the dredging does not exacerbate shoreline erosion, lake siltation, water quality degradation, wetlands instability, or the integrity of any built structure, and the dredged channel is maintained for boating maneuverability to a depth of 425.0-feet mean sea level and a width area

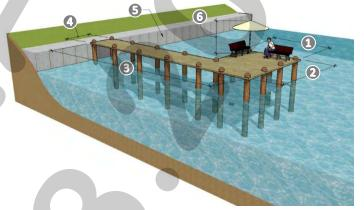


CITY OF ROCKWALL | UNIFIED DEVELOPMENT CODE

allowable for safe boating maneuverability. Property authorization to dredge must be obtained from the City of Rockwall, City of Dallas, US Army Corps of Engineers, and the Texas Parks and Wildlife Department. Disposal of dredging materials must be handled by a licensed establishment, properly treated and disposed of at an offsite location or disposed onsite only as part of land reclamation working under the City of Dallas guidelines and supervision.

- (2) <u>Compliance with Applicable Codes</u>. A dock deck must comply with all other applicable City of Rockwall codes.
- (3) <u>Address</u>. All dock decks shall have a residential street address sign with six (6) inch black letters on a white background displayed outwards towards the main body of the Lake to be recognizable for waterside public safety and emergency personnel.
- (4) <u>Easement Protection</u>. No dock deck shall encroach into an existing or identified future easement, rightof-way, access road, or path.

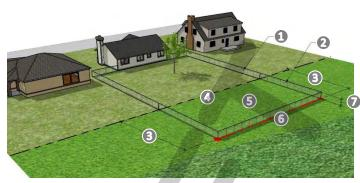
(h) Visual Representation.



MINIMUM OF TEN (10) FEET AND A MAXIMUM OF 30-FEET;
 MINIMUM OF EIGHT (8) FEET AND A MAXIMUM OF 12-FEET;
 : 40-FOOT MAXIMUM;
 : SIX (6) FOOT MAXIMUM;
 : SEAWALL;
 : EIGHT (8) FOOT MAXIMUM;

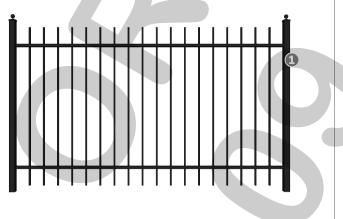
- (6) <u>Fence</u>.
 - (a) <u>Definition</u>. A <u>fence</u> is a barrier, railing, or other upright structure, enclosing a specific area to mark a boundary or control access.
 - (b) <u>Prerequisites</u>. A fence may only be constructed on a property that has a valid *Residential Sublease Agreement* from the City of Rockwall.
 - (c) <u>Elevation Zone</u>. A fence shall be allowed in the following zones:
 - (1) <u>438.0</u>: Permitted.
 - (2) <u>435.5</u>: Not Permitted.
 - (3) <u>425.5</u>: Not Permitted.
 - (d) <u>Conditional Use Standards</u>. A fence shall only be allowed to enclose an area beginning at the Takeline corners (*i.e.* the rear property line corners of the property leasing the

take area), extending 45-feet along the lease line, and connecting the two (2) points in a straight line (*see example below*).



(2): EXISTING RESIDENTIAL FENCE ON THE LEASING PROPERTY; (2): WROUGHT IRON OR BLACK TUBLAR STEEL FENCE; (3): MAXIMUM OF 45-FEET ALONG THE LEASE LINE OF THE TAKELINE; (2): REAR PROPERTY LINE/BEGINNING OF THE TAKELINE; (5): 438.0 ELEVATION ZONE; (6): THE STRAIGHT-LINE CONNECTION BETWEEN THE TWO (2), 45-FOOT POINTS; (7): MAXIMUM OF 48-INCHES OR FOUR (4) FEET.

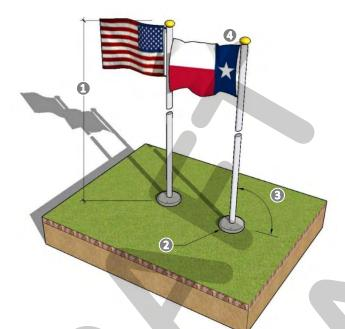
- (e) <u>Construction Standards</u>.
 - <u>Building Materials</u>. A fence shall <u>only</u> be constructed of wrought iron or black tubular steel.
 - (2) <u>Height</u>. A fence shall not exceed a maximum height of 48-inches from grade.
 - (3) <u>Location</u>. A fence shall not be placed in the view clear zone of a neighbor's view corridor.
- (f) <u>Setback Requirements</u>. A fence must adhere to the following setbacks:
 - (1) Takeline Setback: 0-Feet
 - (2) Leased Side Yard Setback: 0-Feet
- (g) Additional Requirements.
 - (1) <u>Earth Work</u>. Earth work required for the construction of a *fence* must comply with the erosion control standards set forth in the *Interlocal Lease* Agreement.
 - (2) <u>Compliance with Applicable Codes</u>. A fence must comply with all other applicable City of Rockwall codes.
- (h) Visual Representation



- 1 : FOUR (4) FOOT WROUGHT IRON FENCE
- (7) <u>Flagpole</u>.
 - (a) <u>Definition</u>. A <u>flagpole</u> is an upright pole or staff, constructed at a 90-degree angle to the finished grade, which is used to raise a flag.
 - (b) <u>Prerequisites</u>. A flagpole may only be constructed on a property that has a valid Residential Sublease Agreement from the City of Rockwall and -- when constructing in the 435.5 Elevation Zone -- that has constructed a seawall along the entire length of the shoreline within the leased area.
 - (c) <u>Elevation Zone</u>. A flagpole shall be allowed in the following zones:
 - (1) <u>438.0</u>: Permitted.
 - (2) <u>435.5</u>: Permitted (*if a Seawall has been constructed*).
 - (3) <u>425.5</u>: Not Permitted.
 - (d) <u>Conditional Use Standards</u>. A maximum of two (2) flagpoles, with one (1) flag on each pole shall be permitted within a lease area. The United States of America and State of Texas flags measuring a maximum of six (6) feet by four (4) feet will be the only flags permitted to be flown along the takeline. Lighting in association with a flagpole shall be prohibited.
 - (e) Construction Standards.
 - (1) <u>Building Materials</u>. A flagpole shall <u>only</u> be constructed of either stainless steel or aluminum.
 - (2) <u>Height</u>. A flagpole shall not exceed a maximum height of 20-feet from grade.
 - (3) <u>Size</u>. At the ground base a *flagpole* shall measure a minimum size of five (5) inches and a maximum size of eight (8) inches.
 - (4) <u>Location</u>. A flagpole located within the 435.5 Elevation Zone shall generally be located in line with the primary structure on the leasing property. Flagpoles shall not be placed in the view clear zone of a neighbor's view corridor.
 - (f) <u>Setback Requirements</u>. A flagpole must adhere to the following setbacks:
 - (1) Takeline Setback: 0-Feet
 - (2) Leased Side Yard Setback: 6-Feet
 - (g) Additional Requirements.
 - (1) <u>Earth Work</u>. Earth work required for the construction of a *flagpole* must comply with the erosion control standards set forth in the *Interlocal Lease Agreement*.
 - (2) <u>Compliance with Applicable Codes</u>. A flagpole must comply with all other applicable City of Rockwall codes.
 - (3) <u>Emergency Response</u>. The flagpole shall not be located in an area where it would block public safety

personnel and their vehicles from accessing or responding to emergencies or clearing the shoreline.

(h) Visual Representation.



(■): MAXIMUM OF 20-FEET FROM GRADE; (■): AT THE BASE THE FLAGPOLE CAN BE A MINIMUM OF FIVE (5) INCEHS AND A MAXIMUM OF EIGHT (8) INCHES; (■): MAINTAINED TO BE 90-DEGREES FROM GRADE; (■): FLAGPOLES ARE PERMITTED ONE (1) FLAG A MAXIMUM OF FOUR (4) FEET BY SIX (6) FEET;

- (8) Fixed Pier.
 - (a) <u>Definition</u>. A <u>fixed pier</u> is a structure with a catwalk that extends from the shoreline out into the body of water with the structure being used to moor and land watercraft.
 - (b) <u>Prerequisites</u>. A fixed pier may only be constructed on a property that has a valid *Residential Sublease Agreement* from the City of Rockwall, and has constructed a *seawall* along the entire length of the shoreline within the leased area.
 - (c) <u>Elevation Zone</u>. A fixed pier shall be allowed in the following zones:
 - (1) <u>438.0</u>: Not Permitted.
 - (2) <u>435.5</u>: Not Permitted.
 - (3) <u>425.5</u>: Permitted.
 - (d) <u>Conditional Use Standards</u>. Each eligible property adjacent to the takeline will be permitted one (1) fixed pier with an adjoining dock deck and/or boathouse. *Fixed piers* can be designed to be in an 'l', 'T', 'L' or 'U' shape (see <u>Subsection 06.15(JK)(8)(h)</u>). Items that can be securely attached to the edge of a *dock deck* include the following: [1] a personal watercraft swing lift, [2] benches, [3] cleats, [4] dock lighting, [5] locker box, and/or [6] power source station. A watercraft is only allowed to moor at any portion of a *fixed pier* for no more that 156-consecutive hours during any given week. All *fixed pier* shall be designed to discourage swimming, be durable, and have a base foundation construction of approved piling piers



CITY OF ROCKWALL | UNIFIED DEVELOPMENT CODE

placed to a depth decided by a structural engineer; however, a *fixed pier* shall not be designed to prevent public access to an area of water. *Fixed piers* shall also be designed to be clearly visible during all seasons of the year and fluctuations in pool elevation of the *Lake*. Accessories placed on the flat surface of a catwalk of a *fixed pier* must be placed in an orderly manner that allows for the safe movement of people.

(e) Construction Standards.

(1) Building Materials. The catwalk and any benches built on these structures shall utilize only composite materials (e.g. wood composite or synthetic wood where natural timber fibers are mixed with a hightech plastic material). Any railings built on a fixed pier shall be constructed of composite materials (e.g. wood composite or synthetic wood where natural timber fibers are mixed with a high-tech plastic material) or steel tubing railings. Fixed piers above 437.0 feet mean sea level are required to be constructed of metal pilings, concrete pilings, or plastic PVC pilings. Fixed piers constructed below 437.0 feet mean sea level must use only pilings and materials approved by the City of Dallas as specified in the City of Dallas' Construction Permit Application Lake Structures Lake Ray Hubbard. All pilings shall be engineered and approved to handle the pressures, stresses, and loads applicable to lakefront conditions. The exterior color of all fixed piers shall be a neutral or earth tone color and be subject to approval by the Planning and Zoning Department at the time of building permit. All fasteners binding materials together must be made of stainless steel. Water repellant sealants shall not be used.

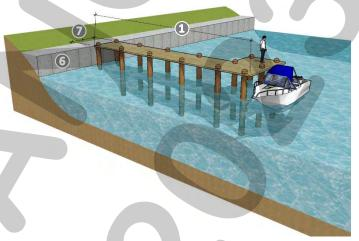
(2) <u>Height</u>. No pole structures incorporated into a *fixed pier* shall be higher than eight (8) feet above the flat floor surface with no more than two (2) pole structures allowed.

- (3) <u>Size</u>. The catwalk of a *fixed pier* will be a maximum of six (6) feet in width, as measured at a 90-degree angle to the main *fixed pier*'s length, and will not enclose any portion of the water to allow the free movement of water underneath. *Fixed piers* shall not extend more than 40-linear feet into the water as measured from the normal pool elevation of the shoreline (*i.e.* 435.5).
- (4) <u>Lighting</u>. Lighting shall not hinder an adjacent property owner's lake views, negatively impact surrounding residents with unwanted brightness or glare, or interfere with the safety of the traveling public. Safety lighting may be placed onto the interior edges of the flat floor surface of the catwalk of a *fixed pier* at ten (10) foot increments, with the cover housing the lighting source no higher than six (6) inches. Two (2) light post structures with a

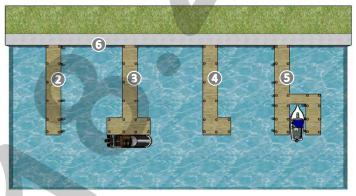
maximum height of eight (8) feet can be placed at the end of a *fixed pier*.

- (5) Additional Construction Standards.
 - (a) <u>Pilings</u>. The approved pilings used to support a boathouse must be built up to at least 17-inches above the normal pool elevation of 435.5-feet mean sea level. Vertical rub rails are required on all concrete piers and pilings.
 - (b) <u>Catwalks</u>. The catwalk of a fixed pier will be allowed within nine (9) feet of the normal pool elevation of 435.5-feet mean sea level. The flat floor surface or catwalk for all structures must be no more and no less than 18-inches above the normal pool elevation of 435.5-feet mean sea level.
 - (c) <u>Safety Reflectors</u>. All structures shall be designed with safety reflectors to be clearly visible on three (3) sides on the main waterside end of the end of the structure. Safety reflectors are required on either side of the main waterside end and the two (2) sides at a minimum increment of ten (10) feet starting at the structure's main waterside end and working back to the shoreline. Safety reflectors will be white, blue, or red and no less than three (3) inches in diameter or square in size, kept clean, firmly attached to the structure, and maintained in good condition.
- (6) <u>Location</u>. View corridor restrictions do not apply to *fixed piers*.
- f) <u>Setback Requirements</u>. A fixed pier must adhere to the following setbacks:
 - (1) <u>Takeline Setback</u>: 0-feet
 - (2) Leased Side Yard Setback: 10-feet
 - (3) <u>Maximum Distance from Seawall</u>: 40-feet
- (g) Additional Requirements.
 - (1) Dredging. Dredging of the lake area is allowed for the berthing of a motorized boat into a *fixed pier* provided that the dredging does not exacerbate shoreline erosion, lake siltation, water quality degradation, wetlands instability, or the integrity of any built structure, and the dredged channel is maintained for boating maneuverability to a depth of 425.0-feet mean sea level and a width area allowable for safe boating maneuverability. Property authorization to dredge must be obtained from the City of Rockwall, City of Dallas, US Army Corps of Engineers, and the Texas Parks and Wildlife Department. Disposal of dredging materials must be handled by a licensed establishment, properly treated and disposed of at an offsite location or disposed onsite only as part of land reclamation working under the City of Dallas guidelines and supervision.

- (2) <u>Compliance with Applicable Codes</u>. A fixed pier must comply with all other applicable City of Rockwall codes.
- (3) <u>Address</u>. All fixed pier shall have a residential street address sign with six (6) inch black letters on a white background displayed outwards towards the main body of the *Lake* to be recognizable for waterside public safety and emergency personnel.
- (4) <u>Easement Protection</u>. No fixed pier shall encroach into an existing or identified future easement, rightof-way, access road, or path.
- (h) Visual Representation.



1: 40-FOOT MAXIMUM; 2: PIER IN AN 1' SHAPE; 3: PIER IN 'T' SHAPE; 4: PIER IN A 'L' SHAPE; 5: PIER IN A 'U' SHAPE; 6: SEAWALL; 7: SIX (6) FOOT MAXIMUM



(9) <u>Fire Rit</u>.

- (a) <u>Definition</u>. A <u>fire pit</u> is a permanent fireplace that is dug into the ground or is in a freestanding structure in which a contained fire is made.
- (b) <u>Prerequisites</u>. A fire pit may only be constructed on a property that has a valid *Residential Sublease Agreement* from the City of Rockwall.
- (c) <u>Elevation Zone</u>. A fire pit shall be allowed in the following zones:
 - (1) <u>438.0</u>: Permitted.
 - (2) <u>435.5</u>: Permitted (*if a Seawall has been constructed*).
 - (3) <u>425.5</u>: Not Permitted.

- (d) <u>Conditional Use Standards</u>. A fire pit can only be fueled by charcoal and wood products, and shall not be fueled by any permanently buried gas products (*i.e. natural gas* or propane).
- (e) Construction Standards.
 - <u>Building Materials</u>. The surround (*i.e. the area used to contain the fire*) for a *fire pit* must be constructed utilizing a combination of natural stone, brick, and/or concrete.
 - (2) <u>Height</u>. A fire pit shall not exceed a maximum of 36inches in height.
 - (3) <u>Size</u>. A fire pit shall not be smaller than a minimum size of three (3) feet in length by three (3) feet in width; however, a fire pit should not exceed a maximum size of five (5) feet in length by five (5) feet in width.
- (f) <u>Setback Requirements</u>. A fire pit must adhere to the following setbacks:
 - (1) Takeline Setback: 0-Feet
 - (2) Leased Side Yard Setback: 6-Feet
- (g) Additional Requirements.
 - (1) <u>Earth Work</u>. Earth work required for the construction of a fire pit must comply with the erosion control standards set forth in the Interlocal Lease Agreement.
 - (2) <u>Compliance with Applicable Codes</u>. A fire pit must comply with all other applicable City of Rockwall codes.
- (h) Visual Representation.



(1): NATURAL STONE, BRICK, AND/OR CONCRETE; (2): MINIMUM SIZE OF THREE (3) FEET BY THREE (3) FEET AND A MAXIMUM SIZE OF FIVE (5) FEET BY FIVE (5) FEET; (3): MAXIMUM HIEGHT OF 36-INCHES OR THREE (3) FEET.

- (10) <u>Gazebo</u>.
 - (a) <u>Definition</u>. A <u>gazebo</u> is a permanent stand-alone structure with a roof and trellis structure open on all sides with places for sitting.



CITY OF ROCKWALL | UNIFIED DEVELOPMENT CODE

- (b) <u>Prerequisites</u>. A gazebo may only be constructed on a property that has a valid Residential Sublease Agreement from the City of Rockwall and -- when constructing in the 435.5 Elevation Zone -- that has constructed a seawall along the entire length of the shoreline within the leased area.
- (c) <u>*Elevation Zone.*</u> A *gazebo* shall be allowed in the following zones:
 - (1) <u>438.0</u>: Permitted.
 - (2) $\overline{435.5}$: Permitted (*if a Seawall has been constructed*).
 - (3) <u>425.5</u>: Not Permitted.
- (d) <u>Conditional Use Standards</u>. A gazebo shall not be used as a habitable dwelling structure, storage facility, deck, or shelter for domestic or wild animals.
- (e) Construction Standards.
 - (1) <u>Building Materials</u>. A gazebo built in the 438.0 Elevation Zone must be constructed utilizing cedar, redwood, ironwood, composite materials (e.g. wood composite or synthetic wood where natural timber fibers are mixed with a high-tech plastic material), or metal. The side trellis of the gazebo may be built using wood; however, canvas, cloth, or mesh attachments to the structure shall be prohibited. A gazebo built in the 435.5 Elevation Zone shall only be built out of composite materials (e.g. wood composite or synthetic wood where natural timber fibers are mixed with a high-tech plastic material), or metal. A gazebo will be constructed using steel reinforced concrete piers.
 - (2) <u>Height</u>. A gazebo shall not exceed a maximum height of 15-feet without a clerestory and 18-feet with a clerestory/cupola. The height of the gazebo shall be measured from grade to the vertex of the gazebo's main roof or clerestory/cupola roof. In either case a gazebo shall not be larger than one (1) story or incorporate a balcony.
 - (3) <u>Size</u>. A gazebo shall not exceed a maximum size of 12-feet by 12-feet or 144 SF.
 - (4) <u>Roof</u>. The roof of the gazebo shall be a hipped roof, gable roof, or hip and/or gable roof with or without a clerestory/cupola, and have a slope of 2:1. The roof shall not have an overhang greater than 18-inches. In addition, the roof of the gazebo can match the roof of the primary structure on the leasing property; otherwise, the roof shall be built out of a prefinished standing seam galvanized metal roof. If a clerestory/cupola is incorporated it shall be centered at the top of the main hip roof.
 - (5) <u>Location</u>. A gazebo located within the 435.5 Elevation Zone shall generally be located in line with the primary structure on the leasing property. Gazebos shall not be placed in the view clear zone of a neighbor's view corridor.

- (f) <u>Setback Requirements</u>. A gazebo must adhere to the following setbacks:
 - (1) Takeline Setback: 0-Feet
 - (2) Leased Side Yard Setback: 20-Feet
- (g) Additional Requirements.
 - (1) <u>Earth Work</u>. Earth work required for the construction of a gazebo must comply with the erosion control standards set forth in the Interlocal Lease Agreement.
 - (2) <u>Compliance with Applicable Codes</u>. A gazebo must comply with all other applicable City of Rockwall codes.
 - (3) <u>Emergency Response</u>. The gazebo shall not be located in an area where it would block public safety personnel and their vehicles from accessing or responding to emergencies or clearing the shoreline.
- (h) Visual Representation.



(1): CUPOLA OR CLERESTORY; (2): 2:1 MINIMUM ROOF PITCH; (3): 1.5-FOOT MAXIMUM OVERHANG; (2): 18-FEET MAXIMUM HEIGHT WITH A CUPOLA OR CLERESTORY AND 15-FEET WITHOUT A CUPOLA OR CLERESTORY; (5): 12-FEET MAXIMUM; (6): ROOF CAN MATCH THE PRIMARY STRUCTURE OTHERWISE THE ROOF SHALL BE STANDING SEAM METAL.

- (11) Landing and Stairs.
 - (a) <u>Definition</u>. A <u>landing</u> is the area of a floor near the top or bottom step of a stair. A <u>stair</u> is a set of steps leading from one floor of an area to another.
 - (b) <u>Prerequisites</u>. A landing and stairs may only be constructed on a property that has a valid Residential Sublease Agreement from the City of Rockwall and -when constructing in the 435.5 or 425.5 Elevation Zones -- that has constructed a seawall along the entire length of the shoreline within the leased area.
 - (c) <u>Elevation Zone</u>. A landing and stairs shall be allowed in the following zones:
 - (1) <u>438.0</u>: Permitted.
 - (2) 435.5: Permitted (if a Seawall has been constructed).
 - (3) 425.5: Permitted (if a Seawall has been constructed).

<u>NOTE</u>: A landing and stairs located in the 425.5 Elevation Zone is permitted beside the lake but not upon or over the lake.

- (d) <u>Conditional Use Standards</u>. A landing and stairs shall be allowed to be constructed in conjunction with a retaining wall if the retaining wall exceeds three (3) feet in height measured from the adjacent grade to the top of the wall.
- (e) Construction Standards.
 - <u>Building Materials</u>. A landing and stairs shall be constructed of wrought iron or black tubular steel, natural stone, brick, and/or concrete.
 - (2) <u>Height</u>. A landing and stairs shall not exceed the height of the adjacent retaining wall,
 - 3) <u>Size</u>. A landing and stairs shall be limited to eight (8) feet by eight (8) feet measured at the top of the adjacent retaining wall and the staircase shall be parallel to the retaining wall with a maximum width of a six (6) foot projection from the wall.
 - (4) <u>Location</u>. A landing and stairs shall not be placed in the view clear zone of a neighbor's view corridor.
 - <u>Setback Requirements</u>. A landing and stairs must adhere to the following setbacks:
 - (1) <u>Takeline Setback</u>: 0-Feet
 - (2) Leased Side Yard Setback: 5-Feet
- (g) Additional Requirements.
 - (1) <u>Earth Work</u>. Earth work required for the construction of a *landing and stairs* must comply with the erosion control standards set forth in the *Interlocal Lease* Agreement.
 - (2) <u>Compliance with Applicable Codes</u>. A landing and stairs must comply with all other applicable City of Rockwall codes.
- (h) Visual Representation.



TOP VIEW.



(2): MINIMUM OF EIGHT (8) FOOT BY EIGHT (8) FOOT LANDING; (2): VARIABLE LENGTH STAIRCASE; (3): WROUGHT IRON OR BLACK TUBLAR STEEL; (4): NATURAL STONE, BRICK, OR CONCRETE MATCHING THE RETAINING WALL; (5): VARIABLE HEIGHT BUT A MINIMUM OF THREE (3) FEET: (5): MAXIMUM OF SIX (6) FEET.

- (12) Landscaping and Retaining Walls.
 - (a) <u>Definition</u>. <u>Landscaping</u> is the minor modification or altering of the surrounding takeline area terrain and shoreline with trees, shrubs, ground cover, and native stone or interlocking retaining walls.
 - (b) <u>Prerequisites</u>. Landscaping and retaining walls may only be constructed on a property that has a valid *Residential* Sublease Agreement from the City of Rockwall.
 - (c) <u>Elevation Zone</u>. Landscaping and retaining walls shall be allowed in the following zones:
 - (1) <u>438.0</u>: Permitted.
 - (2) <u>435.5</u>: Permitted.
 - (3) <u>425.5</u>: Not Permitted.

<u>NOTE</u>: Remedial *landscaping* in the 425.5 Zone is permitted when the intent is to maintain the integrity of the shoreline. This will require the approval of the Director of Parks and Recreation.

- (d) <u>Conditional Use Standards</u>. Landscaping and retaining walls shall compliment and be integrated into the existing woodlands, wetlands, and general aesthetic of the takeline area. Landscaping shall not consist of hedge or shrub rows, or any plantings that may restrict views or lead to the silitation and/or erosion of the shoreline. The use of pesticides, herbicides, fungicides, or preservatives is <u>strictly prohibited</u>. All landscaping must comply with the requirements of <u>Article 08</u>, Landscaping and Fence <u>Standards</u>, of the Unified Development Code (UDC). For information regarding planting or removing trees see Subsection (F)(4) above.
- (e) Construction Standards.
 - (1) <u>Building Materials</u>. Retaining walls shall be finished in native stone and will only be allowed in the 438.0 Elevation Zone and the 435.5 Elevation Zone. The use of mulch is prohibited in all zones with the exception of the 438.0 Elevation Zone. The use of

CITY OF ROCKWALL | UNIFIED DEVELOPMENT CODE

railroad ties, treated wood, pea gravel -- with the exception of using it as a base --, and brick shall be prohibited.

- (2) <u>Height</u>. Retaining walls as part of landscaping will be limited to less than three (3) feet.
- (3) <u>Location</u>. Landscaping and retaining walls shall not hinder the view clear zone of an adjacent neighbor's view corridor. Landscaping shall not exceed six (6) feet in height in the view clear zone.
- (f) <u>Setback Requirements</u>. Retaining walls must adhere to the following setbacks:
 - (1) Takeline Setback: 0-Feet
 - (2) Leased Side Yard Setback: 6-Feet
- (g) Additional Requirements.
 - (1) <u>Earth Work</u>. Earth work required for the construction of landscaping and retaining walls must comply with the erosion control standards set forth in the Interlocal Lease Agreement.
 - <u>Compliance with Applicable Codes</u>. Landscaping and retaining walls must comply with all other applicable City of Rockwall codes.
 - (3) <u>Emergency Response</u>. Landscaping and retaining walls shall not be located in an area where it would block public safety personnel and their vehicles from accessing or responding to emergencies or clearing the shoreline.
- (13) Municipal Utilities.
 - (a) <u>Definition</u>. <u>Municipal utilities</u> represent all local utilities that consist of cable lines, pipelines, and wiring already existing and planned running through the take area used by both the local community and the region's communities to facilitate the distribution and collection of communications, water, electricity, natural gas, and waste byproducts.
 - (b) <u>Elevation Zone</u>. Municipal utilities shall be allowed in the following zones:
 - (1) <u>438.0</u>: Permitted.
 - (2) <u>435.5</u>: Permitted.
 - (3) <u>425.5</u>: Permitted.
 - (c) <u>Conditional Use Standards</u>. All municipal utilities' infrastructure is permitted within the take area. *Municipal utilities* shall be placed underground.
 - (d) <u>Setback Requirements</u>. Municipal utilities must adhere to the following setbacks:
 - (1) <u>Takeline Setback</u>: 0-Feet
 - (2) Leased Side Yard Setback: 0-Feet
 - (e) Additional Requirements.
 - <u>Compliance with Applicable Codes</u>. Municipal utilities must comply with all other applicable City of Rockwall codes.

(14) Outdoor Lighting.

- (a) <u>Definition</u>. <u>Outdoor lighting</u> is a structure or system of structures, fixtures, and/or devices used to provide artificial nighttime lighting over a defined broad area, on buildings and monuments, on docks for safety, and to emphasize landscaping but not directed to the detriment of the traveling public or surrounding residents in the light's path.
- (b) <u>Prerequisites</u>. Outdoor lighting may only be constructed on a property that has a valid *Residential Sublease Agreement* from the City of Rockwall.
- (c) <u>Elevation Zone</u>. Outdoor lighting shall be allowed in the following zones:
 - (1) <u>438.0</u>: Permitted.
 - (2) <u>435.5</u>: Not Permitted.
 - (3) <u>425.5</u>: Not Permitted.

<u>NOTE</u>: Catwalk lighting in the 425.5 Elevation Zone is the only permitted outdoor lighting allowed below the 438.0 Elevation Zone.

- (d) <u>Conditional Use Standards</u>. Systems and structures associated with outdoor lighting include artificial landscape lighting, dock lighting, monument lighting, and flood lights. Cobra and florescent light fixtures are <u>not</u> allowed on poled structures. All lights are to have shields which deflect light downward. The operation of search or spot lighting shall be prohibited.
- Photometric Plan. A photometric plan describing compliance with the provisions of Article 07, *Performance* Standards, of the Unified Development Code (UDC) shall be submitted to the Director of Planning and Zoning or his/her designee prior to the issuance of a building permit for outdoor lighting. This plan shall be prepared by an appropriate lighting professional (e.g. lighting engineer, architect, or other qualified lighting designer). Upon installation of the lighting, the lighting professional shall provide a letter certifying that the lighting is installed in accordance with the approved photometric plan. The Director of Planning and Zoning, or his/her designee, shall have the authority to interpret and determine compliance with the photometric plan and the Unified Development Code (UDC). The Planning and Zoning Commission may grant an exception to the provisions of the Unified Development Code (UDC) when strict compliance with the requirements of this section will result in substantial financial hardship or inequity, so long as such exception is without harm to the public. Decisions of the Planning and Zoning Commission may be appealed to the City Council in accordance with the procedures outline in Section 09, Exceptions and Variances, of Article 11, Development Applications and Review Procedures, of the Unified Development Code (UDC).
- f) <u>Construction Standards</u>.

- <u>Building Materials</u>. Outdoor lighting poles must be constructed of aluminum or steel. Wood and/or concrete poles are prohibited.
- (2) <u>Height</u>. The height of outdoor lighting shall range from light fixtures embedded into a catwalk periphery to a 12-foot maximum for post structures on land for broader illumination. Poled outdoor light fixtures within the 438.0 Elevation Zone should be no taller than one-third (1/3) the distance to a neighboring property and should not exceed 12-feet.
- (3) <u>Location</u>. Outdoor lighting fixtures shall not be placed in the view clear zone of a neighbor's view corridor; however, view corridor restrictions do not apply for outdoor lighting associated with boathouses, dock decks, or fixed piers except as described for each use due to brightness and glare to surrounding neighbors and the traveling public.
- (g) <u>Setback Requirements</u>. Outdoor lighting must adhere to the following setbacks:
 - (1) Takeline Setback: 0-Feet
 - (2) Leased Side Yard Setback: 20-Feet
- (h) Additional Requirements.
 - (1) <u>Earth Work</u>. Earth work required for the construction of *outdoor lighting* must comply with the erosion control standards set forth in the *Interlocal Lease* Agreement.
 - (2) <u>Compliance with Applicable Codes</u>. Outdoor lighting must comply with all other applicable City of Rockwall codes.
 - (3) <u>Municipal or Government Installed Lighting</u>. Outdoor lighting installed by and/or for a governmental agency for a public benefit that is used for activities for the public benefit (*e.g. rights-of-way, ball fields, airports, and/or parks*) shall be exempted from the requirements of this section; however, parking lot lighting for these activities shall meet the requirements of the Unified Development Code (UDC).

(15) <u>Patio</u>.

- (a) <u>Definition</u>. A <u>patio</u> is a paved, tiled, or rocked outdoor area that is generally used for dining or recreation.
- (b) <u>Prerequisites</u>. A patio may only be constructed on a property that has a valid *Residential Sublease Agreement* from the City of Rockwall.
- (c) <u>Elevation Zone</u>. A patio shall be allowed in the following zones:
 - (1) <u>438.0</u>: Permitted.
 - (2) <u>435.5</u>: Permitted.
 - (3) <u>425.5</u>: Not Permitted.
- (d) <u>Conditional Use Standards</u>. A patio shall not incorporate walls or other none transparent structures to function as handrails or counter space.

(e) Construction Standards.

- <u>Building Materials</u>. A patio must be constructed with natural stone. Handrails incorporated into a patio in the 438.0 Elevation Zone shall be made of wrought iron or decorative metal. Handrails are <u>not</u> permitted in the 435.5 Elevation Zone.
- (2) <u>Height</u>. A patio shall not exceed a maximum height of 12-inches above grade.
- (3) <u>Size</u>. A patio shall not exceed a maximum area of 1,000 SF.
- (4) <u>Location</u>. Patios shall not be placed in the view clear zone of a neighbor's view corridor.
- (f) <u>Setback Requirements</u>. A patio must adhere to the following setbacks:
 - (1) Takeline Setback: 0-Feet
 - (2) Leased Side Yard Setback: 20-Feet
- (g) Additional Requirements.
 - (1) <u>Earth Work</u>. Earth work required for the construction of a *patio* must comply with the erosion control standards set forth in the *Interlocal Lease* Agreement.
 - (2) <u>Compliance with Applicable Codes</u>. A patio must comply with all other applicable City of Rockwall codes.
 - (3) <u>Emergency Response</u>. The patio shall not be located in an area where it would block public safety personnel and their vehicles from accessing or responding to emergencies or clearing the shoreline.
- (h) Visual Representation.



(1): NATURAL STONE; (2): WROUGHT IRON OR BLACK TUBLAR STEEL; (3): MAXIMUM OF 12-INCHES OR ONE (1) FOOT; (3): PATIO AREA SHALL NOT BE GREATER THAN 1,000 SF

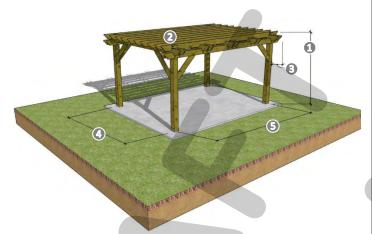
- (16) <u>Pergola</u>.
 - (a) <u>Definition</u>. A <u>pergola</u> is a stand along structure consisting of parallel columns supporting an open roof of girders and cross rafters.
 - (b) <u>Prerequisites</u>. A pergola may only be constructed on a property that has a valid Residential Sublease Agreement from the City of Rockwall and -- when constructing in the

CITY OF ROCKWALL | UNIFIED DEVELOPMENT CODE

435.5 Elevation Zone -- that has constructed a *seawall* along the entire length of the shoreline within the leased area.

- (c) <u>*Elevation Zone.*</u> A *pergola* shall be allowed in the following zones:
 - (1) <u>438.0</u>: Permitted.
 - (2) 435.5: Permitted (if a Seawall has been constructed).
 - (3) <u>425.5</u>: Not Permitted.
- (d) <u>Conditional Use Standards</u>. A pergola shall not be used as a habitable dwelling structure, storage facility, or shelter for domestic or wild animals.
- (e) Construction Standards.
 - (1) <u>Building Materials</u>. A pergola constructed within the 438.0 Elevation Zone must be constructed utilizing cedar, redwood, ironwood, composite materials (e.g. wood composite or synthetic wood where natural timber fibers are mixed with a high-tech plastic material), or metal. A pergola constructed within the 435.5 Elevation Zone must be constructed using composite materials (e.g. wood composite or synthetic wood where natural timber fibers are mixed with a high-tech plastic or synthetic wood where natural timber fibers are mixed with a high-tech plastic material) or metal. Canvas, cloth, or mesh attachments to the structure shall be prohibited.
 - (2) <u>Height</u>. A pergola shall not exceed a maximum height of 12-feet or one (1) story, and the roof shall not be used as a deck or lookout. The height shall be measured from grade to the highest point of the structure.
 - (3) <u>Size</u>. A pergola shall not exceed a maximum size of 12-feet by 20-feet or 240 SF.
 - (4) <u>*Roof.*</u> The roof of the *pergola* shall not have an overhang greater than 18-inches.
 - (5) <u>Location</u>. A pergola located within the 435.5 Elevation Zone shall generally be located in line with the primary structure on the leasing property. Pergolas shall not be placed in the view clear zone of a neighbor's view corridor.
- (f) <u>Setback Requirements</u>. A pergola must adhere to the following setbacks:
 - (1) <u>Takeline Setback</u>: 0-Feet
 - (2) Leased Side Yard Setback: 20-Feet
- (g) Additional Requirements.
 - (1) <u>Earth Work</u>. Earth work required for the construction of a *pergola* must comply with the erosion control standards set forth in the *Interlocal Lease Agreement*.
 - (2) <u>Compliance with Applicable Codes</u>. A pergola must comply with all other applicable City of Rockwall codes.

- (3) <u>Emergency Response</u>. The pergola shall not be located in an area where it would block public safety personnel and their vehicles from accessing or responding to emergencies or clearing the shoreline.
- (h) Visual Representation.

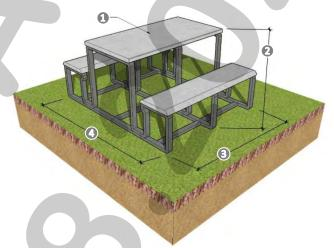


12-FOOT MAXIMUM HEIGHT: 2: OPEN ROOF OF GIRDERS OR RAFTERS: 3:
 1.5-FOOT MAXIMUM OVERHANG; 12-FOOT MAXIMUM; 5: 20-FOOT MAXIMUM;
 ROOF CAN MATCH THE PRIMARY STRUCTURE OTHERWISE THE ROOF SHALL BE STANDING SEAM METAL.

- (17) Picnic Table.
 - (a) <u>Definition</u>. A <u>picnic table</u> is a permanent outdoor structure used for outdoor dining.
 - (b) <u>Prerequisites</u>. A picnic table may only be constructed on a property that has a valid <u>Residential</u> Sublease Agreement from the City of Rockwall.
 - (c) <u>Elevation Zone</u>. A picnic table shall be allowed in the following zones:
 - (1) *438.0*: Permitted.
 - (2) <u>435.5</u>: Permitted.
 - (3) <u>425.5</u>: Not Permitted.
 - (d) <u>Conditional Use Standards</u>. A picnic table must be a minimum of 12-feet from a barbecue pit or fire pit, and shall be open to the air (*i.e. no roof covering*) unless combined with a covered patio or pergola. A picnic table shall be built on level terrain.
 - (e) Construction Standards.
 - <u>Building Materials</u>. The surface area of the *picnic* table shall be constructed out of concrete, brick, or native stone. *Picnic tables* constructed with wood shall be prohibited.
 - (2) <u>Height</u>. A picnic table shall not exceed a maximum of 36-inches in height.
 - (3) <u>Size</u>. A picnic table shall not exceed a maximum size of ten (10) feet in length by eight (8) feet in width.
 - (4) <u>Location</u>. A picnic table located within the 435.5 Elevation Zone shall generally be located in line with the primary structure on the leasing property. Picnic

tables shall not be placed in the view clear zone of a neighbor's view corridor.

- (f) <u>Setback Requirements</u>. A picnic table must adhere to the following setbacks:
 - (1) <u>Takeline Setback</u>: 0-Feet
 - (2) Leased Side Yard Setback: 6-Feet
- (g) Additional Requirements.
 - (1) <u>Earth Work</u>. Earth work required for the construction of a *picnic table* must comply with the erosion control standards set forth in the *Interlocal Lease* Agreement.
 - (2) <u>Compliance with Applicable Codes</u>. A picnic table must comply with all other applicable City of Rockwall codes.
 - (3) <u>Emergency Response</u>. The picnic table shall not be located in an area where it would block public safety personnel and their vehicles from accessing or responding to emergencies or clearing the shoreline.
- (h) Visual Representation.



(2): SURFACE OF THE PICNIC TABLE SHALL BE CONCRETE, BRICK, OR NATIVE STONE; (2): NOT TO EXCEED 36-INCHES OR THREE (3) FEET; (3): EIGHT (8) FOOT MAXIMUM; (4): TEN (10) FOOT MAXIMUM.

- (18) Private Play Structure.
 - (a) <u>Definition</u>. A <u>private play structure</u> is a permanent outdoor structure used by children for play, which is installed by the private property owner.
 - (b) <u>Prerequisites</u>. A private play structure may only be constructed on a property that has a valid *Residential Sublease Agreement* from the City of Rockwall.
 - (c) <u>Elevation Zone</u>. A private play structure shall be allowed in the following zones:
 - (1) <u>438.0</u>: Permitted.
 - (2) <u>435.5</u>: Not Permitted.
 - (3) <u>425.5</u>: Not Permitted.
 - (d) <u>Conditional Use Standards</u>. A private play structure can consist of arched ladders, vertical ladders, horizontal

ladders, clatter bridge, timber structures, slides, fort and slide playset, climbers, play walls, play climbers, play pods, moon houses, jungle gyms, see-saws, merry-gorounds, domes, rocket riders, tire swings, buoy balls, monkey bars, drums, chin-up bars, trampoline and rock walls; however, sandboxes and/or sand play areas shall *not* be permitted.

- (e) Construction Standards.
 - (1) <u>Building Materials</u>. A private play structure shall be built out of aluminum, galvanized steel, rubber, and/or water-resistant wood; however, railroad ties and treated lumber are prohibited. The exterior color of a private play structure should blend and incorporate the same hues and tones of the surrounding landscaping.
 - (2) <u>Height</u>. A private play structure shall not exceed a maximum of eight (8) feet in height.
 - (3) <u>Size</u>. All *private play structures* will be situated in a collected area that is a maximum of 1,000 SF in area.
 - (4) <u>Location</u>. Private play structures shall not be placed in the view clear zone of a neighbor's view corridor.
- (f) <u>Setback Requirements</u>. A private play structures must adhere to the following setbacks:
 - (1) Takeline Setback: 0-Feet
 - (2) Leased Side Yard Setback: 20-Feet
- (g) Additional Requirements.
 - (1) <u>Earth Work</u>. Earth work required for the construction of a private play structures must comply with the erosion control standards set forth in the Interlocal Lease Agreement.
 - (2) <u>Compliance with Applicable Codes</u>. A private play structure must comply with all other applicable City of Rockwall codes.
 - (3) <u>Emergency Response</u>. The private play structure shall not be located in an area where it would block public safety personnel and their vehicles from accessing or responding to emergencies or clearing the shoreline.
- (h) Visual Representation.

Continued on Next Page ...



(3): MAXIMUM OF EIGHT (8) FEET IN HEIGHT; (2): TOTAL SQUARE FOOTAGE SHALL NOT EXCEED A MAXIMUM OF 1,000 SF; (3): EXTERIOR COLOR SHOULD BLEND WITH THE SURROUNDING LANDSCAPING.

(19) Private Utilities.

- (a) <u>Definition</u>. <u>Private utilities</u> are a system of underground cable line, pipelines, and wiring installed by the leasing property owner to maintain and operate improvements in the take area.
- (b) <u>Prerequisites</u>. Private utilities may only be constructed on a property that has a valid Residential Sublease Agreement from the City of Rockwall.
- (c) <u>Elevation Zone</u>. Private utilities shall be allowed in the following zones:
 - (1) *438.0*: Permitted.
 - (2) <u>435.5</u>: Permitted.
 - (3) <u>425.5</u>: Not Permitted.
- (d) <u>Conditional Use Standards</u>. Private utilities are required to be buried in accordance with Chapter 38, Subdivisions, of the City of Rockwall's Municipal Code of Ordinances. <u>No</u> overhead private utility lines are permitted in the lease area. Private utilities containing natural gas, propane, gasoline, oil, diesel, or similar types of compounds shall not be permitted within the lease area. No part of any On-Site Sanitary Sewer System (OSSF) or any other private wastewater system or appurtenances shall be permitted within the lease area.
- (e) Construction Standards.
 - <u>Building Materials</u>. Private utilities shall <u>only</u> be constructed out of materials permitted by the City's Engineering Department.
 - (2) <u>Location</u>. Private utilities within 20-feet of the normal pool elevation shoreline (*i.e.* 435.5) shall be built to handle load factors associated with emergency and service vehicles. Private utilities containing electricity and communication lines built into structures over the water shall not be allowed below the 436.5-foot mean sea level elevation.

CITY OF ROCKWALL | UNIFIED DEVELOPMENT CODE

- (f) <u>Setback Requirements</u>. Private utilities must adhere to the following setbacks:
 - (1) <u>Takeline Setback</u>: 0-Feet
 - (2) Leased Side Yard Setback: 0-Feet
- (g) Additional Requirements.
 - (1) <u>Earth Work</u>. Earth work required for the construction of *private utilities* must comply with the erosion control standards set forth in the *Interlocal Lease* Agreement.
 - (2) <u>Compliance with Applicable Codes</u>. A private utility must comply with all other applicable City of Rockwall codes.
 - (3) <u>Damage to the System</u>. Any damage or destruction to any private utility by public safety, utility, maintenance, or inspection personnel and/or their vehicles will be the responsibility of the leasing property owner.
- (20) <u>Private Walkways</u>.
 - (a) <u>Definition</u>. <u>Private walkways</u> can be a single path or a network of paths installed by the leasing property owner in the takeline area.
 - (b) <u>Prerequisites</u>. Private walkways may only be constructed on a property that has a valid Residential Sublease Agreement from the City of Rockwall and -- when constructing in the 435.5 Elevation Zone -- that has constructed a seawall along the entire length of the shoreline within the leased area.
 - (c) <u>Elevation Zone</u>. Private walkways shall be allowed in the following zones:
 - (1) <u>438.0</u>: Permitted.
 - (2) <u>435.5</u>: Permitted (*if a Seawall has been constructed*).
 - (3) <u>425.5</u>: Not Permitted.
 - (d) <u>Conditional Use Standards</u>. Private walkways with steps are permitted (see Landing and Stairs in <u>Subsection</u> <u>06.15(J)(11)</u>).
 - (e) <u>Construction Standards</u>.
 - (1) <u>Building Materials</u>. Private walkways shall be constructed using native stone, brick, concrete and/or rectangle pavers; however, private walks shall not consist of loose stone, gravel, sand, or asphalt.
 - (2) <u>Height</u>. Private walkways shall be flush with the surrounding grade, or work within the gradient present of the surrounding grade.
 - (3) <u>Size</u>. Private walkways shall be no greater than 48inches in width.
 - (4) <u>Location</u>. Private walkways may encroach into an existing easement or right-of-way, encroach into an identified future easement or right-of-way, or encroach into an identified or set aside access path, provided that the property owner or sublease is

responsible for repair and/or replacement of the walks in the event they are damaged or removed by the City or other public entity as a result of the necessary use of, or work within or around, said easements. An existing and future easement running through a lease property will be allowed to substitute for the 12-foot wide primary access right-of-way path provided it is 12-feet wide, suitable for access, and will connect to adjacent access paths.

- (f) <u>Setback Requirements</u>. Private walkways must adhere to the following setbacks:
 - (1) Takeline Setback: 0-Feet
 - (2) Leased Side Yard Setback: 10-Feet
- (g) Additional Requirements.
 - (1) <u>Earth Work</u>. Earth work required for the construction of *private walkways* must comply with the erosion control standards set forth in the *Interlocal Lease Agreement*.
 - <u>Compliance with Applicable Codes</u>. A private walkway must comply with all other applicable City of Rockwall codes.
 - (3) <u>Damage to the System</u>. Any damage or destruction to any private walkway by public safety, utility, maintenance, or inspection personnel and/or their vehicles will be the responsibility of the leasing property owner.
- (21) <u>Seawall</u>.
 - (a) <u>Definition</u>. A <u>seawall</u> is an engineered concrete or steel structure at the water's edge that is typically designed to curb shoreline erosion where it is installed.
 - (b) <u>Prerequisites</u>. A seawall may only be constructed on a property that has a valid *Residential Sublease Agreement* from the City of Rockwall.
 - (c) <u>Elevation Zone</u>. A seawall shall be allowed in the following zones:
 - (1) <u>438.0</u>: Not Permitted.
 - (2) <u>435.5</u>: Not Permitted.
 - (3) <u>425.5</u>: Permitted.
 - NOTE: Seawalls are only permitted along the shoreline.
 - (d) Construction Standards.
 - (1) <u>Concrete Cap</u>. A six (6) foot wide concrete cap must be constructed along the entire length of the erosion control structure. In order to allow the backfill material to properly settle, the construction of the concrete cap may be delayed for several weeks/months after the construction of the erosion control structure; however, in no case should the construction of the concrete cap be delayed for a time period exceeding one (1) year from the date of construction of the erosion control structure.

(e) Additional Requirements.

- (1) <u>Earth Work</u>. Earth work required for the construction of a seawalls must comply with the erosion control standards set forth in the *Interlocal Lease* Agreement.
- (2) <u>Compliance with Applicable Codes</u>. A seawall must comply with all other applicable City of Rockwall codes.
- (f) Visual Representation.



(1): CONCRETE WALKWAY; (2): SIX (6) FOOT MINIMUM; (3): 24-INCH BY TEN (10). INCH BEAM WITH #3 REBAR ON 18-INCH CENTERS; (3): RETAINING WALL.

(22) Sprinkler/Irrigation System.

- (a) <u>Definition</u>. A <u>sprinkler/irrigation system</u> is an underground irrigation network used to water and maintain trees, shrubs, grounds, and the foundations of improvements.
- (b) <u>Prerequisites</u>. A sprinkler/irrigation system may only be constructed on a property that has a valid <u>Residential</u> <u>Sublease Agreement</u> from the City of Rockwall.
- (c) <u>Elevation Zone</u>. A sprinkler/irrigation system shall be allowed in the following zones:
 - (1) <u>438.0</u>: Permitted.
 - (2) <u>435.5</u>: Permitted.
 - (3) <u>425.5</u>: Not Permitted.

<u>Note</u>: The prohibition of sprinkler/irrigation systems in the 425.5 Elevation Zone does not include the pumps or lines necessary to pump raw water, when a property owner has been granted permission to do so from the City of Dallas.

- (d) <u>Conditional Use Standards</u>. A sprinkler/irrigation system must be connected to the leasing property owner's existing water supply source with approved backflow prevention devices.
- (e) Construction Standards.
 - (1) <u>Building Materials</u>. A sprinkler/irrigation system shall <u>only</u> be constructed utilizing Schedule 40 PVC pipe.
 - (2) <u>Height</u>. The heads of a *sprinkler/irrigation system* used for shrubs shall extend no higher than three (3) feet from the average base of the surrounding terrain within a three (3) foot radius of the head.
 - (3) <u>Location</u>. A sprinkler/irrigation system shall be allowed up to one (1) foot of the normal pool elevation shoreline (*i.e.* 435.5) provided no part of

the system could potentially result in lake siltation erosion.

- (f) <u>Setback Requirements</u>. A sprinkler/irrigation system must adhere to the following setbacks:
 - (1) Takeline Setback: 0-Feet
 - (2) Leased Side Yard Setback: 0-Feet
- (g) Additional Requirements.
 - (1) <u>Earth Work</u>. Earth work required for the construction of a sprinkler/irrigation system must comply with the erosion control standards set forth in the Interlocal Lease Agreement.
 - (2) <u>Compliance with Applicable Codes</u>. A sprinkler/irrigation system must comply with all other applicable City of Rockwall codes.
 - (3) <u>Damage to the System</u>. Any damage or destruction to any part of a sprinkler/irrigation system by public safety, utility, maintenance, or inspection personnel and/or their vehicles will be the responsibility of the leasing property owner.

SUBSECTION 06.16: VARIANCES TO THE GENERAL OVERLAY DISTRICT STANDARDS

See <u>Subsection 09.02</u>, Variances to the General Overlay Districts Standards, of Article 11, Development Applications and Review <u>Procedures</u>.

SECTION 07 | DISTRICT DEVELOPMENT STANDARDS

See next page.



CITY OF ROCKWALL CITY COUNCIL CASE MEMO

PLANNING AND ZONING DEPARTMENT 385 S. GOLIAD STREET • ROCKWALL, TX 75087 PHONE: (972) 771-7745 • EMAIL: PLANNING@ROCKWALL.COM

TO:	Mayor and City Council
DATE:	September 18, 2023
APPLICANT:	Kaylee and Taylor Henson
CASE NUMBER:	Z2023-040; Specific Use Permit (SUP) for a Residential Infill Adjacent to an Established Subdivision at 1325 Breezy Hill Lane

<u>SUMMARY</u>

Hold a public hearing to discuss and consider a request by Kaylee and Taylor Henson for the approval of a <u>Specific Use Permit</u> (<u>SUP</u>) for Residential Infill Adjacent to an Established Subdivision on a ten (10) acre parcel of land identified as Lot 1, Block A, Breezy Hill Lane Addition, City of Rockwall, Rockwall County, Texas, zoned Agricultural (AG) District, addressed as 1325 Breezy Hill Lane, and take any action necessary.

BACKGROUND

The subject property was annexed into the City of Rockwall on February 4, 2008 by Ordinance No. 08-12 [Case No. A2004-003]. At the time of annexation, the subject property was zoned Agricultural (AG) District and was a portion of a larger 90.00-acre tract of land (*i.e. Tract 33 of the J. Strickland Survey, Abstract No. 187*). On May 5, 2020, the subject property was established as Lot 1, Block A, Breezy Hill Lane Addition by Case No. P2020-007. The subject property has remained vacant since its annexation.

<u>PURPOSE</u>

The applicants -- Kaylee and Taylor Henson -- are requesting the approval of a Specific Use Permit (SUP) for the purpose of constructing a single-family home on the subject property in accordance with Subsection 02.03(B)(11), Residential Infill in or Adjacent to an Established Subdivision, of Article 04, Permissible Uses, of the Unified Development Code (UDC).

ADJACENT LAND USES AND ACCESS

The subject property is located at 1325 Breezy Hill Lane. The land uses adjacent to the subject property are as follows:

- <u>North</u>: Directly north of the subject property are the corporate limits of the City of Rockwall and the County Line between Rockwall and Collin Counties.
- <u>South</u>: Directly south of the subject property is a 10.00-acre parcel of land (*i.e.* Lot 2, Block A, Breezy Hill Lane Addition) zoned Agricultural (AG) District. Beyond this is Phase 11 of the Breezy Hill Subdivision, which consists of 78 residential lots and is zoned Planned Development District 74 (PD-74). South of this is Phase 5 of the Breezy Hill Subdivision, which consists of 81 residential lots zoned Planned Development District 74 (PD-74).
- <u>East</u>: Directly east of the subject property is a 50.29-acre tract of land (*i.e.* Tract 33-02, of the J Strickland Survey, Abstract No. 187) zoned Agricultural (AG) District. East of this is a 20.00-acre tract of land (*i.e.* Tract 33-03, of the J. Strickland Survey, Abstract No. 187) zoned Agricultural (AG) District. Beyond this is are the corporate limits of the City of Rockwall followed by several properties with single-family homes situated on them.
- <u>West</u>: Directly west of the subject property is Breezy Hill Lane, which is identified as a *Minor Collector* on the Master Thoroughfare Plan contained in the OURHometown 2040 Comprehensive Plan. Beyond this is Phase 8 of the Breezy Hill Subdivision, which was established in 2019 and contains 61 residential lots on 27.840-acres.

CHARACTERISTICS OF THE REQUEST AND CONFORMANCE TO THE CITY'S CODES

Article 13, *Definitions*, of the Unified Development Code (UDC) defines *Residential Infill in or Adjacent to an Established Subdivision* as "(t)he new development of a single-family home or duplex on an existing vacant or undeveloped parcel of land or the redevelopment of a developed parcel of land for a new single-family home or duplex within an established subdivision that is mostly or entirely built-out." An *established subdivision* is further defined in Subsection 02.03(B)(11) of Article 04, *Permissible Uses*, of the UDC as "...a subdivision that consists of five (5) or more lots, that is 90% developed, and that has been in existence for more than ten (10) years." The code goes on to say "(a)ll proposed residential infill housing that is located within an Established Subdivision or a lot or tract of land that is located within 500-feet of an Established Subdivision shall be required to apply for a Specific Use Permit." In this case, the subject property shares a common boundary (*i.e.* the western *property line*) with the Breezy Hill Subdivision, which has been in existence since 2008, consists of more than five (5) lots, and is more than 90% developed. The *Permissible Use Charts* contained in Article 04, *Permissible Uses*, of the UDC, requires a Specific Use Permit (SUP) for *Residential Infill in or Adjacent to an Established Subdivision* in all single-family zoning districts, the Two-Family (2F) District, the Downtown (DT) District, and the Residential-Office (RO) District. The Agricultural (AG) District is considered to be a single-family zoning district per Article 05, *District Development Standards*, of the Unified Development Code (UDC). This property, being adjacent to an *Established Subdivision*, requires a Specific Use Permit (SUP).

In addition, Subsection 02.03(B)(11) of Article 04, *Permissible Uses*, of the UDC states that, "...the Planning and Zoning Commission and City Council shall consider the proposed size, location, and architecture of the home compared to the existing housing ... [*and*] (a)ll housing proposed under this section [*i.e. Residential Infill in or Adjacent to an Established Subdivision*] shall be constructed to be architecturally and visually similar or complimentary to the existing housing ... "With this being said, there are three (3) vacant parcels of land that are in close proximity to the home. These lots are estate style lots (*i.e. larger lots*) as opposed to the more traditional style lots with single-family homes in Phase 8 of the Breezy Hill Subdivision. Based on this, staff has only provided the following summary of observations concerning the house on Breezy Hill Lane as proposed by the applicant:

HOUSING DESIGN AND CHARACTERISTICS	PROPOSED HOUSING
BUILDING HEIGHT	TWO (2) STORY
	THE FRONT ELEVATION OF THE HOME WILL FACE ONTO BREEZY
BUILDING ORIENTATION	HILL LANE.
YEAR BUILT	N/A
BUILDING SF ON PROPERTY	3,877 SF
BUILDING ARCHITECTURE	COMPARABLE ARCHITECTURE TO THE EXISTING HOMES
BUILDING SETBACKS	
FRONT	X> 40-FEET
SIDE	X> 10-FEET
REAR	X> 6-FEET
BUILDING MATERIALS	COMBINATION OF STONE AND PAINTED SHAKE
PAINT AND COLOR	WHITE
ROOFS	BLACK ASPHALT SHINGLES
DRIVEWAYS	THE GARAGE WILL BE A J-SWING GARAGE.

Staff should note that the proposed single-family home meets all of the density and dimensional requirements for a home in an Agricultural (AG) District as stipulated by the Unified Development Code (UDC). For the purpose of comparing the proposed home to the existing single-family housing located adjacent to or in the vicinity of the *subject property*, staff has provided photos of the properties along Sky Harbor Drive and the proposed building elevations in the attached packet. The approval of this request is a discretionary decision to the Planning and Zoning Commission and City Council pending a finding that the proposed house will not have a negative impact on the adjacent subdivision. If the applicant's Specific Use Permit (SUP) is approved, staff has included operational conditions in the Specific Use Permit (SUP) ordinance that tie down the size, height, and general architecture of the proposed structures.

NOTIFICATIONS

On August 22, 2023, staff mailed 57 notices to property owners and occupants within 500-feet of the subject property. There were no Homeowners Associations (HOA's) or Neighborhood Organizations within 1,500-feet of the subject property participating in the Neighborhood Notification Program. Additionally, staff posted a sign on the subject property, and advertised

the public hearings in the Rockwall Herald Banner as required by the Unified Development Code (UDC). At the time this report was drafted, staff had not received one (1) notice and one (1) response to the Online Specific Use Permit Online Form in opposition to the applicant's request.

CONDITIONS OF APPROVAL

If City Council chooses to approve of the applicant's request for a Specific Use Permit (SUP) to construct a single-family home as a *Residential Infill Adjacent to an Established Subdivision*, then staff would propose the following conditions of approval:

- (1) The applicant shall be responsible for maintaining compliance with the operational conditions contained in the Specific Use Permit (SUP) ordinance and which are detailed as follows:
 - (a) Development of the *Subject Property* shall generally conform to the <u>Residential Plot Plan</u> as depicted in *Exhibit 'B'* of the draft ordinance.
 - (b) Construction of a *single-family home* on the *Subject Property* shall generally conform to the *Building Elevations* depicted in *Exhibit* 'C' of the draft ordinance;
 - (c) Once construction of the single-family home has been completed, inspected, and accepted by the City, the Specific Use Permit (SUP) shall expire, and no further action by the property owner shall be required.
- (2) Any construction resulting from the approval of this zoning change shall conform to the requirements set forth by the Unified Development Code (UDC), the International Building Code (IBC), the Rockwall Municipal Code of Ordinances, city adopted engineering and fire codes and with all other applicable regulatory requirements administered and/or enforced by the state and federal government.

PLANNING AND ZONING COMMISSION

On September 12, 2023, the Planning and Zoning Commission approved a motion to recommend approval of the <u>Specific Use</u> <u>Permit (SUP)</u> by a vote of 6-0, with Vice-Chairman Womble absent.



DEVELOPMENT APPLICATION

City of Rockwall Planning and Zoning Department 385 S. Goliad Street Rockwall, Texas 75087

ANNING & ZONING CASE NO.
OTE: THE APPLICATION IS NOT CONSIDERED ACCEPTED BY THE TY UNTIL THE PLANNING DIRECTOR AND CITY ENGINEER HAVE GNED BELOW.

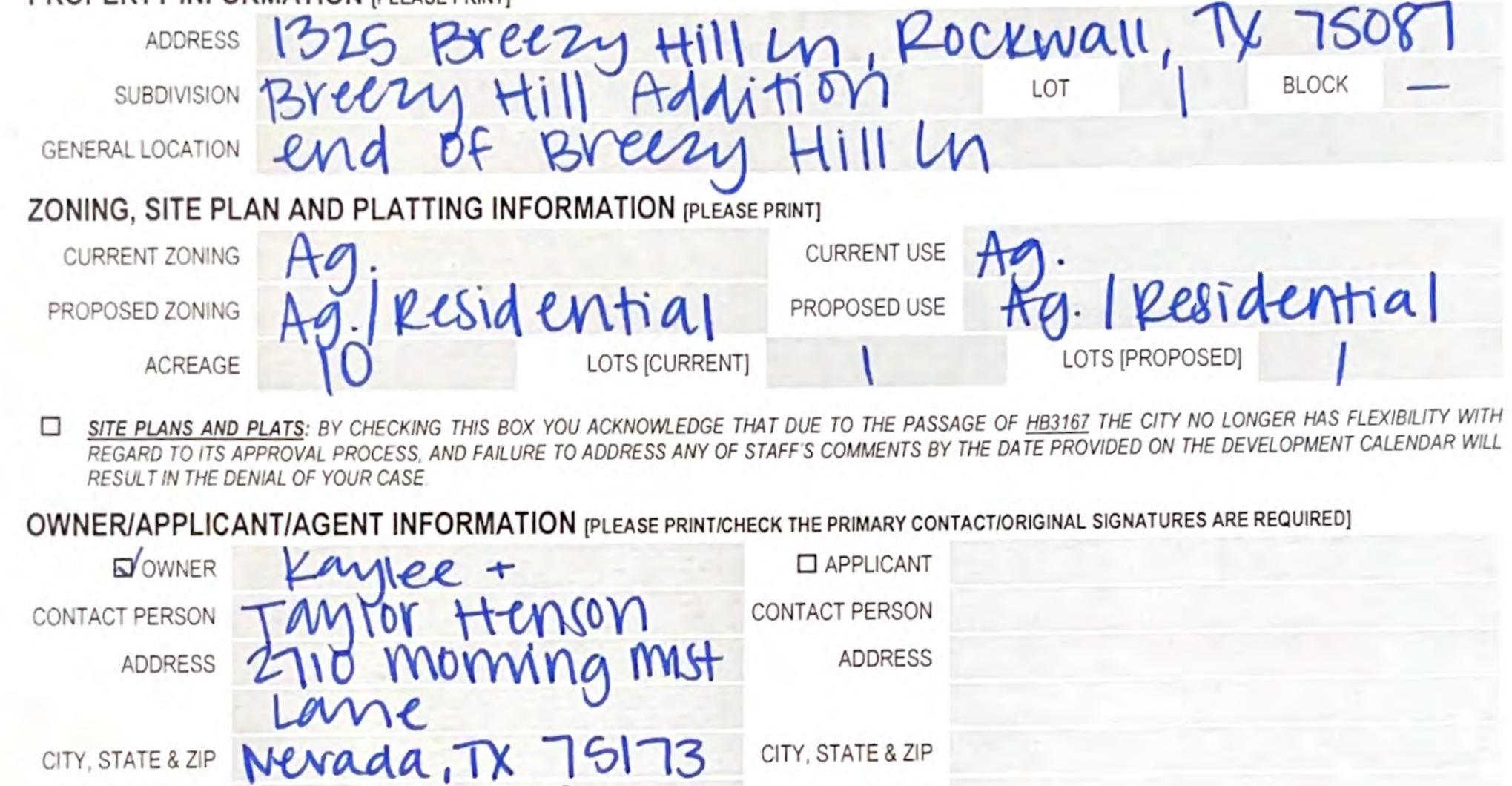
DIRECTOR OF PLANNING:

CITY ENGINEER:

PLEASE CHECK THE APPROPRIATE BOX BELOW TO INDICATE THE TYPE OF DEVELOPMENT REQUEST [SELECT ONLY ONE BOX]:

PLATTING APPLICATION FEES: MASTER PLAT (\$100.00 + \$15.00 ACRE) ¹ PRELIMINARY PLAT (\$200.00 + \$15.00 ACRE) ¹ FINAL PLAT (\$300.00 + \$20.00 ACRE) ¹	ZONING APPLICATION FEES: ZONING CHANGE (\$200.00 + \$15.00 ACRE) ¹ SPECIFIC USE PERMIT (\$200.00 + \$15.00 ACRE) ^{1 & 2} PD DEVELOPMENT PLANS (\$200.00 + \$15.00 ACRE) ¹
 REPLAT (\$300.00 + \$20.00 ACRE)¹ AMENDING OR MINOR PLAT (\$150.00) PLAT REINSTATEMENT REQUEST (\$100.00) 	OTHER APPLICATION FEES: TREE REMOVAL (\$75.00) VARIANCE REQUEST/SPECIAL EXCEPTIONS (\$100.00) ²
SITE PLAN APPLICATION FEES: SITE PLAN (\$250.00 + \$20.00 ACRE) ¹ AMENDED SITE PLAN/ELEVATIONS/LANDSCAPING PLAN (\$100.00)	NOTES: IN DETERMINING THE FEE, PLEASE USE THE EXACT ACREAGE WHEN MULTIPLYING BY THE PER ACRE AMOUNT. FOR REQUESTS ON LESS THAN ONE ACRE, ROUND UP TO ONE (1) ACRE. A \$1,000.00 FEE WILL BE ADDED TO THE APPLICATION FEE FOR ANY REQUEST THAT INVOLVES CONSTRUCTION WITHOUT OR NOT IN COMPLIANCE TO AN APPROVED BUILDING PERMIT.

PROPERTY INFORMATION [PLEASE PRINT]



NOTARY VERIFICATION [REQUIRED]

CITY, STATE & ZIP

PHONE

E-MAIL

BEFORE ME, THE UNDERSIGNED AUTHORITY, ON THIS DAY PERSONALLY APPEARED STATED THE INFORMATION ON THIS APPLICATION TO BE TRUE AND CERTIFIED THE FOLLOWING:

9034077848

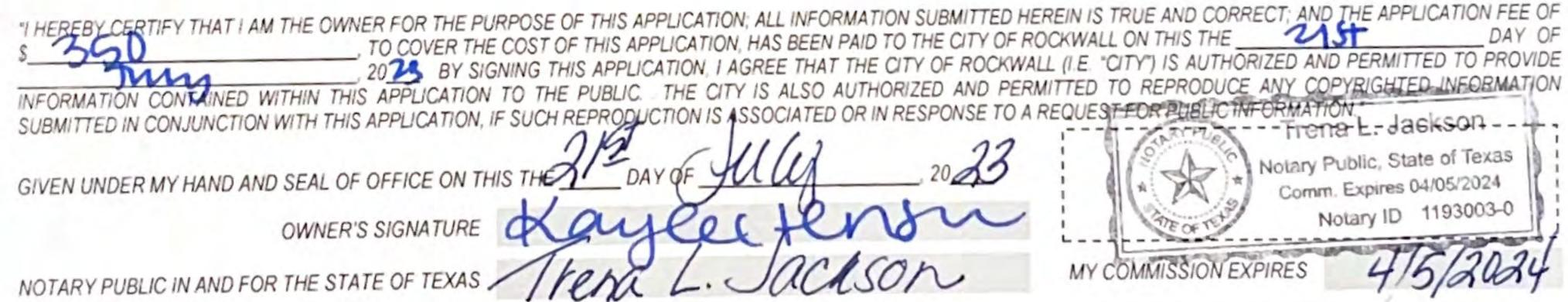
THE UNDERSIGNED, WHO [OWNER]

7508

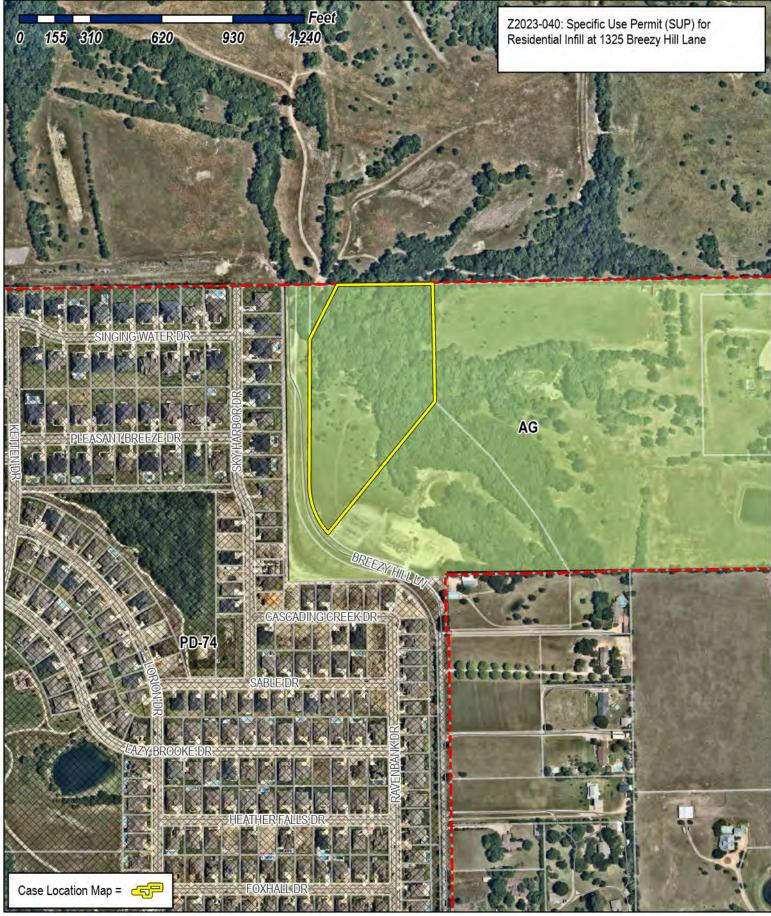
CITY, STATE & ZIP

PHONE

E-MAIL



DEVELOPMENT APPLICATION . CITY OF ROCKWALL . 385 SOUTH GOLIAD STREET . ROCKWALL, TX 75087 . [P] (972) 771-7745





City of Rockwall Planning & Zoning Department 385 S. Goliad Street Rockwall, Texas 75087 (P): (972) 771-7745 (W): www.rockwall.com

The City of Rockwall GIS maps are continually under development and therefore subject to change without notice. While we endeavor to provide timely and accurate information, we make no guarantees. The City of Rockwall makes no warranty, express or implied, including warranties of merchantability and fitness for a particular purpose. Use of the information is the sole responsibility of the user.

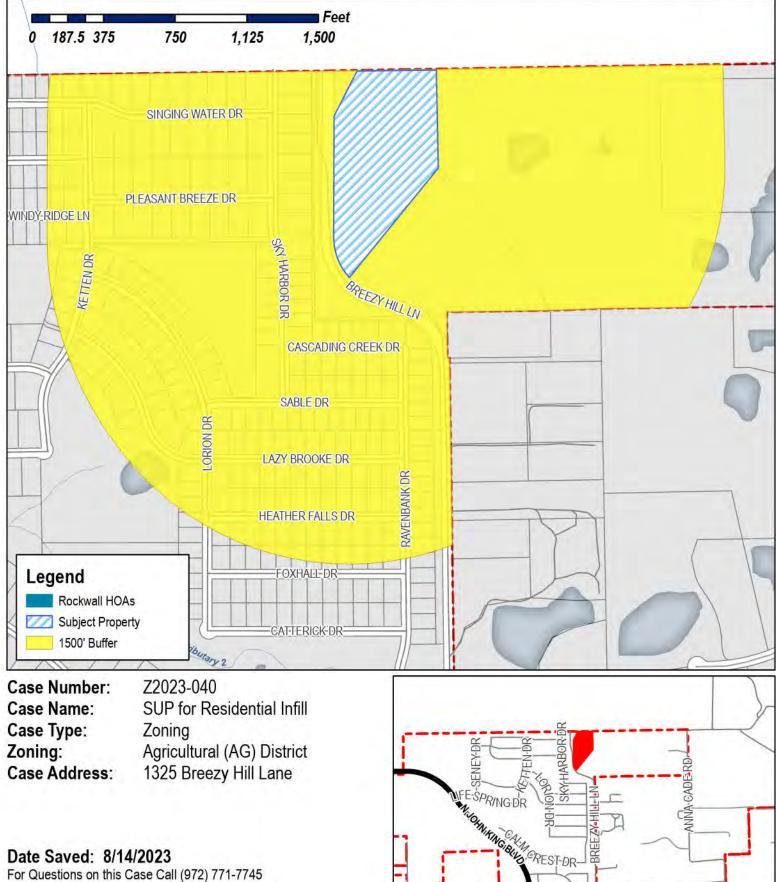


City of Rockwall Planning & Zoning Department 385 S. Goliad Street

Rockwall, Texas 75087 (P): (972) 771-7745 (W): www.rockwall.com

The City of Rockwall GIS maps are continually under development and therefore subject to change without notice. While we endeavor to provide timely and accurate information, we make no guarantees. The City of Rockwall makes no warranty, express or implied, including warranties of merchantability and fitness for a particular purpose. Use of the information is the sole responsibility of the user.





For Questions on this Case Call (972) 771-7745

Page 365 of 510

City of Rockwall Planning & Zoning Department 385 S. Goliad Street

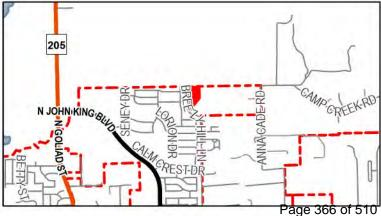
Rockwall, Texas 75087 (P): (972) 771-7745 (W): www.rockwall.com

The City of Rockwall GIS maps are continually under development and therefore subject to change without notice. While we endeavor to provide timely and accurate information, we make no guarantees. The City of Rockwall makes no warranty, express or implied, including warranties of merchantability and fitness for a particular purpose. Use of the information is the sole responsibility of the user.





Case Number: Case Name: Case Type: Zoning: Case Address: Z2023-040 SUP for Residential Infill Zoning Agricultural (AG) District 1325 Breezy Hill Lane



RESIDENT 1001 CASCADING CREEK DR ROCKWALL, TX 75032

RESIDENT 1009 CASCADING CREEK DR ROCKWALL, TX 75032

RESIDENT 1014 CASCADING CREEK DR ROCKWALL, TX 75032

RESIDENT 1020 CASCADING CREEK DR ROCKWALL, TX 75032

BREEZY HILL ESTATES HOMEOWNERS ASSOCIATION INC 1024 S GREENVILLE AVE #230 ALLEN, TX 75002

> RESIDENT 1028 CASCADING CREEK DR ROCKWALL, TX 75032

> > RESIDENT 205 BREEZY HILL DR ROCKWALL, TX 75032

RESIDENT 4505 SKY HARBOR DR ROCKWALL, TX 75032

RESIDENT 4514 SKY HARBOR DR ROCKWALL, TX 75032

RESIDENT 4525 SKY HARBOR DR ROCKWALL, TX 75032 RESIDENT 1005 CASCADING CREEK DR ROCKWALL, TX 75032

YOUSEF RITA A & OSAMA S SHENOUDA 1010 CASCADING CREEK DR ROCKWALL, TX 75087

> RESIDENT 1017 CASCADING CREEK DR ROCKWALL, TX 75032

> RESIDENT 1021 CASCADING CREEK DR ROCKWALL, TX 75032

BREEZY HILL ESTATES HOMEOWNERS ASSOCIATION INC 1024 S GREENVILLE AVE SUITE 230 ALLEN, TX 75002

> KNOWLTON COREY D 1460 ANNA CADE ROAD ROCKWALL, TX 75087

RESIDENT 205 ROCKHOUSE LN ROCKWALL, TX 75032

RESIDENT 4506 SKY HARBOR DR ROCKWALL, TX 75032

RESIDENT 4516 RAVENBANK DR ROCKWALL, TX 75032

RESIDENT 4528 SKY HARBOR DR ROCKWALL, TX 75032 RESIDENT 1006 CASCADING CREEK DR ROCKWALL, TX 75032

RESIDENT 1013 CASCADING CREEK DR ROCKWALL, TX 75032

RESIDENT 1018 CASCADING CREEK DR ROCKWALL, TX 75032

RESIDENT 1024 CASCADING CREEK DR ROCKWALL, TX 75032

RESIDENT 1025 CASCADING CREEK DR ROCKWALL, TX 75032

FISCHER DAVID SCOTT AND CHRISTINE 1608 LAKE CREST LANE PLANO, TX 75023

> CITY OF ROCKWALL 385 S GOLIAD ST ROCKWALL, TX 75087

RESIDENT 4511 SKY HARBOR DR ROCKWALL, TX 75032

RESIDENT 4521 SKY HARBOR DR ROCKWALL, TX 75032

RESIDENT 4529 SKY HARBOR DR ROCKWALL, TX 75032

RESIDENT 4532 SKY HARBOR DR ROCKWALL, TX 75032

RESIDENT 4537 SKY HARBOR DR ROCKWALL, TX 75032

WALLER DAVID AND SORAYA 4550 SKY HARBOR DRIVE ROCKWALL, TX 75087

> RESIDENT 4606 SKY HARBOR DR ROCKWALL, TX 75032

> RESIDENT 4618 SKY HARBOR DR ROCKWALL, TX 75032

HENSON TAYLOR RAY AND KAYLEE RAYE 7138 LAUREL RIDGE DALLAS, TX 75231

MCCORMACK JAMES ROSSI AND ELENA LOUISE 731 PLEASANT BREEZE DRIVE ROCKWALL, TX 75087

JACKS DALLAS CLAYTON AND MAGEN NICOLE

734 SINGING WATER DRIVE

ROCKWALL, TX 75087

GARCIA KRIS A AND ANGELA M

737 SINGING WATER DRIVE

ROCKWALL, TX 75087

732 PLEASANT BREEZE DRIVE ROCKWALL, TX 75087

GILLIGAN DEBORAH ANN AND TRAVIS EGUENE 733 SINGING WATER DRIVE ROCKWALL, TX 75087

> SIEVERT SHANNON AND CHRISTY 736 PLEASANT BREEZE DR ROCKWALL, TX 75087

BH PHASE XI LTD 8214 WESTCHESTER DRIVE SUITE 900 DALLAS, TX 75225

8854 CR 2472 ROYSE CITY, TX 75189

HEFNER SCOTT & CHERYL 897 ANACONDA COURT CASTLE ROCKWA, CO 80108

RESIDENT 4533 SKY HARBOR DR ROCKWALL, TX 75032

RESIDENT 4538 SKY HARBOR DR ROCKWALL, TX 75032

RESIDENT 4602 RAVENBANK DR ROCKWALL, TX 75032

RESIDENT 4610 SKY HARBOR DR ROCKWALL, TX 75032

> WINDSOR HOMES CUMBERLAND LLC 5310 HARVEST HILL RD SUITE 162 DALLAS, TX 75230

> > **GNANAYUTHAM JEREMY AND JESSIE**

RESIDENT 735 PLEASANT BREEZE DR ROCKWALL, TX 75032

BAKER CHRISTOPHER AND RHYANA 738 SINGING WATER DRIVE ROCKWALL, TX 75087

BRATBERG NEIL

SINKS CHARLES W

4622 SKY HARBOR DRIVE ROCKWALL, TX 75087

VALLABINENI RAJESH AND THRIVIDYA MADAPATI THRIVIDYA MADAPATI 4536 SKY HARBOR DR ROCKWALL, TX 75087

> SANCHEZ ELENA 4546 SKY HARBOR DRIVE ROCKWALL, TX 75087

RESIDENT 4602 SKY HARBOR DR ROCKWALL, TX 75032

ECHOLS BRITTNEY

4614 SKY HARBOR DRIVE

ROCKWALL, TX 75087

PUBLIC NOTICE

CITY OF ROCKWALL PLANNING AND ZONING DEPARTMENT PHONE: (972) 771-7745 EMAIL: PLANNING@ROCKWALL.COM

Property Owner and/or Resident of the City of Rockwall:

You are hereby notified that the City of Rockwall Planning and Zoning Commission and City Council will consider the following application:

Z2023-040: SUP for Residential Infill

Hold a public hearing to discuss and consider a request by Kaylee and Taylor Henson for the approval of a Specific Use Permit (SUP) for Residential Infill Adjacent to an Established Subdivision on a ten (10) acre parcel of land identified as Lot 1, Block A, Breezy Hill Lane Addition, City of Rockwall, Rockwall County, Texas, zoned Agricultural (AG) District, addressed as 1325 Breezy Hill Lane, and take any action necessary.

For the purpose of considering the effects of such a request, the Planning and Zoning Commission will hold a public hearing on <u>Tuesday, September 12, 2023 at</u> <u>6:00 PM</u>, and the City Council will hold a public hearing on <u>Monday, September 18, 2023 at 6:00 PM</u>. These hearings will be held in the City Council Chambers at City Hall, 385 S. Goliad Street.

As an interested property owner, you are invited to attend these meetings. If you prefer to express your thoughts in writing please return the form to:

Angelica Guevara Rockwall Planning and Zoning Dept. 385 S. Goliad Street Rockwall, TX 75087

You may also email your comments to the Planning Department at planning@rockwall.com. If you choose to email the Planning Department please include your name and address for identification purposes.

Your comments must be received by Monday, September 18, 2023 at 4:00 PM to ensure they are included in the information provided to the City Council.

Sincerely,

Ryan Miller, AICP

Director of Planning & Zoning



MORE INFORMATION ON THIS CASE CAN BE FOUND AT: https://sites.google.com/site/rockwallplanning/development/development-cases

- • - PLEASE RETURN THE BELOW FORM

Case No. Z2023-040: SUP for Residential Infill

Please place a check mark on the appropriate line below:

I am in favor of the request for the reasons listed below.

I am opposed to the request for the reasons listed below.

Name:

Address:

Tex. Loc. Gov. Code, Sec. 211.006 (d) If a proposed change to a regulation or boundary is protested in accordance with this subsection, the proposed change must receive, in order to take effect, the affirmative vote of at least three-fourths of all members of the governing body. The protest must be written and signed by the owners of at least 20 percent of either: (1) the area of the lots or land covered by the proposed change; or (2) the area of the lots or land immediately adjoining the area covered by the proposed change and extending 200 feet from that area.

PLEASE SEE LOCATION MAP OF SUBJECT PROPERTY ON THE BACK OF THIS NOTICE

PUBLIC NOTICE

CITY OF ROCKWALL PLANNING AND ZONING DEPARTMENT PHONE: (972) 771-7745 EMAIL: PLANNING@ROCKWALL.COM

Property Owner and/or Resident of the City of Rockwall:

You are hereby notified that the City of Rockwall Planning and Zoning Commission and City Council will consider the following application:

Z2023-040: SUP for Residential Infill

Hold a public hearing to discuss and consider a request by Kaylee and Taylor Henson for the approval of a Specific Use Permit (SUP) for Residential Infill Adjacent to an Established Subdivision on a ten (10) acre parcel of land identified as Lot 1, Block A, Breezy Hill Lane Addition, City of Rockwall, Rockwall County, Texas, zoned Agricultural (AG) District, addressed as 1325 Breezy Hill Lane, and take any action necessary.

For the purpose of considering the effects of such a request, the Planning and Zoning Commission will hold a public hearing on <u>Tuesday. September 12, 2023 at</u> 6:00 PM, and the City Council will hold a public hearing on <u>Monday, September 18, 2023 at 6:00 PM</u>. These hearings will be held in the City Council Chambers at City Hall, 385 S. Goliad Street.

As an interested property owner, you are invited to attend these meetings. If you prefer to express your thoughts in writing please return the form to:

Angelica Guevara Rockwall Planning and Zoning Dept. 385 S. Goliad Street Rockwall, TX 75087

You may also email your comments to the Planning Department at planning@rockwall.com. If you choose to email the Planning Department please include your name and address for identification purposes.

Your comments must be received by Monday, September 18, 2023 at 4:00 PM to ensure they are included in the information provided to the City Council.

Sincerely,

Ryan Miller, AICP

Director of Planning & Zoning



MORE INFORMATION ON THIS CASE CAN BE FOUND AT: https://sites.google.com/site/rockwallplanning/development/development-cases

- · - PLEASE RETURN THE BELOW FORM

Case No. Z2023-040: SUP for Residential Infill

Please place a check mark on the appropriate line below:

I am in favor of the request for the reasons listed below.

i am opposed to the request for the reasons listed below.

Ŋ to Urban sprawl Deminished property values. Contributes Neil Bratbers Name: Address:

Tex. Loc. Gov. Code, Sec. 211.006 (d) If a proposed change to a regulation or boundary is protested in accordance with this subsection, the proposed change must receive, in order to take effect, the affirmative vote of at least three-fourths of all members of the governing body. The protest must be written and signed by the owners of at least 20 percent of either: (1) the area of the lots or land covered by the proposed change; or (2) the area of the lots or land immediately adjoining the area covered by the proposed change and extending 200 feet from that area.

PLEASE SEE LOCATION MAP OF SUBJECT PROPERTY ON THE BACK OF THIS NOTICE

Zoning & Specific Use Permit Input Form

Case Number *

Please provide the Case Reference Number of the Zoning or Specific Use Permit (SUP) request that you are providing input on (Example: Z2019-001).

Unknown ene of Breezy Hill Ln

Please place a check mark on the appropriate line below: *

I am in favor of the request

I am in opposition to the request

Please provide any additional information concerning your support or opposition to the request

Need more info

Respondent Information Please provide your information.

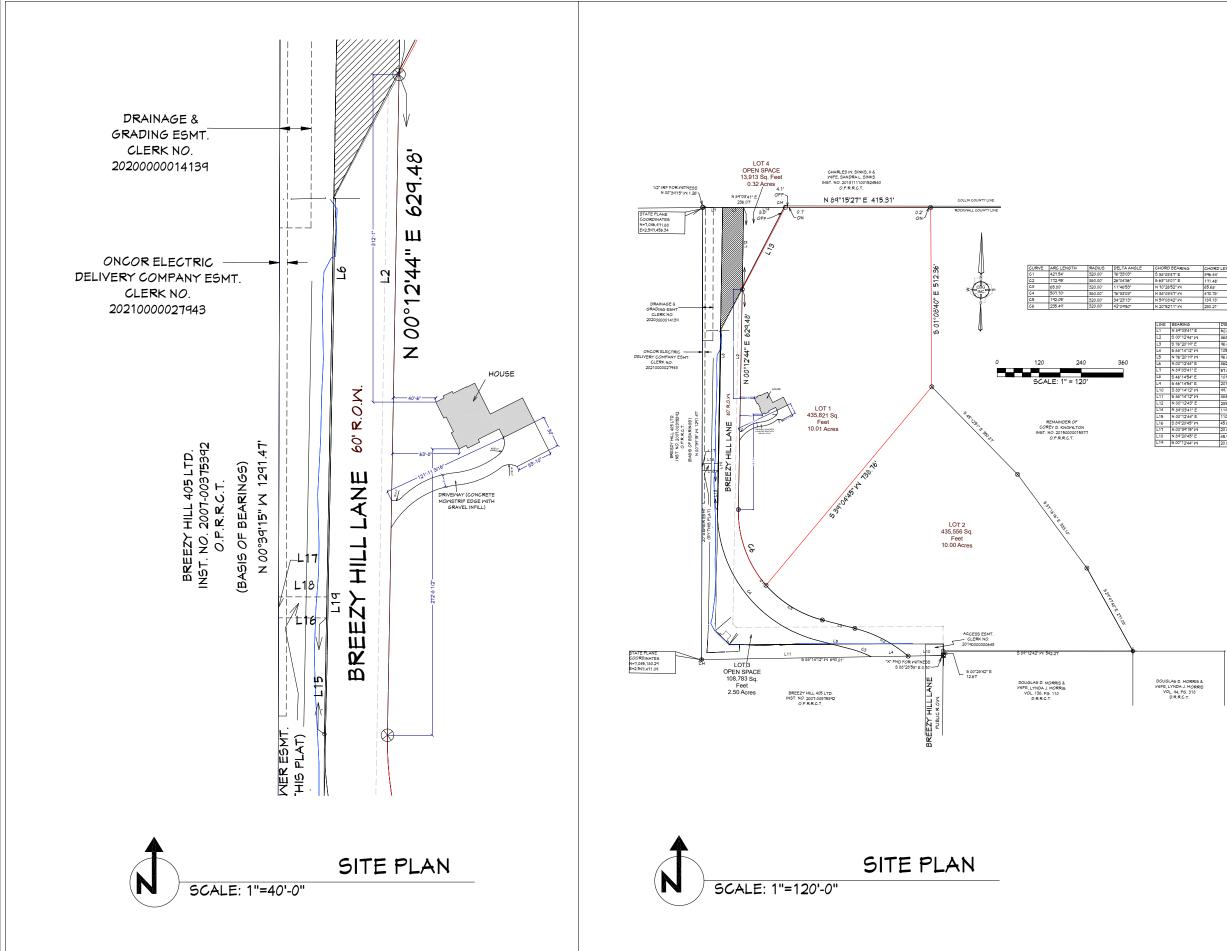
First Name *

Dan

Last Name *
Marley
Address *
City *
State *
Zip Code *
Please check all that apply: *
I live nearby the proposed Zoning or Specific Use Permit (SUP) request.
I work nearby the proposed Zoning or Specific Use Permit (SUP) request.
I own property nearby the proposed Zoning or Specific Use Permit (SUP) request.
I own a business nearby the proposed Zoning or Specific Use Permit (SUP) request.
Other


This content is neither created nor endorsed by Google.


Google Forms



ทมร	DELTA ANGLE	CHORD BEARING	CHORD LENGTH
00'	76"33'03"	5 38°03'47" E	396.44
.00'	26"04"36"	5 63°18'01" E	171.46
.00'	11"46'53"	N 70"26'52" M	65.68
00'	76"33'03"	N 38"03'47" M	4'10.78'
00'	34"23'13"	N 59'08'42" M	189.18
00	42*09'50*	N 20"52'11" M	230.21'

LINE	BEARING	DISTANCE
L1	N 89"03'41" E	60.01
L2	5 00°12'44" M	863.30'
LS	5 76°20'19" E	96.00*
L4	5 88°14'12" W	105.50'
L5	N 76"20'19" W	96.00*
L6	N 00"12'44" E	862.10
L7	N 89"03'41" E	57.02
Lð	5 46°14'54" E	101.26'
L9	5 46°14'54" E	201.36'
L10	5 88°14'12" W	99.78
L11	5 88°14'12" M	484.73*
L12	N 00"12'43" E	233.83'
L14	N 89*03'41" E	119.05'
L15	N 00"12'44" E	110.65
L16	5 89°20'45" M	45.66
L17	N 00"99'15" M	20.00
L18	N 89*20'45* E	45.96
L19	5 00°12'44" W	20.00"









INDEX OF DRAWINGS:

PROJECT OVERVIEW	A-1
PHASE ONE SITE PLAN	A-2
FIRST FLOOR PLAN	A-3
SECOND FLOOR PLAN	A-4
FRONT & REAR EXTERIOR ELEVATIONS	A-5
SIDE EXTERIOR ELEVATIONS	A-6
ELECTRICAL PLANS	A-7
ROOF PLAN	A-8
FOUNDATION PLAN	A-9

AREA CALCULATIONS:

1ST FLOOR HVAC 2ND FLOOR HVAC	1,655 SQ. FT. 1,095 SQ.FT.
TOTAL HVAC	2,750 SQ. FT.
FRONT COVERED PORCH BACK COVERED PATIO GARAGE & STORAGE GARAGE COVERED PORCH	79 SQ. FT. 280 SQ. FT. 722 SQ. FT. 46 SQ. FT.
TOTAL UNDER ROOF	3,877 SQ. FT.*
FOUNDATION FOOTPRINT	2,932 SQ. FT.**

61'-1 1/2" X 75'-8"

4 BED, 3.5 BATH

*TOTAL UNDER ROOF SQUARE FOOTAGE CALCULATES THE TOTAL LIVING AREA, EXCLUDING THE ROOMS' WALL THICKNESSES.


**FOUNDATION FOOTPRINT SQUARE FOOTAGE CALCULATES THE ENTIRE STRUCTURE'S GROUND FLOOR AREA INCLUDING WALL THICKNESS, EXTERIOR MATERIAL LEDGES, FIREPLACES, AND ALL OTHER NON HVAC AREAS.

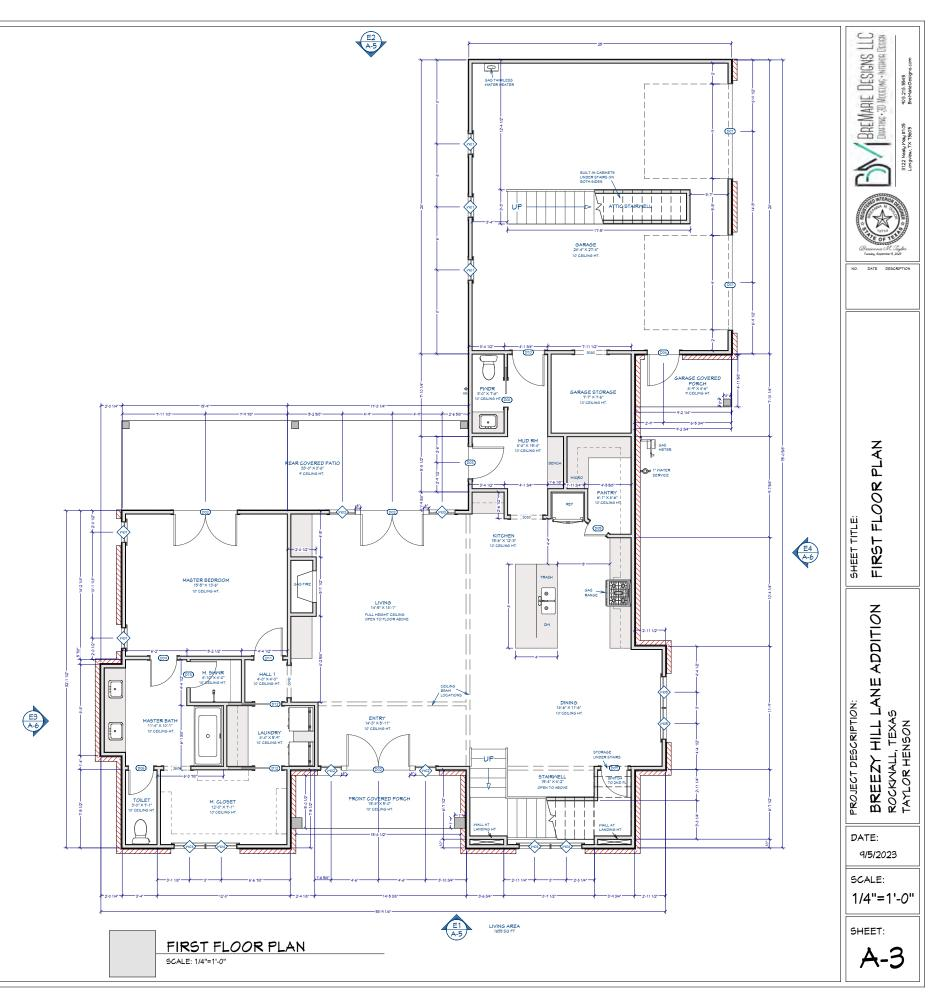
ALL DIMENSIONS SHOWN ARE TO THE EXTERIOR FRAMING LAYER.

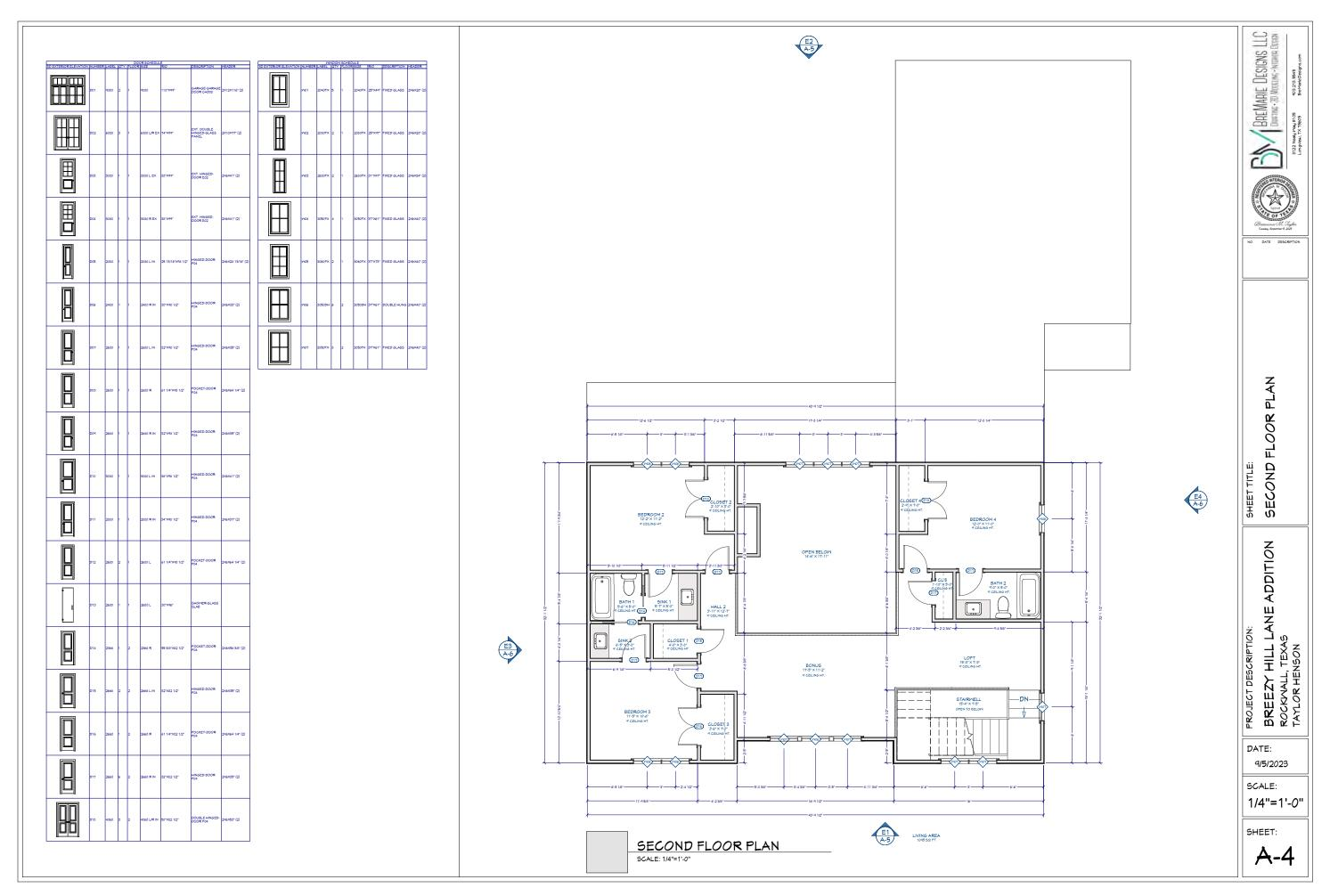


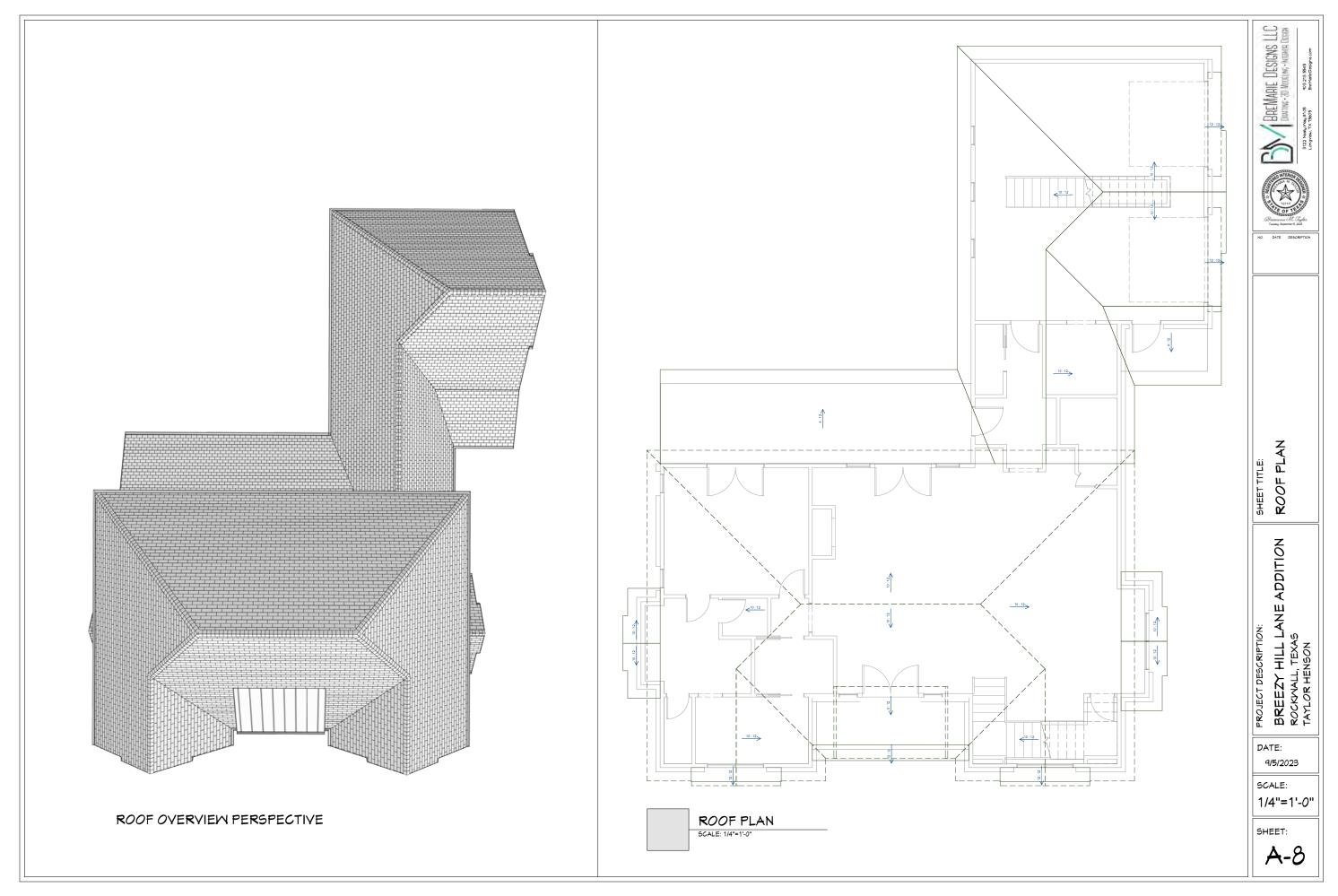
GENERAL NOTES

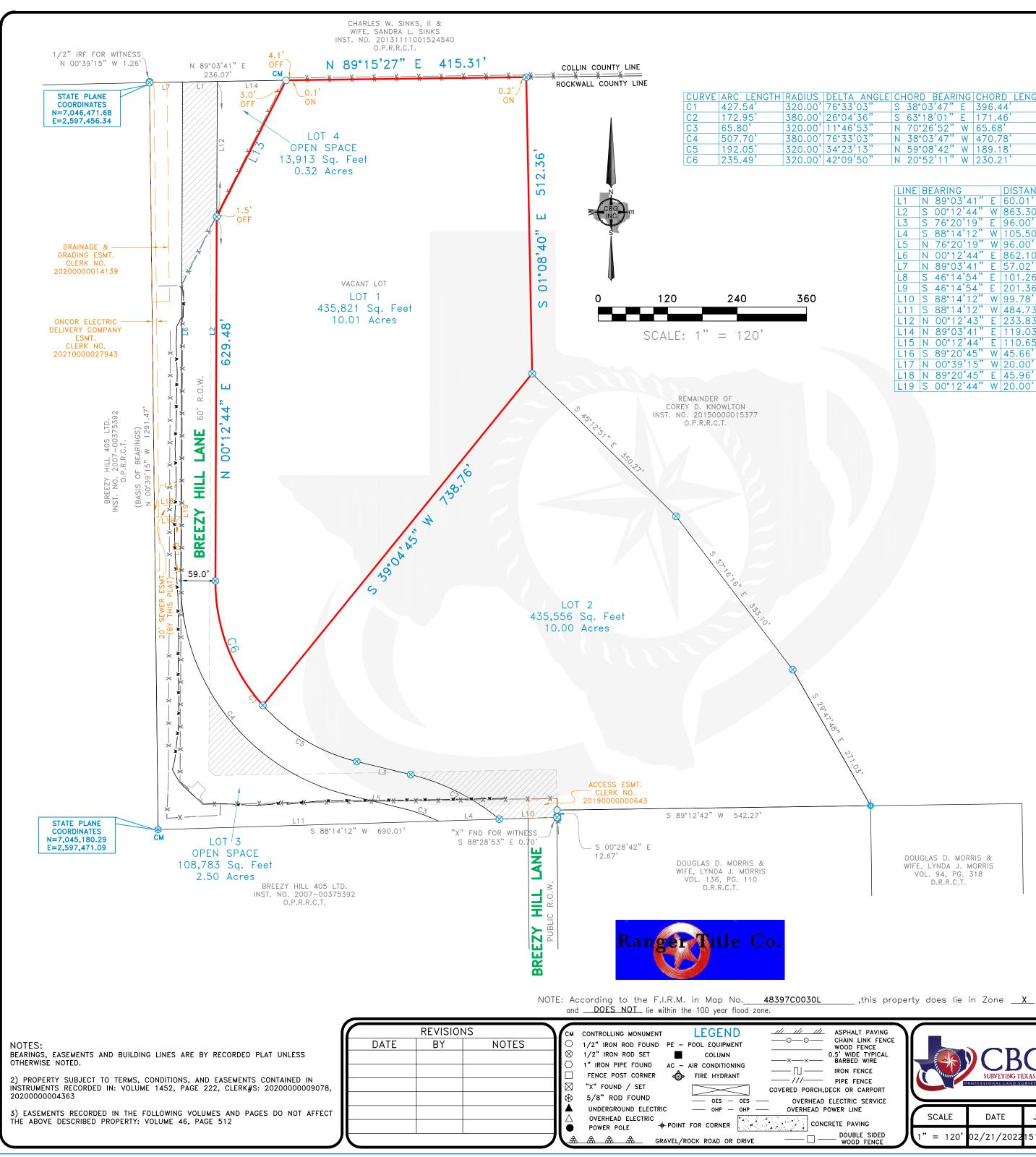
THE PURCHASER OF THESE PLANS IS RESPONSIBLE FOR COMPLIANCE WITH ALL LOCAL BUILDING CODES AND FOR ENSURING THAT THE PLAN IS CORRECTLY ADAPTED TO ACCOMMODATE LOCAL SITE CONDITIONS. THE PURCHASER CAN CONSULT WITH A LOCAL ARCHITECT OR ENGINEER REGARDING THESE MATTERS. BEFORE CONSTRUCTION BEGINS, THE PURCHASER SHOULD THOROUGHLY REVIEW THIS PLAN WITH THE CONTRACTOR, VERIFY ALL DIMENSIONS, AND REPORT TO BREMARIE DESIGNS LLC ANY ERRORS, OMISSIONS, OR QUESTIONS FOR CLARIFICATION. ALL EXTERIOR AND INTERIOR DIMENSIONS ARE TO THE FRAMING LAYER. DIMENSIONS TO OPENINGS ARE TO THE CENTER. WRITTEN DIMENSIONS AND SPECIFIC NOTES SHALL TAKE PRECEDENCE OVER SCALED DIMENSIONS AND GENERAL NOTES. CONTRACTOR SHALL VERIFY AND IS RESPONSIBLE FOR ALL DIMENSIONS, INCLUDING ROUGH OPENINGS.











Breezy Hill Lane (Lot 1)

Lot 1, Breezy Hill Lane Addition, an Addition to the City of Rockwall, Rockwall County, Texas, according to the Plat thereof recorded in Clerk# 2020000009078, Plat Records, Rockwall County, Texas.

				- 1
TA ANGLE	CHORD BEARI	NG	CHORD LENGTH	
	S 38°03'47"			
	S 63°18'01"			
	N 70°26'52"	W	65.68'	
33'03"	N 38°03'47"	W	470.78'	
23'13"	N 59°08'42"	W	189.18'	
)9'50"	N 20°52'11"	W	230.21'	

LINE	BE	EARING		DISTANCE
L1	N	89°03'41"	Е	60.01'
L2	S	00°12'44"	W	863.30'
L3	S	76°20'19"	Е	96.00'
L4	S	88°14'12"	W	105.50'
L5	Ν	76°20'19"	W	96.00'
L6	Ν	00°12'44"	Е	862.10'
L7	Ν	89°03'41"	Е	57.02'
L8	S	46°14'54"	Е	101.26'
L9	S	46°14'54"	Е	201.36'
L10	S	88°14'12"	W	99.78'
L11	S	88°14'12"	W	484.73'
L12	Ν	00°12'43"	Е	233.83'
L14	Ν	89°03'41"	Е	119.03'
L15	Ν	00°12'44"	Е	110.65'
L16	S	89°20'45"	W	45.66'
L17	Ν	00°39'15"	W	20.00'
L18	Ν	89°20'45"	Е	45.96'
L19	S	00°12'44"	W	

DOUGLAS D. MORRIS &

WIFE, LYNDA J. MORRIS VOL. 94, PG. 318 D.R.R.C.T.

SURVEYOR'S CERTIFICATE

The undersigned Registered Professional Land Surveyor hereby certifies to Taylor Henson, Kaylee Henson, WFG National Title Insurance Company, and Ranger Title Company, in connection with the transaction described in G.F. No. R220291R that, (a) this survey and the property description set forth hereon were prepared from an actual on-the-ground survey; (b) such survey was conducted by the Surveyor, or under his direction; (c) all monuments shown hereon actually existed on the date of the survey, and the location, size and type of material thereof are correctly shown; Use of this survey by any other parties and/or for other purposes shall be at User's own risk and any loss resulting from other use shall not be the responsibility of the undersigned. The plat hereon is a correct and accurate representation of the property lines and dimensions are as indicated; location and type of buildings are as shown; and EXCEPT AS SHOWN, all improvements are located within the boundaries the distances indicated and there are no visible and apparent encroachments or protrusions on the ground.

Executed this 21st day of February, 2022

Registered Professional Land Surveyor



ACCEPTED BY: DATE SIGNATURE SIGNATURE 1413 E. IH-30, Ste. 7 Garland, TX 75043 P 214.349.9485 FINAL SURVEY 17 **LbU** F 214.349.2216 SURVEYING TEXAS LLC Firm No. 10168800 LOT 1, BLOCK A, BREEZY HILL LANE ADDITION www.cbgtxllc.com CITY OF ROCKWALL, ROCKWALL COUNTY, TEXAS SCALE JOB NO. G.F. NO. DRAWN DATE BREEZY HILL LANE (LOT 1) 02/21/20221513780-1 SEE CERT MARIA = 120



HOUSING ANALYSIS FOR CASE NO. Z2023-040

PLANNING AND ZONING DEPARTMENT

385 S. GOLIAD STREET • ROCKWALL, TX 75087 PHONE: (972) 771-7745 • EMAIL: <u>PLANNING@ROCKWALL.COM</u>


ADJACENT HOUSING ATTRIBUTES

ADDRESS	HOUSING TYPE	YEAR BUILT	HOUSE SF	ACCESSORY BUILDING	EXTERIOR MATERIALS
1325 Breezy Hill Lane	Vacant	N/A	N/A	N/A	N/A
1460 Anna Cade Road	Single-Family Home	2017	13,158	N/A	Stone and Siding
0000 Breezy Hill Lane	Vacant	N/A	N/A	N/A	N/A
4618 Sky Harbor Drive	Single-Family Home	2021	5,886	N/A	Brick and Stone
4614 Sky Harbor Drive	Single-Family Home	2021	5,726	N/A	Brick and Stone
4610 Sky Harbor Drive	Single-Family Home	2021	5,487	N/A	Brick and Stone
4606 Sky Harbor Drive	Single-Family Home	2021	5,550	N/A	Brick and Stone
4602 Sky Harbor Drive	Single-Family Home	2021	4,830	N/A	Brick and Stone
4550 Sky Harbor Drive	Single-Family Home	2021	5,036	N/A	Brick
4546 Sky Harbor Drive	Single-Family Home	2021	5,242	N/A	Brick
4538 Sky Harbor Drive	Single-Family Home	2021	4,822	N/A	Brick and Siding
	AVERAGES:	2021	6,193	#DIV/0!	



HOUSING ANALYSIS FOR CASE NO. Z2023-040

PLANNING AND ZONING DEPARTMENT 385 S. GOLIAD STREET • ROCKWALL, TX 75087 PHONE: (972) 771-7745 • EMAIL: <u>PLANNING@ROCKWALL.COM</u>



1460 Anna Cade



HOUSING ANALYSIS FOR CASE NO. Z2023-040

PLANNING AND ZONING DEPARTMENT 385 S. GOLIAD STREET • ROCKWALL, TX 75087 PHONE: (972) 771-7745 • EMAIL: <u>PLANNING@ROCKWALL.COM</u>





HOUSING ANALYSIS FOR CASE NO. Z2023-040

PLANNING AND ZONING DEPARTMENT 385 S. GOLIAD STREET • ROCKWALL, TX 75087 PHONE: (972) 771-7745 • EMAIL: <u>PLANNING@ROCKWALL.COM</u>



4614 Sky Harbor Drive





HOUSING ANALYSIS FOR CASE NO. Z2023-040

PLANNING AND ZONING DEPARTMENT 385 S. GOLIAD STREET • ROCKWALL, TX 75087 PHONE: (972) 771-7745 • EMAIL: <u>PLANNING@ROCKWALL.COM</u>



4606 Sky Harbor Drive





HOUSING ANALYSIS FOR CASE NO. Z2023-040

PLANNING AND ZONING DEPARTMENT 385 S. GOLIAD STREET • ROCKWALL, TX 75087 PHONE: (972) 771-7745 • EMAIL: <u>PLANNING@ROCKWALL.COM</u>



4550 Sky Harbor Drive





HOUSING ANALYSIS FOR CASE NO. Z2023-040

PLANNING AND ZONING DEPARTMENT 385 S. GOLIAD STREET • ROCKWALL, TX 75087 PHONE: (972) 771-7745 • EMAIL: <u>PLANNING@ROCKWALL.COM</u>



ORDINANCE NO. 23-XX

SPECIFIC USE PERMIT NO. S-2XX

AN ORDINANCE OF THE CITY COUNCIL OF THE CITY OF ROCKWALL. TEXAS. AMENDING THE UNIFIED DEVELOPMENT CODE (UDC) [ORDINANCE NO. 20-02] OF THE CITY OF ROCKWALL, ROCKWALL COUNTY, TEXAS, AS PREVIOUSLY AMENDED, SO AS TO GRANT A SPECIFIC USE PERMIT (SUP) FOR RESIDENTIAL INFILL ADJACENT TO AN ESTABLISHED SUBDIVISION TO ALLOW THE CONSTRUCTION OF A SINGLE-FAMILY HOME ON A 10.00-ACRE TRACT OF LAND, IDENTIFIED AS LOT 1, BLOCK A, BREEZY HILL LANE ADDITION, CITY OF ROCKWALL, ROCKWALL COUNTY, TEXAS; AND MORE SPECIFICALLY DESCRIBED AND DEPICTED IN EXHIBIT 'A' OF THIS ORDINANCE: PROVIDING FOR SPECIAL CONDITIONS; PROVIDING FOR A PENALTY OF FINE NOT TO EXCEED THE SUM OF TWO THOUSAND DOLLARS (\$2,000.00) FOR EACH OFFENSE; PROVIDING FOR A SEVERABILITY CLAUSE; PROVIDING FOR A REPEALER CLAUSE; PROVIDING FOR AN EFFECTIVE DATE.

WHEREAS, the City has received a request by Kaylee and Taylor Henson for the approval of a <u>Specific Use Permit (SUP)</u> for Residential Infill Adjacent to an Established Subdivision on a 10.00acre tract of land identified as Lot 1, Block A, Breezy Hill Lane Addition, City of Rockwall, Rockwall County, Texas, zoned Agricultural (AG) District, addressed as 1325 Breezy Hill Lane, and being more specifically described and depicted in *Exhibit 'A'* of this ordinance, which herein after shall be referred to as the *Subject Property* and incorporated by reference herein; and

WHEREAS, the Planning and Zoning Commission of the City of Rockwall and the governing body of the City of Rockwall, in compliance with the laws of the State of Texas and the ordinances of the City of Rockwall, have given the requisite notices by publication and otherwise, and have held public hearings and afforded a full and fair hearing to all property owners generally, and to all persons interested in and situated in the affected area and in the vicinity thereof, the governing body in the exercise of its legislative discretion has concluded that the Unified Development Code (UDC) [Ordinance No. 20-02] of the City of Rockwall should be amended as follows:

NOW, THEREFORE, BE IT ORDAINED by the City Council of the City of Rockwall, Texas;

SECTION 1. That the Unified Development Code (UDC) [*Ordinance No. 20-02*] of the City of Rockwall, as heretofore amended, be and the same is hereby amended so as to grant a Specific Use Permit (SUP) for *Residential Infill Adjacent to an Established Subdivision* to allow for the construction of a single-family home adjacent to an established subdivision in accordance with Article 04, *Permissible Uses*, the Unified Development Code (UDC) [*Ordinance No. 20-02*] on the *Subject Property*; and,

SECTION 2. That the Specific Use Permit (SUP) shall be subject to the requirements set forth in Subsection 03.01, *General Residential District Standards*, and Subsection 02.01, *Agricultural (AG) District*, of Article 05, *District Development Standards*, of the Unified Development Code

(UDC) [Ordinance No. 20-02] -- as heretofore amended and may be amended in the future -- and with the following conditions:

2.1 OPERATIONAL CONDITIONS

The following conditions pertain to the construction of a single-family home and on the *Subject Property* and conformance to these operational conditions are required:

- 1) The development of the *Subject Property* shall generally conform to the <u>Residential Plot Plan</u> as depicted in *Exhibit 'B'* of this ordinance.
- 2) The construction of a single-family home on the *Subject Property* shall generally conform to the *Building Elevations* depicted in *Exhibit* 'C' of this ordinance.

2.2 COMPLIANCE

Approval of this ordinance in accordance with Subsection 02.02, *Specific Use Permits (SUP)* of Article 11, *Development Applications and Review Procedures*, of the Unified Development Code (UDC) will require the *Subject Property* to comply with the following:

 Upon obtaining a *Building Permit*, should the contractor operating under the guidelines of this ordinance fail to meet the minimum operational requirements set forth herein and outlined in the Unified Development Code (UDC), the City may (*after proper notice*) initiate proceedings to revoke the Specific Use Permit (SUP) in accordance with Subsection 02.02(F), *Revocation*, of Article 11, *Development Applications and Revision Procedures*, of the Unified Development Code (UDC) [Ordinance No. 20-02].

SECTION 3. That the official zoning map of the City be corrected to reflect the changes in zoning described herein.

SECTION 4. That all ordinances of the City of Rockwall in conflict with the provisions of this ordinance be, and the same are hereby repealed to the extent of that conflict.

SECTION 5. Any person, firm, or corporation violating any of the provisions of this ordinance shall be deemed guilty of a misdemeanor and upon conviction shall be punished by a penalty of fine not to exceed the sum of *TWO THOUSAND DOLLARS (\$2,000.00)* for each offence and each and every day such offense shall continue shall be deemed to constitute a separate offense.

SECTION 6. If any section or provision of this ordinance or the application of that section or provision to any person, firm, corporation, situation or circumstance is for any reason judged invalid, the adjudication shall not affect any other section or provision of this ordinance or the application of any other section or provision to any other person, firm, corporation, situation or circumstance, and the City Council declares that it would have adopted the valid portions and applications of the ordinance without the invalid parts and to this end the provisions of this ordinance shall remain in full force and effect.

SECTION 7. That this ordinance shall take effect immediately from and after its passage.

PASSED AND APPROVED BY THE CITY COUNCIL OF THE CITY OF ROCKWALL, TEXAS, THIS THE 2nd DAY OF OCTOBER, 2023.

Trace Johannesen, Mayor

ATTEST:

Kristy Teague, City Secretary

APPROVED AS TO FORM:

Frank J. Garza, City Attorney

1st Reading: <u>September 18, 2023</u>

2nd Reading: October 2, 2023

Exhibit 'A': Location Map

Address: 1325 Breezy Hill Lane

Legal Description: Lot 1, Block A, Breezy Hill Lane Addition



Z2023-040: SUP for 1325 Breezy Hill Lane Ordinance No. 23-<mark>XX</mark>; SUP # S-3<mark>XX</mark>

Exhibit 'B': Residential Plot Plan




Exhibit 'C': Building Elevations

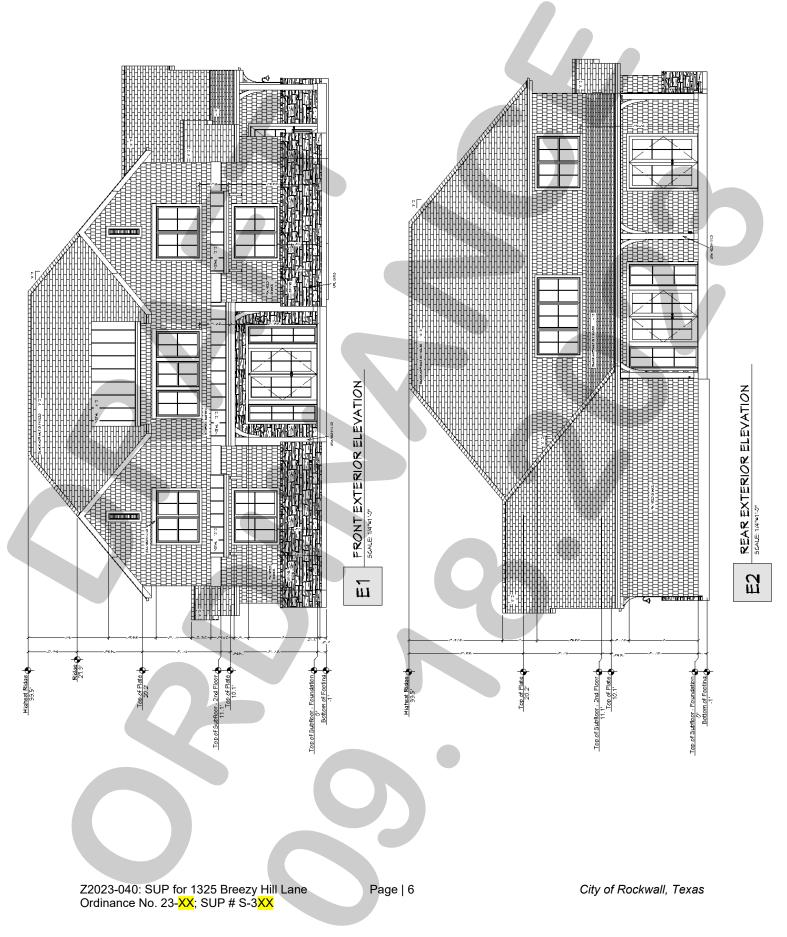



Exhibit 'C': Building Elevations







CITY OF ROCKWALL CITY COUNCIL CASE MEMO

PLANNING AND ZONING DEPARTMENT 385 S. GOLIAD STREET • ROCKWALL, TX 75087 PHONE: (972) 771-7745 • EMAIL: PLANNING@ROCKWALL.COM

TO:	Mayor and City Council
DATE:	September 18, 2023
APPLICANT:	Anthony Loeffel; Kimley-Horn
CASE NUMBER:	Z2023-041; Zoning Change (AG & LI to C)

<u>SUMMARY</u>

Hold a public hearing to discuss and consider a request by Anthony Loeffel of Kimley-Horn on behalf of James Melino of Rockwall 549/I-30 Partners, LP and Conveyor I30 Partners, LP for the approval of a <u>Zoning Change</u> from a Agricultural (AG) District and Light Industrial (LI) District to a Commercial (C) District for a 66.057-acre tract of land identified as Lot 1, Block B; Lot 1R, Block C; and Lot 1, Block D, Rockwall Commercial Addition, City of Rockwall, Rockwall County, Texas, zoned Agricultural (AG) District and Light Industrial (LI) District, situated within the IH-30 Overlay (IH-30 OV) District, generally located at the northwest corner of Stodghill Road and the IH-30 Frontage Road, and take any action necessary.

BACKGROUND

The subject property was annexed by the City Council on December 3, 1985 by *Ordinance No. 85-69* [*Case No. A1985-002*]. At the time of annexation, the subject property was zoned Agricultural (AG) District. According to the December 7, 1993 *Zoning Map*, a portion of the subject property was zoned Highway Commercial (HC) District. This designation was changed to a Light Industrial (LI) District between December 7, 1993 and April 5, 2005 according to the City's *Historic Zoning Maps*. On January 6, 2020, the City Council approved *Case No. P2019-048* (*filed on April 9, 2021*) establishing the subject property as Lot 1, Block D, Rockwall Commercial Addition. The subject property has remained vacant since annexation.

<u>PURPOSE</u>

On August 18, 2023, the applicant -- Anthony Loeffel of Kimley-Horn -- submitted an application requesting to change the zoning of the subject property from an Agricultural (AG) District and a Light Industrial (LI) District to a Commercial (C) District to facilitate the future conveyance of the property.

ADJACENT LAND USES AND ACCESS

The subject property is generally located at the northwest corner of Stodghill Road (*i.e. FM-3549*) and the IH-30 Westbound Frontage Road. The land uses adjacent to the subject property are as follows:

- <u>North</u>: Directly north of the subject property is Justin Road, which is identified as a A4D (*i.e. major arterial, four [4] lane, divided roadway*) on the City's Master Thoroughfare Plan contained in the OURHometown Vision 2040 Comprehensive Plan. Beyond this is a 36.56-acre parcel of land (*i.e. Lot 1, Block A, Rockwall Commercial Addition*) zoned Agricultural (AG) District. North of this parcel is a 120-foot railroad right-of-way, which is owned by the *M. K. & T. Railroad*. Beyond this are 11 tracts of land (*i.e. Tracts 1, 11, 13, 15, 22, 24, 25, 25-01, 25-2, 30, & 31 of the E. M. Elliott Survey, Abstract No. 77*) that are zoned Agricultural (AG) District and Single-Family Estate 1.5 (SFE-1.5) District. Eight (8) of these properties have existing single-family homes situated on them. Beyond this is Airport Road, which is designated as a M4U (*i.e. major collector, four [4] Lane, undivided roadway*) on the City's Master Thoroughfare Plan contained in the OURHometown Vision 2040 Comprehensive Plan.
- <u>South</u>: Directly south of the subject property are two (2) tracts of land (*i.e. a portion of Lot 1, Block C, Rockwall Commercial Park Addition and Tract 5-1 of the J. Lockhart Survey, Abstract No. 134*) that are zoned Light Industrial (LI) District.

Both of these properties have existing industrial buildings situated on them. Beyond this is the westbound lanes of the IH-30 Frontage Road, followed by the main lanes of IH-30, and the eastbound lanes of the IH-30 Frontage Road.

- *East*: Directly east of the subject property is Stodghill Road, which is identified as an A4D (*i.e. major arterial, four [4] lane, divided roadway*) on the City's Master Thoroughfare Plan contained in the OURHometown Vision 2040 Comprehensive Plan. Beyond this are two (2) vacant tracts of land (*i.e. Tracts 10 & 10-3 of the R. Irvine Survey, Abstract No. 120*) zoned Commercial (C) District. East of this are the City limits between the City of Rockwall and the City of Fate and the City of Mobile City.
- <u>West</u>: Directly west of the subject property are multiple vacant parcels of land zoned Agricultural (AG) District, Light Industrial (LI) District, and Commercial (C) District. Beyond this is John King Boulevard, which is identified as a P6D (*i.e. principal arterial, six [6] lane, divided roadway*) on the City's Master Thoroughfare Plan contained in the OURHometown Vision 2040 Comprehensive Plan.

CONFORMANCE TO THE CITY'S CODES

According to Subsection 04.05, *Commercial (C) District*, of Article 05, *District Development Standards*, of the Unified Development Code (UDC), "(t)he Commercial (C) District is the proper zoning classification for most types of commercial development (*e.g. larger shopping centers at major intersections, commercial strips along arterial roadways, etc.*). The land uses specified for the Commercial (C) District include most types of office and retail activity with some special provisions for wholesale land uses." In addition, the Commercial (C) District is a general business zone, and is intended to service most commercial land uses with the exception of land uses that include outside storage. In this case, the applicant has stated that the property is being rezoned to facilitate the future potential sale of the property. According to Article 05, *District Development Standards*, of the Unified Development Code (UDC), the following is a summary of the density and dimensional requirements of the Commercial (C) District:

TABLE 1: COMMERCIAL (C) DISTRICT STANDARDS

MINIMUM LOT AREA	10.000 SE
	10,000 SF
MINIMUM LOT WIDTH	60'
MINIMUM LOT DEPTH	100′
MINIMUM FRONT YARD SETBACK ⁽¹⁾ & ⁽²⁾	15′
MINIMUM SIDE YARD SETBACK ⁽³⁾	10′
MINIMUM REAR YARD SETBACK ⁽³⁾	10′
MINIMUM BETWEEN BUILDINGS ⁽³⁾	15′
MAXIMUM BUILDING HEIGHT ⁽⁴⁾	60′
MAXIMUM LOT COVERAGE	60%
_ MINIMUM LANDSCAPING	20%

GENERAL NOTES:

- 1: FROM FUTURE RIGHT-OF-WAY AS SHOWN ON THE ADOPTED MASTER THOROUGHFARE PLAN OR AS ACTUALLY EXISTS, WHICHEVER IS GREATER.
- ²: PARKING SHOULD NOT BE LOCATED BETWEEN THE FRONT FAÇADE AND THE PROPERTY LINE.
- ³: THE SETBACK CAN BE REDUCED TO ZERO (0) FEET WITH A FIRE RATED WALL.
- ⁴: BUILDING HEIGHT MAY BE INCREASED UP TO 240-FEET IF APPROVED THROUGH A SPECIFIC USE PERMIT (SUP) BY THE PLANNING AND ZONING COMMISSION AND CITY COUNCIL.

If this zoning change is approved and when the subject property is developed, the development will be required to conform to all the requirements of the Unified Development Code (UDC), the International Building Code (IBC), the Rockwall Municipal Code of Ordinances, and any other applicable local, state or federal requirements.

CONFORMANCE WITH OURHOMETOWN VISION 2040 COMPREHENSIVE PLAN

The OURHometown Vision 2040 Comprehensive Plan indicates that the subject property is located within the <u>IH-30 Corridor</u> <u>District</u> and is designated for <u>Special Commercial (SC) Corridor</u> land uses. According to the Comprehensive Plan, the <u>IH-30</u> <u>Corridor District</u> is "...the primary retail corridor for the City of Rockwall ... (t)he Corridor ... has land uses that include retail, personal services, medical, and industrial. In the future, the health of the IH-30 Corridor is vital to maintaining a high per capita sales tax for the City of Rockwall." In addition, the <u>Special Commercial (SC) Corridor</u> is defined as an area that is "...intended to provide commercial/retail and regional commercial/retail activity centers that are intended to support and serve the entire region." This section goes on to state that the appropriate zoning classifications for this land use designation are the Commercial (C) District and Planned Development (PD) District. The applicant's request to change the zoning of the subject property from an Agricultural (AG) District and Light Industrial (LI) District to a Commercial (C) District, is in conformance with the <u>Special Commercial (SC) Corridor</u> land use designation, and appears to conform to the District Strategies contained in the <u>IH-30 Corridor District</u>; however, this will need to be reevaluated for conformance at the time a specific land use is identified for the property.

Staff should point out that the OURHometown Vision 2040 Comprehensive Plan seeks to "...(p)reserve the City's current residential to non-residential land use ratio (*i.e. 80% Residential; 20% Commercial*) in order to maintain a balance mix of land uses for fiscal sustainability ..." [*Section 02.01; CH. 1; Page 1-1*], and that the *Land Use Plan* contained in the Comprehensive Plan was created to guide the City toward the desired 80% residential to 20% non-residential land use balance. Since the proposed zoning change is in conformance to the Future Land Use Plan, the proposed zoning change does not change the mix of residential to non-residential land uses. With this being said, zoning is a discretionary decision for the City Council pending a recommendation from the Planning and Zoning Commission.

INFRASTRUCTURE

Based on the proposed request, the applicant is <u>not</u> proposing to develop the subject property; however, when the property is developed the following infrastructure is required to be constructed to provide adequate public services for the subject property:

- (1) <u>Water Improvements</u>. The development of the subject property will require the construction of a 12-inch waterline per the Master Water Distribution Plan.
- (2) <u>Sewer Improvements</u>. The development of the subject property will require the extension of the existing 12-inch wastewater line in Justin Road to Stodghill Road [*FM-3549*].
- (3) <u>Roadways</u>. Justin Road is identified as an A4D (*i.e. major arterial, four [4] lane, divided roadway*), which requires a minimum of an 85-foot right-of-way and two (2), 25-foot back-to-back concrete streets with a 14-foot median. Currently, half of this roadway has been constructed. When developed the remaining portion of this roadway and any lights or appurtenances will need to be provided. In addition, the applicant will need to construct a five (5) foot sidewalk along Justin Road and/or any other public rights-of-way.
- (4) <u>Drainage</u>. Detention will be required and sized per the Engineering Department's Standards of Design and Construction Manual.

STAFF ANALYSIS

The proposed zoning change is consistent with the Unified Development Code (UDC), and conforms to the OURHometown Vision 2040 Comprehensive Plan.

NOTIFICATIONS

On August 22, 2023, staff mailed 30 notices to property owners and occupants within 500-feet of the subject property. There are no Homeowner's Associations (HOAs) or Neighborhood Organizations within 1,500-feet of the subject property participating in the Neighborhood Notification Program. Additionally, staff posted a sign on the subject property, and advertised the public hearings in the Rockwall Herald Banner as required by the Unified Development Code (UDC). At the time this report was drafted, staff had received one (1) notice in favor of the applicant's request.

CONDITIONS OF APPROVAL

If the City Council chooses to approve the applicant's request to rezone the subject property from an Agricultural (AG) District and a Light Industrial (LI) District to a Commercial (C) District, then staff would propose the following conditions of approval:

(1) Any construction resulting from the approval of this <u>Zoning Change</u> shall conform to the requirements set forth by the Unified Development Code (UDC), the International Building Code (IBC), the Rockwall Municipal Code of Ordinances, city adopted engineering and fire codes and with all other applicable regulatory requirements administered and/or enforced by the state and federal government.

PLANNING AND ZONING COMMISSION

On September 12, 2023, the Planning and Zoning Commission approved a motion to recommend approval of the *Zoning Change* by a vote of 6-0, with Commissioner Womble absent.

	DEVELOPMENT APPLICA City of Rockwall Planning and Zoning Department 385 S. Goliad Street Rockwall, Texas 75087	ATION PL NO CIT SIG DIR CIT	AFF USE ONLY ANNING & ZONING CAS T <u>E:</u> THE APPLICATION Y UNTIL THE PLANNIN NED BELOW. ECTOR OF PLANNING Y ENGINEER:	IS NOT CONSID G DIRECTOR AN	ID CITY ENG	
PLEASE CHECK THE	APPROPRIATE BOX BELOW TO INDICATE THE TYPE (OF DEVELOPMENT R	EQUEST [SELECT OI	NLY ONE BOX	l:	
PRELIMINARY FINAL PLAT (\$3 REPLAT (\$300) AMENDING OR PLAT REINSTA	(\$100.00 + \$15.00 ACRE) ¹ PLAT (\$200.00 + \$15.00 ACRE) ¹ 300.00 + \$20.00 ACRE) ¹ 00 + \$20.00 ACRE) ¹ MINOR PLAT (\$150.00) TEMENT REQUEST (\$100.00)	Image: Second Control of the second	ICATION FEES: HANGE (\$200.00 + \$1 JSE PERMIT (\$200.00 DPMENT PLANS (\$20 CATION FEES: OVAL (\$75.00) REQUEST/SPECIAL THE FEE, PLEASE USE TH F. FOR REQUESTS ON LESS	0 + \$15.00 ACF 00.00 + \$15.00 EXCEPTIONS E EXACT ACREAGE	ACRE) ¹ (\$100.00) ² E WHEN MULTIF	LYING BY THE
	E PLAN/ELEVATIONS/LANDSCAPING PLAN (\$100.00)	2: A \$1,000.00 FEE	WILL BE ADDED TO THE RUCTION WITHOUT OR NO	E APPLICATION FE	E FOR ANY R	EQUEST THAT
PROPERTY INFO	ORMATION [PLEASE PRINT]					
ADDRES	S NORTHEAST CORNER OF FM 3549 AND EAS	T INTERSTATE 30				
SUBDIVISIO	N ROCKWALL COMMERCIAL			SEE SURVEY	BLOCK	SEE SURVEY
GENERAL LOCATIO	NORTHEAST CORNER OF FM 3549 AND EAS	T INTERSTATE 30				
ZONING, SITE P	LAN AND PLATTING INFORMATION [PLEA	SE PRINT]				
CURRENT ZONIN	G AG & LI	CURRENT US	E NONE			
PROPOSED ZONIN	G COMMERCIAL (C) Zoning District	PROPOSED US	E COMMERCIAL/	RETAIL		
ACREAG	E 65.147 LOTS [CURREN]	T] 1	LOTS [PROPOSED]	1	
REGARD TO ITS	<u>D PLATS</u> : BY CHECKING THIS BOX YOU ACKNOWLEDGE APPROVAL PROCESS, AND FAILURE TO ADDRESS ANY OF DENIAL OF YOUR CASE.					
OWNER/APPLIC	ANT/AGENT INFORMATION [PLEASE PRINT/C	HECK THE PRIMARY CO	NTACT/ORIGINAL SIG	NATURES ARE	REQUIRED	
	ROCKWALL 549/I-30 PARTNERS, L.P.		KIMLEY-HORN			
CONTACT PERSON	JAMES MELINO	CONTACT PERSON	ANTHONY LOEF	FEL		
ADDRESS	8750 CENTRAL EXPRESSWAY	ADDRESS	400 N. OKLAHO	MA DR, SUIT	E 105	
	SUITE 1735					

CITY, STATE & ZIP	DALLAS, TEXAS, 75231	CITY, STATE & ZIP	CELINA, TEXAS, 75009
PHONE	214-691-2556	PHONE	469-301-2581
E-MAIL	jim@cambridgecos.com	E-MAIL	ANTHONY.LOEFFEL@KIMLEY-HORN.COM

[OWNER] THE UNDERSIGNED, WHO

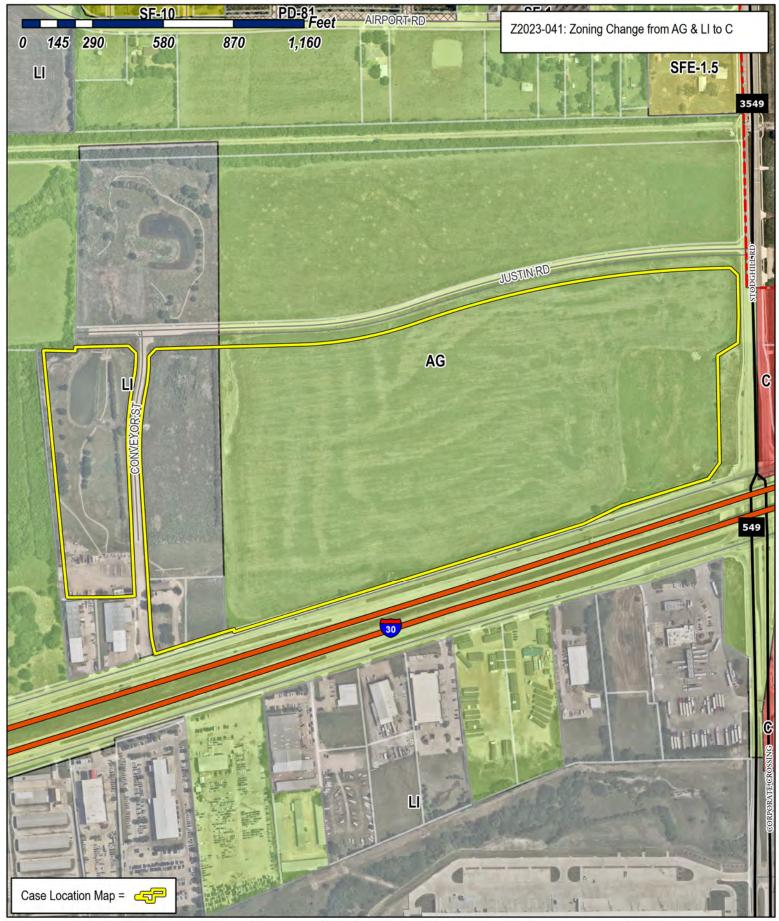
"I HEREBY CERTIFY THAT I AM THE OWNER FOR THE PURPOSE OF THIS APPLICATION; ALL INFORMATION SUBMITTED HERE	
\$1,177.21 TO COVER THE COST OF THIS APPLICATION, HAS BEEN PAID TO THE CITY OF ROC	
SUBMITTED IN CONJUNCTION WITH THIS APPLICATION. IF SUCH REPRODUCTION IS ASSOCIATED OR IN RESPONSE TO A RE	
IPH A	KELSEY ULRICH
GIVEN UNDER MY HAND AND SEAL OF OFFICE ON THIS THE 18th DAY OF August 2023	Notary ID #133863336 My Commission Expires
OWNER'S SIGNATURE BY and Wellen , Auth. Ref.	My Commission Expires July 18, 2026
NOTARY PUBLIC IN AND FOR THE STATE OF TEXAS KUSUN Unch	MY COMMISSION EXPIRES JULY 18, DOZG

DEVELOPMENT APPLICATION * CITY OF ROC WALL * 385 SOUTH GOLIAD STREET * ROCKWALL, TX 75087 * [P] (972) 771-7745

	DEVELOPMENT APPLIC City of Rockwall Planning and Zoning Department 385 S. Goliad Street Rockwall, Texas 75087		PLANI <u>NOTE</u> CITY U SIGNE DIREC CITY E	F USE ONLY NING & ZONING CASE NO. THE APPLICATION IS NOT CONSIDERED ACCEPTED BY THE UNTIL THE PLANNING DIRECTOR AND CITY ENGINEER HAVE ED BELOW. CTOR OF PLANNING: ENGINEER:
	APPROPRIATE BOX BELOW TO INDICATE THE TYPE			Contraction of the second s
PRELIMINARY FINAL PLAT (\$3 REPLAT (\$300. AMENDING OR PLAT REINSTA	(\$100.00 + \$15.00 ACRE) ¹ PLAT (\$200.00 + \$15.00 ACRE) ¹ 300.00 + \$20.00 ACRE) ¹ 00 + \$20.00 ACRE) ¹ & MINOR PLAT (\$150.00) TEMENT REQUEST (\$100.00)	ZONING SPECIFI PD DEV OTHER AP	ELOP ELOP EMOV	CATION FEES: NGE (\$200.00 + \$15.00 ACRE) ¹ E PERMIT (\$200.00 + \$15.00 ACRE) ^{1 & 2} MENT PLANS (\$200.00 + \$15.00 ACRE) ¹ ATION FEES: /AL (\$75.00) EQUEST/SPECIAL EXCEPTIONS (\$100.00) ²
	CATION FEES: 50.00 + \$20.00 ACRE) ¹ E PLAN/ELEVATIONS/LANDSCAPING PLAN (\$100.00)	1: IN DETERMIN PER ACRE AMO 2: A <u>\$1,000.00</u>	DUNT. F	HE FEE, PLEASE USE THE EXACT ACREAGE WHEN MULTIPLYING BY THE FOR REQUESTS ON LESS THAN ONE ACRE, ROUND UP TO ONE (1) ACRE. VILL BE ADDED TO THE APPLICATION FEE FOR ANY REQUEST THAT CTION WITHOUT OR NOT IN COMPLIANCE TO AN APPROVED BUILDING
PROPERTY INF	ORMATION [PLEASE PRINT]			
ADDRES		ST INTERSTATE 30	D	
SUBDIVISIO	N ROCKWALL COMMERCIAL			LOT SEE BLOCK SEE
GENERAL LOCATIO		ST INTERSTATE 30		SURVEY BLOCK SURVEY
	LAN AND PLATTING INFORMATION [PLE/	ASE PRINT]		
CURRENT ZONIN	G Light Industrial	CURRENT	USE	NONE
PROPOSED ZONIN	G COMMERCIAL (C) Zoning District	PROPOSED	USE	COMMERCIAL/RETAIL
ACREAG	E 0.91 LOTS [CURREN	NT] 1		LOTS [PROPOSED] 1
REGARD TO ITS	<u>D PLATS</u> : BY CHECKING THIS BOX YOU ACKNOWLEDGE APPROVAL PROCESS, AND FAILURE TO ADDRESS ANY O DENIAL OF YOUR CASE.	THAT DUE TO THE F STAFF'S COMMENT	PASSA TS BY	AGE OF <u>HB3167</u> THE CITY NO LONGER HAS FLEXIBILITY WI THE DATE PROVIDED ON THE DEVELOPMENT CALENDAR WI
OWNER/APPLIC	ANT/AGENT INFORMATION [PLEASE PRINT/C	CHECK THE PRIMARY	CONT	TACT/ORIGINAL SIGNATURES ARE REQUIRED]
OWNER	CONVEYOR I30 PARTNERS LP			KIMLEY-HORN
CONTACT PERSON	JAMES MELINO	CONTACT PERS	ON	ANTHONY LOEFFEL
ADDRESS	8750 CENTRAL EXPRESSWAY	ADDRE	SS	400 N. OKLAHOMA DR, SUITE 105
	SUITE 1735			
CITY, STATE & ZIP	DALLAS, TEXAS, 75231	CITY, STATE &	ZIP	CELINA, TEXAS, 75009
PHONE	214-691-2556	PHO	NE	469-301-2581
E-MAIL	jim@cambridgecos.com	E-M	AIL	ANTHONY.LOEFFEL@KIMLEY-HORN.COM
NOTARY VERIE				

BEFORE ME, THE UNDERSIGNED AUTHORITY, ON THIS DAY PERSONALLY APPEARED JAMES MELINO STATED THE INFORMATION ON THIS APPLICATION TO BE TRUE AND CERTIFIED THE FOLLOWING: [OWNER] THE UNDERSIGNED, WHO

"I HEREBY CERTIFY THAT I AM THE OWNER FOR THE PURPOSE OF THIS APPLICATION; ALL INFORMATION SUBMITTED HE	REIN IS TRUE AND CORRECT; AND THE APPLICATION FEE OF
\$215, TO COVER THE COST OF THIS APPLICATION, HAS BEEN PAID TO THE CITY OF RC	DCKWALL ON THIS THE DAY OF
. 20	LL (I.E. "CITY") IS AUTHORIZED AND PERMITTED TO PROVIDE
INFORMATION CONTAINED WITHIN THIS APPLICATION TO THE PUBLIC. THE CITY IS ALSO AUTHORIZED AND PERM	MITTED TO REPRODUCE ANY COPYRIGHTED INFORMATION
SUBMITTED IN CONJUNCTION WITH THIS APPLICATION, IF SUCH REPRODUCTION IS ASSOCIATED OR IN RESPONSE TO A F	REQUEDT BAT UBLICING ORMATION.
GIVEN UNDER MY HAND AND SEAL OF OFFICE ON THIS THE 18th DAY OF August . 2023. OWNER'S SIGNATURE BY: Sungelecture, August .	KELSEY ULRICH Notary ID #133863336 My Commission Expires July 18, 2026
NOTARY PUBLIC IN AND FOR THE STATE OF TEXAS VUSCYUNCH	MY COMMISSION EXPIRES JULY 19, COLO
DEVELOPMENT APPLICATION & CITY OF ROCKWALL & 385 SOUTH GOLIAD STREET & ROCKV	VALL, TX 75087 * [P] (972) 771-7745

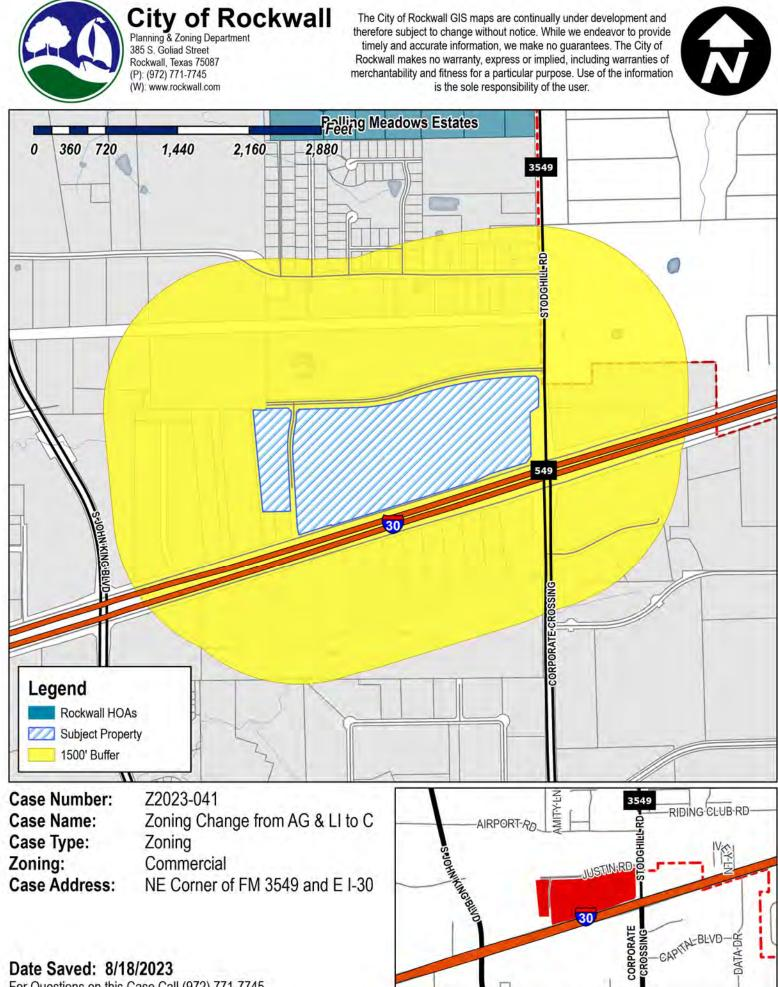




City of Rockwall Planning & Zoning Department 385 S. Goliad Street Rockwall, Texas 75087 (P): (972) 771-7745 (W): www.rockwall.com

The City of Rockwall GIS maps are continually under development and therefore subject to change without notice. While we endeavor to provide timely and accurate information, we make no guarantees. The City of Rockwall makes no warranty, express or implied, including warranties of merchantability and fitness for a particular purpose. Use of the information is the sole responsibility of the user.





For Questions on this Case Call (972) 771-7745

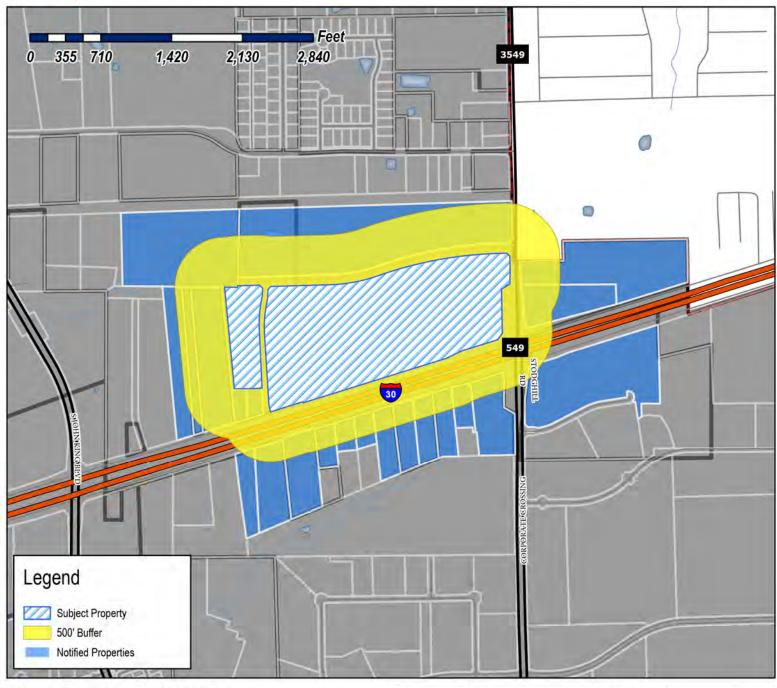
City of Rockwall Planning & Zoning Department 385 S. Goliad Street

Rockwall, Texas 75087 (P): (972) 771-7745

(W): www.rockwall.com

The City of Rockwall GIS maps are continually under development and therefore subject to change without notice. While we endeavor to provide timely and accurate information, we make no guarantees. The City of Rockwall makes no warranty, express or implied, including warranties of merchantability and fitness for a particular purpose. Use of the information is the sole responsibility of the user.





Case Number: Case Name: Case Type: Zoning: Case Address:

Z2023-041 Zoning Change from AG & LI to C Zoning Commercial NE Corner of FM 3549 and E I-30



Date Saved: 8/18/2023 For Questions on this Case Call: (972) 771-7746

MYASIN INVESTMENTS LLC 11243 SHADY TRL DALLAS, TX 75229

THE STATE OF TEXAS, BY AND THROUGH THE TEXAS TRANSPORTATION COMMISSION 125 E 11TH STREET AUSTIN, TX 78701

> RESIDENT 1785 E 130 ROCKWALL, TX 75087

RESIDENT 1805 E I30 ROCKWALL, TX 75087

GENESTA PARTNERSHIP 1850 E INTERSTATE 30 ROCKWALL, TX 75087

RESIDENT 1900 E INTERSTATE 30 ROCKWALL, TX 75087

RESIDENT 1990 E 130 ROCKWALL, TX 75087

SALEHOUN FAMILY LIMITED PARTNERSHIP 39650 LYNDON B JOHNSON FWY DALLAS, TX 75237

ROCKWALL 549/I30 PARTNERS LP 8750 N CENTRAL EXPWY SUITE 1735 DALLAS, TX 75231

GREG OLLOM MANAGEMENT LLC 941 CORNELIUS RD ROCKWALL, TX 75087 MHC I30 LP 12001 N CENTRAL EXPRESSWAY SUITE 875 DALLAS, TX 75243

RAFIZADEH M & M FAMILY LTD C/O REPUBLIC MOTORSPORTS INC 12707 SOUTHWEST FREEWAY STAFFORD, TX 77477

> RESIDENT 1790 E 130 ROCKWALL, TX 75087

> RESIDENT 1810 S I30 ROCKWALL, TX 75087

> RESIDENT 1860 E 130 ROCKWALL, TX 75087

RESIDENT 1960 E 130 ROCKWALL, TX 75087

STRUCTURED REA- ROCKWALL LAND LLC 2801 E. CAMELBACK ROAD SUITE 200 PHOENIX, AZ 85016

> MOORE MICHAEL F 557 MARIAH BAY DR HEATH, TX 75032

CONVEYOR I30 PARTNERS LP 8750 N CENTRAL EXPY SUITE 1735 DALLAS, TX 75231

LOVE'S COUNTRY STORES INC PO BOX 26210 OKLAHOMA CITY, OK 73126 LINE 5 HOLDINGS LP 1201 N RIVERFRONT BLVD SUITE 100 DALLAS, TX 75207

PRITCHARD DONNA CULLINS & KIMBERLY CULLINS COLLICHIO TRUSTEES 1610 SHORES BLVD ROCKWALL, TX 75087

> RESIDENT 1795 130 ROCKWALL, TX 75087

SELF SCOTT & JANET 1830 E INTERSTATE 30 STE 100 ROCKWALL, TX 75087

> RESIDENT 1880 I30 RD ROCKWALL, TX 75087

RESIDENT 1970 I30 SOUTH SERVICE RD ROCKWALL, TX 75087

JAMES COLLIER PROPERTIES INC 3333 MILLER PARK SOUTH GARLAND, TX 75042

CAVENDER INVESTMENT PROPERTIES E LTD 7820 SOUTH BROADWAY TYLER, TX 75703

> MIRANDA VINOD 9105 BRIARCREST DR ROWLETT, TX 75088

ROCKWALL AA RE LLC PO BOX 775 ROYSE CITY, TX 75189

PUBLIC NOTICE

CITY OF ROCKWALL PLANNING AND ZONING DEPARTMENT PHONE: (972) 771-7745 EMAIL: PLANNING@ROCKWALL.COM

Property Owner and/or Resident of the City of Rockwall:

You are hereby notified that the City of Rockwall Planning and Zoning Commission and City Council will consider the following application:

Z2023-041: Zoning Change from AG & LI to C

Hold a public hearing to discuss and consider a request by Anthony Loeffel of Kimley-Horn on behalf of James Melino of Rockwall 549/I-30 Partners, LP and Conveyor I30 Partners, LP for the approval of a <u>Zoning Change</u> from a Agricultural (AG) District and Light Industrial (LI) District to a Commercial (C) District for a 66.057-acre tract of land identified as Lot 1, Block B; Lot 1R, Block C; and Lot 1, Block D, Rockwall Commercial Addition, City of Rockwall, Rockwall County, Texas, zoned Agricultural (AG) District and Light Industrial (LI) District, generally located at the northwest corner of Stodghill Road and the IH-30 Frontage Road, and take any action necessary.

For the purpose of considering the effects of such a request, the Planning and Zoning Commission will hold a public hearing on <u>*Tuesday, September 12, 2023 at 6:00 PM*</u>, and the City Council will hold a public hearing on <u>*Monday, September 18, 2023 at 6:00 PM*</u>. These hearings will be held in the City Council Chambers at City Hall, 385 S. Goliad Street.

As an interested property owner, you are invited to attend these meetings. If you prefer to express your thoughts in writing please return the form to:

Ryan Miller Rockwall Planning and Zoning Dept. 385 S. Goliad Street Rockwall, TX 75087

You may also email your comments to the Planning Department at planning@rockwall.com. If you choose to email the Planning Department please include your name and address for identification purposes.

Your comments must be received by Monday, September 18, 2023 at 4:00 PM to ensure they are included in the information provided to the City Council.

Sincerely,

Ryan Miller, AICP Director of Planning & Zoning





PLEASE RETURN THE BELOW FORM

Case No. Z2023-041: Zoning Change from AG & LI to C

Please place a check mark on the appropriate line below:

I am in favor of the request for the reasons listed below.

I am opposed to the request for the reasons listed below.

Name:

Address:

Tex. Loc. Gov. Code, Sec. 211.006 (d) If a proposed change to a regulation or boundary is protested in accordance with this subsection, the proposed change must receive, in order to take effect, the affirmative vote of at least three-fourths of all members of the governing body. The protest must be written and signed by the owners of at least 20 percent of either: (1) the area of the lots or land covered by the proposed change; or (2) the area of the lots or land immediately adjoining the area covered by the proposed change and extending 200 feet from that area.

PLEASE SEE LOCATION MAP OF SUBJECT PROPERTY ON THE BACK OF THIS NOTICE

I LEADE RETURN THE DELOW FORM

Case No. Z2023-041: Zoning Change from AG & LI to C

Please place a check mark on the appropriate line below:

Im am in favor of the request for the reasons listed below.

I am opposed to the request for the reasons listed below.

No OBSECTION TO THE CHANGE IN ZONING Name: DONNA PRITCHARD Address: 1410 SHORES BLVD. - ROCKWALL 75087

Tex. Loc. Gov. Code, Sec. 211.006 (d) If a proposed change to a regulation or boundary is protested in accordance with this subsection, the proposed change must receive, in order to take effect, the affirmative vote of at least three-fourths of all members of the governing body. The protest must be written and signed by the owners of at least 20 percent of either: (1) the area of the lots or land covered by the proposed change; or (2) the area of the lots or land immediately adjoining the area covered by the proposed change and extending 200 feet from that area.

PLEASE SEE LOCATION MAP OF SUBJECT PROPERTY ON THE BACK OF THIS NOTICE

CITY OF ROCKWALL • PLANNING AND ZONING DEPARTMENT • 385 S. GOLIAD STREET • ROCKWALL, TEXAS 75087 • P: (972) 771-7745 • E: PLANNING@ROCKWALL.COM Page 408 of 510

Kimley »Horn

August 18, 2023

Mr. Ryan Miller Director of Planning City of Rockwall 385 S. Goliad Rockwall, TX 75087

RE: Proposed Zoning Change at NWC of FM 3549 and IH-30 Letter of Explanation Rockwall, Texas

Mr. Miller:

At the request of the Owner parcel 114981, 114982, 26819 and 26818 per Rockwall CAD, we are requesting a zoning change of the approximately 66 acres of land at the northwest corner of FM 3549 and Interstate 30. We are requesting a straight zoning change from Agricultural and Light Industrial to Commercial (C) Zoning District.

Sincerely,

July HAI

Anthony Loeffel, P.E.

TRACT 1

BEING a tract of land situated in the E.M. Elliot Survey, Abstract No. 77 and John Lockhart Survey, Abstract No. 134, City of Rockwall, Rockwall County, Texas and being all of Lot 1R, Block C of Rockwall Commercial, an addition to the City of Rockwall, Texas, according to the Plat thereof recorded in Instrument No. 2021000008470 of the Plat Records of Rockwall County, Texas.

TRACT 2

BEING a tract of land situated in the E.M. Elliott Survey, Abstract No. 77 and the John Lockhart Survey, Abstract No. 134, City of Rockwall, Rockwall County, Texas and being a portion of Lot 1, Block B of Rockwall Commercial, an addition to the City of Rockwall, Texas according to the plat thereof recorded in Instrument Number 2021000008470, Plat Records of Rockwall County, Texas, and being a portion of Lot 1, Block D of Rockwall Commercial Park an addition to the City of Rockwall, Texas, according to the plat thereof recorded in Cabinet B, Slide 206, Plat Records of Rockwall County, Texas, same being a portion of a called 8.40 gross acre tract of land, described in a Special Warranty Deed to Conveyor/I-30 Partners LP, as recorded in Volume 7077, Page 201, Real Property Records of Rockwall County, Texas, and being more particularly described by the metes and bounds as follows:

BEGINNING at a 5/8" iron rod with a cap stamped "TXDOT" found for the southwest corner of said Lot 1, Block D and the northeast corner of the intersection of northerly right-of-way line of Interstate Highway 30 (a variable width right-of-way) with the easterly right-of-way line of Conveyors Street (a 60-foot right-of-way), same being at the beginning of a non-tangent curve to the right with a radius of 397.84 feet, a central angle of 13°52'57", and a chord bearing and distance of North 10°51'16" West, 96.16 feet;

THENCE in a northerly direction, along the common line of said Lot 1, Block D and the easterly right-of-way line of said Conveyors Street, and with said non-tangent curve to the right, an arc distance of 96.40 feet to a 5/8" iron rod with a red plastic cap stamped "KHA" set for corner;

THENCE North 03°13'23" West, continuing along the common line of said Lot 1, Block D and the easterly right-of-way line of said Conveyors Street, passing at a distance of 228.03 feet a 5/8" iron rod with a red plastic cap stamped "KHA" found for the northernmost southwest corner of said Lot 1, Block B, continuing along the common line of said Lot 1, Block B and the easterly right-of-way line of said Conveyors Street a total distance of 706.26 feet to a 5/8" iron rod with a red plastic cap stamped "KHA" found at the beginning of a tangent curve to the right with a radius of 1,170.00 feet, a central angle of 15°08'16", and a chord bearing and distance of North 04°20'45" East, 308.22 feet;

THENCE in a northerly direction, along the common line of said Lot 1, Block B and the easterly right-of-way line of said Conveyors Street the following courses and distances:

In a northerly direction, with said tangent curve to the right, an arc distance of 309.12 feet to the beginning of a reverse curve to the left with a radius of 530.00 feet, a central angle of 13°38'17", and a chord bearing and distance of North 05°05'50" East, 125.86 feet, from which a 5/8" iron rod with plastic cap stamped "KHA" found bears South 57°02'14" East, a distance of 0.35 feet;

In a northerly direction, with said reverse curve to the left, an arc distance of 126.15 feet to a 5/8" iron rod with a red plastic cap stamped "KHA" found for corner;

North 01°43'20" West, a distance of 9.59 feet to a 5/8" iron rod with plastic cap stamped "KHA" found for the most southerly northwest corner of said Lot 1, Block B same being the southernmost end of a right-of-way corner clip at the intersection of the east right-of-way line of said Conveyors Street and the south right-of-way line of Justin Road (a 85' right-of-way), recorded in 2021000008470, Plat Records of Rockwall County, Texas;

THENCE North 43°16'40" East, along said right-of-way corner clip, a distance of 42.43 feet to a 5/8" iron rod with plastic cap stamped "KHA" found for the northernmost end of said right-of-way clip same being the most northerly northwest corner of said Lot 1, Block B;

THENCE North 88°16'40" East, along the common line of the southerly right-of-way line of said Justin Road and the north line of said Lot 1, Block B, a distance of 261.47 feet to a point for corner on the easterly line of said 8.40 gross acre tract and the westerly line of a called 80.79-acre tract of land, described in a Special Warranty Deed to Rockwall 549/I-30 Partners, L.P., recorded in Volume 4924, Page 273, Real Property Records of Rockwall County, Texas;

THENCE South 01°12'38" East, departing the common line of the southerly right-of-way line of said Justin Road and the north line of said Lot 1, Block B, along the easterly line of said 8.40 gross acre tract and the westerly line of said 80.79-acre tract and crossing said Lot 1, Block B, a distance of 944.82 feet to a 1/2-inch iron rod found for the easterly, southeast corner of said 8.40 gross acre tract and the northeast corner of a called 1.00 acre tract of land, described in a Special Warranty Deed to Rockwall 549/I-30 Partners, L.P., recorded in Volume 5319, Page 243, Real Property Records of Rockwall County, Texas, same also being an ell corner of said Lot 1, Block B;

THENCE South 87°29'50" West, along the southerly line of said 8.40 gross acre tract, the southerly line of said Lot 1, Block B, and the northerly line of said called 1.00-acre tract, a distance of 163.20 feet to a 1/2-inch iron rod found for the northwest corner of said 1.00-acre tract and an ell corner of said 8.40 gross acre tract;

THENCE South 01°17'14" East, departing the southerly line of said Lot 1, Block B, along an easterly line of said 8.40 gross acre tract and the westerly line of said 1.00-acre tract and crossing aforesaid Lot 1, Block D, a distance of 288.54 feet to a 1/2-inch iron rod with a plastic cap, stamped "RPLS 5034" found for the southwest corner of said 1.00-acre tract, the southerly and the southeast corner of said 8.40 gross acre tract, same being on the southerly line of aforesaid Lot 1, Block D and the northerly right-of-way line of aforesaid Interstate Highway 30;

THENCE South 72°46'08" West, along the southerly line of said 8.40 gross acre tract, the southerly line of said Lot 1, Block D and along the northerly right of way line of said Interstate Highway 30, a distance of 136.40 feet to the **POINT OF BEGINNING** and containing 349,085 square feet or 8.014 acres of land, more or less.

TRACT 3

BEING a tract of land situated in the E.M. Elliott Survey, Abstract No. 77 and the John Lockhart Survey, Abstract No. 134, City of Rockwall, Rockwall County, Texas and being a portion of Lot 1, Block B of Rockwall Commercial, an addition to the City of Rockwall, Texas according to the plat thereof recorded in Instrument Number 2021000008470, Plat Records of Rockwall County, Texas, and a portion of Lot 1, Block D of Rockwall Commercial Park an addition to the City of Rockwall, Texas, according to the plat thereof recorded in Cabinet B, Slide 206, Plat Records of Rockwall County, Texas, same being a portion of a called 80.79-acre tract of land, described in a Special Warranty Deed to Rockwall 549/I-30 Partners, L.P., recorded in Volume 4924, Page 273, and all of a called 1.00-acre tract of land, described in a Special Warranty Deed to Rockwall 549/I-30 Partners, L.P., recorded in Volume 5319, Page 243, both of the Real Property Records of Rockwall County, Texas, and being more particularly described by the metes and bounds as follows:

BEGINNING at a 5/8" iron rod with a red plastic cap stamped "KHA" found for the most southerly southeast corner of said Lot 1, Block B and in the northerly right-of-way line of Interstate Highway 30 (a variable width right-of-way);

THENCE along the common line of said Lot 1, Block B and the northerly right-of-way line of said Interstate Highway 30, the following courses and distances:

South 72°46'18" West, a distance of 384.46 feet to a 5/8" iron rod with a red plastic cap stamped "KHA" set for corner;

South 64°14'27" West, a distance of 202.24 feet to a 5/8" iron rod with a red plastic cap stamped "KHA" set for corner;

THENCE South 72°46'08" West, continuing along said common line and the south line of said Lot 1, Block D, and passing at a distance of 1507.74 feet a 5/8" iron rod with a red plastic cap stamped "KHA" found for the southeast corner of said Lot 1, Block D, continuing along said line a total distance of 1,677.69 feet to a 1/2-inch iron rod found for the southwest corner of aforesaid 1.00-acre tract, same being the southerly, southeast corner of a called 8.40 gross acre tract of land, described in a Special Warranty Deed to Conveyor/I-30 Partners LP, as recorded in Volume 7077, Page 201, Real Property Records of Rockwall County, Texas;

THENCE North 01°17'14" West, departing the northerly right-of-way line of said Interstate Highway 30 and the southerly line of said Lot 1, Block D, along an easterly line of said 8.40 gross acre tract and the westerly line of said 1.00-acre tract and crossing said Lot 1, Block D, a distance of 288.54 feet to a 1/2-inch iron rod found for the northwest corner of said 1.00-acre tract and an ell corner of said 8.40 gross acre tract, same also being on a southerly line of aforesaid Lot 1, Block B;

THENCE North 87°29'50" East, along the southerly line of said 8.40 gross acre tract, the southerly line of said Lot 1, Block B, and the northerly line of said called 1.00-acre tract, a distance of 163.20 feet to a 1/2-inch iron rod found for the northeast corner of said 1.00-acre tract and the easterly, southeast corner of said 8.40 gross acre tract and an ell corner of said Lot 1, Block B, same being on the westerly line of aforesaid 80.79-acre tract;

THENCE North 01°12'38" West, departing the southerly line of said Lot 1, Block B, along the easterly line of said 8.40 gross acre tract and the westerly line of said 80.79-acre tract and crossing said Lot 1, Block B, a distance of 944.82 feet to a point for on the corner on the south right-of-way line of Justin Road (a 85' right-of-way), recorded in 2021000008470, Plat Records of Rockwall County, Texas and the north line of said Lot 1, Block B;

THENCE along the common line of the southerly right-of-way line of said Justin Road and the north line of said Lot 1, Block B, the following courses and distance:

North 88°16'40" East, a distance of 331.59 feet to a 5/8" iron rod with a red plastic cap stamped "KHA" found at the beginning of a tangent curve to the left with a radius of 1,592.50 feet, a central angle of 17°40'38", and a chord bearing and distance of North 79°26'21" East, 489.38 feet;

In an easterly direction, with said tangent curve to the left, an arc distance of 491.33 feet to a 5/8" iron rod with a red plastic cap stamped "KHA" found at the beginning of a reverse curve to the right with a radius of 3,979.40 feet, a central angle of 18°16'32", and a chord bearing and distance of North 79°44'18" East, 1,263.93 feet;

In an easterly direction, with said reverse curve to the right, an arc distance of 1,269.31 feet to a 5/8" iron rod with a red plastic cap stamped "KHA" found for corner;

North 88°52'34" East, a distance of 49.83 feet to a 5/8" iron rod with a red plastic cap stamped "KHA" found for the most northerly northeast corner of said Lot 1, Block B same being the northernmost end of a right-of-way corner clip at the intersection of the south right-of-way line of said Justin Road and the west right-of-way line of F.M. Highway 3549 (a variable width right-of-way);

THENCE South 46°07'44" East, along said right-of-way corner clip, a distance of 42.43 feet to a 5/8" iron rod with a red plastic cap stamped "KHA" found for the southernmost corner of said corner clip same being the most southerly northeast corner of said Lot 1, Block B;

THENCE along the westerly right-of-way line of said F.M. Highway 3549 and the east line of said Lot 1, Block B the following courses and distances:

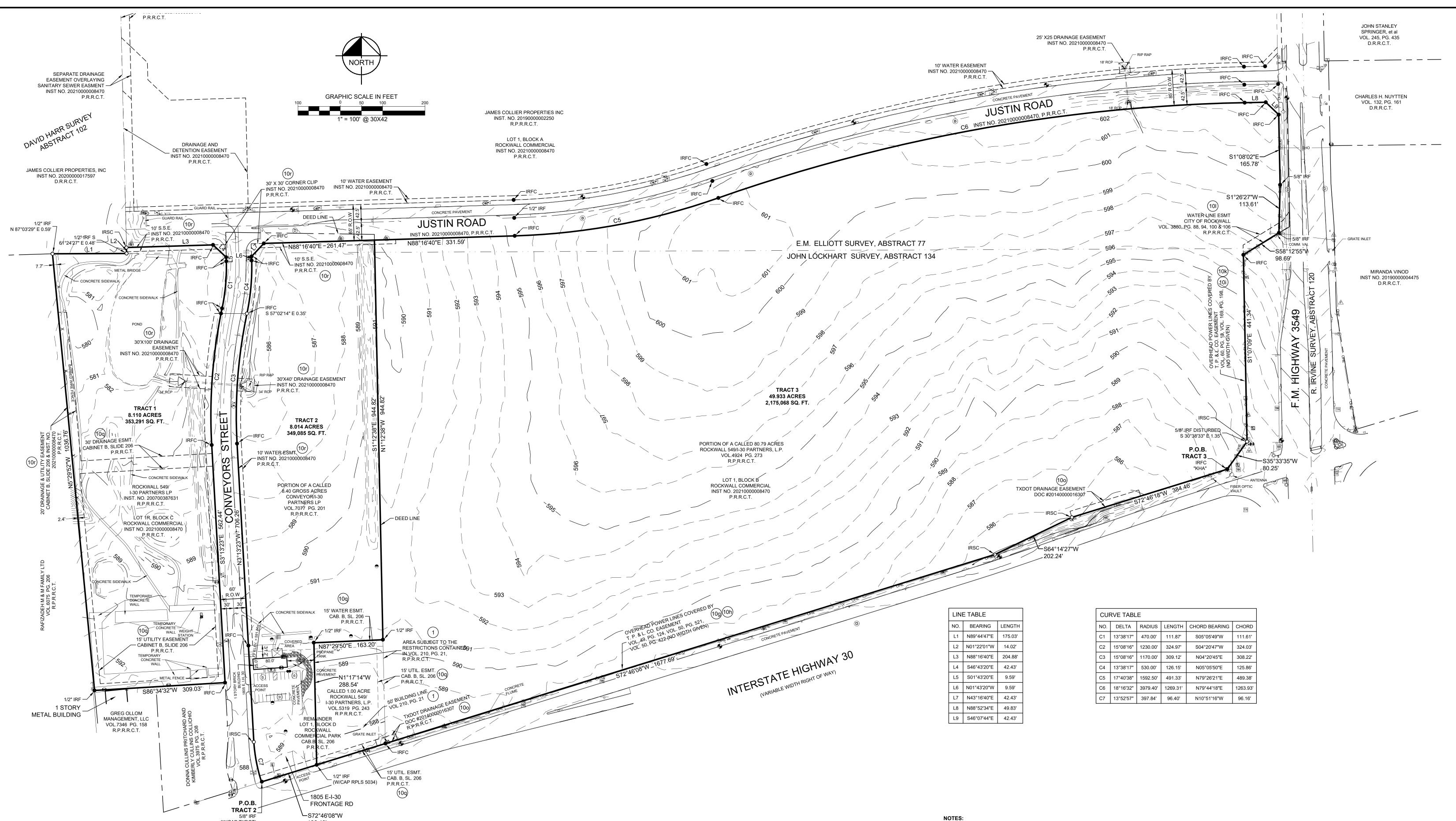
South 01°08'02" East, a distance of 165.78 feet to a 5/8" iron rod found for corner;

South 01°26'27" West, a distance of 113.61 feet to a 5/8" iron rod found for corner;

South 58°12'55" West, a distance of 98.69 feet to a 5/8" iron rod with a red plastic cap stamped "KHA" found for corner;

South 01°07'09" East, a distance of 441.34 feet to a 5/8" iron rod with a red plastic cap stamped "KHA" set for the northernmost southeast corner of said Lot 1, Block B, from which a 5/8" iron rod found (disturbed) bears South 30°38'33" East, a distance of 1.35 feet;

South 35°33'35" West, a distance of 80.25 feet to the **POINT OF BEGINNING** and containing 2,175,068 square feet or 49.933 acres of land, more or less.



DESCRIPTION OF SURVEYED PROPERTY:

TRACT 1

BEING a tract of land situated in the E.M. Elliot Survey, Abstract No. 77 and John Lockhart Survey, Abstract No. 134, City of Rockwall, Rockwall County, Texas and being all of Lot 1R, Block C of Rockwall Commercial, an addition to the City of Rockwall, Texas, according to the Plat thereof recorded in Instrument No. 20210000008470 of the Plat Records of Rockwall County, Texas. TRACT 2

(W/CAP TXDOT)

BEING a tract of land situated in the E.M. Elliott Survey, Abstract No. 77 and the John Lockhart Survey, Abstract No. 134, City of Rockwall, Rockwall County, Texas and being a portion of Lot 1, Block B of Rockwall Commercial, an addition to the City of Rockwall, Texas according to the plat thereof recorded in Instrument Number 20210000008470, Plat Records of Rockwall County, Texas, and being a portion of Lot 1, Block D of Rockwall Commercial Park an addition to the City of Rockwall, Texas, according to the plat thereof recorded in Cabinet B, Slide 206, Plat Records of Rockwall County, Texas, same being a portion of a called 8.40 gross acre tract of land, described in a Special Warranty Deed to Conveyor/I-30 Partners LP, as recorded in Volume 7077, Page 201, Real Property Records of Rockwall County, Texas, and being more particularly described by the metes and bounds as follows:

BEGINNING at a 5/8" iron rod with a cap stamped "TXDOT" found for the southwest corner of said Lot 1, Block D and the northeast corner of the intersection of northerly right-of-way line of Interstate Highway 30 (a variable width right-of-way) with the easterly right-of-way line of Conveyors Street (a 60-foot right-of-way), same being at the beginning of a non-tangent curve to the right with a radius of 397.84 feet, a central angle of 13°52'57", and a chord bearing and distance of North 10°51'16" West, 96.16 feet;

THENCE in a northerly direction, along the common line of said Lot 1, Block D and the easterly right-of-way line of said Conveyors Street, and with said non-tangent curve to the right, an arc distance of 96.40 feet to a 5/8" iron rod with a red plastic cap stamped "KHA" set for corner;

THENCE North 03°13'23" West, continuing along the common line of said Lot 1, Block D and the easterly right-of-way line of said Conveyors Street, passing at a distance of 228.03 feet a 5/8" iron rod with a red plastic cap stamped "KHA" found for the northernmost southwest corner of said Lot 1. Block B, continuing along the common line of said Lot 1, Block B and the easterly right-of-way line of said Conveyors Street a total distance of 706.26 feet to a 5/8" iron rod with a red plastic cap stamped "KHA" found at the beginning of a tangent curve to the right with a radius of 1,170.00 feet, a central angle of 15°08'16", and a chord bearing and distance of North 04°20'45" East, 308.22 feet;

THENCE in a northerly direction, along the common line of said Lot 1, Block B and the easterly right-of-way line of said Conveyors Street the following courses and distances:

In a northerly direction, with said tangent curve to the right, an arc distance of 309.12 feet to the beginning of a reverse curve to the left with a radius of 530.00 feet, a central angle of 13°38'17", and a chord bearing and distance of North 05°05'50" East, 125.86 feet, from which a 5/8" iron rod with plastic cap stamped "KHA" found bears South 57°02'14" East, a distance of 0.35 feet;

In a northerly direction, with said reverse curve to the left, an arc distance of 126.15 feet to a 5/8" iron rod with a red plastic cap stamped "KHA" found for corner;

North 01°43'20" West, a distance of 9.59 feet to a 5/8" iron rod with plastic cap stamped "KHA" found for the most southerly northwest corner of said Lot 1, Block B same being the southernmost end of a right-of-way corner clip at the intersection of the east right-of-way line of said Conveyors Street and the south right-of-way line of Justin Road (a 85' right-of-way), recorded in 20210000008470, Plat Records of Rockwall County, Texas;

THENCE North 43°16'40" East, along said right-of-way corner clip, a distance of 42.43 feet to a 5/8" iron rod with plastic cap stamped "KHA" found for the northernmost end of said right-of-way clip same being the most northerly northwest corner of said Lot 1, Block B;

THENCE North 88°16'40" East, along the common line of the southerly right-of-way line of said Justin Road and the north line of said Lot 1, Block B, a distance of 261.47 feet to a point for corner on the easterly line of said 8.40 gross acre tract and the westerly line of a called 80.79-acre tract of land, described in a Special Warranty Deed to Rockwall 549/I-30 Partners, L.P., recorded in Volume 4924, Page 273, Real Property Records of Rockwall County, Texas;

THENCE South 01°12'38" East, departing the common line of the southerly right-of-way line of said Justin Road and the north line of said Lot 1, Block B, along the easterly line of said 8.40 gross acre tract and the westerly line of said 80.79-acre tract and crossing said Lot 1, Block B, a distance of 944.82 feet to a 1/2-inch iron rod found for the easterly, southeast corner of said 8.40 gross acre tract and the northeast corner of a called 1.00 acre tract of land, described in a Special Warranty Deed to Rockwall 549/I-30 Partners, L.P., recorded in Volume 5319, Page 243, Real Property Records of Rockwall County, Texas, same also being an ell corner of said Lot 1, Block B;

THENCE South 87°29'50" West, along the southerly line of said 8.40 gross acre tract, the southerly line of said Lot 1, Block B, and the northerly line of said called 1.00-acre tract, a distance of 163.20 feet to a 1/2-inch iron rod found for the northwest corner of said 1.00-acre tract and an ell corner of said 8.40 gross acre tract;

THENCE South 01°17'14" East, departing the southerly line of said Lot 1, Block B, along an easterly line of said 8.40 gross acre tract and the westerly line of said 1.00-acre tract and crossing aforesaid Lot 1, Block D, a distance of 288.54 feet to a 1/2-inch iron rod with a plastic cap, stamped "RPLS 5034" found for the southwest corner of said 1.00-acre tract, the southerly and the southeast corner of said 8.40 gross acre tract, same being on the southerly line of aforesaid Lot 1, Block D and the northerly right-of-way line of aforesaid Interstate Highway 30;

THENCE South 72°46'08" West, along the southerly line of said 8.40 gross acre tract, the southerly line of said Lot 1, Block D and along the northerly right of way line of said Interstate Highway 30, a distance of 136.40 feet to the **POINT OF BEGINNING** and containing 349,085 square feet or 8.014 acres of land, more or less.

TRACT 3

136 40'

BEING a tract of land situated in the E.M. Elliott Survey, Abstract No. 77 and the John Lockhart Survey, Abstract No. 134, City of Rockwall, Rockwall County, Texas and being a portion of Lot 1, Block B of Rockwall Commercial, an addition to the City of Rockwall, Texas according to the plat thereof recorded in Instrument Number 20210000008470, Plat Records of Rockwall County, Texas, and a portion of Lot 1, Block D of Rockwall Commercial Park an addition to the City of Rockwall, Texas, according to the plat thereof recorded in Cabinet B, Slide 206, Plat Records of Rockwall County, Texas, same being a portion of a called 80.79-acre tract of land, described in a Special Warranty Deed to Rockwall 549/I-30 Partners, L.P., recorded in Volume 4924, Page 273, and all of a called 1.00-acre tract of land, described in a Special Warranty Deed to Rockwall 549/I-30 Partners, L.P., recorded in Volume 5319, Page 243, both of the Real Property Records of Rockwall County, Texas, and being more particularly described by the metes and bounds as follows:

BEGINNING at a 5/8" iron rod with a red plastic cap stamped "KHA" found for the most southerly southeast corner of said Lot 1, Block B and in the northerly right-of-way line of Interstate Highway 30 (a variable width right-of-way);

THENCE along the common line of said Lot 1, Block B and the northerly right-of-way line of said Interstate Highway 30, the following courses and distances:

South 72°46'18" West, a distance of 384.46 feet to a 5/8" iron rod with a red plastic cap stamped "KHA" set for corner;

South 64°14'27" West, a distance of 202.24 feet to a 5/8" iron rod with a red plastic cap stamped "KHA" set for corner;

THENCE South 72°46'08" West, continuing along said common line and the south line of said Lot 1, Block D, and passing at a distance of 1507.74 feet a 5/8" iron rod with a red plastic cap stamped "KHA" found for the southeast corner of said Lot 1, Block D, continuing along said line a total distance of 1,677.69 feet to a 1/2-inch iron rod found for the southwest corner of aforesaid 1.00-acre tract, same being the southerly, southeast corner of a called 8.40 gross acre tract of land, described in a Special Warranty Deed to

Conveyor/I-30 Partners LP, as recorded in Volume 7077, Page 201, Real Property Records of Rockwall County, Texas;

THENCE North 01°17'14" West, departing the northerly right-of-way line of said Interstate Highway 30 and the southerly line of said Lot 1, Block D, along an easterly line of said 8.40 gross acre tract and the westerly line of said 1.00-acre tract and crossing said Lot 1, Block D, a distance of 288.54 feet to a 1/2-inch iron rod found for the northwest corner of said 1.00-acre tract and an ell corner of said 8.40 gross acre tract, same also being on a southerly line of aforesaid Lot 1, Block B;

THENCE North 87°29'50" East, along the southerly line of said 8.40 gross acre tract, the southerly line of said Lot 1, Block B, and the northerly line of said called 1.00-acre tract, a distance of 163.20 feet to a 1/2-inch iron rod found for the northeast corner of said 1.00-acre tract and the easterly, southeast corner of said 8.40 gross acre tract and an ell corner of said Lot 1, Block B, same being on the westerly line of aforesaid 80.79-acre tract:

THENCE North 01°12'38" West, departing the southerly line of said Lot 1, Block B, along the easterly line of said 8.40 gross acre tract and the westerly line of said 80.79-acre tract and crossing said Lot 1, Block B, a distance of 944.82 feet to a point for on the corner on the south right-of-way line of Justin Road (a 85' right-of-way), recorded in 20210000008470, Plat Records of Rockwall County, Texas and the north line of said Lot 1, Block B;

THENCE along the common line of the southerly right-of-way line of said Justin Road and the north line of said Lot 1, Block B, the following courses and distance: North 88°16'40" East, a distance of 331.59 feet to a 5/8" iron rod with a red plastic cap stamped "KHA"

found at the beginning of a tangent curve to the left with a radius of 1,592.50 feet, a central angle of 17°40'38", and a chord bearing and distance of North 79°26'21" East, 489.38 feet;

In an easterly direction, with said tangent curve to the left, an arc distance of 491.33 feet to a 5/8" iron rod with a red plastic cap stamped "KHA" found at the beginning of a reverse curve to the right with a radius of 3,979.40 feet, a central angle of 18°16'32", and a chord bearing and distance of North 79°44'18" East, 1,263.93 feet;

In an easterly direction, with said reverse curve to the right, an arc distance of 1,269.31 feet to a 5/8" iron rod with a red plastic cap stamped "KHA" found for corner;

North 88°52'34" East, a distance of 49.83 feet to a 5/8" iron rod with a red plastic cap stamped "KHA" found for the most northerly northeast corner of said Lot 1, Block B same being the northernmost end of a right-of-way corner clip at the intersection of the south right-of-way line of said Justin Road and the west right-of-way line of F.M. Highway 3549 (a variable width right-of-way);

THENCE South 46°07'44" East, along said right-of-way corner clip, a distance of 42.43 feet to a 5/8" iron rod with a red plastic cap stamped "KHA" found for the southernmost corner of said corner clip same being the most southerly northeast corner of said Lot 1. Block B:

THENCE along the westerly right-of-way line of said F.M. Highway 3549 and the east line of said Lot 1, Block B the following courses and distances:

South 01°08'02" East, a distance of 165.78 feet to a 5/8" iron rod found for corner;

South 01°26'27" West, a distance of 113.61 feet to a 5/8" iron rod found for corner;

South 58°12'55" West, a distance of 98.69 feet to a 5/8" iron rod with a red plastic cap stamped "KHA" found for corner;

South 01°07'09" East, a distance of 441.34 feet to a 5/8" iron rod with a red plastic cap stamped "KHA" set for the northernmost southeast corner of said Lot 1, Block B, from which a 5/8" iron rod found (disturbed) bears South 30°38'33" East, a distance of 1.35 feet;

South 35°33'35" West, a distance of 80.25 feet to the **POINT OF BEGINNING** and containing 2,175,068 square feet or 49.933 acres of land, more or less.

at the time of the survey.

time of survey.

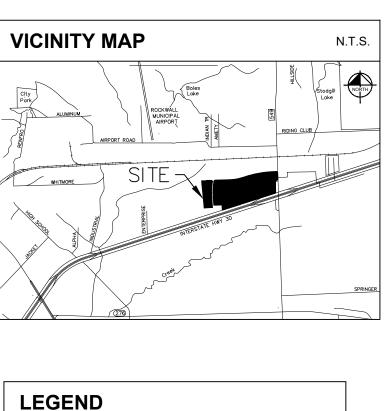
There was no above ground observable evidence of cemeteries or burial grounds were observed at the time of

Tracts 2 and 3 are contiguous and contains no gaps or gores. No wetland markings were observed at the time of survey.

No potential issues of adverse possession or use, or acquiescence were identified or observed during field work.

All bearings shown are based on grid north of the Texas Coordinate System of 1983, North Central Zone (4202), North American Datum of 1983 . All dimensions shown are ground distances. To obtain a grid distance, multiply the ground distance by the Project Combined Factor (PCF) of 0.9998538863.

According to Map No. 48397C0045L of the Federal Emergency Management Agency's Flood Insurance Rate Maps for Rockwall County, Texas, dated September 26, 2008, the subject tract is situated within: Unshaded Zone "X"; defined as areas determined to be outside the 500-year flood plain. This flood statement does not imply that the property or structures thereon will be free from flooding or flood damage. On rare occasions floods can and will occur and flood heights may be increased by man-made or natural causes. This flood statement shall not create liability on the part of the surveyor.





001		· -			
NO.	DELTA	RADIUS	LENGTH	CHORD BEARING	CHORD
C1	13°38'17"	470.00'	111.87'	S05°05'49"W	111.61'
C2	15°08'16"	1230.00'	324.97'	S04°20'47"W	324.03'
C3	15°08'16"	1170.00'	309.12'	N04°20'45"E	308.22'
C4	13°38'17"	530.00'	126.15'	N05°05'50"E	125.86'
C5	17°40'38"	1592.50'	491.33'	N79°26'21"E	489.38'
C6	18°16'32"	3979.40'	1269.31'	N79°44'18"E	1263.93'
C7	13°52'57"	397.84'	96.40'	N10°51'16"W	96.16'

There was no above ground observable evidence of the property being used as a dump, sump or sanitary landfill

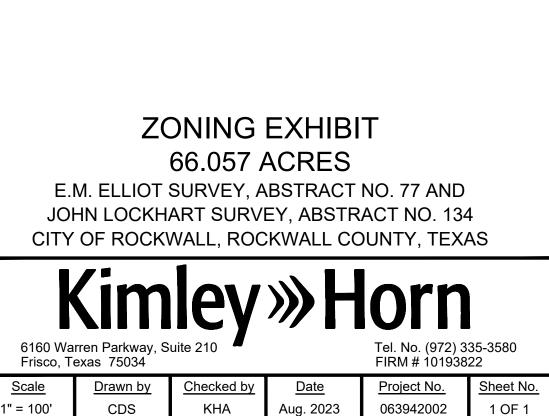
No visible evidence of current earth moving work, building construction or building additions were observed at the

There are no known proposed changes in street right-of-way lines. There is no evidence of recent street or sidewalk construction or repairs observed in the process of conducting the fieldwork.

There are 20 parking spaces located within Tract 2 as shown hereon.

The property has physical access to F. M. Highway 3549, I. H. Highway 30 westbound service road, Convevors Street and Justin Road and has vehicular access to I. H. Highway 30 westbound service road, Conveyors Street as indicated by "ACCESS POINT" label, said roads being maintained by the State of Texas and City of Rockwall.

	LIN	E TYPE I	LEGEND	
			BOUNDARY LINE	
			EASEMENT LINE	
			BUILDING LINE	
		— w ——	WATER LINE	
		— SS——	SANITARY SEWER LINE	
	=	= $=$	STORM SEWER LINE	
		— GAS———	UNDERGROUND GAS LINE	
		- OHE	OVERHEAD UTILITY LINE	
		- UGE	UNDERGROUND ELECTRIC LINE	
		— UGT	UNDERGROUND TELEPHONE LINE	
	-×		FENCE	
		· · · · · · · · · · · · · · · · · · ·	CONCRETE PAVEMENT	
	/	" <u>ılı lı "</u>	ASPHALT PAVEMENT	
	5			
	4			
	3			
	2			
	1			
Copyright © 2023 Kimley-Horn and Associates, Inc. All rights reserved	No.	DATE	REVISION DESCRIPTION	



SEND		
F DRAIN	X	MAIL BOX
E TV BOX	0	SANITARY SEWER CLEAN OUT
E TV HANDHOLE	<u>(s)</u>	SANITARY SEWER MANHOLE
E TV MANHOLE	ŝ	SANITARY SEWER MARKER FLAG
E TV MARKER FLAG	A	SANITARY SEWER MARKER SIGN
E TV MARKER SIGN	ST	SANITARY SEWER SEPTIC TANK
E TV VAULT	S	SANITARY SEWER VAULT
MUNICATIONS BOX	D	STORM SEWER BOX
MUNICATIONS HANDHOLE		STORM SEWER DRAIN
MUNICATIONS MANHOLE	D	STORM SEWER MANHOLE
MUNICATIONS MARKER FLAG	D	STORM SEWER VAULT
MUNICATIONS MARKER SIGN	000	TRAFFIC BARRIER
MUNICATIONS VAULT	٠	TRAFFIC BOLLARD
ATION BENCHMARK	TR	TRAFFIC BOX
R OPTIC BOX	®	CROSS WALK SIGNAL
R OPTIC HANDHOLE	®	TRAFFIC HANDHOLE
R OPTIC MANHOLE	TR	TRAFFIC MANHOLE
R OPTIC MARKER FLAG	\mathbb{A}	TRAFFIC MARKER SIGN
R OPTIC MARKER SIGN	0	TRAFFIC SIGNAL
R OPTIC VAULT	TR	TRAFFIC VAULT
ITORING WELL	U	UNIDENTIFIED BOX
HANDHOLE	Θ	UNIDENTIFIED HANDHOLE
METER	0	UNIDENTIFIED METER
MANHOLE	\bigcirc	UNIDENTIFIED MANHOLE
MARKER FLAG	Ŵ	UNIDENTIFIED MARKER FLAG
SIGN	Δ	UNIDENTIFIED MARKER SIGN
TANK	Ø	UNIDENTIFIED POLE
VAULT	Θ	UNIDENTIFIED TANK
VALVE	Ð	UNIDENTIFIED VAULT
PHONE BOX	Ø	UNIDENTIFIED VALVE
PHONE HANDHOLE	0	TREE
PHONE MANHOLE	Ŵ	WATER BOX
PHONE MARKER FLAG	σ	FIRE DEPT. CONNECTION
PHONE MARKER SIGN	8	WATER HAND HOLE
PHONE VAULT	\	FIRE HYDRANT
LINE MARKER SIGN	0	WATER METER
TRIC BOX	Ŵ	WATER MANHOLE
DD LIGHT	$\overline{\mathbb{W}}$	WATER MARKER FLAG
ANCHOR		WATER MARKER SIGN
ANCHOR POLE	W	WATER VAULT
TRIC HANDHOLE	X	WATER VALVE
T STANDARD	Ø	AIR RELEASE VALVE
TRIC METER	Ŵ	WATER WELL
TRIC MANHOLE	IRSC	5/8" IRON ROD W/ "KHA" CAP SET
TRIC MARKER FLAG	IRFC	IRON ROD WITH CAP FOUND
TRIC MARKER SIGN	PKS	PK NAIL SET
TY POLE	PKF	PK NAIL FOUND
TRIC TRANSFORMER	IRF	IRON ROD FOUND
TRIC VAULT	IPF	IRON PIPE FOUND
DICAPPED PARKING		ALUMINUM DISK FOUND
	XS	"X" CUT IN CONCRETE SET
QUEE/BILLBOARD	XF	"X" CUT IN CONCRETE FOUND
E LOCATION		POINT OF BEGINNING
POLE		POINT OF COMMENCING
	1.0.0.	

06 IH-30 CORRIDOR DISTRICT

DISTRICT DESCRIPTION

The IH-30 Corridor is the primary retail corridor for the City of Rockwall. Currently the corridor is approximately 55% developed, with the remaining 45% being vacant or raw land. The Corridor acts as the western gateway for both the City and County of Rockwall, and has land uses that include retail, personal services, medical, and industrial. In the future the health of the IH-30 corridor is vital to maintaining a high per capita sales tax for the City of Rockwall.

regional centers should generally follow one (1) of the four (4) models POINTS OF REFERENCE identified in the IH-30 Corridor Plan (i.e. Strip Retail Center, Mixed-Use A. Lake Point Church Center, Town Center, or Regional Designation Center models). B. Rochell Elementary School Open Space. Large commercial centers should incorporate green C. Walmart space or open space at the center of the development that can be used D. Costco to provide amenity or break up large parking fields. John King Boulevard Trail Plan. A ten (10) foot hike/bike trail should be LAND USE PALETTES Future Regional Cente incorporated along John King Boulevard with rest stops and signage as Current Land Use indicated in Appendix 'B' of this Comprehensive Plan. Future Land Use ↑CENTRAL DISTRICT (PAGE John King Boulevard Trail Plan Rest Stop/Trailblazer Pylon IH-30 Corridor Plan Eastern Entry Portals Future Regional Center TECHNOLOGY DISTRICT (PAGE 1-31) ↓ **R**SCENIC DIS DSRC PACE 28 CostCo Wholesale Store SOUTH LAVESHORE DISTRICT (PAGE 1-21) RESIDENT CORRIDOR ZONES JUINNES PESTINI JUINNES PROFISSI DISTRICT PROFISSI The corridor zones denoted above are as SOUTHWEST follows: Transitional Zone: A segment of the existing corridor that is currently under utilized due to incompatible land uses, building design, commercial densities, and/or land uses that do not maximize tax potential. DISTRIC Preservation Zone: A segment of the existing corridor that is being utilized with the highest and best uses for the properties in that zone, and should be maintained and supported. Opportunity Zone: A segment of the existing corridor with vacant or strategically placed or underutilized land that could be developed or redeveloped with the highest and best use for the corridor. 03.49% 02.67% 03.72% MINOR COLLECTOR 90.13% M4U COMMERCIAL 100.00% M4D RESIDENTIAL 0.00% P6D MIXED USE 0.00% . TXDOT 4D **\$** 0.00% PARKS AND OPEN SPACE (OS) 37.03-ACRES ROCKWALL PUBLIC (P) 28.31-ACRES 31.41% QUASI-PUBLIC (QP) 39.49-ACRES 100.00% % OF **88** 0.00% SPECIAL COMMERCIAL CORRIDOR (SC) 957.15-ACRES

01 | LAND USE AND GROWTH MANAGEMENT

PAGE 1-18

OURHOMETOWN2040 | CITY OF ROCKWALL

DISTRICT STRATEGIES

The IH-30 Corridor District will continue to be the City's primary retail corridor in the future. Based on this the following strategies should be employed:

- Corridor Strategies. The specific goals and policies contained in Section 02.01, IH-30 Corridor Plan, of Appendix 'B', Corridor Plans, of this Comprehensive Plan should be considered when reviewing new development within the IH-30 Corridor.
- 2 Regional Center. In accordance with the IH-30 Corridor Plan, a regional center should be located on each of the properties denoted in the red cross hatch (2) in the Corridor Zones map below. These

LEGEND: Land Use NOT Permitted P Land Use Permitted By-Right P Land Use Permitted with Conditions S Land Use Permitted Specific Use Permit (SUP) X Land Use Pernitted by Overlay District A Land Use Permitted as an Accessory Use			ID USES IN AN (C) DISTRICT
LAND USE SCHEDULE	LAND USE DEFINITION REFERENCE [Reference <u>Article 13,</u> <u>Definitions]</u>	CONDITIONAL USE REFERENCE Reference [<u>Article 04,</u> <u>Permissible Uses</u>]	COMMERCIAL (C) DISTRICT
AGRICULTURAL AND ANIMAL RELATED LAND USES	2.02(A)	2.03(A)	
Agricultural Uses on Unplatted Land	<u>(1)</u>		Р
Animal Boarding/Kennel without Outside Pens	<u>(2)</u>	<u>(2)</u>	Р
Animal Clinic for Small Animals without Outdoor Pens	<u>(3)</u>	<u>(3)</u>	Р
Animal Hospital or Clinic	<u>(4)</u>		S
Community Garden	<u>(11)</u>	(7)	S
Urban Farm	<u>(12)</u>	<u>(8)</u>	S
RESIDENTIAL AND LODGING LAND USES	2.02(B)	2.03(B)	
Caretakers Quarters/Domestic or Security Unit	<u>(3)</u>		Р
Convent, Monastery, or Temple	<u>(4)</u>		Р
Commercial Parking Garage	<u>(6)</u>		А
Limited-Service Hotel	<u>(10)</u>		S
Full-Service Hotel	<u>(11)</u>	<u>(8)</u>	S
Residence Hotel	<u>(12)</u>		S
Motel	<u>(13)</u>		S
INSTITUTIONAL AND COMMUNITY SERVICE LAND USES	2.02(C)	2.03(C)	
Assisted Living Facility	<u>(1)</u>	<u>(1)</u>	S
Blood Plasma Donor Center	<u>(2)</u>		Р
Cemetery/Mausoleum	<u>(3)</u>		Р
Church/House of Worship	<u>(4)</u>	<u>(2)</u>	S
College, University, or Seminary	<u>(5)</u>		S
Convalescent Care Facility/Nursing Home	<u>(6)</u>		Р
Congregate Care Facility/Elderly Housing	<u>(7)</u>	<u>(3)</u>	S
Daycare with Seven (7) or More Children	<u>(9)</u>	<u>(4)</u>	Р
Emergency Ground Ambulance Services	<u>(10)</u>		Р
Government Facility	<u>(12)</u>		Р

(14)

<u>(15)</u>

<u>(16)</u>

<u>(17)</u>

<u>(18)</u>

(21)

<u>(22)</u>

(23)

(1)

(1)

(2)

(2)

(7)

<u>(8)</u>

(9)

<u>(1)</u>

Hospice

Hospital

Public Library, Art Gallery or Museum

Mortuary or Funeral Chapel

Public or Private Primary School

Public or Private Secondary School

Financial Institution with Drive-Through

Office Building less than 5,000 SF

Office Building 5,000 SF or Greater

Financial Institution without Drive-Through

Temporary Education Building for a Public or Private School

Local Post Office

Ρ

Ρ

Ρ

Ρ Ρ

Ρ

Ρ

S

Ρ

Ρ

Ρ

Ρ

LEGEND:			
Land Use <u>NOT</u> Permitted			
P Land Use Permitted By-Right	PERM	ITTED LAN	ID USES IN AN
P Land Use Permitted with Conditions			
S Land Use Permitted Specific Use Permit (SUP)	COIVI	WERCIAL	(C) DISTRICT
X Land Use Prohibited by Overlay District			
A Land Use Permitted as an Accessory Use			1
LAND USE SCHEDULE	LAND USE DEFINITION REFERENCE [Reference <u>Article 13,</u> <u>Definitions]</u>	CONDITIONAL USE REFERENCE Reference [<u>Article 04,</u> <u>Permissible Uses</u>]	COMMERCIAL (C) DISTRICT
Temporary Carnival, Circus, or Amusement Ride	<u>(1)</u>	<u>(1)</u>	Р
Indoor Commercial Amusement/Recreation	(2)	<u>(2)</u>	Р
Outdoor Commercial Amusement/Recreation	(3)	<u>(3)</u>	S
Public or Private Community or Recreation Club as an Accessory Use	(4)		Р
Private Country Club	(5)		S
Golf Driving Range	(6)		S
Temporary Fundraising Events by Non-Profit	(7)	(4)	Р
Indoor Gun Club with Skeet or Target Range	(8)	(5)	P
Health Club or Gym	<u>(0)</u>	<u>10</u>	P
Private Club, Lodge or Fraternal Organization	(10)	(6)	p
Private Sports Arena, Stadium, and/or Track	(11)	<u>(0)</u>	S
Public Park or Playground			P
	(12)		· · · ·
Tennis Courts (i.e. Not Accessory to a Public or Private Country Club)	(14)		S
Theater	(15)		Р
			· · · ·
RETAIL AND PERSONAL SERVICES LAND USES	2.02(F)	2.03(F)	
RETAIL AND PERSONAL SERVICES LAND USES Antique/Collectible Store	2.02(F) (<u>1)</u>	2.03(F)	P
RETAIL AND PERSONAL SERVICES LAND USES Antique/Collectible Store Astrologer, Hypnotist, or Psychic	2.02(F) (1) (2)	2.03(F)	P
RETAIL AND PERSONAL SERVICES LAND USES Antique/Collectible Store Astrologer, Hypnotist, or Psychic Banquet Facility/Event Hall	2.02(F) (<u>1)</u>		· · · · · · · · · · · · · · · · · · ·
RETAIL AND PERSONAL SERVICES LAND USES Antique/Collectible Store Astrologer, Hypnotist, or Psychic Banquet Facility/Event Hall Portable Beverage Service Facility	2.02(F) (1) (2) (3) (4)	2.03(F)	P
RETAIL AND PERSONAL SERVICES LAND USES Antique/Collectible Store Astrologer, Hypnotist, or Psychic Banquet Facility/Event Hall	2.02(F) (1) (2) (3)		P P
RETAIL AND PERSONAL SERVICES LAND USES Antique/Collectible Store Astrologer, Hypnotist, or Psychic Banquet Facility/Event Hall Portable Beverage Service Facility	2.02(F) (1) (2) (3) (4)		P P S
RETAIL AND PERSONAL SERVICES LAND USES Antique/Collectible Store Astrologer, Hypnotist, or Psychic Banquet Facility/Event Hall Portable Beverage Service Facility Brew Pub	2.02(F) (1) (2) (3) (4) (5)		P P S P
RETAIL AND PERSONAL SERVICES LAND USES Antique/Collectible Store Astrologer, Hypnotist, or Psychic Banquet Facility/Event Hall Portable Beverage Service Facility Brew Pub Business School	2.02(F) (1) (2) (3) (4) (5) (6)		P P S P P P
RETAIL AND PERSONAL SERVICES LAND USES Antique/Collectible Store Astrologer, Hypnotist, or Psychic Banquet Facility/Event Hall Portable Beverage Service Facility Brew Pub Business School Catering Service	2.02(F) (1) (2) (3) (4) (5) (6) (7)	<u>(1)</u>	P P S P P P P
RETAIL AND PERSONAL SERVICES LAND USES Antique/Collectible Store Astrologer, Hypnotist, or Psychic Banquet Facility/Event Hall Portable Beverage Service Facility Brew Pub Business School Catering Service Temporary Christmas Tree Sales Lot and/or Similar Uses	2.02(F) (1) (2) (3) (4) (5) (6) (7) (8)	<u>(1)</u>	P P S P P P P P
RETAIL AND PERSONAL SERVICES LAND USES Antique/Collectible Store Astrologer, Hypnotist, or Psychic Banquet Facility/Event Hall Portable Beverage Service Facility Brew Pub Business School Catering Service Temporary Christmas Tree Sales Lot and/or Similar Uses Copy Center	2.02(F) (1) (2) (3) (4) (4) (5) (6) (6) (7) (8) (9)	<u>(1)</u> <u>(2)</u>	P P S P P P P P P
RETAIL AND PERSONAL SERVICES LAND USES Antique/Collectible Store Astrologer, Hypnotist, or Psychic Banquet Facility/Event Hall Portable Beverage Service Facility Brew Pub Business School Catering Service Temporary Christmas Tree Sales Lot and/or Similar Uses Copy Center Craft/Micro Brewery, Distillery and/or Winery	2.02(F) (1) (2) (3) (4) (5) (6) (7) (8) (9) (10)	<u>(1)</u> <u>(2)</u> <u>(3)</u>	P P S P P P P P P S
RETAIL AND PERSONAL SERVICES LAND USES Antique/Collectible Store Astrologer, Hypnotist, or Psychic Banquet Facility/Event Hall Portable Beverage Service Facility Brew Pub Business School Catering Service Temporary Christmas Tree Sales Lot and/or Similar Uses Copy Center Craft/Micro Brewery, Distillery and/or Winery Incidental Display	2.02(F) (1) (2) (3) (4) (5) (6) (7) (8) (9) (10) (11) (12)	(1) (2) (3) (4)	P P S P P P P P P S S P
RETAIL AND PERSONAL SERVICES LAND USESAntique/Collectible StoreAstrologer, Hypnotist, or PsychicBanquet Facility/Event HallPortable Beverage Service FacilityBrew PubBusiness SchoolCatering ServiceTemporary Christmas Tree Sales Lot and/or Similar UsesCopy CenterCraft/Micro Brewery, Distillery and/or WineryIncidental DisplayFood Trucks/Trailers	2.02(F) (1) (2) (3) (4) (5) (6) (7) (8) (9) (10) (11) (12) (13)	(1) (2) (3) (4) (5)	P P S P P P P P P S S P P S P
RETAIL AND PERSONAL SERVICES LAND USESAntique/Collectible StoreAstrologer, Hypnotist, or PsychicBanquet Facility/Event HallPortable Beverage Service FacilityBrew PubBusiness SchoolCatering ServiceTemporary Christmas Tree Sales Lot and/or Similar UsesCopy CenterCraft/Micro Brewery, Distillery and/or WineryIncidental DisplayFood Trucks/TrailersGarden Supply/Plant NurseryGeneral Personal Service	2.02(F) (1) (2) (3) (4) (5) (6) (7) (8) (9) (10) (11) (12) (13) (14)	(1) (2) (3) (4)	P P S P P P P P P P S S P P P P P P P
RETAIL AND PERSONAL SERVICES LAND USESAntique/Collectible StoreAstrologer, Hypnotist, or PsychicBanquet Facility/Event HallPortable Beverage Service FacilityBrew PubBusiness SchoolCatering ServiceTemporary Christmas Tree Sales Lot and/or Similar UsesCopy CenterCraft/Micro Brewery, Distillery and/or WineryIncidental DisplayFood Trucks/TrailersGarden Supply/Plant Nursery	2.02(F) (1) (2) (3) (4) (5) (6) (7) (8) (9) (10) (11) (12) (13) (14) (15)	(1) (2) (3) (4) (5)	P P S P P P P P P S S S S P P P P P P P
RETAIL AND PERSONAL SERVICES LAND USESAntique/Collectible StoreAstrologer, Hypnotist, or PsychicBanquet Facility/Event HallPortable Beverage Service FacilityBrew PubBusiness SchoolCatering ServiceTemporary Christmas Tree Sales Lot and/or Similar UsesCopy CenterCraft/Micro Brewery, Distillery and/or WineryIncidental DisplayFood Trucks/TrailersGarden Supply/Plant NurseryGeneral Personal ServiceHair Salon and/or Manicurist	2.02(F) (1) (2) (3) (4) (5) (6) (7) (8) (9) (10) (11) (12) (13) (14) (15) (16)	(1) (2) (3) (4) (5)	P P S P P P P P P S S P P P P P P P P P
RETAIL AND PERSONAL SERVICES LAND USESAntique/Collectible StoreAstrologer, Hypnotist, or PsychicBanquet Facility/Event HallPortable Beverage Service FacilityBrew PubBusiness SchoolCatering ServiceTemporary Christmas Tree Sales Lot and/or Similar UsesCopy CenterCraft/Micro Brewery, Distillery and/or WineryIncidental DisplayFood Trucks/TrailersGarden Supply/Plant NurseryGeneral Personal ServiceHair Salon and/or ManicuristLaundromat with Dropoff/Pickup Services	2.02(F) (1) (2) (3) (4) (5) (6) (7) (8) (9) (10) (11) (12) (13) (14) (15) (16) (17)	(1) (2) (3) (4) (5)	P P S P P P P P P P S S P P S P P P P P
RETAIL AND PERSONAL SERVICES LAND USESAntique/Collectible StoreAstrologer, Hypnotist, or PsychicBanquet Facility/Event HallPortable Beverage Service FacilityBrew PubBusiness SchoolCatering ServiceTemporary Christmas Tree Sales Lot and/or Similar UsesCopy CenterCraft/Micro Brewery, Distillery and/or WineryIncidental DisplayFood Trucks/TrailersGarden Supply/Plant NurseryGeneral Retail StoreHair Salon and/or ManicuristLaundromat with Dropoff/Pickup ServicesSelf Service Laundromat	2.02(F) (1) (2) (3) (4) (5) (6) (7) (8) (9) (10) (11) (12) (13) (14) (15) (16) (17) (18)	(1) (2) (3) (4) (5)	P P S P P P P P P P S S P P S P P P P P
RETAIL AND PERSONAL SERVICES LAND USESAntique/Collectible StoreAstrologer, Hypnotist, or PsychicBanquet Facility/Event HallPortable Beverage Service FacilityBrew PubBusiness SchoolCatering ServiceTemporary Christmas Tree Sales Lot and/or Similar UsesCopy CenterCraft/Micro Brewery, Distillery and/or WineryIncidental DisplayFood Trucks/TrailersGarden Supply/Plant NurseryGeneral Personal ServiceHair Salon and/or ManicuristLaundromat with Dropoff/Pickup ServicesSelf Service LaundromatMassage Therapist	2.02(F) (1) (2) (3) (4) (5) (6) (7) (8) (9) (10) (11) (12) (13) (14) (15) (16) (17) (18) (19)	(1) (2) (3) (4) (5)	P P S P P P P P P P S S P P P P P P P P
RETAIL AND PERSONAL SERVICES LAND USES Antique/Collectible Store Astrologer, Hypnotist, or Psychic Banquet Facility/Event Hall Portable Beverage Service Facility Brew Pub Business School Catering Service Temporary Christmas Tree Sales Lot and/or Similar Uses Copy Center Craft/Micro Brewery, Distillery and/or Winery Incidental Display Food Trucks/Trailers Garden Supply/Plant Nursery General Personal Service Hair Salon and/or Manicurist Laundromat with Dropoff/Pickup Services Self Service Laundromat Massage Therapist Private Museum or Art Gallery	2.02(F) (1) (2) (3) (4) (5) (6) (7) (8) (9) (10) (11) (12) (13) (14) (15) (16) (17) (18) (19) (20)	(1) (2) (3) (4) (5)	P P S P P P P P P P S S P P P P P P P P
RETAIL AND PERSONAL SERVICES LAND USESAntique/Collectible StoreAstrologer, Hypnotist, or PsychicBanquet Facility/Event HallPortable Beverage Service FacilityBrew PubBusiness SchoolCatering ServiceTemporary Christmas Tree Sales Lot and/or Similar UsesCopy CenterCraft/Micro Brewery, Distillery and/or WineryIncidental DisplayFood Trucks/TrailersGarden Supply/Plant NurseryGeneral Personal ServiceHair Salon and/or ManicuristLaundromat with Dropoff/Pickup ServicesSelf Service LaundromatMassage Therapist	2.02(F) (1) (2) (3) (4) (5) (6) (7) (8) (9) (10) (11) (12) (13) (14) (15) (16) (17) (18) (19)	(1) (2) (3) (4) (5)	P P S P P P P P P P S S P P P P P P P P

<u>(23)</u>

<u>(24)</u>

<u>(25)</u>

Permanent Cosmetics

Temporary Real Estate Sales Office

Pet Shop

<u>(7)</u>

А

P P

LEGEND: Land Use NOT Permitted Ρ Land Use Permitted By-Right Ρ Land Use Permitted with Conditions S Land Use Permitted Specific Use Permit (SUP) Land Use Prohibited by Overlay District

PERMITTED LAND USES IN AN COMMERCIAL (C) DISTRICT

Land Ose Frombled by Ovenay District			
A Land Use Permitted as an Accessory Use			
LAND USE SCHEDULE	LAND USE DEFINITION REFERENCE [Reference <u>Article 13,</u> <u>Definitions]</u>	CONDITIONAL USE REFERENCE Reference [<u>Article 04,</u> <u>Permissible Uses</u>]	COMMERCIAL (C) DISTRICT
Rental Store without Outside Storage and/or Display	<u>(26)</u>	<u>(8)</u>	Р
Restaurant with less than 2,000 SF with Drive-Through or Drive-In	<u>(27)</u>	<u>(9)</u>	S
Restaurant with less than 2,000 SF without Drive-Through or Drive-In	<u>(28)</u>		Р
Restaurant with 2,000 SF or more with Drive-Through or Drive-In	<u>(27)</u>	<u>(10)</u>	Р
Restaurant with 2,000 SF or more without Drive-Through or Drive-In	<u>(28)</u>		Р
Retail Store with Gasoline Sales that has Two (2) or less Dispensers (i.e. a Maximum of Four [4] Vehicles)	<u>(29)</u>		Р
Retail Store with Gasoline Sales that has more than Two (2) Dispensers	<u>(29)</u>		Р
Secondhand Dealer	<u>(30)</u>		Р
Art, Photography, or Music Studio	<u>(31)</u>		Р
Tailor, Clothing, and/or Apparel Shop	<u>(32)</u>		Р
COMMERCIAL AND BUSINESS SERVICES LAND USES	2.02(G)	2.03(G)	
Bail Bond Service	<u>(1)</u>		S
Building and Landscape Material with Limited Outside Storage	(2)	<u>(2)</u>	Р
Building Maintenance, Service, and Sales without Outside Storage	<u>(3)</u>		Р
Electrical, Watch, Clock, Jewelry and/or Similar Repair	<u>(6)</u>		Р
Furniture Upholstery/Refinishing and Resale	(8)	<u>(4)</u>	S
Rental, Sales and Service of Heavy Machinery and Equipment	<u>(10)</u>	<u>(5)</u>	S
Locksmith	<u>(11)</u>		Р
Research and Technology or Light Assembly	<u>(15)</u>		S
Shoe and Boot Repair and Sales	<u>(16)</u>		Р
Trade School	<u>(17)</u>		Р
Temporary On-Site Construction Office	<u>(18)</u>	<u>(6)</u>	Р
AUTO AND MARINE RELATED LAND USES	2.02(H)	2.03(H)	
Minor Auto repair garage	<u>(2)</u>	<u>(2)</u>	S
Automobile Rental	(3)		S
New or Used Boat and Trailer Dealership	(4)	<u>(3)</u>	S
Full Service Car Wash and Auto Detail	(5)	<u>(4)</u>	Р
Self Service Car Wash	(5)	<u>(4)</u>	Р
New and/or Used Indoor Motor Vehicle Dealership/Showroom	(6)	<u>(5)</u>	S
New Motor Vehicle Dealership-for Cars and Light Trucks	(7)	<u>(6)</u>	S
Used Motor Vehicle Dealership for Cars and Light Trucks)	(7)	(7)	A
Commercial Parking	(8)		Р
Non-Commercial Parking Lot	(9)		Р
Recreational Vehicle (RV) Sales and Service	<u>(10)</u>		S
Service Station	<u>(11)</u>	<u>(8)</u>	Р
INDUSTRIAL AND MANUFACTURING LAND USES	2.02(I)	2.03(l)	
Temporary Asphalt or Concrete Batch Plant	(2)	(2)	Р
Mining and Extraction of (Sand, Gravel, Oil and/or Other Materials)	<u>(12)</u>	<u>(5)</u>	S

LEGEND: Land Use NOT Permitted P Land Use Permitted By-Right P Land Use Permitted with Conditions S Land Use Permitted Specific Use Permit (SUP) X Land Use Permitted by Overlay District A Land Use Permitted as an Accessory Use	PERMITTED LAND USES IN AN COMMERCIAL (C) DISTRICT			
LAND USE SCHEDULE	LAND USE DEFINITION REFERENCE [Reference <u>Article 13,</u> <u>Definitions]</u>	CONDITIONAL USE REFERENCE Reference [Article 04, Permissible Uses]	COMMERCIAL (C) DISTRICT	
Mini-Warehouse	(4)	<u>(1)</u>	S	
Wholesale Showroom Facility	<u>(8)</u>		S	
UTILITIES, COMMUNICATIONS AND TRANSPORTATION LAND USES	2.02(K)	2.03(K)		
Antenna as an Accessory	<u>(2)</u>	<u>(1)</u>	Р	
Commercial Antenna	<u>(3)</u>	<u>(2)</u>	S	
Antenna for an Amateur Radio	<u>(4)</u>	<u>(3)</u>	А	
Antenna Dish	<u>(5)</u>	<u>(4)</u>	А	
Commercial Freestanding Antenna	<u>(6)</u>	<u>(5)</u>	S	
Mounted Commercial Antenna	<u>(7)</u>	<u>(6)</u>	S	
Helipad	<u>(9)</u>		S	
Utilities (Non-Municipally Owned or Controlled), Including Sanitary Landfill, Water Treatment, and Supply, and Wastewater Treatment	<u>(10)</u>		S	
Municipally Owned or Controlled Facilities, Utilities and Uses	<u>(11)</u>		Р	
Private Streets	<u>(12)</u>		S	
Radio Broadcasting	<u>(13)</u>		Р	
Railroad Yard or Shop	<u>(14)</u>		S	
Recording Studio	<u>(15)</u>		Р	
Satellite Dish	<u>(16)</u>		А	
Solar Energy Collector Panels and Systems	<u>(17)</u>	(7)	А	
Transit Passenger Facility	<u>(18)</u>		S	
TV Broadcasting and Other Communication Service	<u>(20)</u>		S	
Utilities Holding a Franchise from the City of Rockwall	<u>(21)</u>		S	
Utility Installation Other than Listed	(22)		S	
Utility/Transmission Lines	<u>(23)</u>		S	
Wireless Communication Tower	(24)		S	

CITY OF ROCKWALL

ORDINANCE NO. 23-XX

AN ORDINANCE OF THE CITY COUNCIL OF THE CITY OF AMENDING THE ROCKWALL. TEXAS. UNIFIED DEVELOPMENT CODE [ORDINANCE NO. 20-02] OF THE CITY OF ROCKWALL, AS HERETOFORE AMENDED, SO AS TO APPROVE A CHANGE IN ZONING FROM AN AGRICULTURAL (AG) DISTRICT AND A LIGHT INDUSTRIAL (LI) DISTRICT TO A COMMERCIAL (C) DISTRICT FOR A 66.057-ACRE TRACT OF LAND IDENTIFIED AS LOT 1, BLOCK B; LOT 1R, BLOCK C; AND LOT 1. BLOCK D. ROCKWALL COMMERCIAL ADDITION. CITY OF ROCKWALL, ROCKWALL COUNTY, TEXAS, AND BEING MORE SPECIFICALLY DESCRIBED IN EXHIBIT 'A' AND FURTHER DEPICTED IN EXHIBIT 'B' OF THIS ORDINANCE; PROVIDING FOR SPECIAL CONDITIONS: PROVIDING FOR A PENALTY OF FINE NOT TO EXCEED THE SUM OF TWO THOUSAND DOLLARS (\$2,000.00) FOR EACH OFFENSE; **PROVIDING FOR A SEVERABILITY CLAUSE; PROVIDING FOR** A REPEALER CLAUSE; PROVIDING FOR AN EFFECTIVE DATE.

WHEREAS, the City has received a request from Anthony Loeffel of Kimley-Horn on behalf of James Melino of Rockwall 549/I-30 Partners, LP and Conveyor I30 Partners, LP for the approval of a *Zoning Change* from an Agricultural (AG) District and Light Industrial (LI) District to a Commercial (C) District for a 66.057-acre tract of land identified as Lot 1, Block B; Lot 1R, Block C; and Lot 1, Block D, Rockwall Commercial Addition, City of Rockwall, Rockwall County, Texas, zoned Agricultural (AG) District and Light Industrial (LI) District, situated within the IH-30 Overlay (IH-30 OV) District, generally located at the northwest corner of Stodghill Road and the IH-30 Frontage Road, and more fully described in *Exhibit 'A'* and depicted in *Exhibit 'B'* of this ordinance, which hereinafter shall be referred to as the *Subject Property* and incorporated by reference herein; and

WHEREAS, the Planning and Zoning Commission of the City of Rockwall and the governing body of the City of Rockwall in compliance with the laws of the State of Texas and the ordinances of the City of Rockwall have given the requisite notices by publication and otherwise, and have held public hearings and afforded a full and fair hearing to all property owners generally and to all persons interested in and situated in the affected area, and in the vicinity thereof, and the governing body in the exercise of its legislative discretion, has concluded that the Unified Development Code (UDC) [*Ordinance No. 20-02*] should be amended as follows:

NOW, THEREFORE, BE IT ORDAINED BY THE CITY COUNCIL OF THE CITY OF ROCKWALL, TEXAS:

SECTION 1. That the Unified Development Code (UDC) [*Ordinance No. 20-02*] of the City of Rockwall, Texas, as heretofore amended, be and the same are hereby amended by amending the zoning map of the City of Rockwall so as to change the zoning of the *Subject Property* from Agricultural (AG) District and Light Industrial (LI) District to a Commercial (C) District;

SECTION 2. That the *Subject Property* shall be used only in the manner and for the purposes provided for a Commercial (C) District as stipulated in Section 01.01, *Use of Land and Buildings*, of Article 04, *Permissible Uses* and Section 04.01, *General Commercial District Standards*;

Section 04.05, *Commercial (C) District*; Section 06.02, *General Overlay District Standards*, of Article 05, *District Development Standards*, of the Unified Development Code (UDC) [*Ordinance No. 20-02*] of the City of Rockwall as heretofore amended, as amended herein by granting of this zoning change, and as maybe amended in the future;

SECTION 3. That the official zoning map of the City be corrected to reflect the changes in the zoning described herein;

SECTION 4. Any person, firm, or corporation violating any of the provisions of this ordinance shall be deemed guilty of a misdemeanor and upon conviction shall be punished by a penalty of fine not to exceed the sum of *Two Thousand Dollars (\$2,000.00)* for each offence and each and every day such offense shall continue shall be deemed to constitute a separate offense;

SECTION 5. If any section, paragraph, or provision of this ordinance or the application of that section, paragraph, or provision to any person, firm, corporation or situation is for any reason judged invalid, the adjudication shall not affect any other section, paragraph, or provision of this ordinance or the application of any other section, paragraph or provision to any other person, firm, corporation or situation, nor shall adjudication affect any other section, paragraph, or provision of the Unified Development Code (UDC) of the City of Rockwall, Texas, and the City Council declares that it would have adopted the valid portions and applications of the ordinance without the invalid parts and to this end the provisions for this ordinance are declared to be severable; and

SECTION 6. That all ordinances of the City of Rockwall in conflict with the provisions of this ordinance be and the same are hereby repealed, and all other ordinances of the City of Rockwall not in conflict with the provisions of this ordinance shall remain in full force and effect;

SECTION 7. That this ordinance shall take effect immediately from and after its passage.

PASSED AND APPROVED BY THE CITY COUNCIL OF THE CITY OF ROCKWALL, TEXAS, THIS THE 6TH DAY OF JUNE, 2023.

ATTEST:	Trace Johannesse	n, <i>Mayor</i>
Kristy Teague, City Secretary		
APPROVED AS TO FORM:		
Frank J. Garza, <i>City Attorney</i>		
1 st Reading: <u>September 18, 2023</u>		
2 nd Reading: <u>October 2, 2023</u>		
Z2023-041: Zoning Change (AG & LI to C)	Page 2	City of Rockwall, Texas

Ordinance No. 23-XX;

Exhibit 'A' Legal Description

<u> TRACT 1</u>

BEING a tract of land situated in the E.M. Elliot Survey, Abstract No. 77 and John Lockhart Survey, Abstract No. 134, City of Rockwall, Rockwall County, Texas and being all of Lot 1R, Block C of Rockwall Commercial, an addition to the City of Rockwall, Texas, according to the Plat thereof recorded in Instrument No. 20210000008470 of the Plat Records of Rockwall County, Texas.

<u>TRACT 2</u>

BEING a tract of land situated in the E.M. Elliott Survey, Abstract No. 77 and the John Lockhart Survey, Abstract No. 134, City of Rockwall, Rockwall County, Texas and being a portion of Lot 1, Block B of Rockwall Commercial, an addition to the City of Rockwall, Texas according to the plat thereof recorded in Instrument Number 2021000008470, Plat Records of Rockwall County, Texas, and being a portion of Lot 1, Block D of Rockwall Commercial Park an addition to the City of Rockwall, Texas, according to the plat thereof recorded in Cabinet B, Slide 206, Plat Records of Rockwall County, Texas, same being a portion of a called 8.40 gross acre tract of land, described in a Special Warranty Deed to Conveyor/I-30 Partners LP, as recorded in Volume 7077, Page 201, Real Property Records of Rockwall County, Texas, and being more particularly described by the metes and bounds as follows:

BEGINNING at a 5/8" iron rod with a cap stamped "TXDOT" found for the southwest corner of said Lot 1, Block D and the northeast corner of the intersection of northerly right-of-way line of Interstate Highway 30 (a variable width right-of-way) with the easterly right-of-way line of Conveyors Street (a 60-foot right-ofway), same being at the beginning of a non-tangent curve to the right with a radius of 397.84 feet, a central angle of 13°52'57", and a chord bearing and distance of North 10°51'16" West, 96.16 feet;

THENCE in a northerly direction, along the common line of said Lot 1, Block D and the easterly right-ofway line of said Conveyors Street, and with said non-tangent curve to the right, an arc distance of 96.40 feet to a 5/8" iron rod with a red plastic cap stamped "KHA" set for corner;

THENCE North 03°13'23" West, continuing along the common line of said Lot 1, Block D and the easterly right-of-way line of said Conveyors Street, passing at a distance of 228.03 feet a 5/8" iron rod with a red plastic cap stamped "KHA" found for the northernmost southwest corner of said Lot 1, Block B, continuing along the common line of said Lot 1, Block B and the easterly right-of-way line of said Conveyors Street a total distance of 706.26 feet to a 5/8" iron rod with a red plastic cap stamped "KHA" found at the beginning of a tangent curve to the right with a radius of 1,170.00 feet, a central angle of 15°08'16", and a chord bearing and distance of North 04°20'45" East, 308.22 feet;

THENCE in a northerly direction, along the common line of said Lot 1, Block B and the easterly right-ofway line of said Conveyors Street the following courses and distances:

In a northerly direction, with said tangent curve to the right, an arc distance of 309.12 feet to the beginning of a reverse curve to the left with a radius of 530.00 feet, a central angle of 13°38'17", and a chord bearing and distance of North 05°05'50" East, 125.86 feet, from which a 5/8" iron rod with plastic cap stamped "KHA" found bears South 57°02'14" East, a distance of 0.35 feet;

In a northerly direction, with said reverse curve to the left, an arc distance of 126.15 feet to a 5/8" iron rod with a red plastic cap stamped "KHA" found for corner;

North 01°43'20" West, a distance of 9.59 feet to a 5/8" iron rod with plastic cap stamped "KHA" found for the most southerly northwest corner of said Lot 1, Block B same being the southernmost end of a right-of-way corner clip at the intersection of the east right-of-way line of said Conveyors Street and the south right-of-way line of Justin Road (a 85' right-of-way), recorded in 20210000008470, Plat Records of Rockwall County, Texas;

THENCE North 43°16'40" East, along said right-of-way corner clip, a distance of 42.43 feet to a 5/8" iron rod with plastic cap stamped "KHA" found for the northernmost end of said right-of-way clip same being the

Exhibit 'A' Legal Description

most northerly northwest corner of said Lot 1, Block B;

THENCE North 88°16'40" East, along the common line of the southerly right-of-way line of said Justin Road and the north line of said Lot 1, Block B, a distance of 261.47 feet to a point for corner on the easterly line of said 8.40 gross acre tract and the westerly line of a called 80.79-acre tract of land, described in a Special Warranty Deed to Rockwall 549/I-30 Partners, L.P., recorded in Volume 4924, Page 273, Real Property Records of Rockwall County, Texas;

THENCE South 01°12'38" East, departing the common line of the southerly right-of-way line of said Justin Road and the north line of said Lot 1, Block B, along the easterly line of said 8.40 gross acre tract and the westerly line of said 80.79-acre tract and crossing said Lot 1, Block B, a distance of 944.82 feet to a 1/2-inch iron rod found for the easterly, southeast corner of said 8.40 gross acre tract and the northeast corner of a called 1.00 acre tract of land, described in a Special Warranty Deed to Rockwall 549/I-30 Partners, L.P., recorded in Volume 5319, Page 243, Real Property Records of Rockwall County, Texas, same also being an ell corner of said Lot 1, Block B;

THENCE South 87°29'50" West, along the southerly line of said 8.40 gross acre tract, the southerly line of said Lot 1, Block B, and the northerly line of said called 1.00-acre tract, a distance of 163.20 feet to a 1/2-inch iron rod found for the northwest corner of said 1.00-acre tract and an ell corner of said 8.40 gross acre tract;

THENCE South 01°17'14" East, departing the southerly line of said Lot 1, Block B, along an easterly line of said 8.40 gross acre tract and the westerly line of said 1.00-acre tract and crossing aforesaid Lot 1, Block D, a distance of 288.54 feet to a 1/2-inch iron rod with a plastic cap, stamped "RPLS 5034" found for the southwest corner of said 1.00-acre tract, the southerly and the southeast corner of said 8.40 gross acre tract, same being on the southerly line of aforesaid Lot 1, Block D and the northerly right-of-way line of aforesaid Interstate Highway 30;

THENCE South 72°46'08" West, along the southerly line of said 8.40 gross acre tract, the southerly line of said Lot 1, Block D and along the northerly right of way line of said Interstate Highway 30, a distance of 136.40 feet to the **POINT OF BEGINNING** and containing 349,085 square feet or 8.014 acres of land, more or less.

TRACT 3

BEING a tract of land situated in the E.M. Elliott Survey, Abstract No. 77 and the John Lockhart Survey, Abstract No. 134, City of Rockwall, Rockwall County, Texas and being a portion of Lot 1, Block B of Rockwall Commercial, an addition to the City of Rockwall, Texas according to the plat thereof recorded in Instrument Number 2021000008470, Plat Records of Rockwall County, Texas, and a portion of Lot 1, Block D of Rockwall Commercial Park an addition to the City of Rockwall, Texas, according to the plat thereof recorded in Cabinet B, Slide 206, Plat Records of Rockwall County, Texas, same being a portion of a called 80.79-acre tract of land, described in a Special Warranty Deed to Rockwall 549/I-30 Partners, L.P., recorded in Volume 4924, Page 273, and all of a called 1.00-acre tract of land, described in a Special Warranty Deed to Rockwall 549/I-30 Partners, L.P., recorded in Volume 5319, Page 243, both of the Real Property Records of Rockwall County, Texas, and being more particularly described by the metes and bounds as follows:

BEGINNING at a 5/8" iron rod with a red plastic cap stamped "KHA" found for the most southerly southeast corner of said Lot 1, Block B and in the northerly right-of-way line of Interstate Highway 30 (a variable width right-of-way);

THENCE along the common line of said Lot 1, Block B and the northerly right-of-way line of said Interstate Highway 30, the following courses and distances:

South 72°46'18" West, a distance of 384.46 feet to a 5/8" iron rod with a red plastic cap stamped "KHA" set for corner;

Exhibit 'A' Legal Description

South 64°14'27" West, a distance of 202.24 feet to a 5/8" iron rod with a red plastic cap stamped "KHA" set for corner;

THENCE South 72°46'08" West, continuing along said common line and the south line of said Lot 1, Block D, and passing at a distance of 1507.74 feet a 5/8" iron rod with a red plastic cap stamped "KHA" found for the southeast corner of said Lot 1, Block D, continuing along said line a total distance of 1,677.69 feet to a 1/2-inch iron rod found for the southwest corner of aforesaid 1.00-acre tract, same being the southerly, southeast corner of a called 8.40 gross acre tract of land, described in a Special Warranty Deed to Conveyor/I-30 Partners LP, as recorded in Volume 7077, Page 201, Real Property Records of Rockwall County, Texas;

THENCE North 01°17'14" West, departing the northerly right-of-way line of said Interstate Highway 30 and the southerly line of said Lot 1, Block D, along an easterly line of said 8.40 gross acre tract and the westerly line of said 1.00-acre tract and crossing said Lot 1, Block D, a distance of 288.54 feet to a 1/2-inch iron rod found for the northwest corner of said 1.00-acre tract and an ell corner of said 8.40 gross acre tract, same also being on a southerly line of aforesaid Lot 1, Block B;

THENCE North 87°29'50" East, along the southerly line of said 8.40 gross acre tract, the southerly line of said Lot 1, Block B, and the northerly line of said called 1.00-acre tract, a distance of 163.20 feet to a 1/2-inch iron rod found for the northeast corner of said 1.00-acre tract and the easterly, southeast corner of said 8.40 gross acre tract and an ell corner of said Lot 1, Block B, same being on the westerly line of aforesaid 80.79-acre tract;

THENCE North 01°12'38" West, departing the southerly line of said Lot 1, Block B, along the easterly line of said 8.40 gross acre tract and the westerly line of said 80.79-acre tract and crossing said Lot 1, Block B, a distance of 944.82 feet to a point for on the corner on the south right-of-way line of Justin Road (a 85' right-of-way), recorded in 2021000008470, Plat Records of Rockwall County, Texas and the north line of said Lot 1, Block B;

THENCE along the common line of the southerly right-of-way line of said Justin Road and the north line of said Lot 1, Block B, the following courses and distance:

North 88°16'40" East, a distance of 331.59 feet to a 5/8" iron rod with a red plastic cap stamped "KHA" found at the beginning of a tangent curve to the left with a radius of 1,592.50 feet, a central angle of 17°40'38", and a chord bearing and distance of North 79°26'21" East, 489.38 feet;

In an easterly direction, with said tangent curve to the left, an arc distance of 491.33 feet to a 5/8" iron rod with a red plastic cap stamped "KHA" found at the beginning of a reverse curve to the right with a radius of 3,979.40 feet, a central angle of 18°16'32", and a chord bearing and distance of North 79°44'18" East, 1,263.93 feet;

In an easterly direction, with said reverse curve to the right, an arc distance of 1,269.31 feet to a 5/8" iron rod with a red plastic cap stamped "KHA" found for corner;

North 88°52'34" East, a distance of 49.83 feet to a 5/8" iron rod with a red plastic cap stamped "KHA" found for the most northerly northeast corner of said Lot 1, Block B same being the northernmost end of a right-of-way corner clip at the intersection of the south right-of-way line of said Justin Road and the west right-of-way line of F.M. Highway 3549 (a variable width right-of-way);

THENCE South 46°07'44" East, along said right-of-way corner clip, a distance of 42.43 feet to a 5/8" iron rod with a red plastic cap stamped "KHA" found for the southernmost corner of said corner clip same being the most southerly northeast corner of said Lot 1, Block B;

THENCE along the westerly right-of-way line of said F.M. Highway 3549 and the east line of said Lot 1,

Exhibit 'A'

Legal Description

Block B the following courses and distances:

South 01°08'02" East, a distance of 165.78 feet to a 5/8" iron rod found for corner;

South 01°26'27" West, a distance of 113.61 feet to a 5/8" iron rod found for corner;

South 58°12'55" West, a distance of 98.69 feet to a 5/8" iron rod with a red plastic cap stamped "KHA" found for corner;

South 01°07'09" East, a distance of 441.34 feet to a 5/8" iron rod with a red plastic cap stamped "KHA" set for the northernmost southeast corner of said Lot 1, Block B, from which a 5/8" iron rod found (disturbed) bears South 30°38'33" East, a distance of 1.35 feet;

South 35°33'35" West, a distance of 80.25 feet to the **POINT OF BEGINNING** and containing 2,175,068 square feet or 49.933 acres of land, more or less.

Kimley»Horn Entering Coulder 20 200 Eract of C.R. Oto 640 640 540 540 540 540 ZONING EXHIBIT 66.057 ACRES EM ELIDT SURVEY, ASSTRACT N JOHN LOCKART SURVEY, ASSTRACT N 68 1.00113 21.00103 20.001 ADM STATIST SERVICE AD ADM 201 NUMBER ADM 201 NUMBE ŝ INE TYPE LEG YAWHOIH .M. DATE 补礼 T A LET A ALCON ALCON Tail Tail Oct v 20 Solidary gel colore 0 8240 0 8240 0 8240 0 8240 0 8240 0 8240 0 8240 with the state of the part of the state of t 12000000 11104-24 Life "348 1. model = 348 1. model = 348 2. model = 100 2. model = 320 3. restriction in the structure of protocol and the structure of the structur U.S. IN SHORE SHOWING No vidicio e la contrato e la contrato e la contrato e KOTES Travest (4) CPC Fight systems of an African and two of also and randomy comparison of the mediatronial variance areas in and 10°. There is her order a 30° minute studied accordion and 2005 20 minute at the set "10° minute. A. F. S. G.W. Lett. And with the start products the last with the start of the start of the start start and start of the start of the start of the start start on a start of the start of the start of the start (1) A set of the set of the distribution of the set T. E.B.E. Solution and a series and investment of and next in the series of an environment of the series of a s a proving the set of some of the set of the a deres a Michieles or a monetor control of (20) E. S. and P. S. Martine, "A static section of the section - Condition (100) and head bringed in the condition of Bischie of Yoth Lune, a data that Yan Ya Pasta di China 27, 2000, a data tha 17 di Pasta di China 27, 2000, a data tha China Second Errori Me A a long IENCE story for mediaty syntheticae of the fields on task and due took the first of a second s Print (NYAMA) Evel and sound with a page of a distribution of the field work of a distribution Tangen M. Carry Tear (1996) Tang (1996) Tang (1996) Tang (1996) Tang (1996) Tang (1997) Ta $\label{eq:static static stat$ ACCULUTION IN TO PERSONNELLE LULY ALTER A Refer Marketti an A. Chilli and an anno ann an an anna an ann an a' Marketti an A. Chilli and C. Anna an Anna an Anna an Anna an Anna 1970 an Ang PERCENSE FRANKING FRANKING AND LAST BUILT deur 72147-016 Metrorise Participation of the second se ALC NO 4.02% ATTENDER ADMIN ALTERNATION CLANING C ALTERNATION ALTERNATION Salat the total Finally, and how the second provide the second second provide the second provide the second second provide the second second provide the second se ensures det aux la parei da varia de la varia de arre de arreven 16,012 eu la de conserverses de la chada e veixa d 200 Git en executivação d 2012 radio en denserve de de chada de construição de arreventes de la conserve de dede 2010 estadores de transmismos de construição de conserve de dede EBR64 protot due of decode nerve EM Brot Silves, Protochie 27 and Alfra Larouet 5, erg. Automotical In Mill Carol Revised, Carol Silves, Fourier and Carol Alfra Carol Alfra and Carolical an externa bar Mill of a recovert in an accurator at Part Mat Area in accurator in manumer. An accuracy and a part of the mean of the matilican frame. F Televis dired-over final along as first to locate some to a characterized states and for an one for a non-Keek fund for the content of defined in the original ways a point body for the along defined. The first is P.O.B. 4.5.05 Nove to a 10 million of a plantic care reverse 26.1 Million of a state of a st TEYORS STREET ditt to and LUVIAN LUDA (III OUT MARK STORE) artise wellat" und dae uns Pallon Pallon 1.1.1. Service and a service service of a service service service of a service service service service of a service servi TOUR PLACE IN WHEN IN THE STREET TO SAFET STREET northe instances HEADERALL OF SALES CNUT IN LC 1 H H H OF TALLOUT e v rotter y Maarod yle CHARGE - CTC (8) Factor Control Control Control Control New Control

Exhibit 'B' Survey

Z2023-041: Zoning Change (AG & LI to C) Page | 7 Ordinance No. 23-XX;



CITY OF ROCKWALL CITY COUNCIL CASE MEMO

PLANNING AND ZONING DEPARTMENT 385 S. GOLIAD STREET • ROCKWALL, TX 75087 PHONE: (972) 771-7745 • EMAIL: PLANNING@ROCKWALL.COM

TO:	Mayor and City Council
DATE:	September 18, 2023
APPLICANT:	Juan J. Vasquez; Vasquez Engineering, LLC
CASE NUMBER:	Z2023-042; Specific Use Permit (SUP) for a Drive-Through Restaurant at 3611 & 3775 N. Goliad Street [SH-205]

SUMMARY

Hold a public hearing to discuss and consider a request by Juan J. Vasquez of Vasquez Engineering, LLC on behalf of Shane Shoulders of Kennor Rockwall Retail, LLC for the approval of a <u>Specific Use Permit (SUP)</u> for a Restaurant, with 2,000 SF or More, with Drive-Through or Drive-In on a 1.93-acre parcel of land identified as Lots 8 & 9, Block A, Dalton-Goliad Addition, City of Rockwall, Rockwall County, Texas, zoned General Retail (GR) District, situated within the North SH-205 Overlay (N. SH-205 OV) District, addressed as 3611 & 3775 N. Goliad Street [SH-205], and take any action necessary.

BACKGROUND

The subject property was annexed by the City Council on November 7, 1983 by Ordinance No. 83-57. Based on the City's historic zoning maps the subject property was rezoned from an Agricultural (AG) District to a General Retail (GR) District at some point between November 7, 1983 and December 7, 1993. On February 15, 2016, the City Council approved a preliminary plat [Case No. P2016-004] for Lots 1-6, Block A, Dalton-Goliad Addition. This approval was followed by a final plat [Case No. P2016-034], which was approved by the City Council on August 1, 2016. This final plat created Lots 1-3, Block A, Dalton-Goliad Addition. On December 4, 2017, the City Council approved a replat [Case No. P2017-062] subdividing Lot 2, Block A into Lots 4 & 5, Block A and establishing the subject property (i.e. Lot 4, Block A, Dalton-Goliad Addition); however, this replat was never filed. Prior to the replat, a Specific Use Permit (SUP) [S-171; Ordinance No. 17-39; Case No. Z2017-029] was approved by the City Council on August 7, 2017. This approval allowed a Restaurant, Greater Than 2,000 SF with a Drive-Through or Drive-In (i.e. Freddy's Frozen Custard) on the subject property. On September 12, 2017, the Planning and Zoning Commission approved a site plan [Case No. SP2017-024] for the proposed restaurant; however, the restaurant was never constructed, and the site plan and the Specific Use Permit (SUP) has since expired. On December 7, 2020, the City Council approved a conveyance plat [Case No. P2020-048] for the purpose of subdividing one (1) lot (i.e. Lot 2, Block A, Dalton-Goliad Addition) into four (4) lots (i.e. Lots 4-7, Block A, Dalton Goliad Addition) to convey the property. This conveyance plat established the subject property as Lot 5, Block A, Dalton-Goliad Addition. On March 15, 2021, the City Council denied a Specific Use Permit (SUP) request [Case No. Z2021-002] for a Self-Service Car Wash. On June 1, 2021, the City Council approved a replat [Case No. P2021-016] that established the subject property as Lots 8 & 9, Block A, Dalton-Goliad Addition. The subject property is currently vacant.

<u>PURPOSE</u>

The applicant, is requesting the approval of a Specific Use Permit (SUP) to allow for a *Drive-Through Restaurant* on the subject property in accordance with the *Permissible Use Charts* contained in Article 04, *Permissible Uses*, of the Unified Development Code (UDC).

ADJACENT LAND USES AND ACCESS

The subject property is addressed as 3611 & 3775 N. Goliad Street [*SH-205*]. The land uses adjacent to the subject property are as follows:

- <u>North</u>: Directly north of the subject property is Phase 2 of the Harlan Park Subdivision, which consists of 30 single-family residential lots. Beyond this is Phase 1 of the Harlan Park Subdivision, which consists of 65 single-family residential lots. Both of these subdivisions are zoned Single-Family 10 (SF-10) District.
- <u>South</u>: Directly south of the subject property are Lots 1, 3, & 6, Block A, Dalton-Goliad Addition. Lot 3 is currently occupied by a strip retail center with several tenants (*i.e. Marco's Pizza, Hittson Dental, and Venice Nail Salon*). Adjacent to and south of the strip center is Lot 1, which is occupied with an Aldi's Grocery Store. These properties are zoned General Retail (GR) District. South of this is Dalton Road, which is identified as a M4U (*i.e. major collector, four [4] lane, undivided roadway*) on the City's Master Thoroughfare Plan contained in the OURHometown Vision 2040 Comprehensive Plan.
- *East*: Directly east of the subject property is N. Goliad Street [*SH-205*], which is identified as a M4D (*i.e. major collector*, *four* [4] lane, *divided roadway*) on the City's Master Thoroughfare Plan contained in the OURHometown Vision 2040 Comprehensive Plan. Beyond this is the corporate limits of the City followed by properties in the City's Extraterritorial Jurisdiction (ETJ) that have existing single-family homes situated on them. Adjacent to and south of this area is a Sonic Drive-In and 7-Eleven Gas Station, both of which are situated within the City limits and are zoned General Retail (GR) District.
- <u>West</u>: Directly west of the subject property is a vacant 2.402-acre parcel of land (*i.e.* Lot 6, Block A, Dalton-Goliad Addition). This property is zoned General Retail (GR) District. Beyond this is the Nebbie Williams Elementary School, which is situated on a 11.599-acre parcel of land (*i.e.* Lot 1, Block A, Rockwall School North Addition). This property is zoned Single-Family 10 (SF-10) District.

CHARACTERISTICS OF THE REQUEST

The applicant has submitted an application and concept plan, depicting the layout of two (2) *Retail Building* that are 6,300 SF and 6,065 SF. The 6,300 SF *Retail Building* will include a *Restaurant with a Drive-through*. The proposed restaurant will consist of a single drive-through lane. The concept plan shows that there will be 70 parking spaces provided for the proposed development. The concept plan also shows that the drive-through will be oriented so that the exit will be facing onto N. Goliad Street. Based on this, staff is requesting that the applicant provide additional landscape screening adjacent to drive-through lane and along N. Goliad Street [*SH-205*] to impair the visibility and impact of head-lights from motor vehicles in the drive-through lane on adjacent properties and rights-of-way. In addition, there is residential adjacency to the north, where the applicant has provided the required 20-foot landscape buffer. Staff should note that the additional landscaping has been included in the draft ordinance as operational conditions should the Specific Use Permit (SUP) be approved.

CONFORMANCE TO THE CITY'S CODES

According to the *Permissible Use Charts* contained in Article 04, *Permissible Uses*, of the Unified Development Code (UDC) a *Restaurant with 2,000 SF or more with a Drive-Through or Drive-In* requires a Specific Use Permit (SUP) in the General Retail (GR) District. In addition, Subsection 02.03 (H)(4), *Conditional Land Use Standards*, of Article 04, *Permissible Use Charts*, of the Unified Development Code (UDC) also provides the following requirements relating to regulating the land use:

- (a) Drive-through lanes shall not have access to a local or residential street.
- (b) Additional landscape screening shall be installed adjacent to drive-through lanes to impair the visibility and impact of headlights from motor vehicles in the drive-through lane on adjacent properties, rights-of-way, parks and open space.
- (c) Unless otherwise approved by the Planning and Zoning Commission, stacking lanes for a drive-through service window shall accommodate a minimum of six (6) standard sized motor vehicles per lane.

In this case, the submitted concept plan appears to meet the *Conditional Land Use Standards* outlined within the UDC. Staff has included an operational condition within the draft ordinance that requires additional landscaping be provided adjacent to the drive through lane, N. Goliad Street, and in the northwestern corner of the site to impair the potential impacts of the proposed land use. Staff should note that a full site plan submittal including building elevations and a landscape plan will need to be reviewed by the Architectural Review Board (ARB) and Planning and Zoning Commission at the time of site plan.

STAFF ANALYSIS

The intent of the General Retail (GR) District is to provide limited retail and service uses for nearby residential neighborhoods. Development in these areas should not include intensive commercial land uses that carry large volumes of retail traffic. Developments should also be adequately buffered and screened from residential land uses. Since the General Retail (GR) District is located close to residential areas, the development standards are typically more stringent and similar to the Residential-Office (RO) and Neighborhood Services (NS) Districts. All of these districts are intended to create a transition from the adjacent residential neighborhoods to less intense non-residential land uses. In this case, the concept plan shows the retail being constructed closer to the residential neighborhood (*i.e. Harlan Park Phase 2*) and the restaurant with a drive-through constructed on the lot closer to more retail establishments (*i.e Dalton Retail at 3201 N Goliad*) which creates a transition from the adjacent residential neighborhoods to less intense non-residential land uses. With all of this being said, this concept plan appears to meet the intent of the General Retail (GR) District; however, any request for a Specific Use Permit (SUP) is a discretionary decision for the City Council pending a recommendation from the Planning and Zoning Commission.

NOTIFICATIONS

On August 22, 2023, staff mailed 44 notices to property owners and residents within 500-feet of the subject property. Staff also notified the Castle Ridge, Harlan Park, Stone Creek and Rockwall Shores Homeowner's Association (HOA), which are the only Homeowner's Associations (HOA's)/Neighborhood Organizations within 1,500-feet of the subject property participating in the Neighborhood Notification Program. Additionally, staff posted a sign on the subject property, and advertised the public hearings in the Rockwall Herald Banner as required by the Unified Development Code (UDC). At the time this report was drafted, staff had not received any notices in favor or opposition of the applicant's request.

CONDITIONS OF APPROVAL

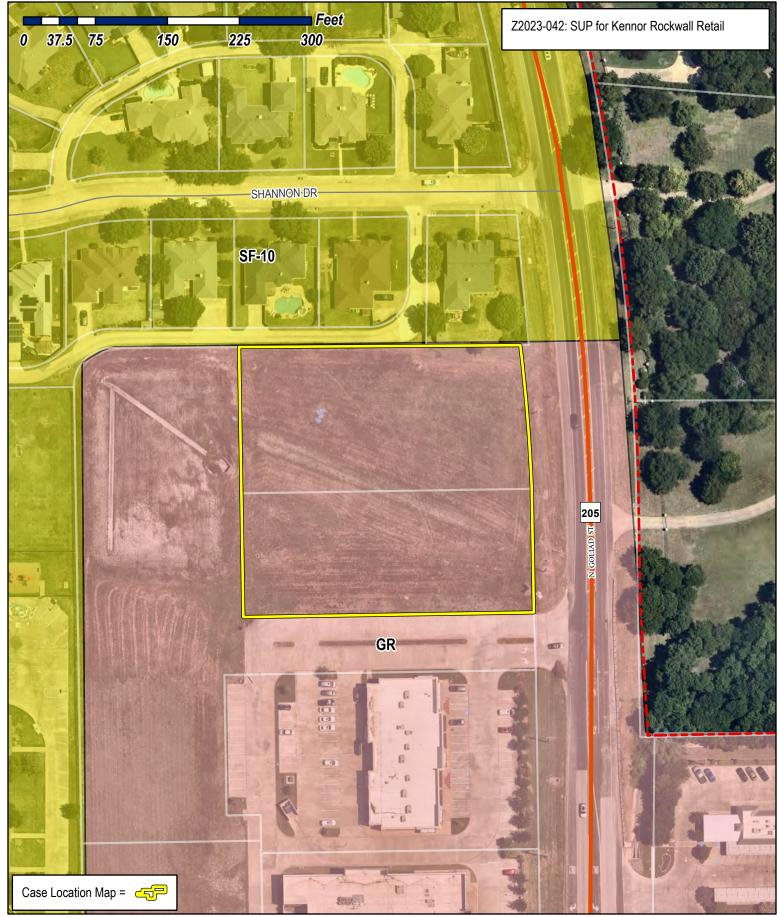
If the City Council chooses to approve the applicant's request for a <u>Specific Use Permit (SUP)</u> for a Drive-Through Restaurant on the subject property, then staff would propose the following conditions of approval:

- (1) The applicant shall be responsible for maintaining compliance with the operational conditions contained in the Specific Use Permit (SUP) ordinance and which are detailed as follows:
 - (a) Additional landscape screening shall be installed adjacent to drive-through lane, drive aisle adjacent to the residential land uses north of the subject property, and along N. Goliad Street [SH-205] to impair the visibility and impact of head-lights from motor vehicles in the drive-through lane on adjacent properties and rights-of-way. The additional landscaping will be approved by the Planning and Zoning Commission with the site plan approval for the proposed development depicted in *Exhibit* 'B'.
 - (b) The proposed drive-through lane shall accommodate a minimum of six (6) standard sized motor vehicles.
 - (c) Enhanced landscaping shall be provided in the north-west property corner to provide additional screening for the adjacent residential. This screening shall be approved by the Planning and Zoning Commission in conjunction with the site plan submittal for the proposed development depicted in *Exhibit 'B'*.
- (2) Any construction resulting from the approval of this zoning change shall conform to the requirements set forth by the Unified Development Code (UDC), the International Building Code (IBC), the Rockwall Municipal Code of Ordinances, city adopted engineering and fire codes and with all other applicable regulatory requirements administered and/or enforced by the state and federal government.

PLANNING AND ZONING COMMISSION

On September 12, 2023, the Planning and Zoning Commission approved a motion to recommend approval of the SUP by a vote of 6-0 with Commissioner Womble absent.

	DEVELOPMI City of Rockwall Planning and Zou 385 S. Goliad Stree Rockwall, Texas 75	et	TION	PLAN <u>NOTE</u> CITY SIGN DIRE	F USE ONLY NING & ZONING CASE NO. THE APPLICATION IS NOT CO UNTIL THE PLANNING DIRECTO ED BELOW. CTOR OF PLANNING: ENGINEER:	INSIDERED ACCEP OR AND CITY ENGI	PTED BY THE NEER HAVE
PLATTING APPLIC	\$100.00 + \$15.00 ACRE) ¹ PLAT (\$200.00 + \$15.00 ACRE) 00.00 + \$20.00 ACRE) ¹ 10 + \$20.00 ACRE) ¹ MINOR PLAT (\$150.00) TEMENT REQUEST (\$100.00)	:) 1	ZONING A ZONING A ZONIN SPECI PD DE OTHER A TREE VARIA NOTES: NIN DETERN PER ACREA 2: A \$1,000.0	APPLIC G CHA FIC US VELOF PPLIC REMO NCE R MOUNT. MOUNT.	QUEST [SELECT ONLY ONE] CATION FEES: INGE (\$200.00 + \$15.00 ACR) DE PERMIT (\$200.00 + \$15.00 PMENT PLANS (\$200.00 + \$15.00 PMEN	E) ¹ ACRE) ^{1 & 2} 5.00 ACRE) ¹ ONS (\$100.00) ² REAGE WHEN MULTIF ACRE, ROUND UP TO 6 ON FEE FOR ANY R	EQUEST THAT
	ORMATION [PLEASE PRIN]	<u></u> п					
ADDRES	I wanted to be a first of the second second						
SUBDIVISIO	Dalton Goliad A	Addition			LOT 8&9	BLOCK	А
GENERAL LOCATIO	West side of S.H	4. 205 two lots no	orth of Dal	ton	Road		
	LAN AND PLATTING I				louu		
CURRENT ZONIN				TUSE	Vacant		
PROPOSED ZONIN		overlay	PROPOSEI			oning Cont	or
	^G Same E 1.93	LOTS [CURRENT]		DUJL	LOTS [PROPOSI		ei
REGARD TO ITS RESULT IN THE	D PLATS: BY CHECKING THIS APPROVAL PROCESS, AND FAI DENIAL OF YOUR CASE.	ILURE TO ADDRESS ANY OF S	STAFF'S COMME	NTS BY	THE DATE PROVIDED ON THE	DEVELOPMENT (EXIBILITY WI CALENDAR WI
	Kennor Rockwall R	the second se			Vasquez Engineerin		
CONTACT PERSON			CONTACT PER			g, LLC	
CONTACT PERSON	Shane Shoulders			SON	Juan J. Vasquez	g, LLC	
			CONTACT PER	SON	Juan J. Vasquez 1919 S. Shiloh Road	g, LLC	
CONTACT PERSON	Shane Shoulders 8848 Greenville Ave.		CONTACT PER	SON	Juan J. Vasquez	g, LLC	
CONTACT PERSON ADDRESS	Shane Shoulders		CONTACT PER ADDF CITY, STATE	SON	Juan J. Vasquez 1919 S. Shiloh Road Suite 440	g, LLC	
CONTACT PERSON ADDRESS CITY, STATE & ZIP	Shane Shoulders 8848 Greenville Ave. Dallas, TX 75243		CONTACT PER ADDF CITY, STATE	RESS & ZIP	Juan J. Vasquez 1919 S. Shiloh Road Suite 440 Garland, TX 75042		m
CONTACT PERSON ADDRESS CITY, STATE & ZIP PHONE E-MAIL NOTARY VERIF BEFORE ME, THE UNDE STATED THE INFORMA	Shane Shoulders 8848 Greenville Ave. Dallas, TX 75243 903-819-1208 CATION [REQUIRED] ERSIGNED AUTHORITY, ON THIS TION ON THIS APPLICATION TO D	DAY PERSONALLY APPEARE BE TRUE AND CERTIFIED THE POSE OF THIS APPLICATION; AN COST OF THIS APPLICATION; AN	CONTACT PER ADDF CITY, STATE PH E- D D D D CITY, STATE PH E- E- CITY, STATE PH E- E- CITY, STATE PH E- CITY, STATE PH E-	SON RESS & ZIP IONE MAIL MAIL	Juan J. Vasquez 1919 S. Shiloh Road Suite 440 Garland, TX 75042 972-278-2948 jvasquez@vasquezer www.Shuldew_jown	ngineering.cc IER] THE UNDER	RSIGNED, WH
CONTACT PERSON ADDRESS CITY, STATE & ZIP PHONE E-MAIL NOTARY VERIF BEFORE ME, THE UNDE STATED THE INFORMA ''I HEREBY CERTIFY THA \$ 228.95 ADDIALS F INFORMATION CONTAIN	Shane Shoulders 8848 Greenville Ave. Dallas, TX 75243 903-819-1208 CATION [REQUIRED] ERSIGNED AUTHORITY, ON THIS TION ON THIS APPLICATION TO D	DAY PERSONALLY APPEARE BE TRUE AND CERTIFIED THE POSE OF THIS APPLICATION; AND COST OF THIS APPLICATION, I A SUCH THIS APPLICATION, I AGRA TO THE PUBLIC. THE CITY IS SUCH REPRODUCTION IS ASSO	CONTACT PER ADDF CITY, STATE CITY, STATE PH E- E- E- E- E- E- E- E- E- E- E- E- E-	SON RESS & ZIP IONE MAIL MAIL	Juan J. Vasquez 1919 S. Shiloh Road Suite 440 Garland, TX 75042 972-278-2948 jvasquez@vasquezer www.Shilological construction of Packwall on This The ckwall (i.e. "city") is Author of Permitted To Reproduce to to A Request For Produce to Salary and Salary and Salary and Salary and Salary Salary and Salary a	ngineering.cc IER] THE UNDER ECT; AND THE APPL IZED AND PERMITI ANY COPYRIGHTE OPMATION	RSIGNED, WH LICATION FEE (DAY (ED TO PROVIL D INFORMATIO
CONTACT PERSON ADDRESS CITY, STATE & ZIP PHONE E-MAIL NOTARY VERIF BEFORE ME, THE UNDE STATED THE INFORMA ''I HEREBY CERTIFY THA STATED THE INFORMATION CONTAIN SUBMITTED IN CONJUNC	Shane Shoulders 8848 Greenville Ave. Dallas, TX 75243 903-819-1208 ICATION [REQUIRED] ERSIGNED AUTHORITY, ON THIS TION ON THIS APPLICATION TO T I AM THE OWNER FOR THE PUR TO COVER THE OWNER FOR THE PUR	DAY PERSONALLY APPEARE BE TRUE AND CERTIFIED THE POSE OF THIS APPLICATION; AN ING THIS APPLICATION, I AGRA TO THE PUBLIC. THE CITY IS SUCH REPRODUCTION IS ASSO	CONTACT PER ADDF CITY, STATE CITY, STATE PH E- D D D CITY, STATE PH E- CITY, STATE PH E- CITY, STATE CITY, STATE PH E- CITY, STATE PH E- CITY, STATE PH E- CITY, STATE PH E- CITY, STATE PH E- CITY, STATE E- CITY, STATE PH E- CITY, STATE PH E- CITY, STATE E- CITY, STATE PH E- CITY, STATE PH E- CITY, STATE E- CITY, STATE CITY, STATE E- C	SON RESS & ZIP IONE MAIL MAIL	Juan J. Vasquez 1919 S. Shiloh Road Suite 440 Garland, TX 75042 972-278-2948 jvasquez@vasquezer we Shulder jown ted HEREIN IS TRUE AND CORRE of ROCKWALL ON THIS THE permitted to REPRODUCE to A REQUEST FOR BUBLICHE Solution	ngineering.cc IER] THE UNDER ECT; AND THE APPL IZED AND PERMITI ANY COPYRIGHTE SPENATION:	RSIGNED, WH LICATION FEE (DAY (TED TO PROVID D INFORMATIC OZ Spires





City of Rockwall Planning & Zoning Department 385 S. Goliad Street Rockwall, Texas 75087 (P): (972) 771-7745 (W): www.rockwall.com

The City of Rockwall GIS maps are continually under development and therefore subject to change without notice. While we endeavor to provide timely and accurate information, we make no guarantees. The City of Rockwall makes no warranty, express or implied, including warranties of merchantability and fitness for a particular purpose. Use of the information is the sole responsibility of the user.



City of Rockwall The City of Rockwall GIS maps are continually under development and therefore subject to change without notice. While we endeavor to provide timely and accurate information, we make no guarantees. The City of 385 S. Goliad Street Rockwall makes no warranty, express or implied, including warranties of Rockwall, Texas 75087 merchantability and fitness for a particular purpose. Use of the information (P): (972) 771-7745 is the sole responsibility of the user. (W): www.rockwall.com as Feet Ridg 20010400SDR 1,600 800 0 Ś BEI ALL-ANGEL TEWI SHENANDOAH LN Ridge, PH 2 CEDARBLUFF DR ARSCT WINDSOR WAY DR HARLANDR DCONNELL HUNT-LIN Harlan Park HOLDEN DR SHANNON DR N GOLIAD ST IHISPERING OAKS T ODEL-I E FM 552 552 DALTON RD Rockwall STONE-CREEK DR Shores STONE 205 Legend **CREEK PH 6 Rockwall HOAs** Subject Property 1500' Buffer Stone Creek Tiubbalu REST-DR-Z2023-042 **Case Number:** WINDHAM DR SUP for Kennor Rockwall Retail Case Name: BET Case Type: Zoning HNIKINGIBLVD Zoning: **General Retail** OODED-TRU DEN-DR Case Address: 3611 & 3775 N Goliad St 552 DALTON RD Š × √ ↓ EA-DR □ □ DR

١Đ

₹

205

ASHO VILEA

m

SHO

Lee, Henry

From:	Zavala, Melanie
Sent:	Wednesday, August 23, 2023 4:35 PM
Cc:	Miller, Ryan; Lee, Henry; Ross, Bethany; Guevara, Angelica
Subject:	Neighborhood Notification Program [Z2023-042]
Attachments:	Public Notice (PZ) (08.22.2023).pdf; HOA Map (8.22.2023).pdf

HOA/Neighborhood Association Representative:

Per your participation in the <u>Neighborhood Notification Program</u>, you are receiving this notice to inform your organization that a zoning case has been filed with the City of Rockwall that is located within 1,500-feet of the boundaries of your neighborhood. As the contact listed for your organization, you are encouraged to share this information with the residents of your subdivision. Please find the attached map detailing the property requesting to be rezoned in relation to your subdivision boundaries. Additionally, below is the summary of the zoning case that will be published in the Rockwall Herald Banner on <u>August 25, 2023</u>. The Planning and Zoning Commission will hold a public hearing on <u>Tuesday, September 12, 2023 at 6:00 PM</u>, and the City Council will hold a public hearing on <u>Monday, September 18, 2023 at 6:00 PM</u>. Both hearings will take place at 6:00 PM at City Hall, 385 S. Goliad, Rockwall, TX 75087.

All interested parties are encouraged to submit public comments via email to <u>Planning@rockwall.com</u> at least 30 minutes in advance of the meeting. Please include your name, address, and the case number your comments are referring to. These comments will be read into the record during each of the public hearings. Additional information on all current development cases can be found on the City's website: <u>https://sites.google.com/site/rockwallplanning/development/development-cases.</u>

Z2023-042: SUP for a Restaurant

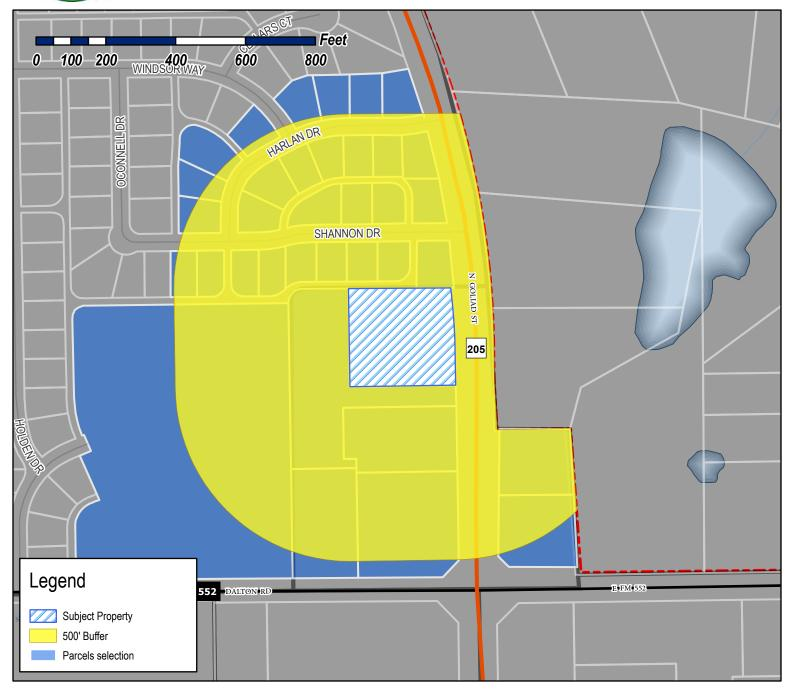
Hold a public hearing to discuss and consider a request by Juan J. Vasquez of Vasquez Engineering, LLC on behalf of Shane Shoulders of Kennor Rockwall Retail, LLC for the approval of a <u>Specific Use Permit (SUP)</u> for a <u>Restaurant</u>, with 2,000 SF or More, with Drive-Through or Drive-In on a 1.93-acre parcel of land identified as Lots 8 & 9, Block A, Dalton-Goliad Addition, City of Rockwall, Rockwall County, Texas, zoned General Retail (GR) District, situated within the North SH-205 Overlay (N. SH-205 OV) District, addressed as 3611 & 3775 N. Goliad Street [SH-205], and take any action necessary.

Thank You, Melanie Zavala Planning & Zoning Coordinator | Planning Dept. | City of Rockwall 385 S. Goliad Street | Rockwall, TX 75087 <u>http://www.rockwall.com/</u> 972-771-7745 Ext. 6568 City of Rockwall Planning & Zoning Department 385 S. Goliad Street

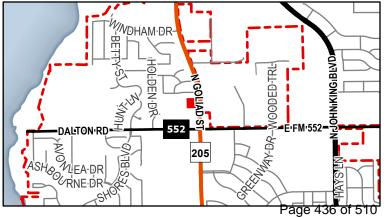
Rockwall, Texas 75087 (P): (972) 771-7745 (W): www.rockwall.com

The City of Rockwall GIS maps are continually under development and therefore subject to change without notice. While we endeavor to provide timely and accurate information, we make no guarantees. The City of Rockwall makes no warranty, express or implied, including warranties of merchantability and fitness for a particular purpose. Use of the information is the sole responsibility of the user.





Case Number: Case Name: Case Type: Zoning: Case Address: Z2023-042 SUP for Kennor Rockwall Retail Zoning **General Retail** 3611 & 3775 N Goliad St.



GOLIAD 711 ROCKWALL LLC SILVER OAK ADVISORS LLC ATTN GARSON C SOE 1630 RIVIERA AVE WALNUT CREEK, CA 94596

WILLIAMS BUCK AND JESSICA 7135 HARLAN DR ROCKWALL, TX 75087

> OCCUPANT 7127 HARLAN DR ROCKWALL, TX 75087

KELLY SHARON RENEE & EDDY D, TRUSTEES OF EDDY D KELLY & SHARON RENEE KELLY REVOCABLE LIVING TRUST 527 SHANNON DR ROCKWALL, TX 75087

WOLFE KENNETH & PAMELA 514 SHANNON DR ROCKWALL, TX 75087

HORTON BILL D & JOYCE 7138 HARLAN DR ROCKWALL, TX 75087

KELLY CASEY & CRYSTIE 7136 HARLAN DR ROCKWALL, TX 75087

ERVIN PROPERTIES LLC 1155 W WALL STREET SUITE 101 GRAPEVINE, TX 76051

LAUE JOSHUA LYNN AND MIRANDA NIKKOLE 7139 HARLAN DR ROCKWALL, TX 75087

> OCCUPANT 523 SHANNON DR ROCKWALL, TX 75087

SANFORD DAVID A & ANNETTE F 532 SHANNON DR ROCKWALL, TX 75087

OCCUPANT 3250 N GOLIAD ST ROCKWALL, TX 75087

BENNETT R LANGDON & LINDA 7125 HARLAN DR ROCKWALL, TX 75087

> **GREEN DORIS M** 7129 HARLAN DR ROCKWALL, TX 75087

JONES KENNETH A & CYNTHIA C 531 SHANNON DR ROCKWALL, TX 75087

> WAGONER LISA M 514 WINDSOR WAY ROCKWALL, TX 75087

PRICE ELLIOTT & LATOYA DUNCAN 518 SHANNON DR ROCKWALL, TX 75087

> ALEXANDER MICHAEL 7134 HARLAN DR ROCKWALL, TX 75087

OCCUPANT 3260 N GOLIAD ST ROCKWALL, TX 75087

TRAN STEVE & CATHERINE 7124 HARLAN DR ROCKWALL, TX 75087

> ROCKWALL I S D 350 DALTON RD ROCKWALL, TX 75087

7132 HARLAN DR ROCKWALL, TX 75087

VINES THOMAS & SHERRY

FRYER CRAIG RYAN 7133 HARLAN DR

ROCKWALL, TX 75087

BELL WILLIAM L JR & PAMELA S

177 PRIVATE ROAD 54166

PITTSBURG, TX 75686

RUNNELS NEVILLE J & JOHANNA E

REVOCABLE LIVING TRUST NEVILLE J & JOHANNA E RUNNELS CO TRUSTEES 7140 HARLAN DR ROCKWALL, TX 75087 **DOSS JAMES B & JENNIFER** 7137 HARLAN DR ROCKWALL, TX 75087

MILAZZO DENNIS M SHELLY A 512 SHANNON DR ROCKWALL, TX 75087

PLANO, TX 75025

YATES GLEN M & DORIS A

525 SHANNON DR

ROCKWALL, TX 75087

LIU LIRONG AND FENG XIN

MASSEY WILLIAM C JR AND LACY

7128 HARLAN DR

ROCKWALL, TX 75087

3116 DEEP SPRINGS DR

Page 437 of 510

CARTER PRISCILLA PAIGE 526 SHANNON DR ROCKWALL, TX 75087

DAVIS GLYNN M & CAROLYN A 524 SHANNON DR ROCKWALL, TX 75087

> ROCKWALL 205-552 LLC 4622 MAPLE AVE SUITE 200 DALLAS, TX 75219

OCCUPANT 3251 N GOLIAD ST ROCKWALL, TX 75087

ROCKWALL 205-552 LLC 4622 MAPLE AVE SUITE 200 DALLAS, TX 75219 CHERUKURU NANDGOPAL 609 S GOLIAD ST #2498 ROCKWALL, TX 75087

HAN SANG HWA 522 SHANNON DR ROCKWALL, TX 75087

OCCUPANT 3509 N HWY 205 ROCKWALL, TX 75087

DALTON RETAIL LLC 2954 ARBORIDGE COURT FULLERTON, CA 92835

OCCUPANT 320 DALTON RD ROCKWALL, TX 75087 OCCUPANT 528 SHANNON DR ROCKWALL, TX 75087

SULLENGER LAWRENCE M AND DEBBIE J 520 SHANNON DR ROCKWALL, TX 75087

> ALDI TEXAS LLC 2500 WESTCOURT ROAD DENTON, TX 76207

OCCUPANT 3301 N GOLIAD ST ROCKWALL, TX 75087

PUBLIC NOTICE

CITY OF ROCKWALL PLANNING AND ZONING DEPARTMENT PHONE: (972) 771-7745 EMAIL: PLANNING@ROCKWALL.COM

Property Owner and/or Resident of the City of Rockwall:

You are hereby notified that the City of Rockwall Planning and Zoning Commission and City Council will consider the following application:

Z2023-042: SUP for a Restaurant

Hold a public hearing to discuss and consider a request by Juan J. Vasquez of Vasquez Engineering, LLC on behalf of Shane Shoulders of Kennor Rockwall Retail, LLC for the approval of a <u>Specific Use Permit (SUP)</u> for a Restaurant, with 2,000 SF or More, with Drive-Through or Drive-In on a 1.93-acre parcel of land identified as Lots 8 & 9, Block A, Dalton-Goliad Addition, City of Rockwall, Rockwall County, Texas, zoned General Retail (GR) District, situated within the North SH-205 Overlay (N. SH-205 OV) District, addressed as 3611 & 3775 N. Goliad Street [SH-205], and take any action necessary.

For the purpose of considering the effects of such a request, the Planning and Zoning Commission will hold a public hearing on <u>Tuesday, September 12, 2023 at</u> <u>6:00 PM</u>, and the City Council will hold a public hearing on <u>Monday, September 18, 2023 at 6:00 PM</u>. These hearings will be held in the City Council Chambers at City Hall, 385 S. Goliad Street.

As an interested property owner, you are invited to attend these meetings. If you prefer to express your thoughts in writing please return the form to:

Henry Lee Rockwall Planning and Zoning Dept. 385 S. Goliad Street Rockwall, TX 75087

You may also email your comments to the Planning Department at planning@rockwall.com. If you choose to email the Planning Department please include your name and address for identification purposes.

Your comments must be received by Monday, September 18, 2023 at 4:00 PM to ensure they are included in the information provided to the City Council.

Sincerely,

Ryan Miller, AICP Director of Planning & Zoning



MORE INFORMATION ON THIS CASE CAN BE FOUND AT: https://sites.google.com/site/rockwallplanning/development/development-cases

- • - PLEASE RETURN THE BELOW FORM

Case No. Z2023-042: SUP for a Restaurant

Please place a check mark on the appropriate line below:

I am in favor of the request for the reasons listed below.

I am opposed to the request for the reasons listed below.

Name:

Address:

Tex. Loc. Gov. Code, Sec. 211.006 (d) If a proposed change to a regulation or boundary is protested in accordance with this subsection, the proposed change must receive, in order to take effect, the affirmative vote of at least three-fourths of all members of the governing body. The protest must be written and signed by the owners of at least 20 percent of either: (1) the area of the lots or land covered by the proposed change; or (2) the area of the lots or land immediately adjoining the area covered by the proposed change and extending 200 feet from that area.

PLEASE SEE LOCATION MAP OF SUBJECT PROPERTY ON THE BACK OF THIS NOTICE



Letter of Intent Kennor Rockwall Retail

Our client Kennor Rockwall Retail, LLC is proposing to replat lots 8 & 9, Block A of the Dalton Goliad Addition into one lot in order to develop two 6,300 SF commercial buildings for retail and restaurant uses. The southernmost building will have a restaurant with drive thru window. The lots are located at approximately 560 feet from the northwest corner of S.H. No. 205 and Dalton Road and are currently vacant. The development is approximately 1.93 acres and is zoned "GR" General Retail District, which requires a Special Use Permit for restaurant uses with drive thru window.

Owner/Developer:

Kennor Rockwall Retail, LLC Attn: Shane Shoulders 8848 Greenville Ave. Dallas, TX 75243 BEING all that certain 1.927 acre situated in the T. R. Bailey Survey, Abstract No. 30, City of Rockwall, Rockwall County, Texas, and being Lots 8 and 9, Block A, Dalton Goliad Addi on, an addi on to the City of Rockwall, Rockwall County, Texas, according to the replat recorded in under Clerk's File No. 20210000014665, Map Records, Rockwall County, Texas, and being more par cularly described as follows:

BEGINNING at a ½ inch iron rod with red plas c cap stamped "Peiser & Mankin SURV" found (hereina er referred to as ½ inch iron rod with red cap found) for the northeast corner of said Lot 8, same being in the south line of Block C, Harlan Park-Phase Two, an addi on to the City of Rockwall, Rockwall County, Texas, according to the plat thereof recorded in Cabinet C, Slide 266, Plat Records, Rockwall County, Texas, same being in the westerly right-of-way line of Sate Highway No. 205 (called 100 foot right-of-way), same being the beginning of a curve to the right, having a radius of 2805.03 feet and a delta angle of 04 deg. 41 min. 34 sec.;

THENCE along said curve to the right, and along the common line of said Lot 8 and said State Highway No. 205, passing a ½ inch iron rod with red cap found for the southeast corner of said Lot 8, same being the northeast corner of aforesaid Lot 9, and con[×] nuing along the common line of said Lot 9 and said State Highway No. 205, a total arc distance of 229.74 feet and a chord bearing and distance of South 03 deg. 19 min. 43 sec. East, 229.68 feet to a ½ inch iron rod with red cap found for angle point;

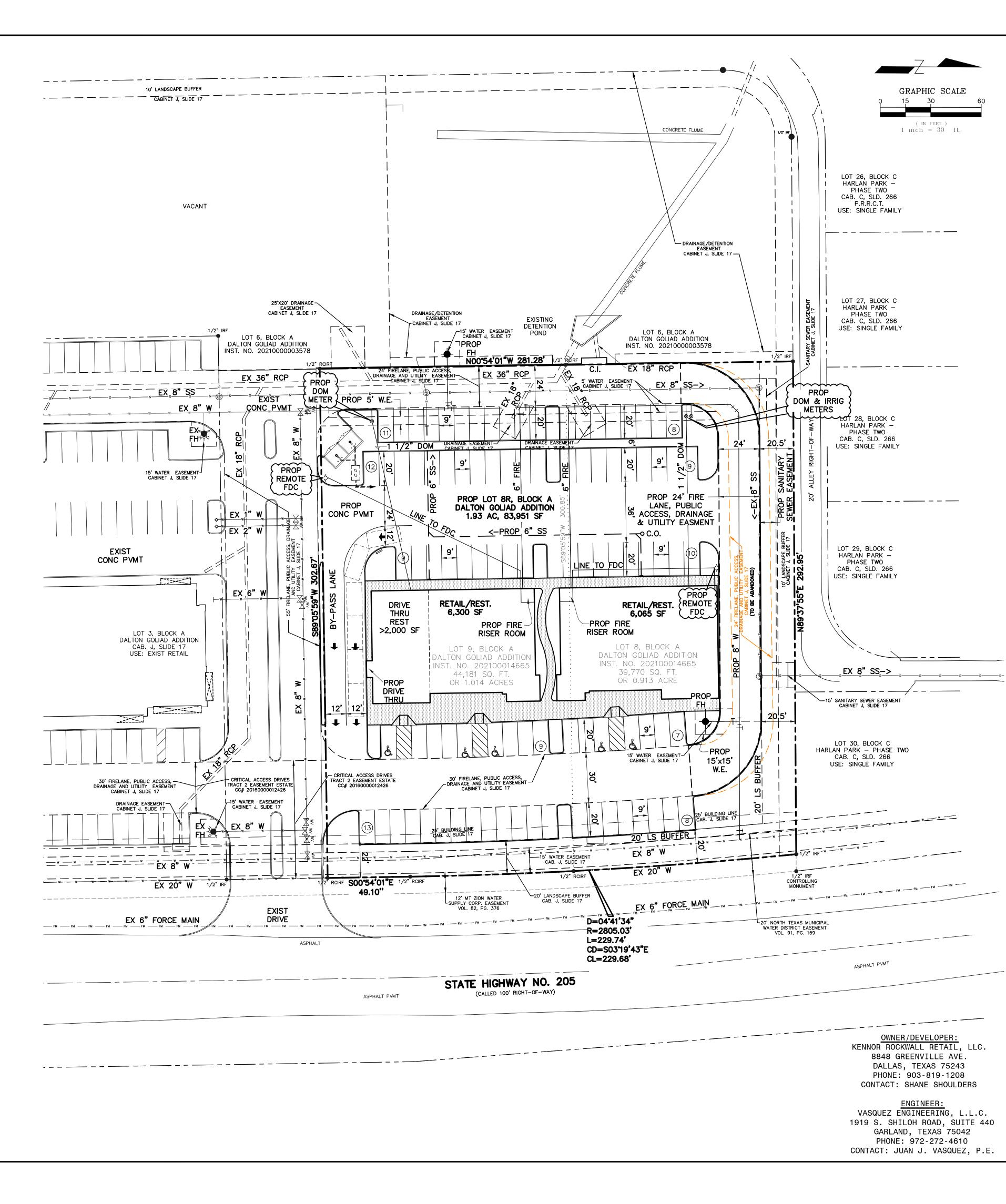
THENCE South 00 deg. 54 min. 01 sec. East, con nuing along the common line of said Lot 9 and said State Highway No. 205, a distance of 49.10 feet to a ½ inch iron rod with red cap found for the southeast corner of said Lot 9, same being the most easterly northeast corner of Lot 6, Block A, Dalton Goliad Addi on, an addi on to the City of Rockwall, Rockwall County, Texas, according to the plat thereof recorded in Instrument Number 20210000003578, aforesaid Official Public Records;

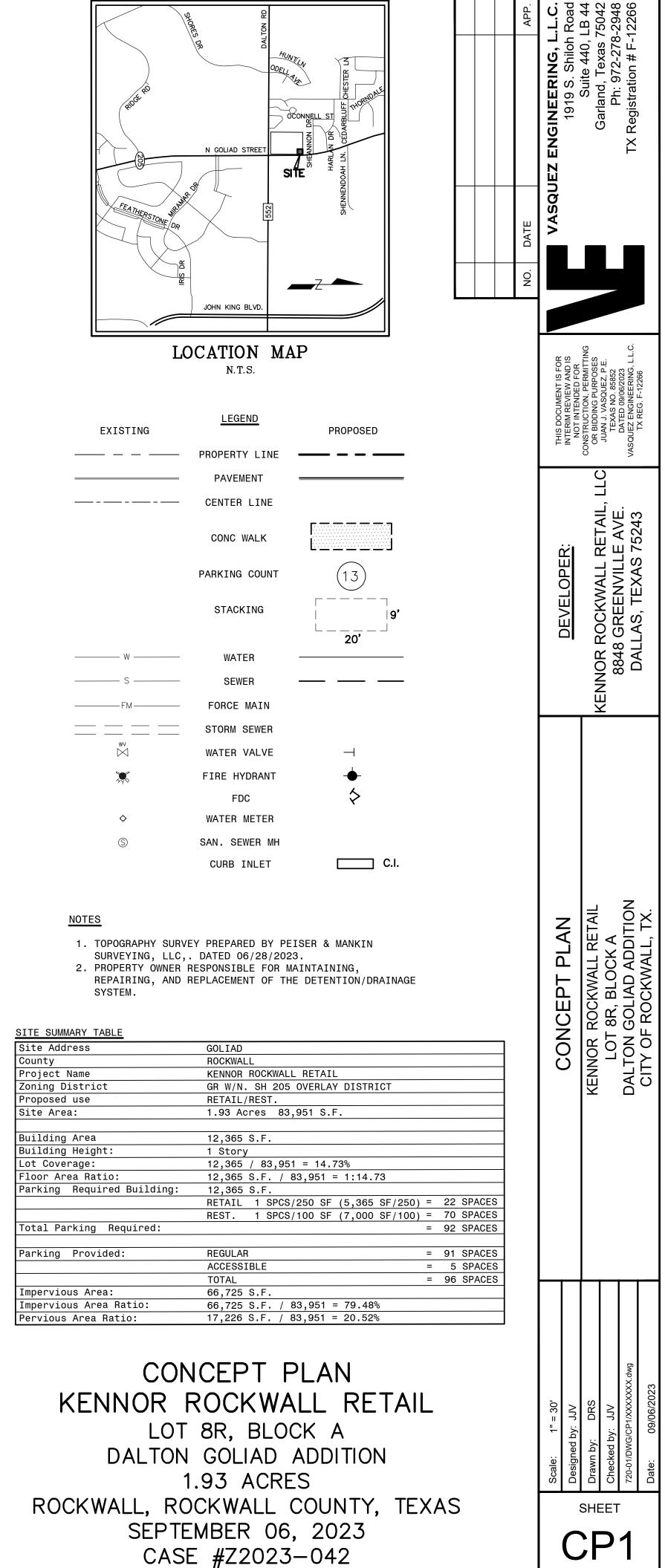
THENCE along the common line of said Lots 9 and 6 as follows:

South 89 deg. 05 min. 59 sec. West, a distance of 302.67 feet to a ½ inch iron rod with red cap found for the southwest corner of said Lot 9;

North 00 deg. 54 min. 01 sec. West, passing at a distance of 146.18 feet, a ½ inch iron rod with red cap found for the northeast corner of said Lot 9, same being the southwest corner of aforesaid Lot 8, and con nuing along the common line of said Lot 8 and said Lot 6, a total distance of 281.28 feet to the ½ inch iron rod with red cap found for the northwest corner of said Lot 8, same being in the south line of Block C, Harlan Park-Phase Two, an addi on to the City of Rockwall, Rockwall County, Texas, according to the plat thereof recorded in Cabinet C, Slide 266, Plat Records, Rockwall County, Texas;

THENCE North 89 deg. 37 min. 55 sec. East, along the common line of said Lot 8 and said Block C, a distance of 292.95 feet to the POINT OF BEGINNING and containing 83,951 square feet or 1.927 acres of computed land, more or less.





ORDINANCE NO. 23-XX

SPECIFIC USE PERMIT NO. S-XXX

AN ORDINANCE OF THE CITY COUNCIL OF THE CITY OF ROCKWALL, TEXAS, AMENDING THE UNIFIED DEVELOPMENT CODE [ORDINANCE NO. 20-02] OF THE CITY OF ROCKWALL, TEXAS, AS PREVIOUSLY AMENDED, SO AS TO GRANT A SPECIFIC USE PERMIT (SUP) TO ALLOW A RESTAURANT, WITH 2,000 SF OR MORE WITH A DRIVE-THROUGH OR DRIVE-IN ON A 1.93-ACRE PARCEL OF LAND IDENTIFIED AS LOTS 8 & 9, BLOCK A, DALTON-GOLIAD ADDITION, CITY OF ROCKWALL, ROCKWALL COUNTY, TEXAS; PROVIDING FOR SPECIAL CONDITIONS; PROVIDING FOR A PENALTY OR FINE NOT TO EXCEED THE SUM OF TWO THOUSAND DOLLARS (\$2,000.00) FOR EACH OFFENSE; PROVIDING FOR A SEVERABILITY CLAUSE; PROVIDING FOR A REPEALER CLAUSE; PROVIDING FOR AN EFFECTIVE DATE.

WHEREAS, a request has been made by Juan Vasquez of Vasquez Engineering, LLC on behalf of Shane Shoulders of Kennor Rockwall Retail, LLC for the approval of a <u>Specific Use Permit</u> (<u>SUP</u>) for a Restaurant, with 2,000 SF or More, with a Drive-Through or Drive-In on a 1.93-acre parcel of land identified as Lots 8 & 9, Block A, Dalton-Goliad Addition, City of Rockwall, Rockwall County, Texas, zoned General Retail (GR) District, situated within the North SH-205 Overlay (N. SH-205 OV) District, addressed as 3611 & 3775 N. Goliad Street [SH-205], and being more specifically described and depicted in *Exhibit* 'A' of this ordinance, which herein after shall be referred to as the Subject Property and incorporated by reference herein; and

WHEREAS, the Planning and Zoning Commission of the City of Rockwall and the governing body of the City of Rockwall, in compliance with the laws of the State of Texas and the ordinances of the City of Rockwall, have given the requisite notices by publication and otherwise, and have held public hearings and afforded a full and fair hearing to all property owners generally, and to all persons interested in and situated in the affected area and in the vicinity thereof, the governing body in the exercise of its legislative discretion has concluded that the Unified Development Code [*Ordinance No. 20-02*] of the City of Rockwall should be amended as follows:

NOW, THEREFORE, BE IT ORDAINED BY THE CITY COUNCIL OF THE CITY OF ROCKWALL, TEXAS:

SECTION 1. The Unified Development Code [*Ordinance No. 20-02*] of the City of Rockwall, as heretofore amended, be and the same is hereby amended so as to grant a Specific Use Permit (SUP) allowing for the establishment of a *Restaurant, with 2,000 SF or More, with a Drive-Through or Drive-In* as stipulated by Article 04, *Permissible Uses,* of the Unified Development Code [*Ordinance No. 20-02*] on the *Subject Property*; and

SECTION 2. That the *Subject Property* shall be used and developed only in the manner and for the purposes described in this Specific Use Permit (SUP) ordinance and as specifically set forth in Subsection 01.01, *Land Use Schedule*, of Article 04, *Permissible Uses*, and Subsection 04.01, *General Commercial District Standards*; Subsection 04.04, *General Retail (GR) District*; and Subsection 06.02, *General Overlay District Standards*, of Article 05, *District Development Standards*, of the Unified Development Code [Ordinance No. 20-02] of the City of Rockwall -- as heretofore amended and may be amended in the future -- and with the following conditions:

City of Rockwall, Texas

2.1 OPERATIONAL CONDITIONS

The following conditions pertain to the operation of a *Restaurant, with 2,000 SF or More, with a Drive-Through or Drive-In* on the *Subject Property* and conformance to these requirements is necessary for continued operations:

- Additional landscape screening shall be installed adjacent to drive-through lane, drive aisle adjacent to the residential land uses north of the subject property, and along N. Goliad Street [SH-205] to impair the visibility and impact of head-lights from motor vehicles in the drivethrough lane on adjacent properties and rights-of-way. The additional landscaping will be approved by the Planning and Zoning Commission with the site plan approval for the proposed development depicted in *Exhibit 'B'*.
- 2) The proposed drive-through lane shall accommodate a minimum of six (6) standard sized motor vehicles.
- 3) Enhanced landscaping shall be provided in the north-west property corner to provide additional screening for the adjacent residential. This screening shall be approved by the Planning and Zoning Commission in conjunction with the site plan submittal for the proposed development depicted in *Exhibit* 'B'.

2.2 COMPLIANCE

Approval of this ordinance in accordance with Subsection 02.02, *Specific Use Permits (SUP)*, of Article 11, *Development Applications and Review Procedures*, of the Unified Development Code (UDC) will require the *Subject Property* to comply with the following:

 Upon obtaining a *Certificate of Occupancy (CO)*, should the business owner operating under the guidelines of this ordinance fail to meet the minimum operational requirements set forth herein and outlined in the Unified Development Code (UDC), the City may (after proper notice) initiate proceedings to revoke the Specific Use Permit (SUP) in accordance with Subsection 02.02(F), *Revocation*, of Article 11, *Development Applications and Review Procedures*, of the Unified Development Code (UDC) [Ordinance No. 20-02].

SECTION 3. That the official zoning map of the City be corrected to reflect the changes in zoning described herein.

SECTION 4. That all ordinances of the City of Rockwall in conflict with the provisions of this ordinance be, and the same are hereby repealed to the extent of that conflict.

SECTION 5. Any person, firm, or corporation violating any of the provisions of this ordinance shall be deemed guilty of a misdemeanor and upon conviction shall be punished by a penalty of fine not to exceed the sum of *TWO THOUSAND DOLLARS* (*\$2,000.00*) for each offence and each and every day such offense shall continue shall be deemed to constitute a separate offense.

SECTION 6. If any section or provision of this ordinance or the application of that section or provision to any person, firm, corporation, situation or circumstance is for any reason judged invalid, the adjudication shall not affect any other section or provision of this ordinance or the application of any other section or provision to any other person, firm, corporation, situation or circumstance, and the City Council declares that it would have adopted the valid portions and applications of the ordinance without the invalid parts and to this end the provisions of this ordinance shall remain in full force and effect.

SECTION 7. That this ordinance shall take effect immediately from and after its passage.

PASSED AND APPROVED BY THE CITY COUNCIL OF THE CITY OF ROCKWALL, TEXAS, THIS THE 2nd DAY OF OCTOBER, 2023.

ATTEST:	Trace Johannesen, <i>Mayor</i>
Kristy Teague, City Secretary	
APPROVED AS TO FORM:	
Frank J. Garza, <i>City Attorney</i>	
1 st Reading: <u>September 18, 2023</u>	
2 nd Reading: <u>October 2, 2023</u>	
Z2023-042: SUP for Kennor Rockwall Retail Ordinance No. 23- <mark>XX</mark> ; SUP # S- <mark>XXX</mark>	Page 3 City of Rockwall, Texas

Exhibit 'A': Location Map

LEGAL DESCRIPTION: Lots 8 & 9, Block A, Dalton-Goliad Addition

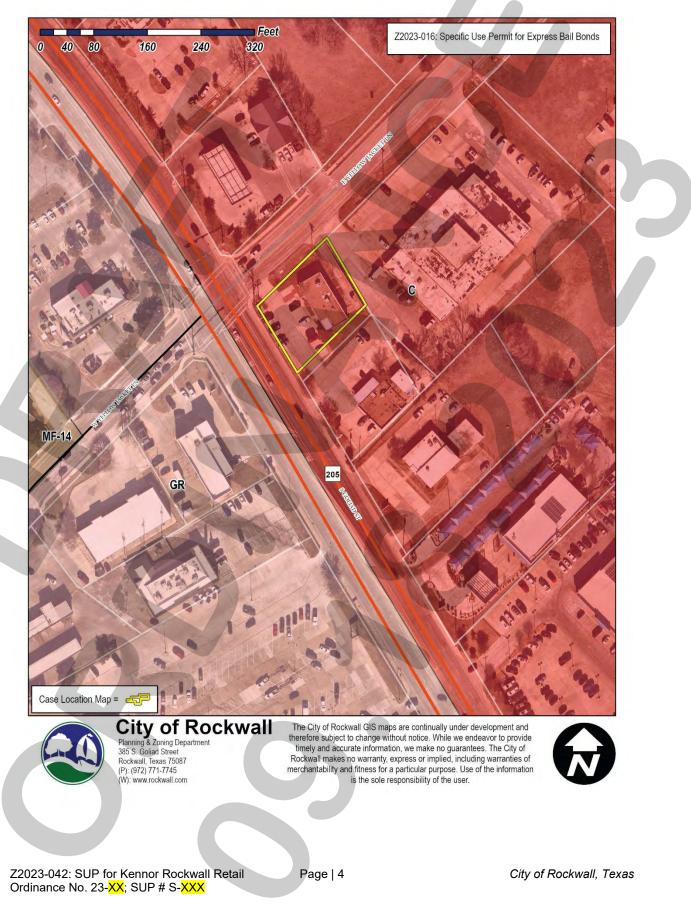
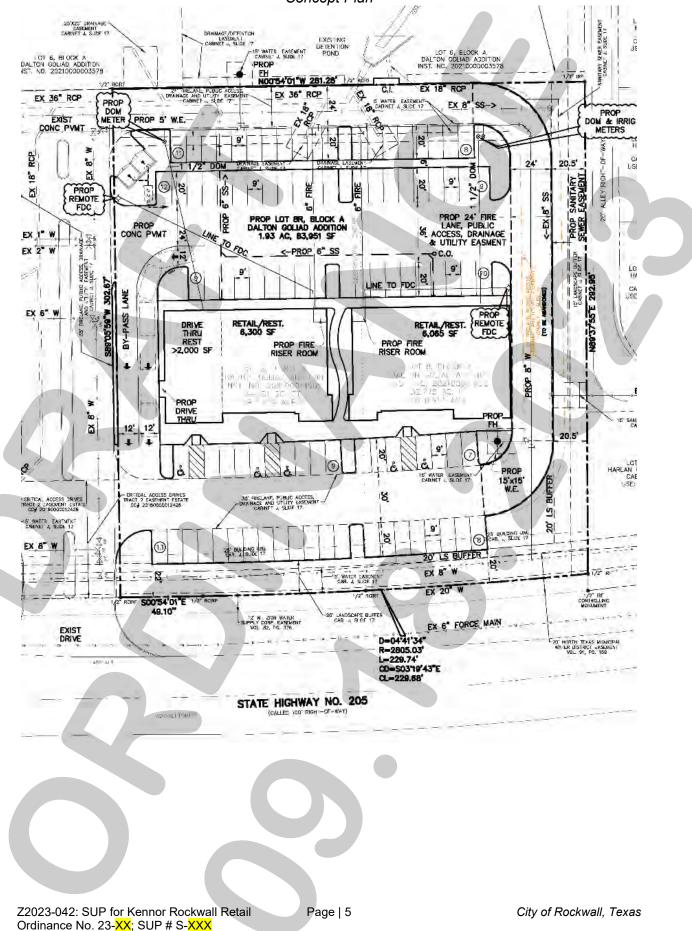


Exhibit 'B': Concept Plan





CITY OF ROCKWALL CITY COUNCIL CASE MEMO

PLANNING AND ZONING DEPARTMENT 385 S. GOLIAD STREET • ROCKWALL, TX 75087 PHONE: (972) 771-7745 • EMAIL: PLANNING@ROCKWALL.COM

TO:	Mayor and City Council
DATE:	September 18, 2023
APPLICANT:	Angelina Nguyen
CASE NUMBER:	Z2023-043 ; Specific Use Permit (SUP) for a Residential Infill Adjacent to an Established Subdivision for 303 Harborview Drive

SUMMARY

Hold a public hearing to discuss and consider a request by Angelina Nguyen for the approval of a <u>Specific Use Permit (SUP)</u> for Residential Infill Adjacent to an Established Subdivision on a 0.1519-acre parcel of land identified as Lot 18, Block B, Harbor Landing, Phase 2 Addition, City of Rockwall, Rockwall County, Texas, zoned Planned Development District 8 (PD-8), addressed as 303 Harborview Drive, and take any action necessary.

BACKGROUND

The subject property was annexed into the City of Rockwall on October 30, 1973 by Ordinance No. 73-43 (Case No. A1973-005). At the time of annexation, the property was zoned Agricultural (AG) District. The subject property was rezoned to Planned Development District 8 (PD-8) by Ordinance No. 73-48 on November 12, 1973. Phase 2 of Harborview Landing was later amended by Ordinance No. 84-16 on April 2, 1984. A Preliminary Plat (Case No. PZ1987-022-01) and Final Plat (Case No. PZ1987-030-01) were approved on January 1, 1987. A resolution authorizing the settlement of a lawsuit regarding maximum rooftop elevation, maximum pad elevation, and maximum house height was adopted by Ordinance No. 87-19 on June 15, 1987. A resolution of the City Council of the City of Rockwall clarifying the content of Ordinance No. 84-16 was adopted on June 15, 1987. On August 7, 2023, the City Council adopted Ordinance No. 23-40 consolidating all of the ordinances associated with Planned Development District 8 (PD8); however, no changes were made affecting the subject property. The subject property has remained zoned Planned Development District 8 (PD-8) and has been vacant since it was annexed.

<u>PURPOSE</u>

The applicant, Angelina Nguyen, is requesting the approval of a *Specific Use Permit (SUP)* for the purpose of constructing a single-family home on the subject property in accordance with Subsection 02.03(B)(11), *Residential Infill in or Adjacent to an Established Subdivision*, of Article 04, *Permissible Uses*, of the Unified Development Code (UDC).

ADJACENT LAND USES AND ACCESS

The subject property is addressed as 310 Harborview Drive. The land uses adjacent to the subject property are as follows:

- <u>North</u>: Directly north of the subject property is Harborview Drive, which is identified as a R2 (*i.e. residential, two* [2] lane, undivided roadway) on the City's Master Thoroughfare Plan contained in the OURHometown Vision 2040 Comprehensive Plan. Beyond this is the remainder of Phase 2 of the Harbor Landing Subdivision, which was established on June 15, 1987, and consists of 32 residential lots. North of this is Phase 1 of Harbor Landing, which was established on December 22, 1986, and consists of 38 residential lots.
- <u>South</u>: Directly south of the subject property is the Lake Ray Hubbard Takeline and the Chandler's Landing Marina. Beyond this is the corporate limits of the City of Rockwall followed by Lake Ray Hubbard which is owned and maintained by the City of Dallas.

- *East*: Directly east of the subject property is the remainder of Phase 2 of the Harbor Landing Subdivision, which was established on June 15, 1987, and consists of 32 residential lots. East of this is Phase 1 of Harbor Landing, which was established on December 22, 1986, and consists of 38 residential lots. Beyond this is Henry M. Chandler Drive, which is identified as a *Minor Collector* on the Master Thoroughfare Plan contained in the OURHometown Vision 2040 Comprehensive Plan. Following this is Spyglass Hill Phase 3, which was established on January 15, 1985, and consists of 47 condominium. All of these properties are zoned Planned Development District 8 (PD-8).
- <u>West</u>: Directly west of the subject property is the Lake Ray Hubbard Takeline and the Chandler's Landing Marina. Beyond this is the corporate limits of the City of Rockwall followed by Lake Ray Hubbard which is owned and maintained by the City of Dallas.

CHARACTERISTICS OF THE REQUEST AND CONFORMANCE TO THE CITY'S CODES

Article 13, Definitions, of the Unified Development Code (UDC) defines Residential Infill in or Adjacent to an Established Subdivision as "(t)he new development of a single-family home or duplex on an existing vacant or undeveloped parcel of land or the redevelopment of a developed parcel of land for a new single-family home or duplex within an established subdivision that is mostly or entirely built-out." An established subdivision is further defined in Subsection 02.03(B)(11) of Article 04, *Permissible Uses*, of the UDC as "...a subdivision that consists of five (5) or more lots, that is 90% developed, and that has been in existence for more than ten (10) years." The subject property is part of the Harbor Landing Subdivision, which has been in existence since December 22, 1986 and consists of 70 residential lots (*five* [5] of which are vacant), and is considered to be more than 90% developed (*i.e. 92.86% developed*). The *Permissible Use Charts* contained in Article 04, *Permissible Uses*, of the UDC, requires a Specific Use Permit (SUP) for *Residential Infill in or Adjacent to an Established Subdivision* in all single-family zoning districts, the Two-Family (2F) District, the Downtown (DT) District, and the Residential-Office (RO) District. This property, being in a Planned Development District for single-family land uses, requires a Specific Use Permit (SUP).

In addition, Subsection 02.03(B)(11) of Article 04, *Permissible Uses*, of the UDC states that, "...the Planning and Zoning Commission and City Council shall consider the proposed size, location, and architecture of the home compared to the existing housing ... [and] (a)ll housing proposed under this section [*i.e. Residential Infill in or Adjacent to an Established Subdivision*] shall be constructed to be architecturally and visually similar or complimentary to the existing housing ..." The following is a summary of observations concerning the housing on Harborview Drive compared to the house proposed by the applicant:

Housing Design and Characteristics	Existing Housing on Harborview Drive	Proposed Housing
Building Height	Two (2) Story	Two (2) Story
Building Orientation	Most of the homes are oriented towards their front property line.	The front elevation of the home will face onto Harborview Drive
Year Built	2012-2020	N/A
Building SF on Property	2,330 SF – 4,982 SF	3,990 SF
Building Architecture	Traditional Brick/Stucco and Modern Contemporary	Comparable Architecture to the Existing Homes
Building Setbacks:		
Front	The front yard setbacks appear to conform to the required 20-foot front yard setback.	x>20-Feet
Side	The side yard setbacks appear to conform to the required six (6) foot side yard setback.	x>6-Feet
Rear	The rear yard setbacks appear conform to the required ten (10) feet rear yard setback.	x>15-Feet
Building Materials	Brick, Stone, Stucco	Stucco, Nichiha Panel, Metal
Paint and Color	Red, Tan, Brown, Grey, White, Black	Brown, Grey
Roofs	Composite Shingles, Metal Roofs	Flat, Metal Roof [VARIANCE REQUESTED]
Driveways	Driveways are all in the front with the orientations	The garage is proposed to be situated 2-feet beyond
	being flat front entry.	the front façade of the home. [VARIANCE REQUESTED]

In this case, the applicant is proposing a home that is not conforming to two (2) standards outlined in the Unified Development Code (UDC). These are as follows:

- (1) <u>Garage Orientation.</u> According to Section 04, Residential Parking, of Article 06, Parking and Loading, of the Unified Development Code (UDC), "(i)n single-family or duplex districts, parking garages must be located at least 20-feet behind the front façade for front entry garages ..." In this case, the applicant is proposing to orient the garage so that it projects in front of the front façade of the single-family home. Staff estimates that the garage will protrude approximately two (2) feet in front of the front façade of the home. When looking at this non-conformity, staff should point out that since the construction range for housing in this phase of the Harbor Landing Subdivision extends from 1992-2000, there are several examples of houses in this area that have a similar garage configuration.
- (2) <u>Roof Pitch.</u> According to Subsection 03.01(A), General Residential District Standards of Article 05, District Development Standards, of the Unified Development Code (UDC), all residential structures shall be constructed with a minimum 3:12 roof pitch. In this case, the applicant is requesting a single-family home with a flat, metal roof. Staff should point out that there are at least two (2) homes in this phase of the Harbor Landing Subdivision with metal roofs that are similar to the roof design being proposed by the applicant.

With this being said, the approval of a waiver to the garage orientation or roof pitch requirements is a discretionary decision for the City Council pending a recommendation from the Planning and Zoning Commission. If approved as part of the Specific Use Permit (SUP) request, the Planning and Zoning Commission and City Council would be waiving these requirements. With the exception of these two (2) deviations from the *General Residential Standards*, the rest of the request does appear to be in conformance with the density and dimensional requirements stipulated by Planned Development District 8 [Ordinance No. 85-43] and the Unified Development Code (UDC).

For the purpose of comparing the proposed home to the existing single-family housing located adjacent to or in the vicinity of the *subject property*, staff has provided photos of the properties along Harborview Drive and the proposed building elevations in the attached packet.

NOTIFICATIONS

On August 22, 2023, staff mailed 53 notices to property owners and occupants within 500-feet of the subject property. Staff also sent a notice to the Chandler's Landing, The Cabana at Chandler's Landing, Match Point Townhomes, Cutter Hill Phase 1, Cutter Hill Phase 2, Cutter Hill Phase 3, Spyglass Phases 2 & 3, and Spyglass Phase 1 Homeowner's Associations (HOAs), which are the only HOA's or Neighborhood Organizations within 1,500-feet of the subject property participating in the Neighborhood Notification Program. Additionally, staff posted a sign on the subject property, and advertised the public hearings in the Rockwall Herald Banner as required by the Unified Development Code (UDC). At the time this report was drafted, staff received an email from the Chandler's Landing Architectural Control Committee, stating that they do not allow a flat roof. Staff conveyed this information to the applicant.

CONDITIONS OF APPROVAL

If the City Council chooses to approve the applicant's request for a <u>Specific Use Permit (SUP)</u> to construct a single-family home as a *Residential Infill within an Established Subdivision*, then staff would propose the following conditions of approval:

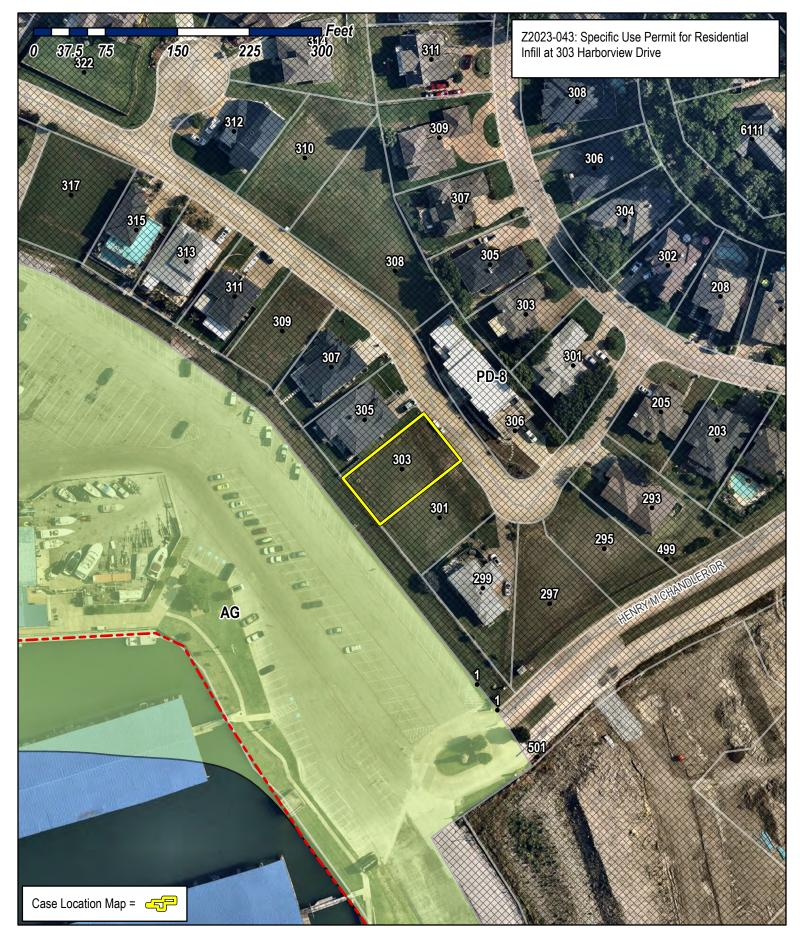
- (1) The applicant shall be responsible for maintaining compliance with the operational conditions contained in the <u>Specific</u> <u>Use Permit (SUP)</u> ordinance and which are detailed as follows:
 - (a) Development of the *Subject Property* shall generally conform to the <u>Residential Plot Plan</u> as depicted in *Exhibit* 'B' of the draft ordinance.
 - (b) The construction of a single-family home on the *Subject Property* shall generally conform to the *Building Elevations* depicted in *Exhibit 'C'* of the draft ordinance; and,
 - (c) Once construction of the single-family home has been completed, inspected, and accepted by the City, the Specific Use Permit (SUP) shall expire, and no further action by the property owner shall be required.

(2) Any construction resulting from the approval of this <u>Specific Use Permit (SUP)</u> shall conform to the requirements set forth by the Unified Development Code (UDC), the International Building Code (IBC), the Rockwall Municipal Code of Ordinances, city adopted engineering and fire codes and with all other applicable regulatory requirements administered and/or enforced by the state and federal government.

PLANNING AND ZONING COMMISSION

On September 12, 2023, the Planning and Zoning Commission approved a motion to recommend approval of the SUP by a vote of 6-0 with Commissioner Womble absent.

	PLANNING & ZONING CASE NO. <u>NOTE:</u> THE APPLICATION IS NOT CONSIDERED ACCEPTED BY THE CITY UNTIL THE PLANNING DIRECTOR AND CITY ENGINEER HAVE SIGNED BELOW. DIRECTOR OF PLANNING: CITY ENGINEER:						
PLEASE CHECK THE	APPROPRIATE BOX BELOW TO INDICATE THE TYPE C	OF DEVELOPME	NT REQU	JEST [SELECT	ONLY ONE BO)X]:	
PLATTING APPLIA MASTER PLAT PRELIMINARY FINAL PLAT (\$300) REPLAT (\$300) AMENDING OR PLAT REINSTA SITE PLAN APPLI SITE PLAN (\$25	CATION FEES: (\$100.00 + \$15.00 ACRE) ¹ PLAT (\$200.00 + \$15.00 ACRE) ¹ 300.00 + \$20.00 ACRE) ¹ 00 + \$20.00 ACRE) ¹ : MINOR PLAT (\$150.00) TEMENT REQUEST (\$100.00)	ZONING ZONING ZONII PD DI OTHER D DI OTHER TREE VARIA NOTES: 1: IN DETER PER ACRE / 2: A \$1,000	APPLICA NG CHAN IFIC USE EVELOPN APPLICA REMOVA NCE RE MINING THE MOUNT. FO	ATION FEES: NGE (\$200.00 + PERMIT (\$200 MENT PLANS (\$ TION FEES: AL (\$75.00) QUEST/SPECIA EFEE, PLEASE USE DR REQUESTS ON LI LL BE ADDED TO TION WITHOUT OR I	\$15.00 ACRE) .00 + \$15.00 A 200.00 + \$15.0 AL EXCEPTION THE EXACT ACRE/ ESS THAN ONE ACR IHE APPLICATION	1 CRE) 1 ⁸ ² 10 ACRE) 1 IS (\$100.00) ² IS (\$100.00) ² RE, ROUND UP TO (FEE FOR ANY RI	ONE (1) ACRE. EQUEST THAT
PROPERTY INFO	ORMATION [PLEASE PRINT]						
ADDRES	⁸ 303 HARBORVIEW DR. ROCKW	ALL. TX 7	5032				
SUBDIVISIO	HARBOR LANDING, PHASE 2			LOT	18	BLOCK	В
GENERAL LOCATIO	N						
ZONING SITE P	LAN AND PLATTING INFORMATION [PLEAS						
CURRENT ZONING		CURREN	TUSE	VACAN	TIOT		
PROPOSED ZONING		PROPOSE					
ACREAG			DOOL	E SINGLE RESIDENTIAL			
SITE PLANS AND REGARD TO ITS	<u>D PLATS</u> : BY CHECKING THIS BOX YOU ACKNOWLEDGE T APPROVAL PROCESS, AND FAILURE TO ADDRESS ANY OF DENIAL OF YOUR CASE.	HAT DUE TO TH		GE OF <u>HB3167</u> 7	THE CITY NO LO	ONGER HAS FL	
	ANT/AGENT INFORMATION [PLEASE PRINT/CH	IECK THE PRIMA	RY CONTA	ACT/ORIGINAL S	IGNATURES AR	E REQUIRED]	
X OWNER	ANGELINA NGUYEN		CANT				
CONTACT PERSON	ANGELINA NGUYEN	CONTACT PER	SON				
ADDRESS	1025 LAKE RIDGE DR	ADDF	RESS				
CITY, STATE & ZIP	RICHARDSON. TX 75081	CITY, STATE	& ZIP				
PHONE	214 263 8091	PH	ONE				
E-MAIL		E-	MAIL				
STATED THE INFORMAT	RSIGNED AUTHORITY, ON THIS DAY PERSONALLY APPEARE ION ON THIS APPLICATION TO BE TRUE AND CERTIFIED THE I AM THE OWNER FOR THE PURPOSE OF THIS APPLICATION; AI , TO COVER THE COST OF THIS APPLICATION, A , 20 & BY SIGNING THIS APPLICATION, I AGRE TO WITHIN THIS APPLICATION TO THE PUBLIC. THE CITY IS FION WITH THIS APPLICATION, IF SUCH REPRODUCTION IS ASSO	E FOLLOWING: LL INFORMATION AS BEEN PAID TO T EE THAT THE CITY ALSO AUTHORIZ	'HE CITY C ' OF ROCH ED AND H	OF ROCKWALL ON KWALL (I.E. "CITY" PERMITTED TO F	E AND CORRECT THIS THE IS AUTHORIZE EPRODUCE_AN R PUBLIC INFOR	; AND THE APPL D AND PERMITT Y COPYRIGHTEL	DAY OF ED TO PROVIDE D INFORMATION
GIVEN UNDER MY HAND	AND SEAL OF OFFICE ON THIS THE SAY OF AVEN OWNER'S SIGNATURE	17+	, 20 <u>25</u> .		Com	m. Expires 10 otary ID 1340	-25-2026
NOTARY PUBLIC IN AND	FOR THE STATE OF TEXAS	-		MY COMI	MISSION EXPIRE	es 10/20	1/26
Di	EVELOPMENT APPLICATION + GTY OF ROCKWALL + 385 50	ootti soune sh	REET + RC	ICXWALL, TX 25	937 = [P] (972)	771-3745 Pag	ge 452 of 510

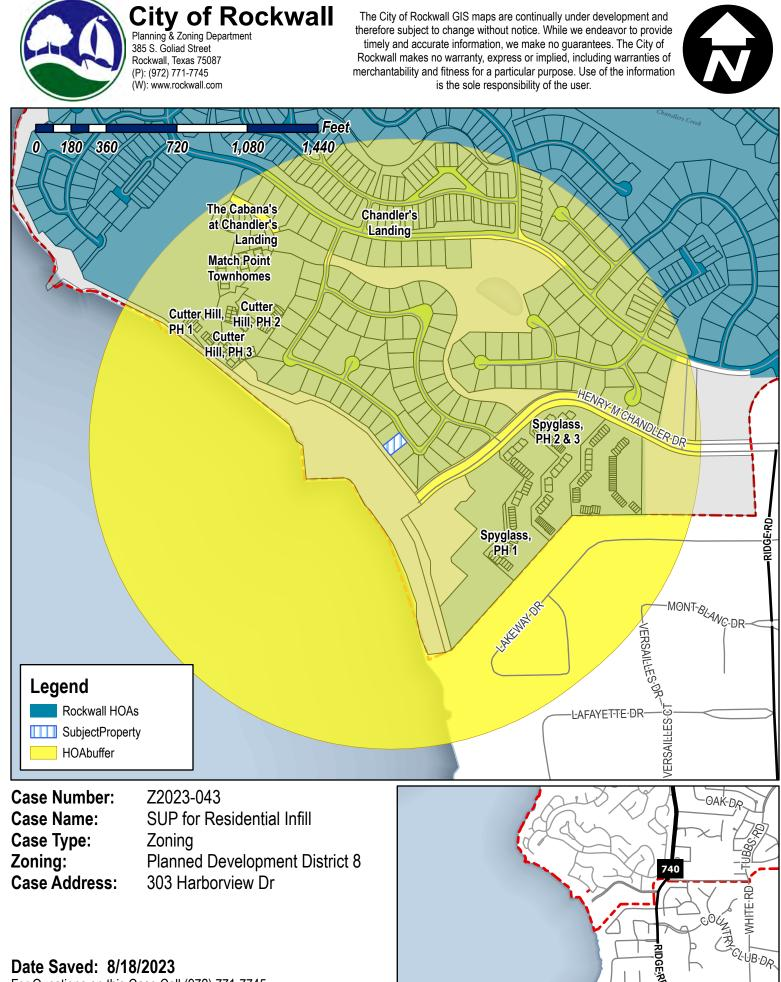




City of Rockwall Planning & Zoning Department 385 S. Goliad Street Rockwall, Texas 75087 (P): (972) 771-7745 (W): www.rockwall.com

The City of Rockwall GIS maps are continually under development and therefore subject to change without notice. While we endeavor to provide timely and accurate information, we make no guarantees. The City of Rockwall makes no warranty, express or implied, including warranties of merchantability and fitness for a particular purpose. Use of the information is the sole responsibility of the user.





For Questions on this Case Call (972) 771-7745

Page 454 of 510

Lee, Henry

From:	Zavala, Melanie
Sent:	Wednesday, August 23, 2023 4:40 PM
Cc:	Miller, Ryan; Ross, Bethany; Lee, Henry; Guevara, Angelica
Subject:	Neighborhood Notification Program [Z2023-043]
Attachments:	Public Notice (P&Z).pdf; HOA Map (08.23.2023).pdf

HOA/Neighborhood Association Representative:

Per your participation in the <u>Neighborhood Notification Program</u>, you are receiving this notice to inform your organization that a zoning case has been filed with the City of Rockwall that is located within 1,500-feet of the boundaries of your neighborhood. As the contact listed for your organization, you are encouraged to share this information with the residents of your subdivision. Please find the attached map detailing the property requesting to be rezoned in relation to your subdivision boundaries. Additionally, below is the summary of the zoning case that will be published in the Rockwall Herald Banner on <u>August 25, 2023</u>. The Planning and Zoning Commission will hold a public hearing on <u>Tuesday, September 12, 2023 at 6:00 PM</u>, and the City Council will hold a public hearing on <u>Monday, September 18, 2023 at 6:00 PM</u>. Both hearings will take place at 6:00 PM at City Hall, 385 S. Goliad, Rockwall, TX 75087.

All interested parties are encouraged to submit public comments via email to <u>Planning@rockwall.com</u> at least 30 minutes in advance of the meeting. Please include your name, address, and the case number your comments are referring to. These comments will be read into the record during each of the public hearings. Additional information on all current development cases can be found on the City's website: <u>https://sites.google.com/site/rockwallplanning/development/development-cases.</u>

Z2023-043: SUP for Residential Infill

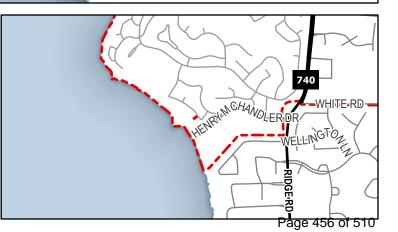
Hold a public hearing to discuss and consider a request by Angelina Nguyen for the approval of a <u>Specific Use Permit</u> (<u>SUP</u>) for Residential Infill In an Established Subdivision on a 0.16-acre parcel of land identified as Lot 18, Block B, Harbor Landing, Phase 2 Addition, City of Rockwall, Rockwall County, Texas, zoned Planned Development District 8 (PD-8), addressed as 303 Harborview Drive, and take any action necessary.

Thank You, **Melanie Zavala** Planning & Zoning Coordinator | Planning Dept. | City of Rockwall 385 S. Goliad Street | Rockwall, TX 75087 <u>http://www.rockwall.com/</u> 972-771-7745 Ext. 6568

City of Rockwall Planning & Zoning Department 385 S. Goliad Street The City of Rockwall GIS maps are continually under development and therefore subject to change without notice. While we endeavor to provide timely and accurate information, we make no guarantees. The City of Rockwall makes no warranty, express or implied, including warranties of Rockwall, Texas 75087 merchantability and fitness for a particular purpose. Use of the information (P): (972) 771-7745 (W): www.rockwall.com is the sole responsibility of the user. Feet 1,000 125 250 500 0 750 HENRYMERAND Legend -LAKEWAY-DR-PONbuffer SubjectProperty Parcels selection

Case Number:Z2023-04Case Name:SUP for ICase Type:ZoningZoning:PlannedCase Address:303 Harb

Z2023-043 SUP for Residential Infill Zoning Planned Development District 8 303 Harborview Dr.



Date Saved: 8/18/2023 For Questions on this Case Call: (972) 771-7746 NGUYEN ANGELINA 1025 LAKE RIDGE DR RICHARDSON, TX 75081

L T L FAMILY HOLDINGS LLC 14918 MYSTIC TERRACE LANE CYPRESS, TX 77429

RAY HUBBARD SMI JV LLC 17330 PRESTON ROAD SUITE 220A DALLAS, TX 75252

PETERSON LELAND D & JANET 203 HARBOR LANDING DR ROCKWALL, TX 75032

D'AMBROSIA DEAN AND MUSTAFA OMAR 206 HARBOR LANDING DR ROCKWALL, TX 75032

> BALLARD AMANDA L & 0 28106 WHISPERING MAPLE WAY SPRING, TX 77386

> > RESIDENT 297 HABORVIEW DR ROCKWALL, TX 75032

RESIDENT 301 HARBORVIEW DR ROCKWALL, TX 75032

RESIDENT 303 HARBORVIEW DR ROCKWALL, TX 75032

CONFIDENTIAL 305 HARBORVIEW DR ROCKWALL, TX 75032 SRP SUB, LLC 1131 W WARNER RD STE 102 SCOTTSDALE, AZ 85284

RESIDENT 155 HENRY M CHANDLER DR ROCKWALL, TX 75032

MCKNIGHT MARY D 201 HARBOR LANDING DR ROCKWALL, TX 75032

BERNAL LIBIA AMAYA AND 0 204 HARBOR LANDING ROCKWALL, TX 75032

MCNAMES JOSEPH AND KIRSTEN 208 HARBOR LANDING DRIVE ROCKWALL, TX 75032

AMERSON GARY W AND DEBRA J 293 HARBORVIEW DR ROCKWALL, TX 75032

O'DELL CLAUDETTE & KENNETH 299 HARBORVIEW DRIVE ROCKWALL, TX 75032

GENTLE BILL 302 HARBOR LANDING DR ROCKWALL, TX 75032

CRIDER MICHAEL & LINDA C 304 HARBOR LANDING DR ROCKWALL, TX 75032

CLEATON JERRY LEE 306 HARBOR LANDING DRIVE ROCKWALL, TX 75032 WEBSTER PROPERTIES LTD 115 DEFENDER C ROCKWALL, TX 75032

RESIDENT 158 HENRY M CHANDLER DR ROCKWALL, TX 75032

WILSON SEAN 202 HARBOR LANDING DR ROCKWALL, TX 75032

RESIDENT 205 HARBOR LANDING DR ROCKWALL, TX 75032

KIM SEOK H 2516 WOODHAVEN DR FLOWER MOUND, TX 75028

> RESIDENT 295 HARBORVIEW DR ROCKWALL, TX 75032

MILLER RICHARD & SHELLAYNE 301 HARBOR LANDING DRIVE ROCKWALL, TX 75032

MUSSER CRAIG AND SHEILA 303 HARBOR LANDING DR ROCKWALL, TX 75032

POTISKA ANDREA 305 HARBOR LANDING DR ROCKWALL, TX 75032

CAMACHO MARC AND JARITA 306 HARBORVIEW DR ROCKWALL, TX 75032

Page 457 of 510

CARRINGTON BRADLEY T AND KARI 307 HARBOR LANDING DR ROCKWALL, TX 75032

> RESIDENT 308 HARBORVIEW DR ROCKWALL, TX 75032

LEWIS DENNIS & CLARISSA 310 HARBOR LANDING DR ROCKWALL, TX 75032

TAYLOR ANTHONY 311 HARBOR LANDING ROCKWALL, TX 75032

BARHAM ARTHUR LLOYD JR AND ANITA L 312 PORTVIEW PL ROCKWALL, TX 75032

> PENCE DENNIS AND DIANNA 314 PORTVIEW PL ROCKWALL, TX 75032

> > ARCE JAIME G 315 VICTORY LN ROCKWALL, TX 75032

QUILLEN BOBBY RAY JR 317 HARBOR LANDING DR ROCKWALL, TX 75032 CROMEENS SHAN 307 HARORVIEW DR ROCKWALL, TX 75032

GRIFFIN DAVID L ET UX 309 HARBOR LANDING DR ROCKWALL, TX 75032

FENIANOS JOHN 310 HARBORVIEW DR ROCKWALL, TX 75032

RECINOS ARNOLDO AND RUTH LIMA 311 HARBORVIEW DR ROCKWALL, TX 75032

> TCHAKAROV SVETLIN G AND 0 313 HARBOR LANDING DRIVE ROCKWALL, TX 75032

THOMPSON JIM B AND LEIGH A 315 HARBOR LANDING DRIVE ROCKWALL, TX 75032

COFFEY JAMES & DEBORAH 316 PORTVIEW PL ROCKWALL, TX 75032

RESIDENT 317 HARBORVIEW DR ROCKWALL, TX 75032 DE LA GARZA DOLLY ANNE 308 HARBOR LANDING DR ROCKWALL, TX 75032

RENTFROW CHRISTOPHER 309 HARBORVIEW DR ROCKWALL, TX 75032

FENIANOS JOHN 310 HARBORVIEW DR ROCKWALL, TX 75032

RESIDENT 312 HARBOR LANDING DR ROCKWALL, TX 75032

MASSEY MICHAEL J AND CHERYL R 313 HARBORVIEW DR HEATH, TX 75032

> ROSS THOMAS AND VICKIE 315 HARBORVIEW DR ROCKWALL, TX 75032

COFFEY JAMES & DEBORAH 316 PORTVIEW PL ROCKWALL, TX 75032

Page 458 of 510

Property Owner and/or Resident of the City of Rockwall:

You are hereby notified that the City of Rockwall Planning and Zoning Commission and City Council will consider the following application:

Z2023-043: SUP for Residential Infill

Hold a public hearing to discuss and consider a request by Angelina Nguyen for the approval of a <u>Specific Use Permit (SUP)</u> for Residential Infill In an Established Subdivision on a 0.16-acre parcel of land identified as Lot 18, Block B, Harbor Landing, Phase 2 Addition, City of Rockwall, Rockwall County, Texas, zoned Planned Development District 8 (PD-8), addressed as 303 Harborview Drive, and take any action necessary.

For the purpose of considering the effects of such a request, the Planning and Zoning Commission will hold a public hearing on <u>Tuesday</u>, <u>September 12</u>, <u>2023 at</u> <u>6:00 PM</u>, and the City Council will hold a public hearing on <u>Monday</u>, <u>September 18</u>, <u>2023 at 6:00 PM</u>. These hearings will be held in the City Council Chambers at City Hall, 385 S. Goliad Street.

As an interested property owner, you are invited to attend these meetings. If you prefer to express your thoughts in writing please return the form to:

Henry Lee Rockwall Planning and Zoning Dept. 385 S. Goliad Street Rockwall, TX 75087

You may also email your comments to the Planning Department at planning@rockwall.com. If you choose to email the Planning Department please include your name and address for identification purposes.

Your comments must be received by Monday, September 18, 2023 at 4:00 PM to ensure they are included in the information provided to the City Council.

Sincerely,

Ryan Miller, AICP Director of Planning & Zoning



MORE INFORMATION ON THIS CASE CAN BE FOUND AT: https://sites.google.com/site/rockwallplanning/development/development-cases

- - PLEASE RETURN THE BELOW FORM -

Case No. Z2023-043: SUP for Residential Infill

Please place a check mark on the appropriate line below:

I am in favor of the request for the reasons listed below.

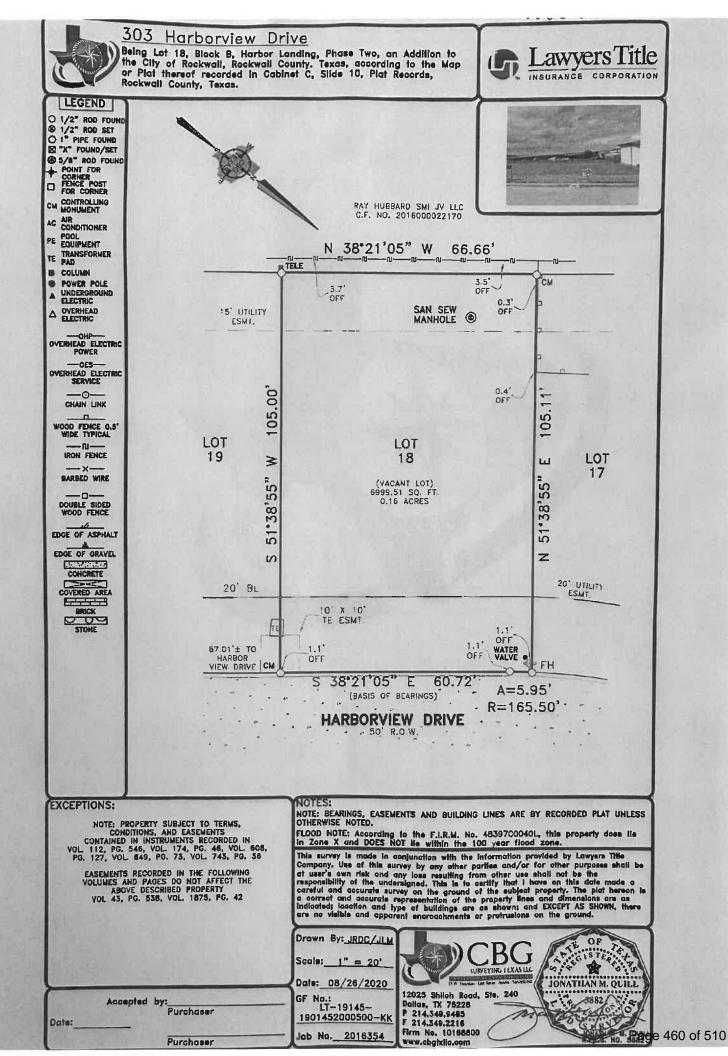
I am opposed to the request for the reasons listed below.

Name:

Address:

Tex. Loc. Gov. Code, Sec. 211.006 (d) If a proposed change to a regulation or boundary is protested in accordance with this subsection, the proposed change must receive, in order to take effect, the affirmative vote of at least three-fourths of all members of the governing body. The protest must be written and signed by the owners of at least 20 percent of either: (1) the area of the lots or land covered by the proposed change; or (2) the area of the lots or land immediately adjoining the area covered by the proposed change; or (2) the area of the lots or land immediately adjoining the area covered by the proposed change and extending 200 feet from that area.

PLEASE SEE LOCATION MAP OF SUBJECT PROPERTY ON THE BACK OF THIS NOTICE



20' UTILITY ESMT _ _ _ _ _

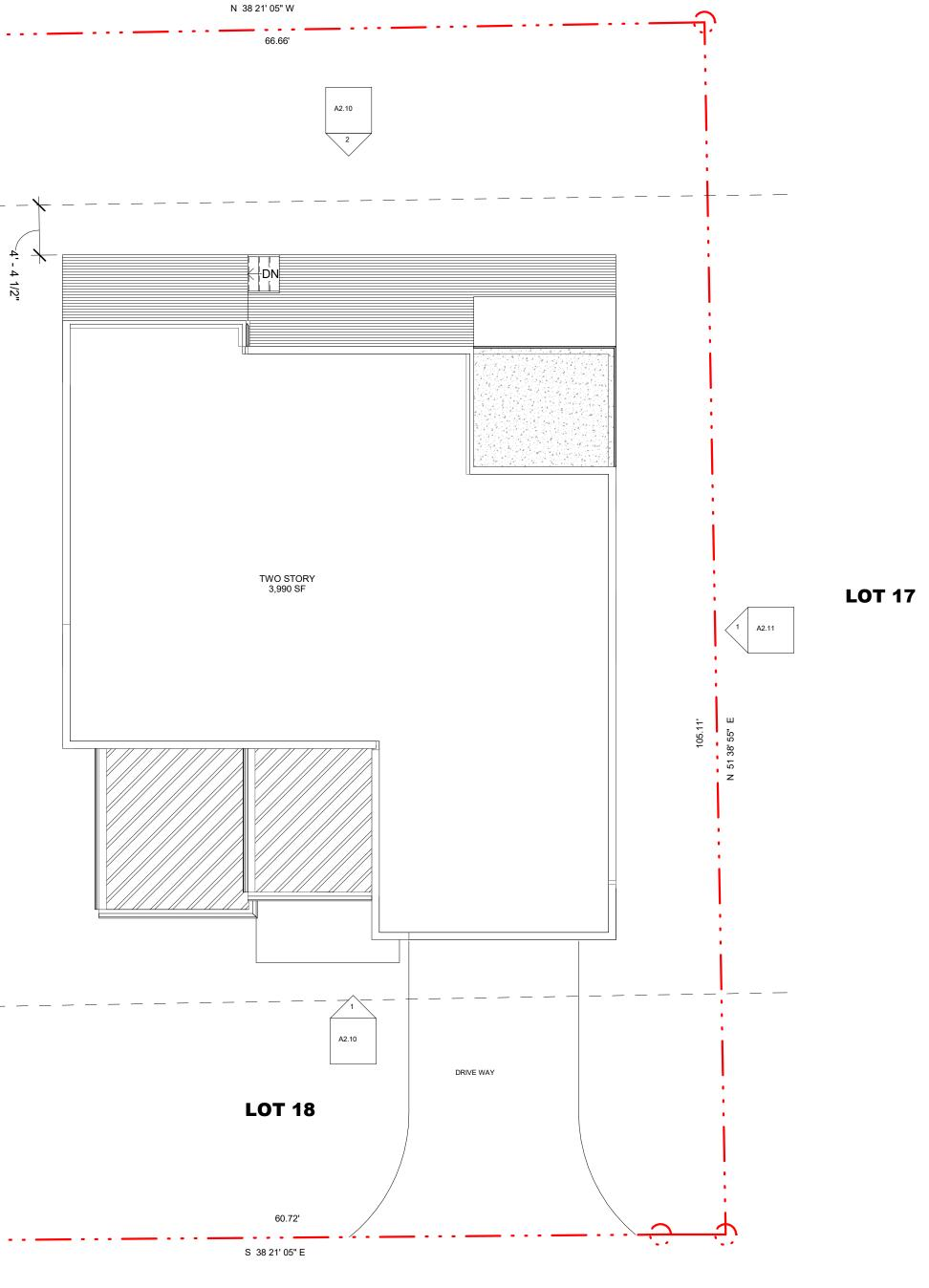
LOT 19

15' UTILITY ESMT

_ _ _ _ _ _ A2.11 2

SITE PLAN 1/8" = 1'-0"

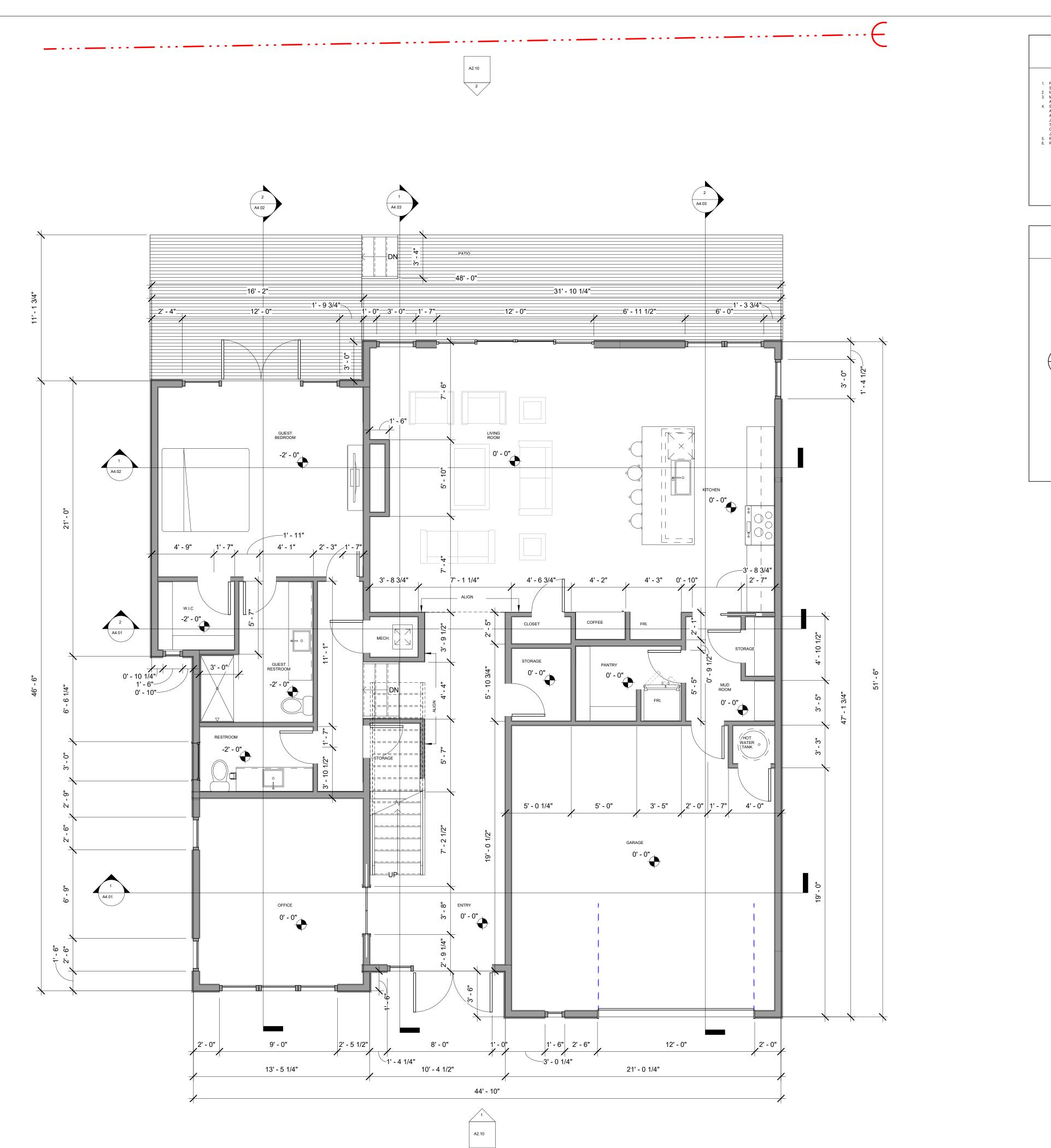


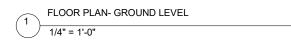


NORTH

				ERIOR
	ENCE	KWALL.		
	NGUYEN'S LAKE RESIDENCE	N DRIVE. ROC AS 75032		
	NGUYEN	303 HARBORVIEW DRIVE. ROCKWALL. TEXAS 75032		
Issue		OC Issue Nam	le	Date
Sheet Nam	。 FE PLAN			
Original Iss Sheet Num				
A	1.00			
Project # Proj	ect Number		Drawing Date 08/04/21	







						G			-08	
		GE	NERAL BLDG NOTES							
		PROVIDE A BROOM FINISH AT ALL	SLOPED CONCRETE SURFACES. ALL FLAT CORRIDOR SURFACES TO BE T	IROWELED						ERIER
		NOTES, DIMENSIONS, AND TAGS A METER, RISER, ARE LOCATED ON ACTUAL METER AND EQUIPMENT	N THE BUILDING PLANS FOR REFERENCE ONLY. REFER TO MEP PLANS FOR SIZE AND LOCATION.	R THE						
		AREA TO 2,500 SQUARE FEET MAX JOINTS WHERE THERE IS A CHAN THE CEILING AND WALL PER THE CONTROL JOINTS ARE TO ALIGN A	XIMUM AREA WITH A MAXIMUM OF 50'-0" IN EITHER DIRECTION. INSTALL CO IGE IN DIRECTION IN CEILING FRAMING OR FURRING. OR SPACE CONTROL .	INTROL JOINTS AT						
		REFER TO SHEET A4.XX FOR ROC	OF NOTES AND LEGENDS. IN SHEET A4.XX FOR LOWER ROOF SYMBOLS.							
		BLDG FLO	OR PLAN - SYMBOL LEGEND							
			EXTERIOR ELEVATION TAG							
		1/A101								
		1 AX.XX	WALL SECTION TAG		ASSUMED PROPERTY LINE					
	1) BETWORE: Image: Control of the sector of the secto									
		P 01 .0	PARTITION WALL TAG	M	METER					
		X	DOOR TAG SYMBOL	0.0.	FINISH FLOOR ELEVATION			Ļ		
		X	WINDOW TAG SYMBOL	Ŧ			ENCE	<wr></wr>		
							ESIDI	ROCI		
							KE R	RIVE. 5032		
							S LA	W DF (AS 7		
							IΥΕΝ	RVIE TEX		
ISSUE FOR PERMIT							NGU	RBO		
ISSUE FOR PERMIT								03 H <i>∕</i>		
								30		
							1			
Sheet Name FLOOR PLAN Original Issue Sheet Number	Sheet Name FLOOR PLAN Original Issue					Issue		Issue Nan	10	Date
Sheet Name FLOOR PLAN Original Issue Sheet Number	Sheet Name FLOOR PLAN Original Issue									
Sheet Name FLOOR PLAN Original Issue Sheet Number	Sheet Name FLOOR PLAN Original Issue									
Sheet Name FLOOR PLAN Original Issue Sheet Number	Sheet Name FLOOR PLAN Original Issue									
Sheet Name FLOOR PLAN Original Issue Sheet Number	Sheet Name FLOOR PLAN Original Issue									
Sheet Name FLOOR PLAN Original Issue Sheet Number	Sheet Name FLOOR PLAN Original Issue									
Sheet Name FLOOR PLAN Original Issue Sheet Number	Sheet Name FLOOR PLAN Original Issue									
Sheet Name FLOOR PLAN Original Issue Sheet Number	Sheet Name FLOOR PLAN Original Issue									
Sheet Name FLOOR PLAN Original Issue Sheet Number	Sheet Name FLOOR PLAN Original Issue									
Sheet Name FLOOR PLAN Original Issue Sheet Number	Sheet Name FLOOR PLAN Original Issue									
Sheet Name FLOOR PLAN Original Issue Sheet Number	Sheet Name FLOOR PLAN Original Issue									
Sheet Name FLOOR PLAN Original Issue Sheet Number	Sheet Name FLOOR PLAN Original Issue									
Sheet Name FLOOR PLAN Original Issue Sheet Number	Sheet Name FLOOR PLAN Original Issue									
Sheet Name FLOOR PLAN Original Issue Sheet Number	Sheet Name FLOOR PLAN Original Issue									
Sheet Name FLOOR PLAN Original Issue Sheet Number	Sheet Name FLOOR PLAN Original Issue									
FLOOR PLAN Original Issue Sheet Number	FLOOR PLAN Original Issue						ISS	UE FOR PERI	VIII	
Original Issue Sheet Number	Original Issue									
Sheet Number						FL	.UOR	YLAN		
Sheet Number										
A1.01										
	A1.01					A	.1.(01		
Project # Drawing Date	Project # Drawing Date					Project #				
Project Number 08/04/21						Proj	ject Nun	nber	08/04/21	Page 462 of t




2 BACK ELEVATION 1/4" = 1'-0"



1 FRONT ELEVATION 1/4" = 1'-0"

8/18/2023 10:09:02 AM ^{A2.10} EXTERIOR ELEVAT







E 1/2" MINIMUM OF SLOPE AW ALL EXTERIOR WALL LIGHT FI T MORE THAN 4" FROM FACE TO CIVIL AND STRUCTURAL DF (G. WATERPROOF MEMBRANE ED AROUND ALL WINDOWS, D LS, MATERAL TRANSITIONS, E A WATER TIGHT BUILDING(S IOS, PORCHES, BALCONIES, A S AND AWAY FROM EXTERIOI S AND AWAY FROM EXTERIOI S AND AWAY FROM THE BUILDIN CIPE AWAY FROM THE BUILDIN ELEVATIONS ARE APPROXIMA ERIOR COLORS, FINISHES, AN L MECHANICAL VENTS BOTH	AWINGS FOR F.F.E. AND SLAB BREAKS (S), PROPER CAULKS AND SEALANTS (BACKER ROD: OORS, ROOF OPENINGS, HORIZONTAL AND VERTIG TRIMS, BALCONIES AND OTHER WEATHER EXPOSE), ROOF AND EXTERIOR ENVELOPE THAT SHEDS W, NO SIDEVALKS TO BE SLOPED 1/8" PER 1-0" MINIM	6'-8" A.F.F. WHERE THEY S AS REQUIRED) SHALL BE SAL JOINTS OF DISSIMILAR 2D AREAS. ATER PROPERLY. UM IN DIRECTION INDICATED .OW THE FINISHED FLOOR AND R FINE GRADING. INSIDE CORNER, U.N.O.				DAD. DALLAS. TX 75248	NTERIOR
C	OLOR LEGEND						
OSED ALUMINUM NICHIHA CO ATION SERIES CORNERS TO B SAMORE TAN, SW7076 CYBER (8 EXPANSION JOINT COVER Y RAILS, DOORS, GUTTERS, A RD COLORS BY ARCHITECT D CTOR TO SUBMIT MANUFACT / FRAMES, AND ALUMINUM CA STUCCO NICHIHA PANEL METAL COPPING	S TO BE SW 7098 PACER WHITE. WINDOW FRAMES. RNERS, EDGING, AND CONNECTIONS TO BE DARK / SE PATTERN OF SW 2806 ROOKWOOD BROWN, SW 3 SPACE, AND SW0606 BLACK BEAN. ARCHITECT TO STO MATCH ADJACENT WALL COLOR. ND DOWNSPOUTS TO BE BROWN IN COLOR SELEC UNING THE SUBMITTAL PROCESS. URER COLOR OPTIONS FOR COILING GARAGE DOC NOPIES. C1 H1 R1 C0 C1 H1 R1 C0 C1 H1 R1 C0 C1 H1 R1 C0 C1 H1 R1 C1 C1 H1 R1 C1 C1 H1 R1 C1 C1 H1 R1 C1 C1 H1 R1 C1 C1 H1 R1 C1 C1 H1 R1 C1 C1 H1 R1 C1 C1 H1 R1 C1 C1 H1 R1 C1 C1 C1 C1 C1 C1 C1 C1 C1 C	ANTIQUE BRONZE. 1848 ROYCROFT PEWTER, SW DISTRIBUTE COLOR KEY. TED FROM MANUFACTURER IR, NICHIHA METAL TRIM, CANOPY GLASS HANDRAIL STANDING SEAM ROOFING	TOP OF PLATE TOP OF DECK TOP OF HEEL TOP OF SLAB FINISH FLOOR		NGUYEN'S LAKE RESIDENCE	303 HARBORVIEW DRIVE. ROCKWALL. TEXAS 75032	
5	SLOPE TAGS			Issue		Issue Name	Date

Sheet Name	
EXTERIOR ELEVATIONS	

Drawing Date

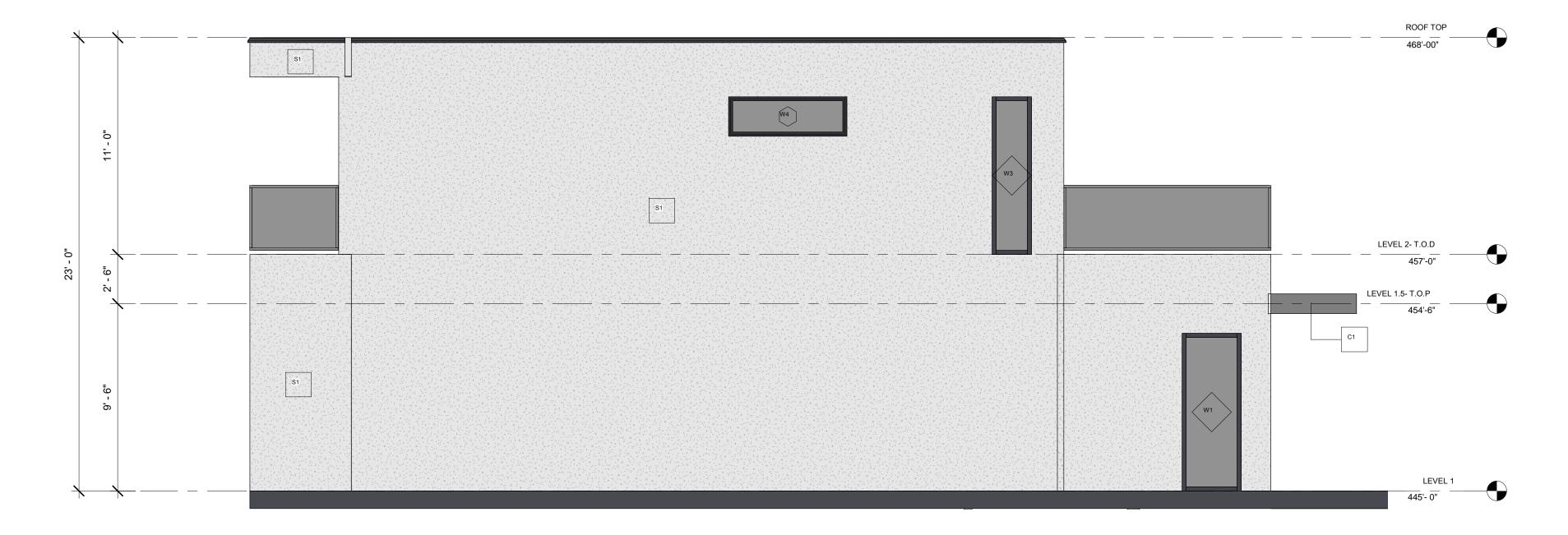
Original Issue Sheet Number



Project # Project Number



2 LEFT ELEVATION 1/4" = 1'-0"



 RIGHT ELEVATION

 1/4" = 1'-0"

18/2023 10:09:03 AM ^{A2.11} EXTERIOR ELEVATIC

8

 PROVIDE 1/2" MINIMUM OF SLOPE AWAY FROM WALL ON TOP SURFACE OF WALL MOUNT ALL EXTERIOR WALL LIGHT FIXTURES WHERE BOTTOM OF LIGHT FIXTUR PROJECT MORE THAN 4" FROM FACE OF WALL REFER TO CIVIL AND STRUCTURAL DRAWINGS FOR F.F. AND SLAB BREAKS FLASHING, WATERPROOF MEMBRANES, PROPER CAULKS AND SEALANTS (BACK INSTALLED AROUND ALL WINDOWS, DOORS, ROOF OPENINGS, HORIZONTAL AND MATERIALS, MATERIAL TRANSITIONS, TRIMS, BALCONIES AND OTHER WELOPE THAT SI PROVIDE A WATER TIGHT BUILDING (S), ROOF AND EXTERIOR ENVELOPE THAT SI ALL PATIOS, PORCHES, BALCONIES, AND DEWALKS TO BE SLOPED 1/8" PER 1'C ON PLANS AND AWAY FROM EXTERIOR WALLS OF THE BUILDING STO EB INCHES MININ IS TO SLOPE AWAY FROM THE BUILDING SY, MIN FOR 10" PER IBC 1804.3. GRADE ELEVATIONS ARE APPROXIMATE. REFER TO CIVIL & HARDSCAPE DRAWIN IS TO SLOPE AWAY FROM THE BUILDING SY, MIN FOR 10" PER IBC 1804.3. GRADE ELEVATIONS ARE APPROXIMATE. REFER TO CIVIL & HARDSCAPE DRAWIN 10 ALL BEXTERIOR COLORS, FINISHES, AND DECORATIVE TRIM BANDS TO TERMINAT 10 ALL MECHANICAL VENTS BOTH HORIZONTALLY AND VERTICALLY. PITCHED ROOFS, CRICKETS, DORMERS, ETC. TO HAVE A MINIMUM ROOF PITCH OR ROOF PITCHES. 	EIS AT 6'-8" A.F.F. WHERE THEY R RODS AS REQUIRED) SHALL BE VERTICAL JOINTS OF DISSIMILAR EXPOSED AREAS. EDS WATER PROPERLY. 'MINIMUM IN DIRECTION INDICATED UM BELOW THE FINISHED FLOOR AND GS FOR FINE GRADING. : AT AN INSIDE CORNER, U.N.O.				
 ALL BUILDING TRIM, FASCIA, HEADERS, SILLS, TRELLIS, CORNICES, PARAPETS, B OVERHANGS, AND STAIR WING WALLS TO BE SW 7039 PACER WHITE. WINDOW F MATCH. ALL EXPOSED ALLWINUM NICHIHA CORNERS, EDGING, AND CONNECTIONS TO BE ILLUMINATION SERIES CORNERS TO BE PATTERN OF SW 2806 ROOKWOOD BROV 2855 SYCAMORE TAN, SW7076 CYBER SPACE, AND SW6006 BLACK BEAN. ARCHIT FLASHING & EXPANSION JOINT COVERS TO MATCH ADJACENT WALL COLOR. BALCOMY RAILS, DOORS, GUTTERS, AND DOWNSPOUTS TO BE BROWN IN COLOF STANDARD COLORS BY ARCHITECT DURING THE SUBMITTAL PROCESS. CONTRACTOR TO SUBMIT MANUFACTURER COLOR OPTIONS FOR COILING GARA WINDOW FRAMES, AND ALUMINUM CANOPIES. 	RAMES AND ALUMINUM CANOPIES TO DARK ANTIQUE BRONZE. N, SW 2848 ROYCROFT PEWTER, SW ECT TO DISTRIBUTE COLOR KEY. SELECTED FROM MANUFACTURER				
S1 STUCCO C1 N1 NICHIHA PANEL H1 M1 METAL COPPING R1 ELEVATION - SYMBOL LEG Image:	CANOPY GLASS HANDRAIL STANDING SEAM ROOFING	TOP OF PLATE TOP OF DECK TOP OF HEEL TOP OF SLAB FINISH FLOOR	NGUYEN'S LAKE RESIDENCE	303 HARBORVIEW DRIVE. ROCKWALL. TEXAS 75032	
			SSUE	Issue Name	Date

Sheet Name	
EXTERIOR ELEVATIONS	

Drawing Date 04/24/22

Original Issue Sheet Number

A2.11

Project # Project Number



HOUSING ANALYSIS FOR CASE NO. Z2023-033

PLANNING AND ZONING DEPARTMENT 385 S. GOLIAD STREET • ROCKWALL, TX 75087 PHONE: (972) 771-7745 • EMAIL: <u>PLANNING@ROCKWALL.COM</u>

ADJACENT HOUSING ATTRIBUTES

ADDRESS	HOUSING TYPE	YEAR BUILT	HOUSE SF	ACCESSORY BUILDING	EXTERIOR MATERIALS
293 Harborview Drive	Single-Family Home	2016	2,330	N/A	Stone
299 Harborview Drive	Single-Family Home	2013	2,751	N/A	Brick
303 Harborview Drive	Subject Property	N/A	N/A	N/A	N/A
305 Harborview Drive	Single-Family Home	N/A	3,279	N/A	Stone
306 Harborview Drive	Single-Family Home	2018	4,982	N/A	Stucco
307 Harborview Drive	Single-Family Home	2020	2,920	N/A	Brick
310 Harborview Drive	Single-Family Home	Permitted	4,896	N/A	Stucco
311 Harborview Drive	Single-Family Home	2016	3,054	N/A	Stucco
313 Harborview Drive	Single-Family Home	2012	2,828	N/A	Stucco
315 Harborview Drive	Single-Family Home	2015	2,698	N/A	Stucco
	AVERAGES:	2016	3,304	N/A	



HOUSING ANALYSIS FOR CASE NO. Z2023-033

PLANNING AND ZONING DEPARTMENT 385 S. GOLIAD STREET • ROCKWALL, TX 75087 PHONE: (972) 771-7745 • EMAIL: <u>PLANNING@ROCKWALL.COM</u>



293 Harborview Drive



299 Harborview Drive



HOUSING ANALYSIS FOR CASE NO. Z2023-033

PLANNING AND ZONING DEPARTMENT 385 S. GOLIAD STREET • ROCKWALL, TX 75087 PHONE: (972) 771-7745 • EMAIL: <u>PLANNING@ROCKWALL.COM</u>



305 Harborview Drive



306 Harborview Drive



HOUSING ANALYSIS FOR CASE NO. Z2023-033

PLANNING AND ZONING DEPARTMENT 385 S. GOLIAD STREET • ROCKWALL, TX 75087 PHONE: (972) 771-7745 • EMAIL: <u>PLANNING@ROCKWALL.COM</u>



307 Harborview Drive



310 Harborview Drive



HOUSING ANALYSIS FOR CASE NO. Z2023-033

PLANNING AND ZONING DEPARTMENT 385 S. GOLIAD STREET • ROCKWALL, TX 75087 PHONE: (972) 771-7745 • EMAIL: <u>PLANNING@ROCKWALL.COM</u>



311 Harborview Drive



313 Harborview Drive



HOUSING ANALYSIS FOR CASE NO. Z2023-033

PLANNING AND ZONING DEPARTMENT 385 S. GOLIAD STREET • ROCKWALL, TX 75087 PHONE: (972) 771-7745 • EMAIL: <u>PLANNING@ROCKWALL.COM</u>



315 Harborview Drive

ORDINANCE NO. 23-XX

SPECIFIC USE PERMIT NO. S-2XX

AN ORDINANCE OF THE CITY COUNCIL OF THE CITY OF ROCKWALL, TEXAS, AMENDING PLANNED DEVELOPMENT DISTRICT 8 (PD-8) [ORDINANCE NO. 23-40] AND THE UNIFIED DEVELOPMENT CODE (UDC) [ORDINANCE NO. 20-02] OF THE CITY OF ROCKWALL, ROCKWALL COUNTY, TEXAS, AS PREVIOUSLY AMENDED, SO AS TO GRANT A SPECIFIC USE PERMIT (SUP) FOR RESIDENTIAL INFILL IN AN ESTABLISHED SUBDIVISION TO ALLOW THE CONSTRUCTION OF A SINGLE-FAMILY HOME ON A 0.1519-ACRE PARCEL OF LAND, IDENTIFIED AS LOT 18, BLOCK B, OF THE HARBOR LANDING PHASE 2 ADDITION, CITY OF ROCKWALL, ROCKWALL COUNTY, TEXAS; AND MORE SPECIFICALLY DESCRIBED AND DEPICTED IN EXHIBIT 'A' OF THIS ORDINANCE: PROVIDING FOR SPECIAL CONDITIONS: PROVIDING FOR A PENALTY OF FINE NOT TO EXCEED THE SUM OF TWO THOUSAND DOLLARS (\$2,000.00) FOR EACH OFFENSE: PROVIDING FOR A SEVERABILITY CLAUSE: PROVIDING FOR A REPEALER CLAUSE; PROVIDING FOR AN EFFECTIVE DATE.

WHEREAS, the City has received a request by Angelina Nguyen for the approval of a <u>Specific</u> <u>Use Permit (SUP)</u> for Residential Infill in an Established Subdivision for the purpose of constructing a single-family home on a 0.1519-acre parcel of land identified as Lot 18, Block B, of the Harbor Landing Phase 2 Addition, City of Rockwall, Rockwall County, Texas, zoned Planned Development District 8 (PD-8) [Ordinance No. 23-40] for Single-Family 7 (SF-7) District land uses, addressed as 303 Harborview Drive, and being more specifically described and depicted in Exhibit 'A' of this ordinance, which herein after shall be referred to as the Subject Property and incorporated by reference herein; and

WHEREAS, the Planning and Zoning Commission of the City of Rockwall and the governing body of the City of Rockwall, in compliance with the laws of the State of Texas and the ordinances of the City of Rockwall, have given the requisite notices by publication and otherwise, and have held public hearings and afforded a full and fair hearing to all property owners generally, and to all persons interested in and situated in the affected area and in the vicinity thereof, the governing body in the exercise of its legislative discretion has concluded that Planned Development District 8 (PD-8) [*Ordinance No. 23-40*] and the Unified Development Code (UDC) [*Ordinance No. 20-02*] of the City of Rockwall should be amended as follows:

NOW, THEREFORE, BE IT ORDAINED by the City Council of the City of Rockwall, Texas;

SECTION 1. That Planned Development District 8 (PD-8) [*Ordinance No. 23-40*] and the Unified Development Code (UDC) [*Ordinance No. 20-02*] of the City of Rockwall, as heretofore amended, be and the same is hereby amended so as to grant a Specific Use Permit (SUP) for *Residential Infill in an Established Subdivision* to allow for the construction of a single-family home in an established subdivision in accordance with Article 04, *Permissible Uses*, of the Unified Development Code (UDC) [*Ordinance No. 20-02*] on the *Subject Property*; and,

City of Rockwall, Texas

SECTION 2. That the Specific Use Permit (SUP) shall be subject to the requirements set forth in Planned Development District 8 (PD-8) [*Ordinance No. 23-40*] and Subsection 03.01, *General Residential District Standards*, of Article 05, *District Development Standards*, of the Unified Development Code (UDC) [*Ordinance No. 20-02*] -- as heretofore amended and may be amended in the future -- and with the following conditions:

2.1 OPERATIONAL CONDITIONS

The following conditions pertain to the construction of a single-family home on the *Subject Property* and conformance to these operational conditions are required:

- 1) The development of the *Subject Property* shall generally conform to the <u>Residential Plot Plan</u> as depicted in *Exhibit 'A'* of this ordinance.
- 2) The construction of a single-family home on the *Subject Property* shall generally conform to the *Building Elevations* depicted in *Exhibit 'B'* of this ordinance.
- 3) Once construction of the single-family home has been completed, inspected, and accepted by the City of Rockwall, this Specific Use Permit (SUP) shall expire, and no further action by the property owner shall be required.

2.2 COMPLIANCE

Approval of this ordinance in accordance with Subsection 02.02, *Specific Use Permits (SUP)* of Article 11, *Development Applications and Review Procedures*, of the Unified Development Code (UDC) will require the *Subject Property* to comply with the following:

 Upon obtaining a *Building Permit*, should the contractor operating under the guidelines of this ordinance fail to meet the minimum operational requirements set forth herein and outlined in the Unified Development Code (UDC), the City may (*after proper notice*) initiate proceedings to revoke the Specific Use Permit (SUP) in accordance with Subsection 02.02(F), *Revocation*, of Article 11, *Development Applications and Revision Procedures*, of the Unified Development Code (UDC) [Ordinance No. 20-02].

SECTION 3. That the official zoning map of the City be corrected to reflect the changes in zoning described herein.

SECTION 4. That all ordinances of the City of Rockwall in conflict with the provisions of this ordinance be, and the same are hereby repealed to the extent of that conflict.

SECTION 5. Any person, firm, or corporation violating any of the provisions of this ordinance shall be deemed guilty of a misdemeanor and upon conviction shall be punished by a penalty of fine not to exceed the sum of *TWO THOUSAND DOLLARS (\$2,000.00)* for each offence and each and every day such offense shall continue shall be deemed to constitute a separate offense.

SECTION 6. If any section or provision of this ordinance or the application of that section or provision to any person, firm, corporation, situation or circumstance is for any reason judged invalid, the adjudication shall not affect any other section or provision of this ordinance or the application of any other section or provision to any other person, firm, corporation, situation or circumstance, and the City Council declares that it would have adopted the valid portions and applications of the ordinance without the invalid parts and to this end the provisions of this ordinance shall remain in full

force and effect.

SECTION 7. That this ordinance shall take effect immediately from and after its passage.

PASSED AND APPROVED BY THE CITY COUNCIL OF THE CITY OF ROCKWALL, TEXAS, THIS THE 2ND DAY OF OCTOBER, 2023.

Trace Johannesen, Mayor

ATTEST:

Kristy Teague, City Secretary

APPROVED AS TO FORM:

Frank J. Garza, City Attorney

 1st Reading:
 September 18, 2023

 2nd Reading:
 October 2, 2023

Z2023-043: SUP for 303 Harborview Drive Ordinance No. 23-XX; SUP # S-2XX

Page | 3

City of Rockwall, Texas

Exhibit 'A': Location Map and Residential Plot Plan

Address: 303 Harborview Drive

Feet Z2023-043: Specific Use Permit for Residential Infill at 303 Harborview Drive 37.5 75 322 0 150 225 nn 308 310 306 317 308 31 303 309 307 PD-8 203 303 301 295 499 297 AG Case Location Map =

Legal Description: Lot 18, Block B, Harbor Landing Phase 2 Addition

Z2023-043: SUP for 303 Harborview Drive Ordinance No. 23-<mark>XX</mark>; SUP # S-2<mark>XX</mark>

Page | 4

City of Rockwall, Texas

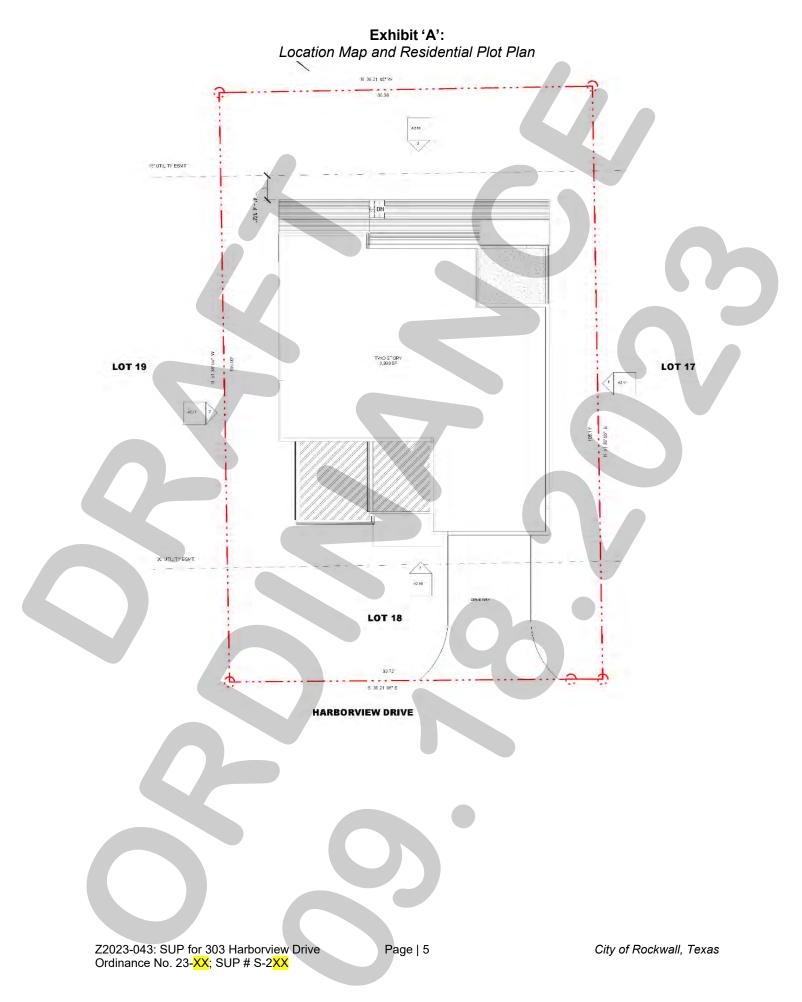
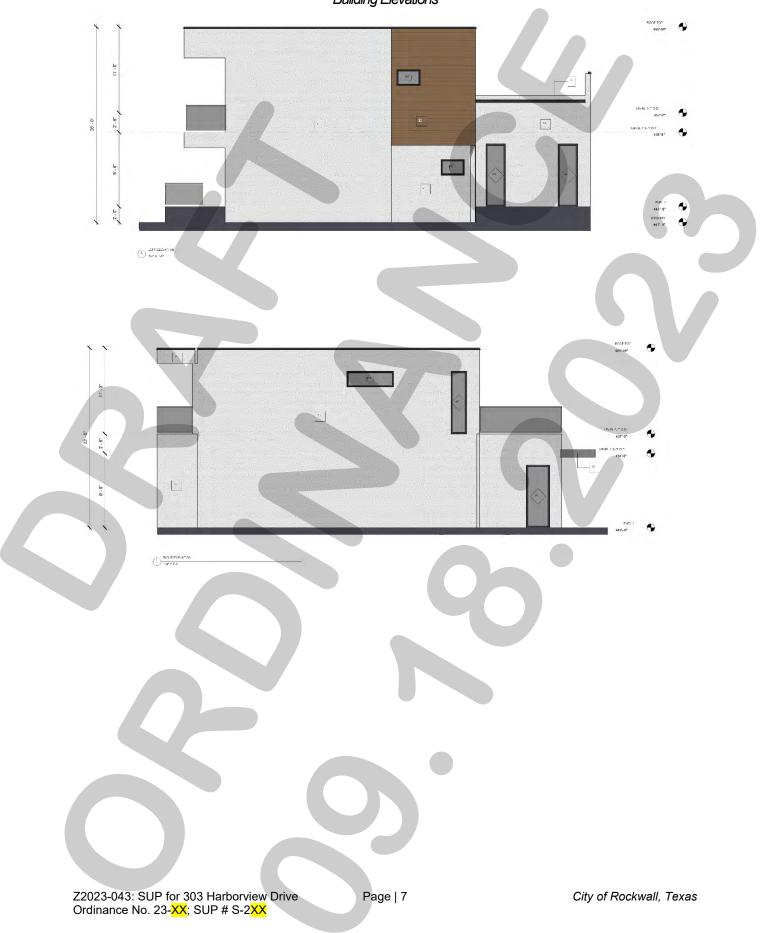


Exhibit 'B': Building Elevations



Exhibit 'B': Building Elevations





MEMORANDUM

- TO: Mayor and City Council Members
- FROM: Mary Smith, City Manager
- DATE: September 18, 2023
- SUBJECT: Establishing a 'Court of Record'

Council recently indicated a desire to evaluate the possibility of establishing the Rockwall Municipal Court as a 'court of record.' The attached ordinance has been drafted by the city attorney and will allow Council the opportunity to do so, if desired.

ATTACHMENTS:

1. #____ Establish Municipal_Court_of_Record_10-02-23

ORDINANCE NO.

AN ORDINANCE OF THE CITY COUNCIL OF THE CITY OF ROCKWALL, TEXAS, ("CITY") AMENDING THE CODE OF ORDINANCES OF THE CITY OF ROCKWALL IN CHAPTER 28 TO ESTABLISH A MUNICIPAL COURT OF RECORD; AMENDING ARTICLE I IN GENERAL AND ARTICLE III FEES; DECLARING A PUBLIC PURPOSE; PROVIDING FOR RECITALS; PROVIDING FOR A REPEALER CLAUSE; PROVIDING FOR A SEVERABILITY CLAUSE; AND PROVIDING AN EFFECTIVE DATE.

WHEREAS, the City of Rockwall is a Home Rule Municipality and political subdivision of the State of Texas; and

WHEREAS, the City of Rockwall established a Municipal Court pursuant to Tex. Gov't Code Ann. § 29.002; and

WHEREAS, Texas Government Code Section 30.0003 authorizes the Rockwall City Council to create a municipal court of record to provide a more efficient disposition of cases in the municipality;

WHEREAS, City Council determines that the creation of a municipal court of record is preferred to provide a more efficient disposition of appeals from municipal cases arising from the City of Rockwall Municipal Court; and

WHEREAS, at this time, City Council desires to establish a municipal court of record:

NOW, THEREFORE BE IT ORDAINED BY THE CITY COUNCIL OF THE CITY OF ROCKWALL TEXAS:

SECTION 1. The Code of Ordinances, City of Rockwall, Texas, is hereby amended by revising Chapter 28, Municipal Court of Record, Article I. In General, which now reads as follows:

CHAPTER 28 MUNICIPAL COURT OF RECORD

Article I. In General

Sec. 28-1. Created.

There is hereby created and established a municipal court of record for the city to be known as the "municipal court."

Sec. 28-2. Jurisdiction.

(a) The municipal court shall have exclusive original jurisdiction within the territorial limits of the city and property owned by the city located in the city's extraterritorial jurisdiction in all criminal cases arising under the ordinances of the city in which punishment is by fine only and where the maximum of such fine may not exceed:

- \$2,000.00 in all cases arising under ordinances or resolutions, rules, or orders of a joint board that govern fire safety, zoning, or public health and sanitation, including dumping of refuse; or
- (2) \$500.00 in all other cases arising under a municipal ordinance or a resolution, rule, or order of a joint board.
- (b) The municipal court has concurrent jurisdiction with the justice court of a precinct in which the city is located in all criminal cases arising under state law that arise within the city's territorial limits or property owned by the city located in the city's extraterritorial jurisdiction and that:
 - (1) Are punishable only by a fine, as defined in subsection (c) of this section; or
 - (2) Arise under V.T.C.A., Alcoholic Beverage Code ch. 106, and do not include confinement as an authorized sanction.
- (c) In this section, an offense which is punishable by "fine only" is defined as an offense that is punishable by fine and such sanctions, if any, as authorized by statute not consisting of confinement in jail or imprisonment.
- (d) The fact that a conviction in a municipal court has as a consequence the imposition of a penalty or sanction by an agency or entity other than the court, such as a denial, suspension, or revocation of a privilege, does not affect the original jurisdiction of the municipal court.
- (e) The municipal court has jurisdiction in the forfeiture and final judgment of all bail bonds and personal bonds taken in criminal cases of which the court has jurisdiction.
- (f) This section does not affect the powers given exclusively to a joint board operating an airport under V.T.C.A., Transportation Code § 22.074(d).
- (g) The municipal court shall have exclusive appellate jurisdiction within the city's territorial limits in a case arising under V.T.C.A., Transportation Code ch. 707.

Sec. 28-3. Failure to appear.

Any person willfully violating his written promise to appear in municipal court, after a citation having been issued, shall be deemed guilty of a misdemeanor regardless of the disposition of the charge upon which he was originally arrested.

Sec. 28-4. Court Reporter

- (a) The Municipal Court Clerk may appoint a court reporter who must meet the qualifications provided by law for official court reporters. The court reporter may use written notes, transcribing equipment, video or audio recording equipment, or a combination of those methods to record the proceedings of the Court. The court reporter is not required to record testimony in any case unless the Judge or one of the parties requests a record in writing, and files the request with the Court before trial.
- (b) A court reporter is not required to be present during proceedings of the Municipal Court of Record, provided that proceedings required to be recorded by this section are recorded by a good quality electronic recording device. If a record is made, it shall be kept for the 30-day period, beginning the day after the last day of the court proceeding, trial or denial of motion for new trial, whichever occurs last. If a case is appealed, the proceedings shall be transcribed from the recording by an official court reporter.

Secs. 28-5-28-24. - Reserved

Article III. Fees

Sec. 28-63. Court Reporter Fees

- (a) In the event a case is appealed from the Municipal Court, the following costs shall be paid:
 - 1. For preparation of the Clerk's record, \$25. The preparation fee does not include the fee for an actual transcription of the proceedings.
 - 2. The defendant shall pay the fee for the preparation of the Clerk's record, and the fee for an actual transcription of the proceedings.

Secs. 28-64—28-82. – Reserved

SECTION 2. PUBLIC PURPOSE. The City Council expressly finds that the amendment of code by the creation of a municipal court of record is necessary to provide a more efficient disposition of the cases arising in the municipality.

SECTION 3. INCORPORATION OF RECITALS. The City Council finds the recitals contained in the preamble to this ordinance are true and correct and incorporates them as findings of fact.

SECTION 4. REPEALER. All ordinances, resolutions, and code sections in conflict herewith are repealed to the extent of such conflict. The municipal court established pursuant to the general law is abolished in the manner prescribed thereby and all pending cases transferred to said court which shall assume jurisdiction thereof.

<u>SECTION 5.</u> <u>SEVERABILITY.</u> If any provision of this code is found by a court of competent jurisdiction to be invalid or unconstitutional, or if the application of this code to any person or circumstances is found to be invalid or unconstitutional, such invalidity or unconstitutionality shall not affect the other provisions or applications of this code which can be given effect without the invalid or unconstitutional provision or application.

SECTION 6. EFFECTIVE DATE. This ordinance shall be effective immediately following its approval by the City Council.

PASSED AND APPROVED BY THE CITY COUNCIL OF THE CITY OF ROCKWALL, TEXAS, THIS THE <u>2nd</u> DAY OF <u>OCTOBER</u>, <u>2023</u>.

Trace Johannesen, Mayor

ATTEST:

Kristy Teague, City Secretary

1st Reading: <u>September 18, 2023</u>

2nd Reading: October 2, 2023

APPROVED AS TO FORM:

Frank J. Garza, City Attorney



MEMORANDUM

- TO: Mayor and City Council Members
- FROM: Mary Smith, City Manager
- DATE: September 18, 2023
- SUBJECT: REDC Budget

The Rockwall Economic Development Corporation Board approved the attached budget at their Board meeting on September 14, 2023.

REDC President, Phil Wagner, will be available at the Council meeting to present aspects of the budget and answer any questions. Phil will also review the Board's Annual Workplan and list of Accomplishments.

Council action will be needed to approve the REDC annual budget for FY2024.

ATTACHMENTS:

- 1. FY23 List of Accomplishments
- 2. FY24 Annual Work Plan_Final
- 3. EDC



Fiscal Year 2023 List of Accomplishments from Annual Work Plan

Goal 1: Expand and Diversify Tax Base

- REDC has placed two in-fill sites under contract to establish future mid-rise office projects which will be aimed at further diversifying the local tax base and creating high quality jobs for Rockwall residents
- Work is nearing completion on Phase III of the Rockwall Technology Park by Mario Sinacola & Sons Excavating; by fall 2023 all roads, water and sewer lines, drainage infrastructure, franchise utilities, and regional detention will have been completed

Goal 2: Retain and Expand Existing Business

- Letter of Intent signed and likely to complete Development and Incentive Agreement for Project Lake; Project Lake is an expansion of a recently relocated international manufacturer that will add an estimated \$23M in new equipment and taxable inventory within 50,000 SF in the private speculative building at 1351 Corporate Crossing
- Hosted Rockwall Employee Appreciation Event in May, providing 1,652 complimentary food truck meals for employees of 30 primary employers, across a two-day event, as a way for the REDC to show appreciation for the contributions the local workforce provides to the area economy; event grew in popularity from 2022 with 142 additional meals claimed and three more primary employers participating
- Began hosting primary employment roundtable, hosting three lunch meetings for local primary employers to share experiences and offer insights on conducting business in Rockwall; specific topics covered included workforce recruitment, energy cost management strategies, and safety / security

Goal 3: Attract New Business & Investment

 Executed Development and Incentive Agreement for Project Fulton and on schedule to complete Development and Incentive Agreement for Project Cleveland; Project Fulton is an international manufacturer that will add an estimated \$43M of taxable equipment and inventory to the private development at 1351 Corporate Crossing; Project Cleveland is a destination retail project that is anticipated to generate up to \$37M annually in taxable sales

- Collectively, Project Fulton, Project Lake, and Project Cleveland will contribute \$103M in committed taxable activity for Rockwall
- Engaged in significant discussions with other prospects across the energy, recycling, food storage, defense, and professional service industries
- Attended seven national conferences or meetings including events in Columbus, Ohio; Las Vegas, Nevada; Anaheim, California; Greenville, South Carolina; Detroit, Michigan; Chicago, Illinois, and Vancouver, British Columbia – all in efforts to grow relationships with prospective businesses and site selectors / commercial brokers

Goal 4: Enhance Existing Job Opportunities and Create New Ones

- On schedule to facilitate the creation of 96 high quality jobs between Project Fulton, Project Lake, and Project Cleveland; high quality jobs are defined by the REDC in FY2023 as a job earning more than \$59,000 in annual salary,
- Rockwall saw median household income increase approximately 6.4%, from \$100,894 in summer 2022 to \$107,301 in summer 2023, according to US Census Bureau
- Approved three-party agreement between REDC, RISD, and Special Products & Mfg. to fund six job training scholarships for local student/interns enrolled in the dual-credit welding programs at Collin College



Goal 1. Business Development: Elevate Rockwall's Competitive Position through Business Retention, Expansion, and Attraction

Prospecting Activity

o <u>Objective 1:</u> REDC facilitation or incentivizing of direct commercial investment

Benchmark: Facilitate or incentivize at least \$45M in private investment

 <u>Objective 2</u>: Establish relationships with commercial real estate brokers and/or site selectors to promote services provided by the REDC and the benefits of conducting business in Rockwall

Benchmark: Attend or host local or national meetings, conference calls, or virtual meetings with at least 18 brokers or site selectors

Support Business Retention and Expansion

o <u>Objective 3:</u> Encourage growth of existing primary employers in Rockwall

Benchmark: Facilitate or incentivize at least one new business expansion per year

 <u>Objective 4:</u> Host fourth annual Rockwall employee appreciation event, inviting employees of primary sector employers in the community to enjoy a complementary food truck meal over a two-day period

Benchmark: Maintain or grow the number of primary employers participating in the event and/or the number of overall employees participating in the event, from 2023 levels

• <u>Objective 5:</u> Host one event annually recognizing the executives and management of primary sector employers in the community, along with continuing the REDC awards program

Benchmark: Host the event and receive mostly positive feedback from participants

 <u>Objective 6:</u> Host at least three roundtable discussions for primary employers to engage on specific subject matter – potentially provided by guest speakers - while benefiting from general networking, sharing experiences, and talking about the advantages and disadvantages of conducting business in Rockwall

Benchmark: Host the events and receive an average attendance of at least four companies

Marketing Efforts

o <u>Objective 7:</u> Update REDC website to include target sector profiles

Benchmark: Create webpages for target sectors including defense contractors, food processing, advanced manufacturing, and professional services

Goal 2. Talent & Workforce Development: Align Education and Workforce Assets to Meet the Occupational and Skill Demands of Local Employers

Workforce Recruitment

 <u>Objective 1</u>: Gain exposure for RockwallJobs.com as the "one-stop shop" for job opportunities in Rockwall County

Benchmark: Add at least five new employers to the jobs page, and/or show at least 25% year-over-year growth in website visits for each month tracked

 <u>Objective 2</u>: Utilize REDC grant dollars to assist in workforce recruitment, as well as the hosting of in-house job fairs

Benchmark: Grow grant participation from previous year, consider marketing ways to demonstrate ease of application process (video), removing matching requirements to further simplify, and potentially adding more money to encourage participation

 <u>Objective 3:</u> Track area multi-family housing developments and information – including properties, number of units, vacancy rates, and rental rates – to be able to succinctly answer questions pertaining to workforce housing, for both current employers as well as prospective businesses

Benchmark: Annually update information using Costar or another source; make information available to prospects and current companies

Educational Partnerships

 <u>Objective 4:</u> Growing welding job training grant program, in partnership with Rockwall ISD, Collin College, and local industry

Benchmark: Grow student applications for the program (RISD should publicize opportunity before enrollment signup) and/or grow primary employment interest beyond FY23 levels, all the while hearing positive feedback from students that have gone through the program in FY23 (including, but not limited to, some receiving second year scholarships funded exclusively by Rockwall primary employers)

Increasing Rockwall Wages

• <u>Objective 5:</u> REDC facilitation or incentivizing of high-quality jobs within Rockwall

Benchmark: Facilitate or incentivize at least 50 jobs with annual salary greater than 10% higher than half the desired median household income listed above (\$60,000 per job)

Goal 3. Site Development: Ensure Adequate Development Sites in Rockwall to Support Existing and Future Business Needs

Improving Existing Assets

 <u>Objective 1</u>: Pursue development agreements at the Rockwall Technology Park and/or Justin Road site Benchmark: Execution of at least one land development agreement

Adding New Sites

o <u>Objective 2:</u> Add and improve additional land to REDC's inventory for office recruitment

Benchmark: Close on one or more properties; for all acquired property, complete design plan and budget estimate, at Board's direction, for the future establishment of shovel-ready property (ex: road, sidewalks, detention/grading, etc.)

• <u>Objective 3:</u> Prepare for consideration of acquiring additional light-industrial property

Benchmark: Execute and complete initial infrastructure feasibility study, in partnership with the City of Rockwall, to analyze feasibility and cost of land acquisition; establish timeline for site improvement

 <u>Objective 4:</u> Maximize development opportunities of excess, underutilized, or functionally obsolescent City-owned land

Benchmark: Serve as a contributing partner – in either time or financial resources – for City-initiated master planning efforts

Goal 4. Organizational Operations: Ensure all Business of the REDC is Conducted Appropriately and Professionally

• <u>Objective 1:</u> Meet all requirements of organizational bylaws and policies

Benchmark: Achieve 100% compliance with bylaws and REDC policies

 <u>Objective 2</u>: Ensure all parties maintain compliance with all active REDC development and incentive agreements

Benchmark: Achieve all standards for taxable value, jobs and wages set in REDC agreements, or enforce clawback provisions as articulated in each agreement (unless waived by the Board of Directors); additionally, ensure each company with an active development agreement is proactively contacted about their agreement responsibilities, at least 30 days in advance of a due date

o Objective 3: Ensure the REDC is an attractive and competitive employer for talented staff

Benchmark: Achieve 100% retention of staff, with each staff member being encouraged to explore a professional development opportunity related to the REDC's mission

 <u>Objective 4:</u> Ensure fiscal responsibility to Rockwall taxpayers by competitively rebidding Rockwall Technology Park landscape and irrigation maintenance contract Benchmark: Rebid contract and secure best value contract as determined by the Board of Directors

Fund

21 Economic Development

	Actual	Budgeted	Amended	Proposed
	21-22	22-23	22-23	23-24
Total Revenues	9,014,613	8,602,550	9,950,000	9,300,000
Total Expenditures	9,707,311	37,715,500	18,421,350	29,106,100
Excess Revenues Over				
(Under) Expenditures	(692,697)	(29,112,950)	(8,471,350)	(19,806,100)
Net Other Financing Sources (Uses)	-	21,800,000	21,800,000	_
Net Gain (Loss)	(692,697)	(7,312,950)	13,328,650	(19,806,100)
Fund Balance - Beginning	12,775,229	13,166,053	12,082,532	25,411,182
Fund Balance - Ending	12,082,532	5,853,103	25,411,182	5,605,082

SUMMARY OF OPERATIONS

Fund

21 Economic Development

SUMMARY OF REVENUES

71 EDC Administration

Account	Description	Actual 21-22	Budgeted 22-23	Amended 22-23	Proposed 23-24
4150	Sales Tax	8,674,073	8,600,000	8,900,000	8,900,000
4001	Interest Earnings	32,379	50	650,000	300,000
4019	Miscellaneous Revenue	4,861	-	-	-
4020	Interest/Reserve Fund	8,801	2,500	400,000	100,000
4450	Technology Park Sales	294,500	-	-	-
	Total Revenues	9,014,613	8,602,550	9,950,000	9,300,000

SUMMARY OF OTHER FINANCING SOURCES (USES)

Fund

21 Economic Development

	Actual 21-22	Budgeted 22-23	Amended 22-23	Proposed 23-24
Other Financing Sources (Uses)				
Bond Proceeds	-	21,800,000	21,800,000	_
Total Other Financing Sources	-	21,800,000	21,800,000	_
Total Other Financing Uses			-	
Net Other Financing Sources (Uses)	_	21,800,000	21,800,000	

Fund

21 Economic Development

	Actual 21-22	Budgeted 22-23	Amended 22-23	Proposed 23-24
REDC Administration	1,098,413	1,285,750	1,285,750	2,096,400
Promotions & Marketing	61,509	480,000	480,000	521,350
Incentives	246,070	5,515,000	1,987,550	4,711,550
Capital Projects	5,724,284	26,155,800	10,389,100	17,683,500
Debt Service	2,577,036	4,278,950	4,278,950	4,093,300
Total Expenditures	9,707,311	37,715,500	18,421,350	29,106,100

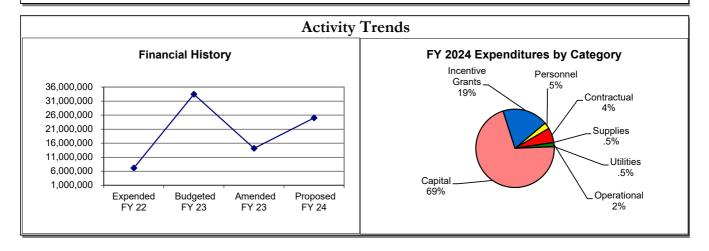
SUMMARY OF EXPENDITURES

DIVISION SUMMARY

Fund 21 Economic Development	Division 71 Economic Develop.					
Expenditure Summary						
	Actual	Budgeted	Amended	Proposed		
	21 22	22.23	22.23	23.24		

21-22	22-23	22-23	23-24
446,015	490,150	490,150	648,950
583,725	1,055,950	1,055,950	1,523,600
5,674	8,000	8,000	9,000
116,713	201,900	201,900	425,700
7,794	9,750	9,750	10,500
5,724,284	26,155,800	10,389,100	17,683,500
246,070	5,515,000	1,987,550	4,711,550
7,130,275	33,436,550	14,142,400	25,012,800
	446,015 583,725 5,674 116,713 7,794 5,724,284 246,070	446,015490,150583,7251,055,9505,6748,000116,713201,9007,7949,7505,724,28426,155,800246,0705,515,000	583,7251,055,9501,055,9505,6748,0008,000116,713201,900201,9007,7949,7509,7505,724,28426,155,80010,389,100246,0705,515,0001,987,550

Personnel Sch	edule	
Position	FY 23 Approved	FY 24 Proposed
President	1	1
Vice President	1	1
Director of Business Attraction	-	1
Office Manager/Marketing Coordinator	1	1



ECONOMIC DEVELOPMENT

Fund	Division	
21 Economic Development	70 Economic Develop.	71 Economic Develop.
	· · · · · ·	

A	Description	Actual 21-22	Budgeted 22-23	Amended 22-23	Proposed 23-24
Personne	Description	21-22	22-23	22-23	23-24
1 ersonne	51				
	Salaries - Wages & Incentives	343,702	376,250	376,250	498,050
	Total Salaries - Wages Incentives	343,702	376,250	376,250	498,050
100		24.266	20.000	20.000	20,100
120	FICA & Medicare	24,366	28,800	28,800	38,100
122	Retirement	56,238	61,600	61,600	78,300
128	Ins. Unemployment	210	2,000	2,000	2,000
224	Workers Comp.	500	500	500	500
230	Health Insurance	21,000	21,000	21,000	32,000
	Total Benefits	102,313	113,900	113,900	150,900
			100.150	100.1.50	-
Total Per	rsonnel Costs	446,015	490,150	490,150	648,950
Contract	ual				
210	Auditing	1,500	1,500	1,500	1,500
211	Legal	109,121	175,000	175,000	140,000
213	Consulting Fees	150,403	333,000	333,000	768,000
217	Cable and Internet	13,256	12,000	12,000	12,250
223	Insurance - Blanket Surety Bond	100	100	100	100
227	Insurance - Property	1,800	2,000	2,000	3,000
229	Insurance - Liability	500	550	550	550
232	Temporary Labor	200	5,200	5,200	5,200
234.01	Marketing - Consulting	23,929	68,000	68,000	52,950
234.02	Marketing - Ad Placement	52,012	193,000	193,000	184,100
234.03	Marketing - REDC Events	50,529	72,000	72,000	70,000
234.04	Marketing - Subscriptions Memberships	81,782	92,000	92,000	129,300
242	Copier Rental and Lease	4,709	5,100	5,100	4,800
243	Building Lease, Cleaning, Storage	70,103	73,500	73,500	83,850
244	Building Repairs	3,780	3,000	3,000	3,000
293	Grants - Job Training	-	-	_	45,000
299	Administrative Services	20,000	20,000	20,000	20,000
	Total Contractual	583,725	1,055,950	1,055,950	1,523,600

Account	Description	Actual 21-22	Budgeted 22-23	Amended 22-23	Proposed 23-24
Supplies	•	21-22	22-23	22-23	23-24
		4 225	5 000	5 000	5.00
301	11	4,225	5,000	5,000	5,00
307	Postage	513	2,000	2,000	2,00
310	Printing & Binding	935	1,000	1,000	2,00
347	Gen. Maint. Supplies	-	-	-	-
	Total Supplies	5,674	8,000	8,000	9,00
Operatio	nal				
410.01	News Subscriptions	730	700	700	70
410.02	Professional Memberships	2,171	3,000	3,000	4,00
428	Meeting Expenses	3,205	5,000	5,000	7,50
430	Tuition & Training	1,956	3,000	3,000	4,00
436	Travel	9,267	25,000	25,000	50,000
437	Trade Shows	7,645	30,000	30,000	40,00
438	Prospect Visits/Business Retention	20,668	25,000	25,000	45,00
439.01	Common Area Maintenance-REDC Portion	40,000	59,000	59,000	168,90
439.02	Maintenance of Undeveloped Park Land	27,020	27,600	27,600	83,00
439.03	Maintenance of Undeveloped EDC Land	4,050	3,600	3,600	22,60
439.04	Maintenance of Phase III	-	20,000	20,000	-
	Total Operational	116,713	201,900	201,900	425,70
Utilities					
501	Electricity	4,513	6,000	6,000	6,00
507	Telephone	3,281	3,750	3,750	4,50
001		0,201	0,700	0,700	.,
	Total Utilities	7,794	9,750	9,750	10,50
Capital					
601	Land Acquisition	-	5,065,000	124,100	6,200,00
610	Furniture & Fixtures	-	5,000	5,000	7,50
612	Computer Equipment	-	3,000	3,000	9,00
633	Power line undergrounding	-	1,500,000	1,500,000	3,250,00
671	Trade Show Booth	-	17,000	17,000	17,00
678	Phase III Eng/Construction	5,724,284	19,565,800	8,740,000	8,200,00
	Total Capital	5,724,284	26,155,800	10,389,100	17,683,50
Incentive					· · · · · · · · · · · · · · · · · · ·
661	Contracted Incentives	246,070	5,515,000	1,987,550	4,711,55
	Total Incentives	246,070	5,515,000	1,987,550	4,711,55
Division					
JVISION	10(a)	7,130,275	33,436,550	14,142,400	25,012,80

Annual Budget, Economic Development Cont'd

ECONOMIC DEVELOPMENT

Fund	Department	Division
21 Economic Development	70 Economic Develop.	71 Economic Develop.

Account	Description	Actual 21-22	Budgeted 22-23	Amended 22-23	Proposed 23-24
Debt Servi	ice				
750	Administration Fees	4,500	4,500	4,500	4,500
752	Principal - Bonds	1,825,000	2,440,000	2,440,000	2,580,000
754	Interest - Bonds	747,536	1,834,450	1,834,450	1,508,800
Total Debt	t Service	2,577,036	4,278,950	4,278,950	4,093,300

Detail	Principal	Interest	
2013- Infrastructure	375,000	188,338	563,338
2013 Land Purchase	220,000	23,580	243,580
2015 Ref Bonds (2006)	360,000	19,869	379,869
2016 Ref Bonds (2008)	345,000	78,925	423,925
2017 Sales Tax Bonds	305,000	48,600	353,600
2019 Sales Tax Ref Bonds	330,000	257,700	587,700
2022 New Debt	645,000	891,750	1,536,750
	2,580,000	1,508,762	



MEMORANDUM

TO: Mayor and City Council Members

FROM: Mary Smith, City Manager

DATE: September 18, 2023

SUBJECT: Tech Park Budget

The Rockwall Technology Park Association Board met Thursday September 14, 2023 to approve the budget for maintenance of the Tech Park.

The budget for FY2024 increases significantly from the prior year due to the addition of the newest phase of the Tech Park which will be complete very shortly. Both landscape maintenance and water for irrigation are increased accordingly. The REDC remains the owner of the undeveloped land and will therefore pay that share of the common area maintenance cost on a pro-rata basis.

EDC President, Phil Wagner, will be available at the Council meeting to answer any questions about the proposed budget.

ATTACHMENTS:

1. RTPA

SUMMARY OF OPERATIONS

Fund

22 Tech Park Association

	Actual 21-22	Budgeted 22-23	Amended 22-23	Proposed 23-24
Total Revenues	166,853	203,350	203,350	297,750
Total Expenditures	179,978	203,350	203,350	297,750
Excess Revenues Over (Under) Expenditures	(13,125)			
Net Other Financing	(13,123)			
Sources (Uses)	-	-	-	-
Net Gain (Loss)	(13,125)	_	-	-
Fund Balance - Beginning	15,907	3,557	2,782	2,782
Fund Balance - Ending	2,782	3,557	2,782	2,782

RTPA

SUMMARY OF REVENUES

Fund

22 Tech Park Association

Account	Description	Actual 21-22	Budgeted 22-23	Amended 22-23	Proposed 23-24
4470	RTP Dues - Tenants REDC Cam Dues	126,853 40,000	144,350 59,000	144,350 59,000	128,850 168,900
	Total Revenues	166,853	203,350	203,350	297,750

22 Tech Park Association

DIVISION SUMMARY

Fund

Department 70 Economic Development **Division** RTPA

Expenditure Summary					
	Actual	Budgeted	Amended	Proposed	
	21-22	22-23	22-23	23-24	
Contractual	130,004	149,100	149,100	212,500	
Supplies	6,482	12,000	12,000	12,000	
Utilities	43,492	42,250	42,250	73,250	
Total	179,978	203,350	203,350	297,750	

ECONOMIC DEVELOPMENT

Fund		Department		Division 75		
22 Tech Park Association 70		Economic Develop.		RTPA Developed Phases		
		Actual	Budgeted	Amended	Proposed	
Account	Description	21-22	22-23	22-23	23-24	
Contractu	al					
210	Auditing	500	500	500	500	
227	Insurance - Property	900	1,000	1,000	2,000	
247	Landscape/Irrig Maint	126,604	145,600	145,600	208,000	
299	Administrative Svcs	2,000	2,000	2,000	2,000	
	Total Contractual	130,004	149,100	149,100	212,500	
Supplies						
329	Flag Replacements	6,482	11,000	11,000	11,000	
347	Gen. Maint. Supplies	-	1,000	1,000	1,000	
	Total Supplies	6,482	12,000	12,000	12,000	
Utilities						
501	Electric	2,441	2,250	2,250	3,250	
513	Water	41,051	40,000	40,000	70,000	
	Total Utilities	43,492	42,250	42,250	73,250	
Division 7	Total	179,978	203,350	203,350	297,750	



MEMORANDUM

- TO: Mayor and City Council Members
- FROM: Mary Smith, City Manager
- DATE: September 18, 2023
- SUBJECT: Amend FY23 Budget

The amended budget was not changed during budget discussions and the accompanying Ordinance adopts those amendments. The full budget document will be attached in the ordinance file.

ATTACHMENTS:

1. Amending Budget Ordinance 2023

CITY OF ROCKWALL, TEXAS

ORDINANCE NO. 23-50

AN ORDINANCE OF THE CITY COUNCIL OF THE CITY OF ROCKWALL, TEXAS, AMENDING THE BUDGET OF THE CITY FOR THE FISCAL YEAR OCTOBER 1, 2022 THROUGH SEPTEMBER 30, 2023; PROVIDING FOR AN EFFECTIVE DATE.

BE IT ORDAINED BY THE CITY COUNCIL OF THE CITY OF ROCKWALL, TEXAS:

Section 1. That the budget of the City Council of the City of Rockwall for the fiscal year October 1, 2022, through September 30, 2023, be and the same is hereby amended and such amendments are indicated and shown on **Exhibit "A"** attached hereto and made a part hereof for all purposes.

Section 2. This ordinance shall take effect immediately from and after its passage.

PASSED AND APPROVED BY THE CITY COUNCIL OF THE CITY OF ROCKWALL, TEXAS, this 18th day of September, 2023.

ATTEST:

Trace Johannesen, Mayor

Kristy Teague, City Secretary

APPROVED AS TO FORM:

Frank Garza, City Attorney



MEMORANDUM

TO: Mayor and City Council Members
FROM: Mary Smith, City Manager
DATE: September 18, 2023
SUBJECT: Adopt FY24 Budget

Notebook. It is included by reference only, rather than presented again in its entirety.

General Fund

The General Fund budget will anticipate tax collections based on a 27.0245 cent tax rate.

As requested, Denny Lassetter worked with Judge Scott and an AV consultant to come up with the appropriate solution for the recording equipment needed for Court of Record to be implemented if approved. While it is significantly higher than the cost which was discussed at the budget worksession it provides a solution which is turnkey and won't need hands-on IT assistance each time it's used. The addition to the Municipal Court budget will be a one-time expense of \$37,692. This is a not to exceed price which will probably come down as we issue the Purchase Order. The vendor is on the Buy Board so we will not have to bid the purchase. We don't think any dockets will be added so we've not adjusted any other line items.

Water - Sewer Fund

The budget as proposed reflects an increase in water or wastewater rates, which is being developed at this time and will be brought back for consideration by the Council in November. The large majority of our expenses are set by the North Texas Municipal Water District and they will set their rates at the end of September.

Special Revenue - Public Safety Fund

Judge Scott requested the addition of bullet resistant material to the exterior doors and windows at the Municipal Court. We've been challenged to get a manageable price in time for the budget adoption but we finally got it just days ago. The addition of \$22,000 is in this budget and is entirely covered by the Court Security Fee which is paid with each court Citation.

ATTACHMENTS:

1. Adopting a Budget Ordinance 2023-24

ORDINANCE NO. 23-51

AN ORDINANCE OF THE CITY COUNCIL OF THE CITY OF ROCKWALL, TEXAS, APPROVING AND ADOPTING A BUDGET FOR THE CITY FOR THE FISCAL YEAR OCTOBER 1, 2023, THROUGH SEPTEMBER 30, 2024; PROVIDING THAT EXPENDITURES FOR SAID FISCAL YEAR SHALL BE MADE IN ACCORDANCE WITH THE SAID BUDGET; AND PROVIDING FOR AN EFFECTIVE DATE.

WHEREAS, the City Manager of the City of Rockwall, Texas has heretofore filed with the City Secretary a proposed General Budget for the City covering the fiscal year aforesaid, and

WHEREAS, the governing body of the City has concluded its public hearing on said budget,

WHEREAS, in accordance with Section 7.06 of the City Charter, the budget for fiscal year 2023-24 is being adopted in a timely manner,

NOW, THEREFORE, BE IT ORDAINED BY THE CITY COUNCIL OF THE CITY OF ROCKWALL, TEXAS:

Section 1. That said budget for the fiscal year October 1, 2023, through September 30, 2024 be and the same is hereby attached to this ordinance and made a part hereof for all purposes and marked **"Exhibit A".**

Section 2. That said budget attached hereto and marked "**Exhibit A**" be, and the same hereby is, approved and adopted by fund, by the City Council, as the official budget for the City for the fiscal year aforesaid.

Section 3. That expenditures during the fiscal year shall be made in accordance with the budget approved by this ordinance unless otherwise amended by a duly enacted ordinance of the city.

Section 4. This ordinance shall take effect immediately from and after its passage.

PASSED AND APPROVED BY THE CITY COUNCIL OF THE CITY OF ROCKWALL, TEXAS, this 18th day of September, 2023.

Trace Johannesen, Mayor

ATTEST:

Kristy Teague, City Secretary

APPROVED AS TO FORM:

Frank Garza, City Attorney



MEMORANDUM

TO: Mayor and City Council Members

FROM: Mary Smith, City Manager

DATE: September 18, 2023

SUBJECT: Adopt Tax Rate

The Council agenda for Monday September 18, 2023 includes the ordinance to adopt the Ad Valorem tax rate of 27.0245 cents per one hundred dollars of assessed value. Specific language in the motion is not required this year since we are adopting the No New Revenue tax rate.

ATTACHMENTS:

1. Levying Ad Valorem Taxes Ordinance Tax Year 2023

CITY OF ROCKWALL, TEXAS

ORDINANCE NO. 23-52

AN ORDINANCE OF THE CITY COUNCIL OF THE CITY OF ROCKWALL, TEXAS, LEVYING THE AD VALOREM TAXES FOR THE YEAR 2023 AT A RATE OF \$.270245 PER ONE HUNDRED DOLLARS (\$100.00) ASSESSED VALUATION ON ALL TAXABLE PROPERTY WITHIN THE CORPORATE LIMITS OF THE CITY AS OF JANUARY 1, 2023 TO PROVIDE REVENUES FOR THE PAYMENT OF CURRENT EXPENSES AND TO PROVIDE AN INTEREST AND SINKING FUND ON ALL OUTSTANDING DEBTS OF THE CITY; PROVIDING FOR DUE AND DELINQUENT DATES, TOGETHER WITH PENALTIES AND INTEREST; APPROVING THE 2023 TAX ROLL; PROVIDING FOR EXEMPTIONS OF PERSONS OVER SIXTY-FIVE (65) YEARS; PROVIDING AN EFFECTIVE DATE.

BE IT ORDAINED BY THE CITY COUNCIL OF THE CITY OF ROCKWALL, TEXAS:

Section 1. That there be and is hereby levied for the year 2023 on all taxable property, real, personal and mixed, situated within the limits of the City of Rockwall, Texas, and not exempt by the Constitution of the state and valid State Laws, a tax of \$.270245 on each **ONE HUNDRED DOLLARS** (\$100.00) assessed value of taxable property and shall be apportioned and distributed as follows:

- a. For the purpose of defraying the current expenses of municipal government of the City, a tax of \$.167945 each ONE HUNDRED DOLLARS (\$100.00) assessed value of all taxable property.
- For the purpose of creating a sinking fund to pay the interest and principal on all outstanding bonds of the City not otherwise provided for, a tax of \$.102300 each ONE HUNDRED DOLLARS (\$100.00) assessed value of all taxable property, within the city which shall be applied to the payment of such interest and maturities of all outstanding bonds.

Section 2. That all ad valorem taxes shall become due and payable on October 1, 2023, and all ad valorem taxes for the year shall become delinquent after January 31, 2024. If any person fails to pay the ad valorem taxes on or before the 31st of January, 2024, the following penalties shall be payable thereon, to wit:

During the month of February, six percent (6%); during the month of March, seven percent (7%); during the month of April, eight percent (8%); during the month of May, nine percent (9%); during the month of June, ten percent (10%); and on or after the first day of July, twelve percent (12%).

Section 3. Taxes are payable in Rockwall, Texas, at the office of the designated Tax Collector. The City shall have available all rights and remedies provided by law for the enforcement of the collection of taxes levied under this ordinance.

Section 4. All delinquent taxes shall bear the maximum rate of interest per annum as provided by law, in addition to the penalties provided herein.

Section 5. All taxes for the year 2023 which remain delinquent on July 1, 2024 shall incur an additional penalty of twenty percent (20%) of the amount of taxes, penalty and interest due to defray cost of collection.

Section 6. That pursuant to Article VIII-1b of the Constitution of Texas, \$60,000 of the appraised value of residence homesteads of any married or unmarried persons, including those living alone, who were sixty-five (65) years of age or older on January 1, 2005, shall be exempt from ad valorem taxes.

Section 7. This ordinance is enacted in order to authorize the collection of ad valorem taxes for the year 2023 and shall take effect immediately from and after its passage.

PASSED AND APPROVED BY THE CITY COUNCIL OF THE CITY OF ROCKWALL, TEXAS, this 18th day of September, 2023.

Trace Johannesen, Mayor

ATTEST:

Kristy Teague, City Secretary

APPROVED AS TO FORM:

Frank Garza, City Attorney



MEMORANDUM

TO: Mayor and City Council Members

FROM: Mary Smith, City Manager

DATE: September 18, 2023

SUBJECT: HOT Funding

The Hotel Occupancy Tax subcommittee comprised of Mayor Pro Tem Campbell and Council members Lewis and McCallum met to discuss funding requests for budget year 2023-234.

The Council received a notebook including the organization's requests along with their required reporting for FY 2023 funded events. Attached is a summary of the requests with the previous year's allocations to the organizations. This summary also includes the subcommittee recommendations for funding. Generally, after a funding contract is executed with an organization, the funding is released about 3 months in advance of the event in order to fund upfront costs. The subcommittee has elected to spend additional time on the applications from the Chamber of Commerce and Oasis Pickleball. They will meet later this month to talk to them and will provide their funding recommendation for those requests at the October 2nd meeting.

Revenues and Fund Balance

Staff continues to be conservative in the projection of revenues. At the end of FY 2023, a fund balance reserve of at least \$2,354,400 is anticipated.

Funding Levels

Funding requests for fiscal year 2024 totaled \$1,367,551, which is a small increase from the 2023 funding awards. We may see supplemental requests during the year but none are known at this time. Each specific application was discussed and whether they met our stated purposes and the state statute's requirement for "heads in beds". The subcommittee's recommendations for funding are attached. Again, the Chamber of Commerce and Oasis Pickleball will be ready for recommendation at the October 2nd meeting.

Contract Language/Documentation

Each organization will continue to be required to provide documentation that specifically notes the number of attendees who are spending the night in a hotel establishment.

The Subcommittee and Staff will be available at the Council meeting to answer any questions.

ATTACHMENTS:

1. Budget Proposed 2024

Hotel Occupancy Tax Funding Proposed Budget for FY 2024

	2022 Actual	2023 Budget	2024 Request	2024 Event/Program	Council Subcommittee Recommendation
Tourism					
Aspasians	3,000	3,000	3,000	Market Place (April & Oct)	3,000
Boys & Girls Club	7,000	15,000	50,000	Rubber Duck Regatta	20,000
					Will make funding
Chamber of Commerce	314,550	465,000	465,000	CVB function	recommendation 10/2/23
Children's Advocacy Center	2,000	-	-	Go Blue for Kids Gala	-
Divine Peace Church	-	5,500	-		-
Downtown Association	35,000	40,000	48,000	Hometown Christmas/Mktg Media	48,000
Helping Hands	11,500	11,500	25,000	Festival of Trees	25,000
Kiwanis	12,000	12,000	12,000	Tri-Rock Triathlon	12,000
Lone Star CASA	11,000	11,000	14,400	Car Show	11,000
Meals on Wheels	13,000	15,000	25,000	Gala	25,000
No. TX Crime Prev Assoc.		36,770		Conference	-
					Will make funding
	00.500	101 500	04.400		recommendation
Oasis Pickleball Club	20,500	101,500	94,100	National Tournament	10/2/23
RHS Gymnastics	18,000	-	-	State Tournament	-
RHS Robotics		13,770	-	N. Texas Tournament	-
Rockwall 7ers	10,000	-	63,000	Basketball Team	-
RHS Wrestling		-	21,000	Championships	21,000
Rockwall Prof Fire Fighters	-	20,000	20,000	Conference	20,000
Rush Creek Yacht Club	-	-	3,000	Chocopalooza Regatta	-
Soroptimist	5,000	5,000	15,000	Casino Night	7,500
Texas K-9 Conference	20,600	22,400	27,200	Conference	27,200
SubTotal	483,150	777,440	885,700		219,700
Cultural					
Art League	4,000	5,000	6,500	Fine Art Show	5,000
Community Playhouse	7,000	10,000	20,249	Theatre Productions	12,000
Music Fest	using 10K from 2021	13,400	29,000	Concerts	29,000
Summer Musicals		5,000	10,000	Annual Season	7,500
SubTotal	11,000	33,400	65,749		53,500
Historical					
Historical Foundation	500	2,764	5,189	Advertising and promo	4,839
	11,570	13,500	45,448	Program Mgr & Assistant	15,696
	-	-	5,722	Collections Best Practices	5,722
	5,930	44,500	3,743	Prof Development	3,743
SubTotal	18,000	60,764	60,102		30,000
City		-			
Art in Public Places	194,400		-		-
Concerts by the Lake	57,000	60,000	78,500	Concerts	78,500
Founders Day	200,000	196,500	179,200	Concerts	209,200
Memorial Day	7,000	-		Concert	-
Rib Rub	36,000	42,000	44,800	BBQ contest and 5K	44,800
Fall Concert Series		-	17,500	Concert	17,500
Main Street	16,000	16,000	17,500	Downtown concerts	17,500
Main Street	17,500	17,300	18,500	Advertising	18,500
SubTotal	527,900	331,800	356,000		386,000
20010101	021,000				
Totals	1,040,050	1,203,404	1,367,551		689,200

Fund Summary Fund Balance 10-01-23

Projected Revenue FY24 Less Expenses FY 24

Fund Balance 09-30-24

(1,248,300) assumes full award to groups still pending 2,956,100